

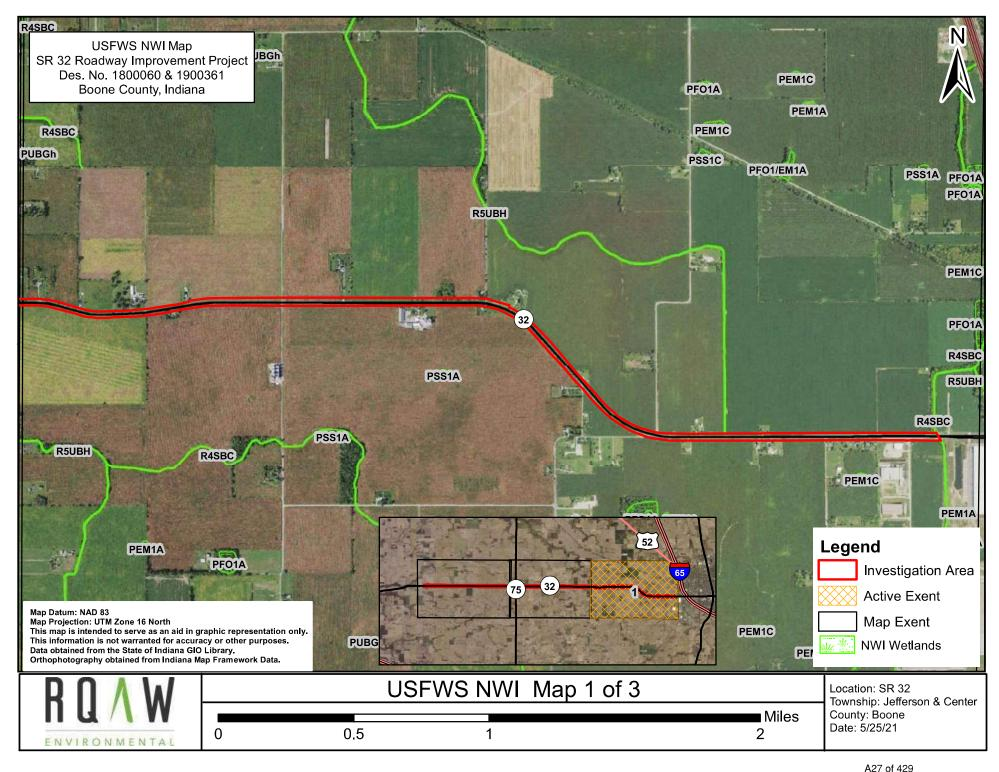
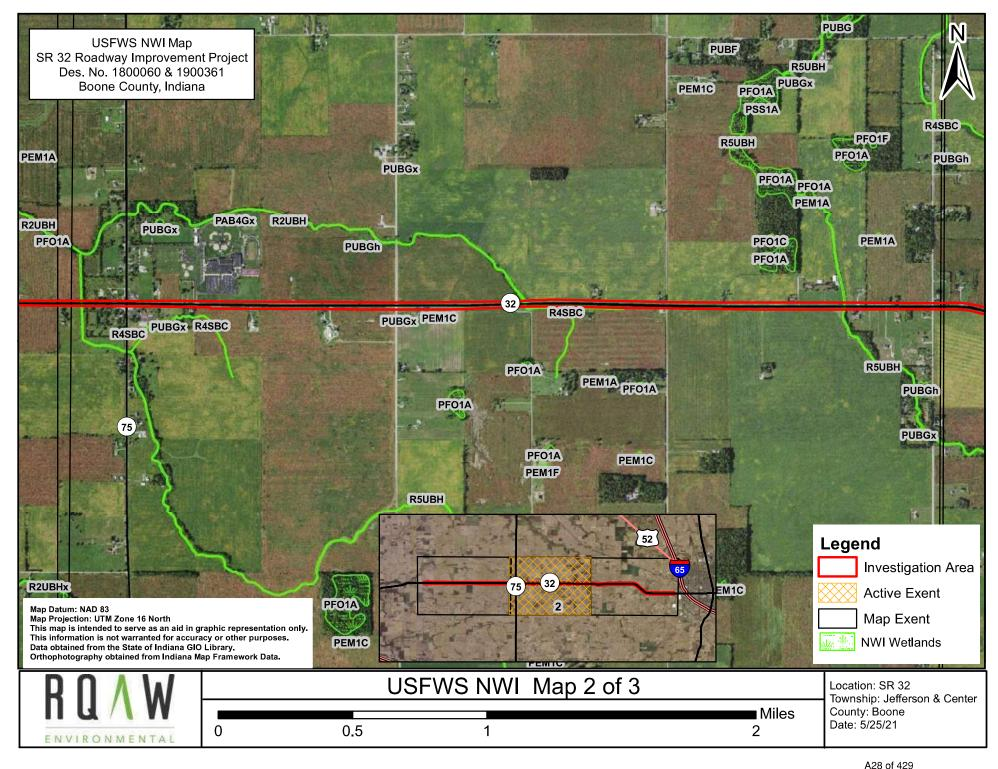


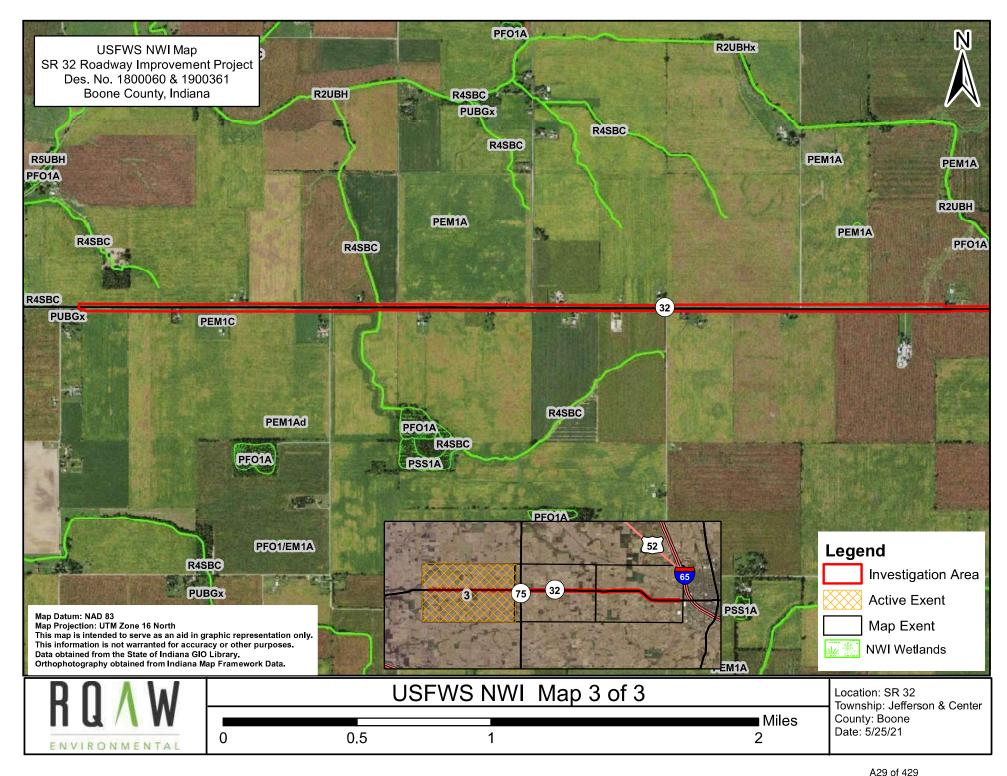
A24 of 429

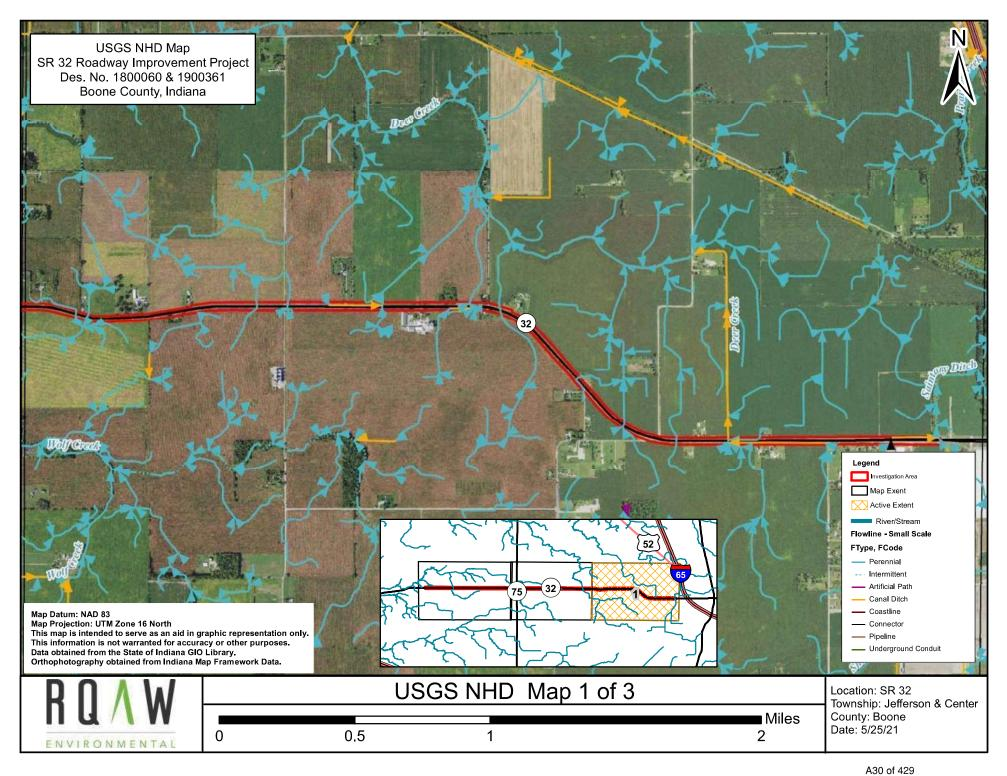


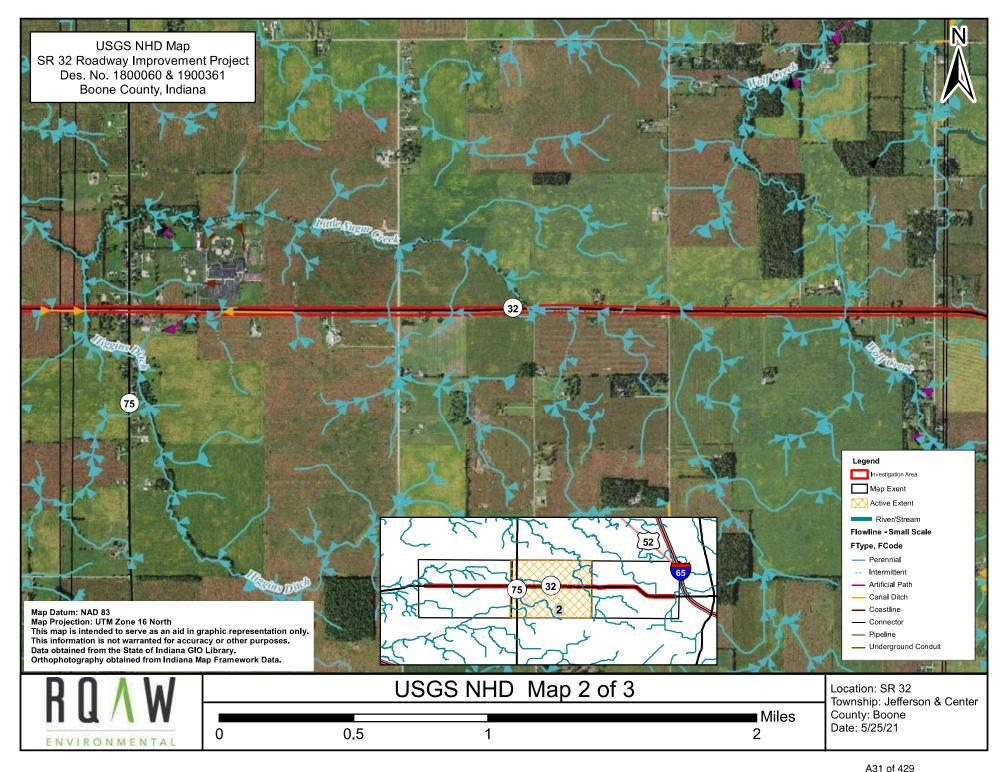


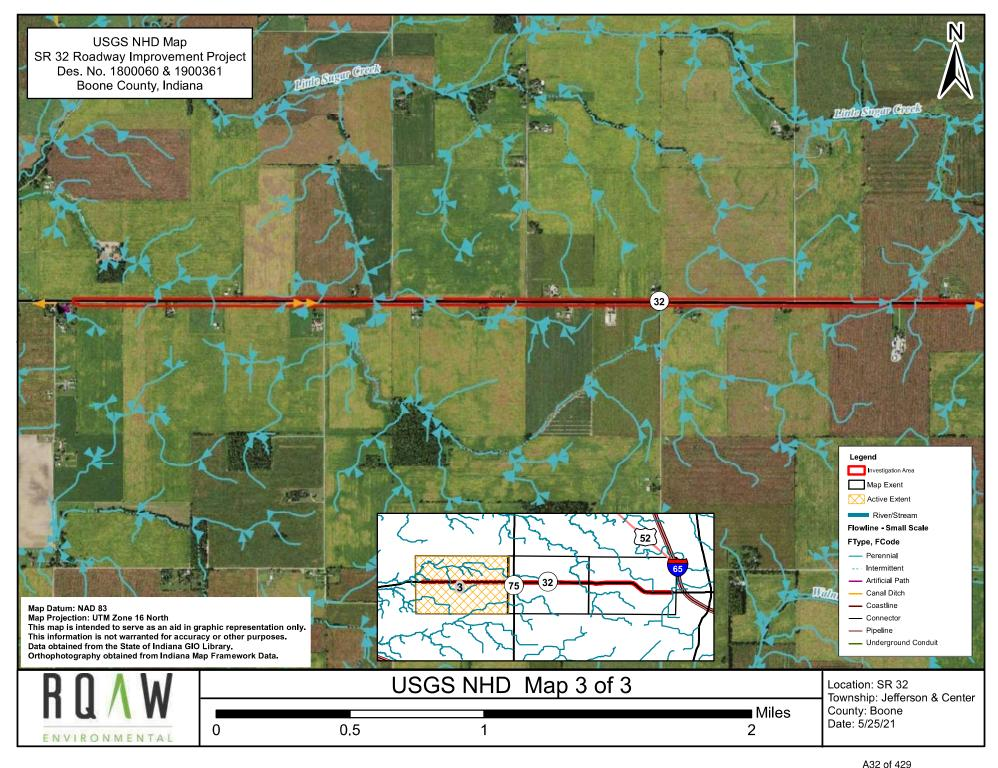




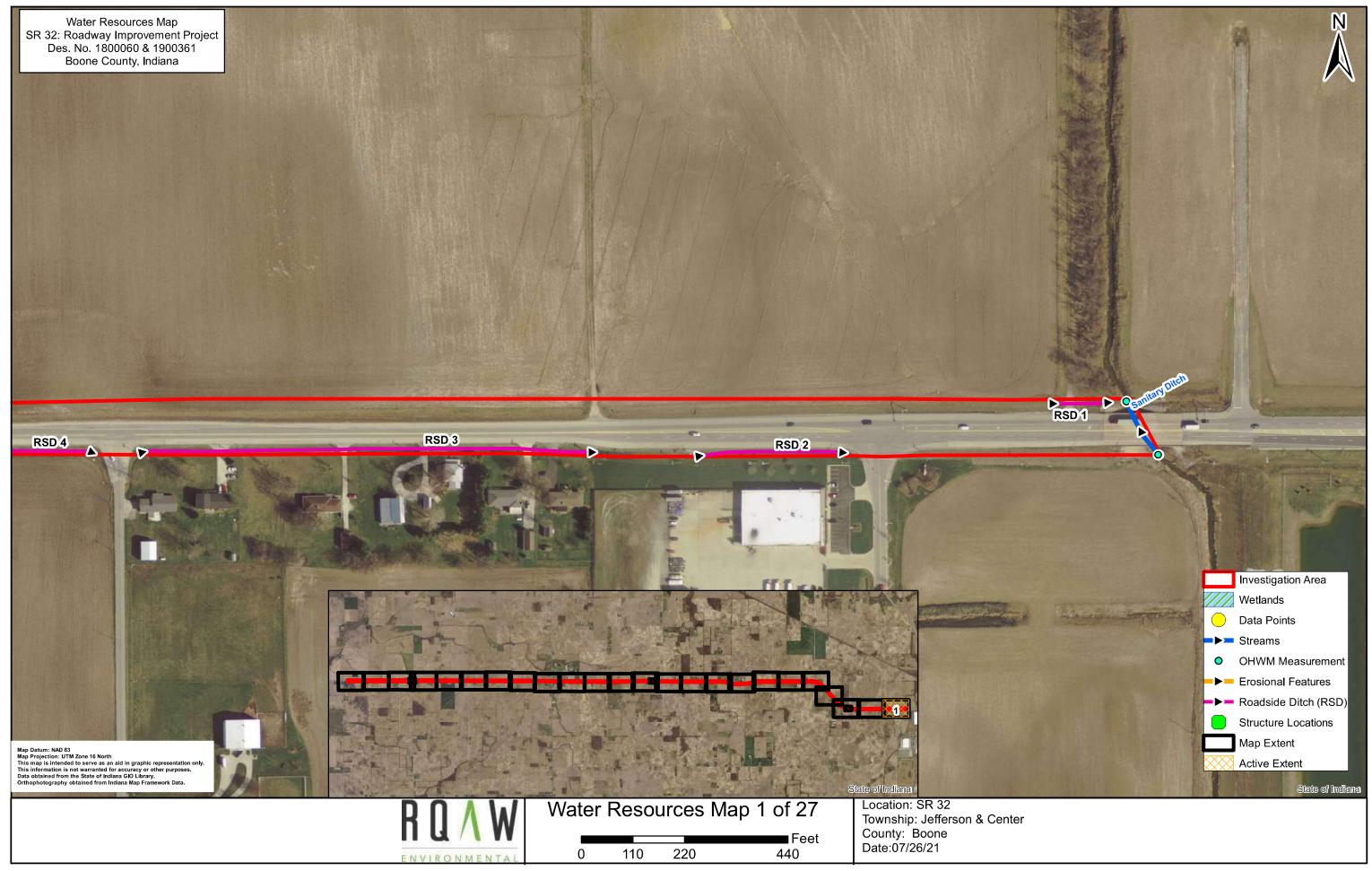


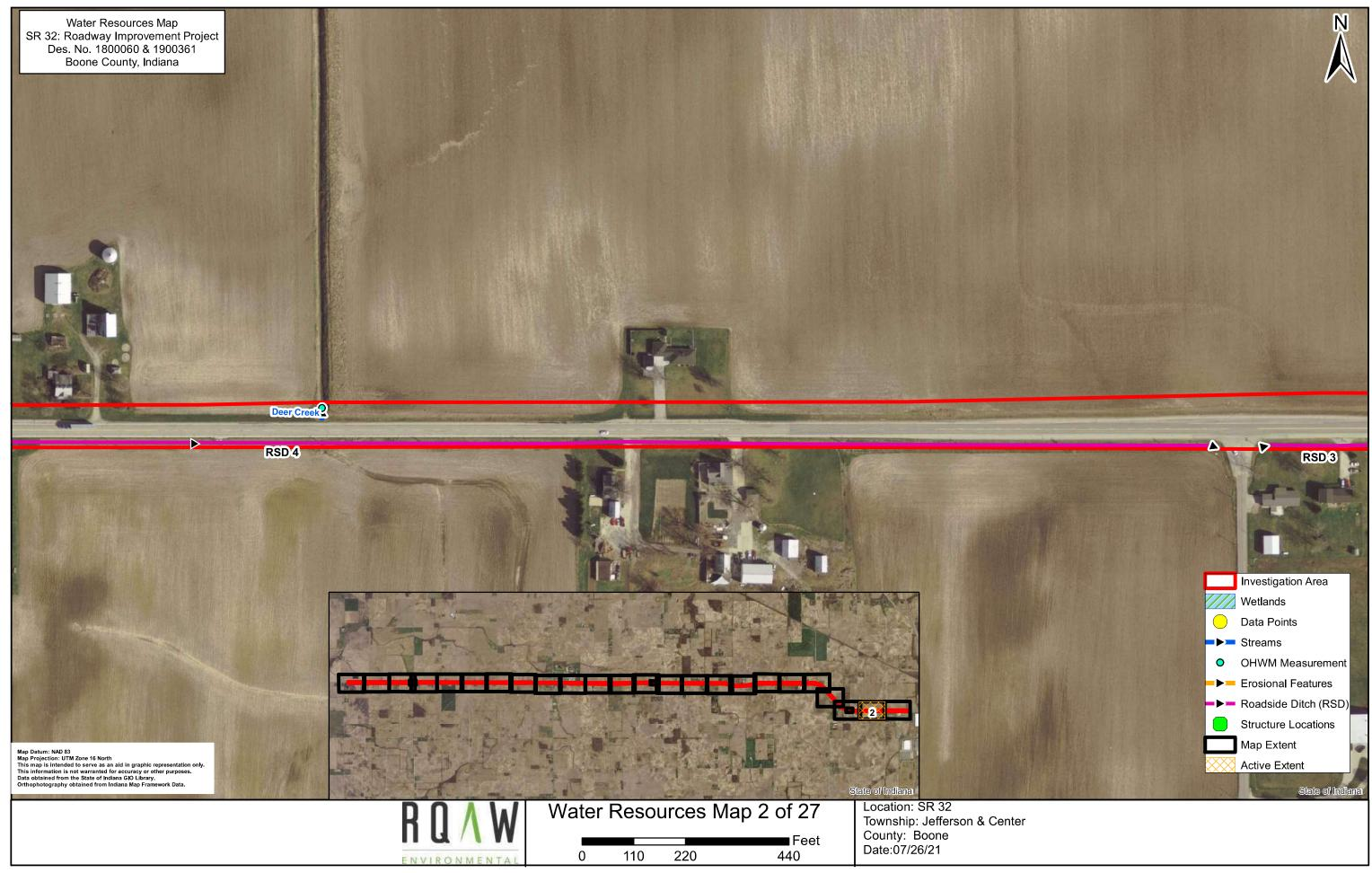


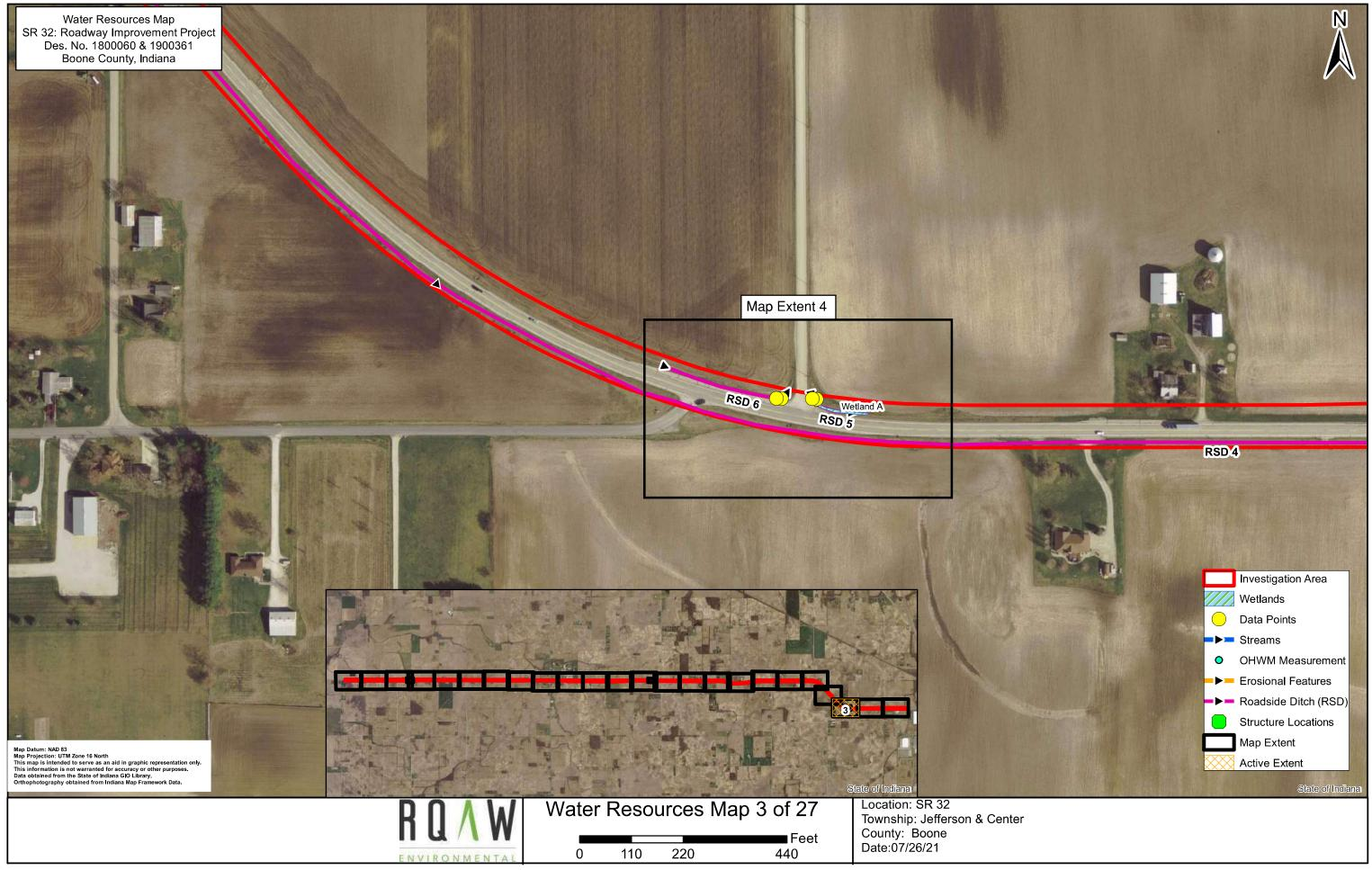


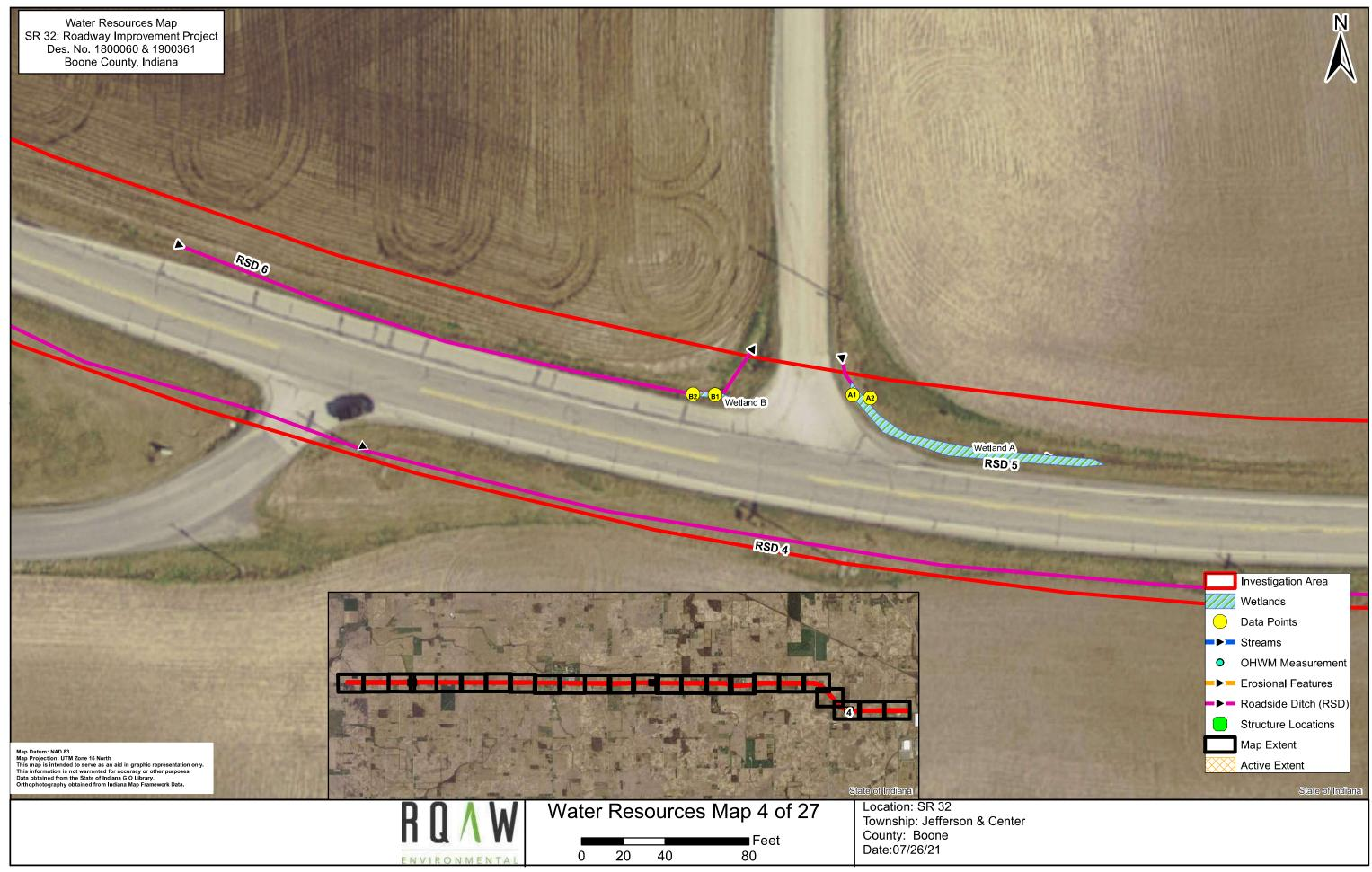


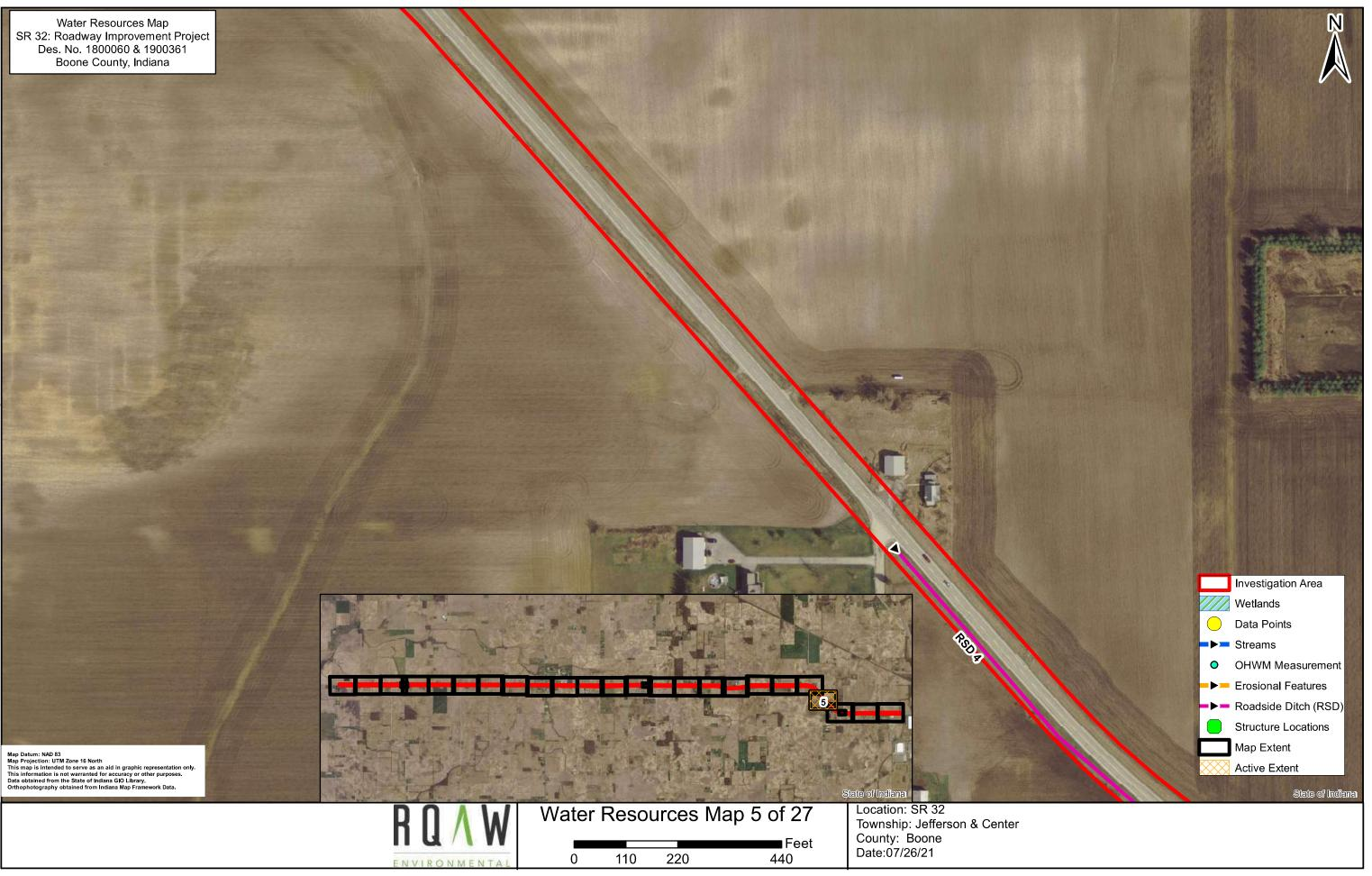
F41 of 76

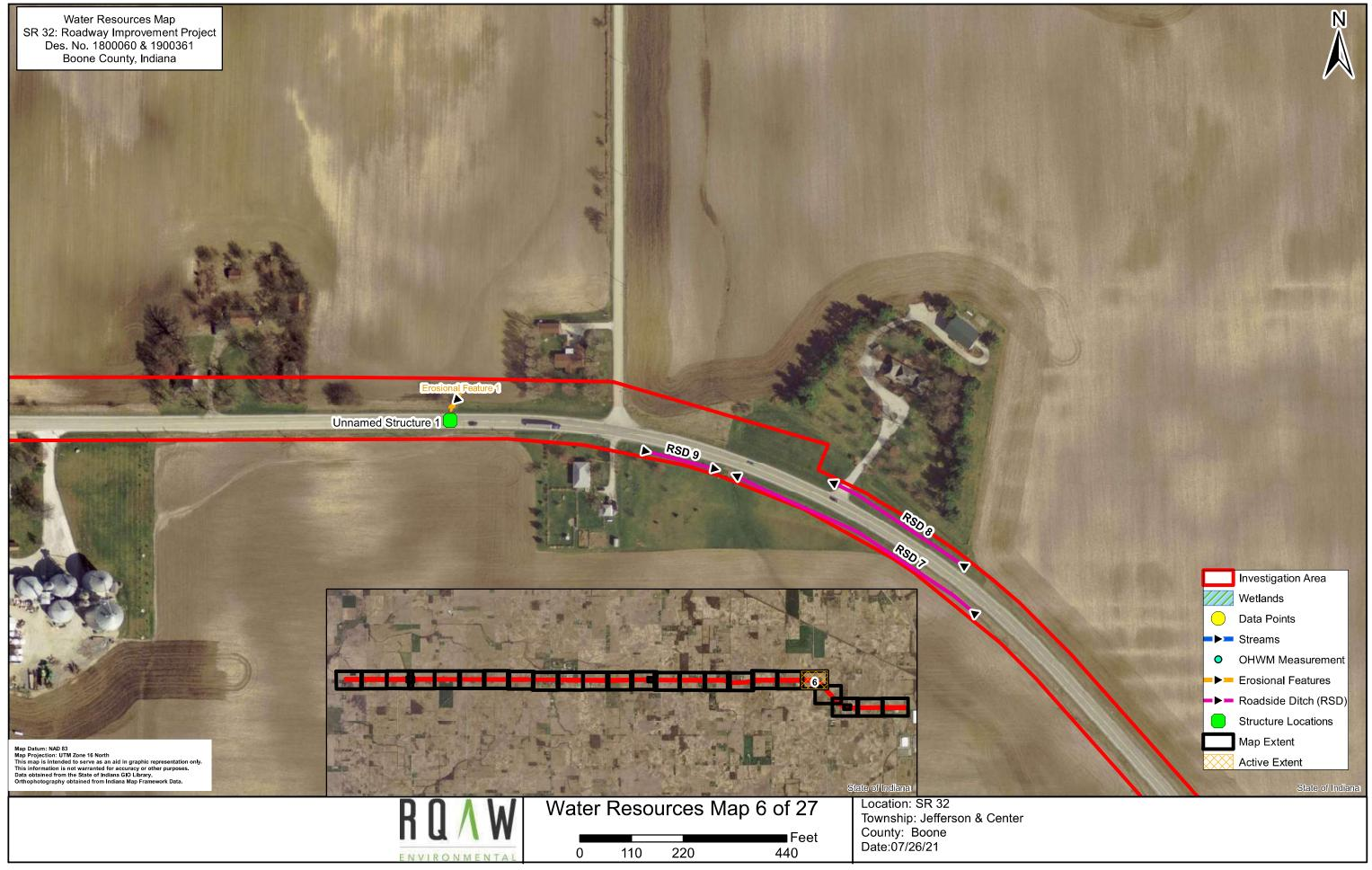


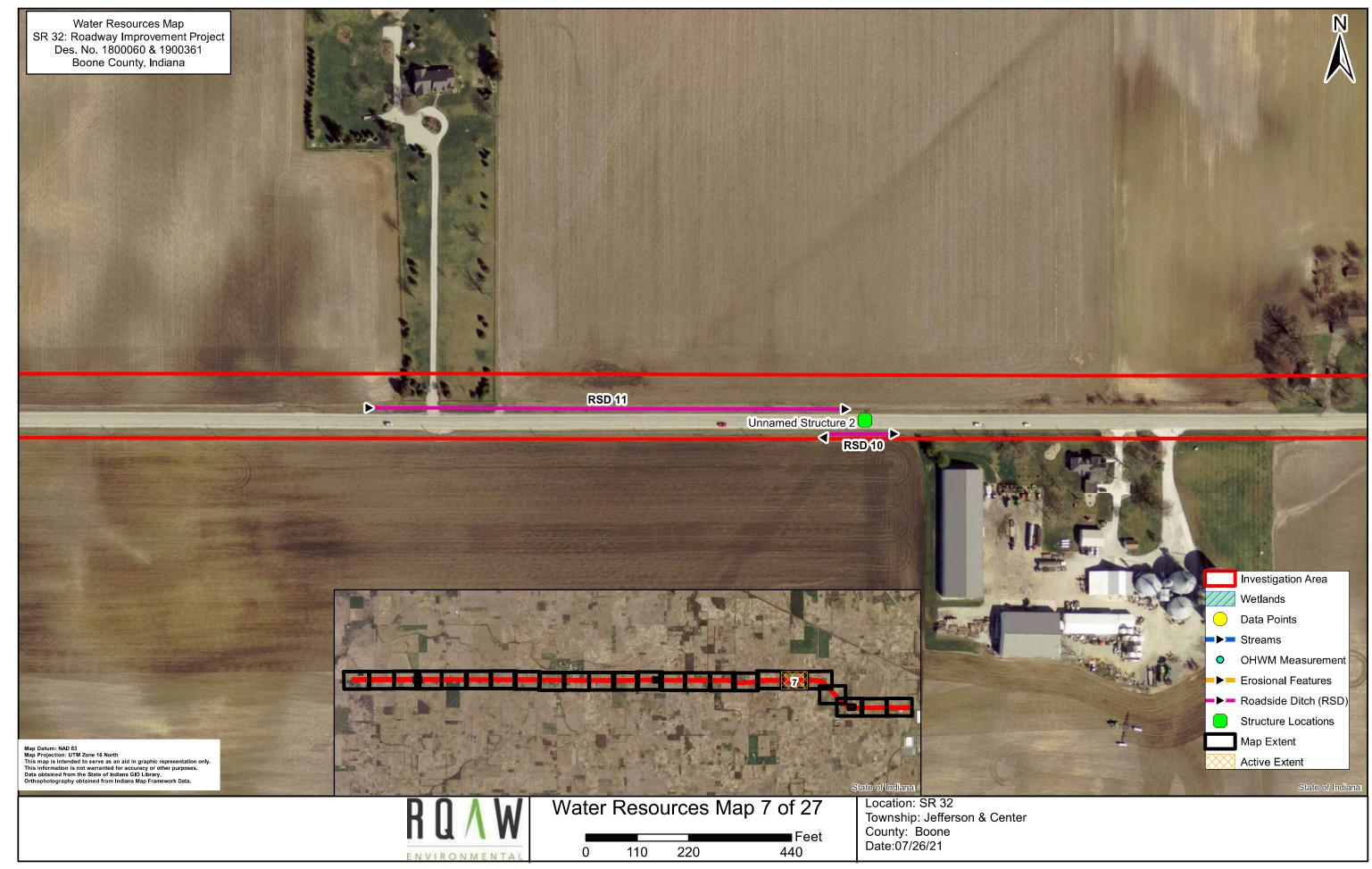





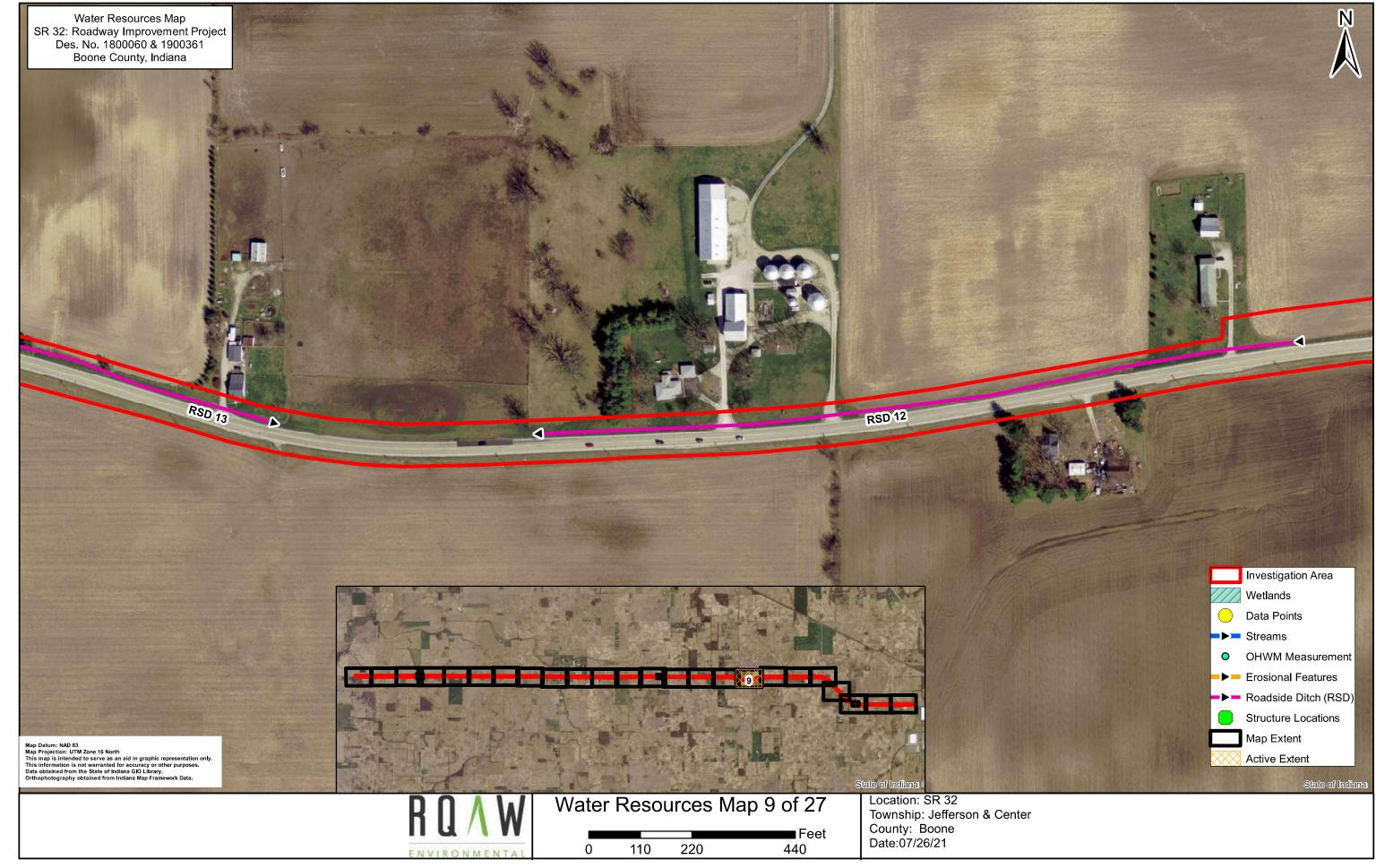


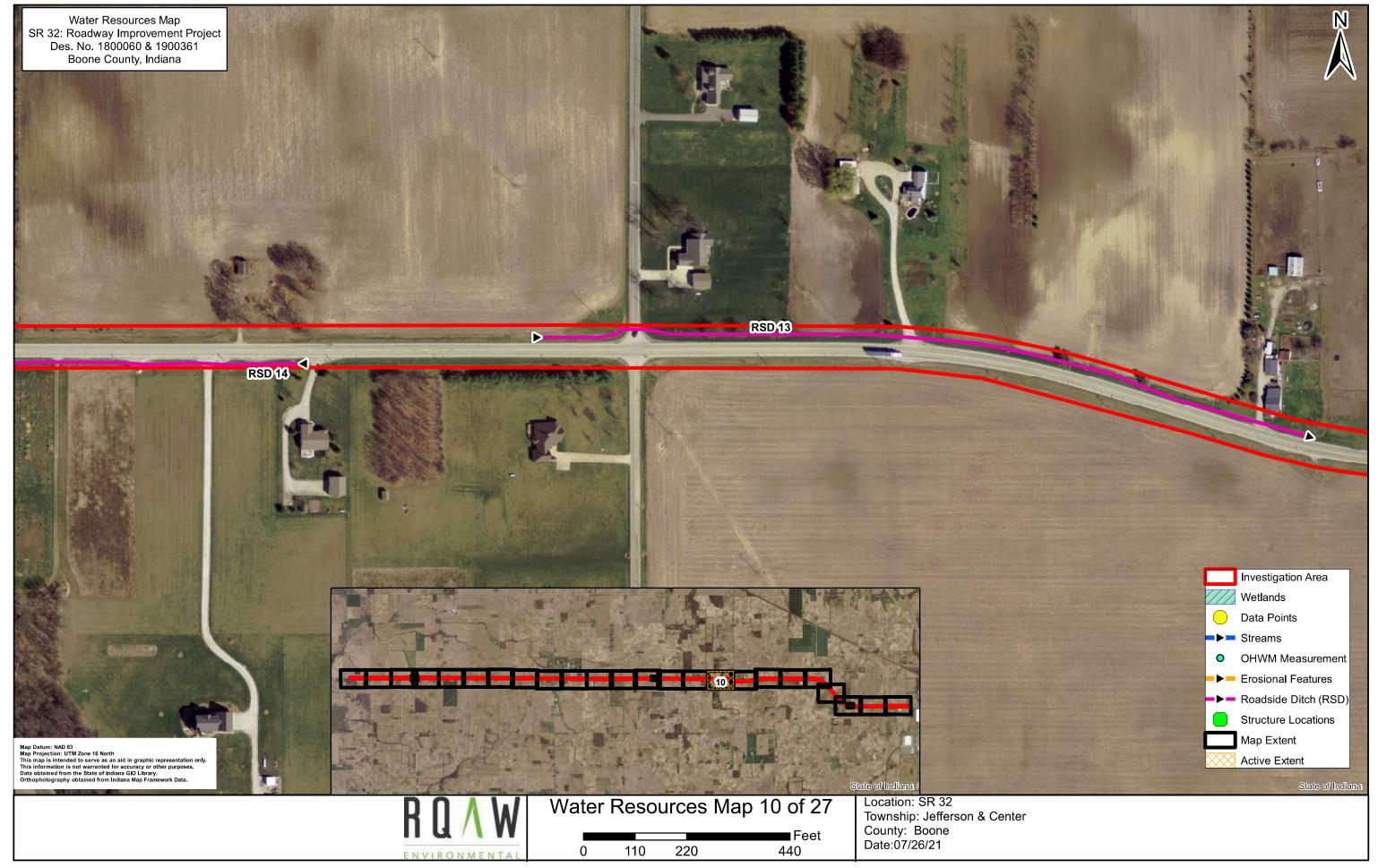


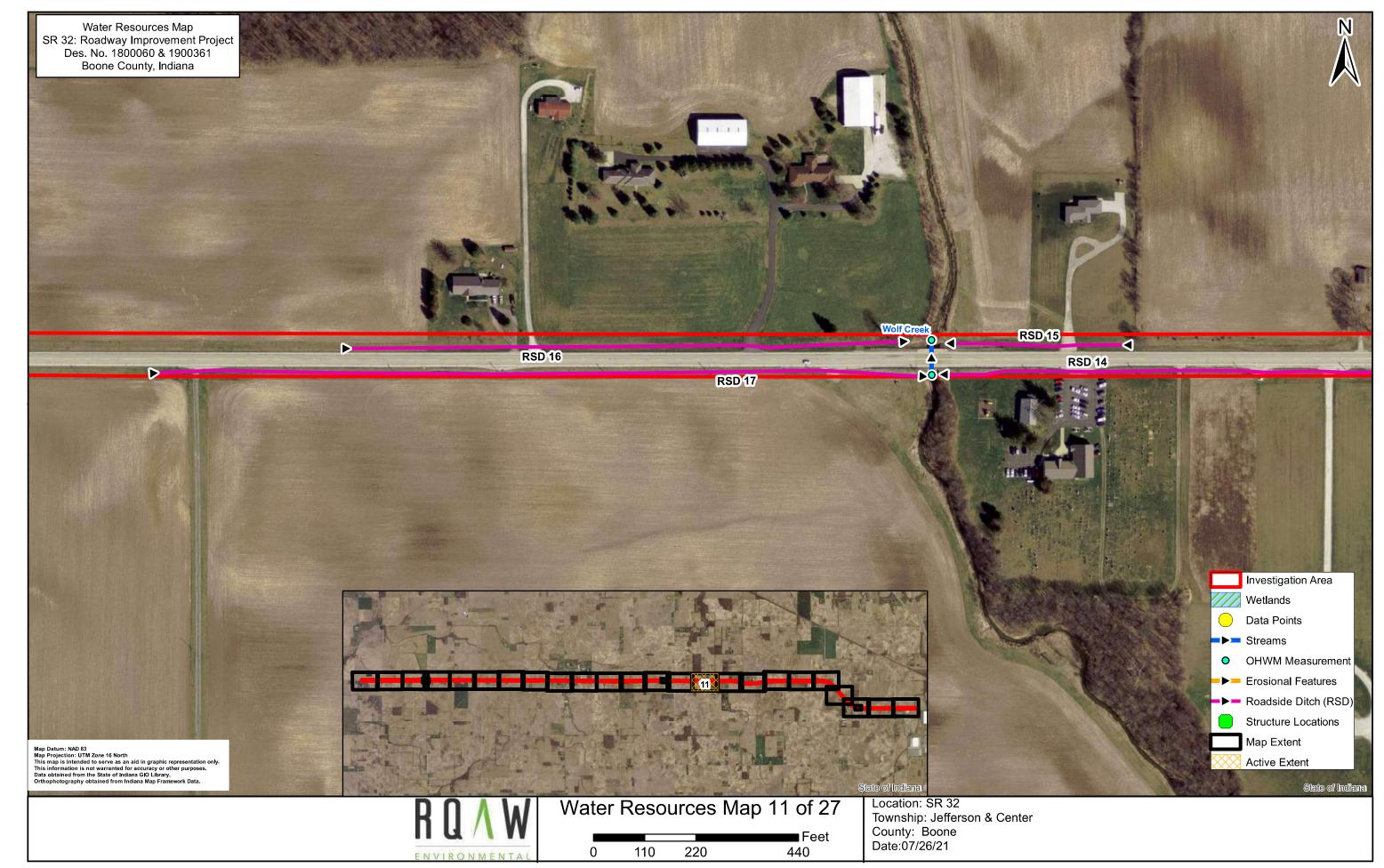


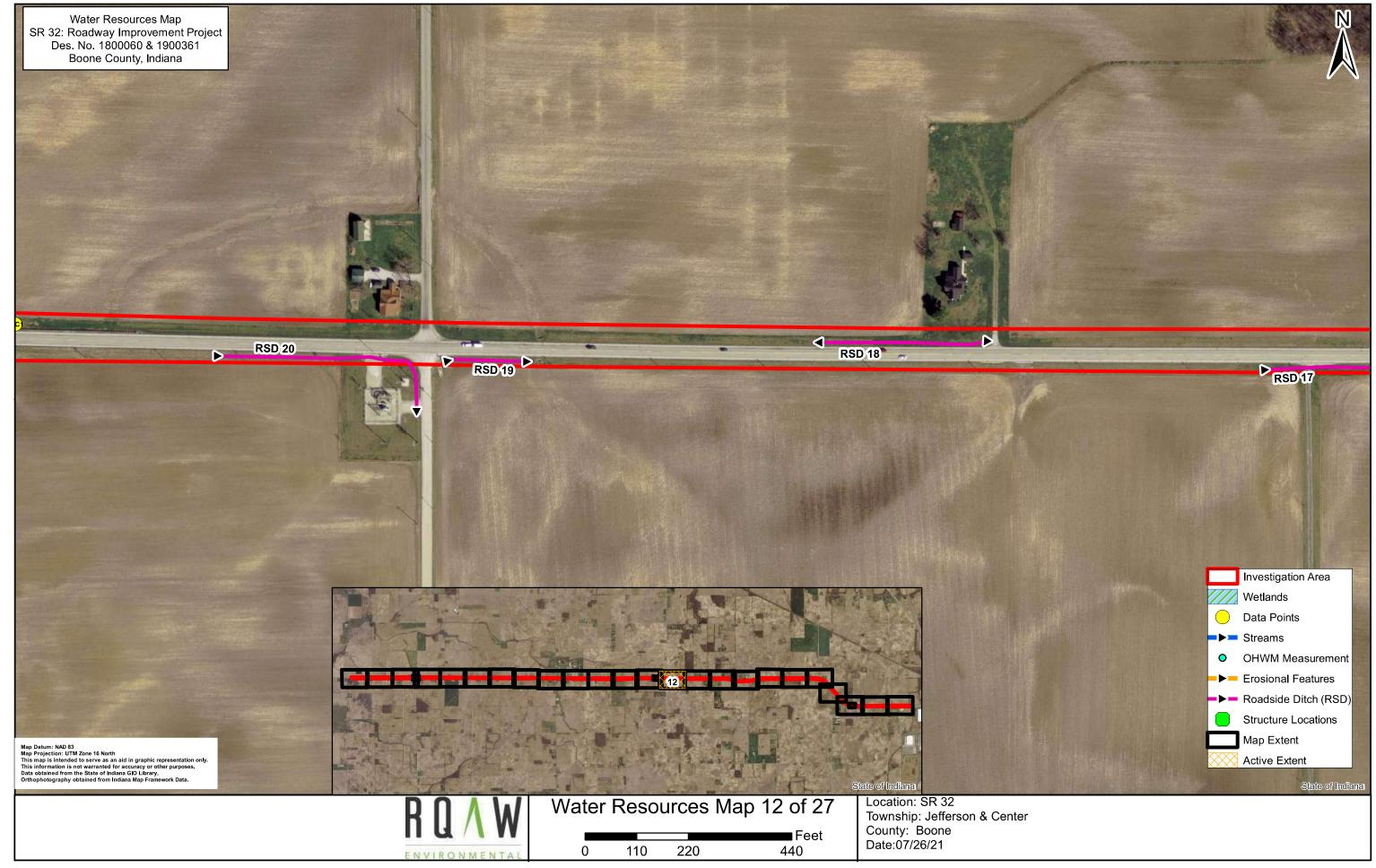


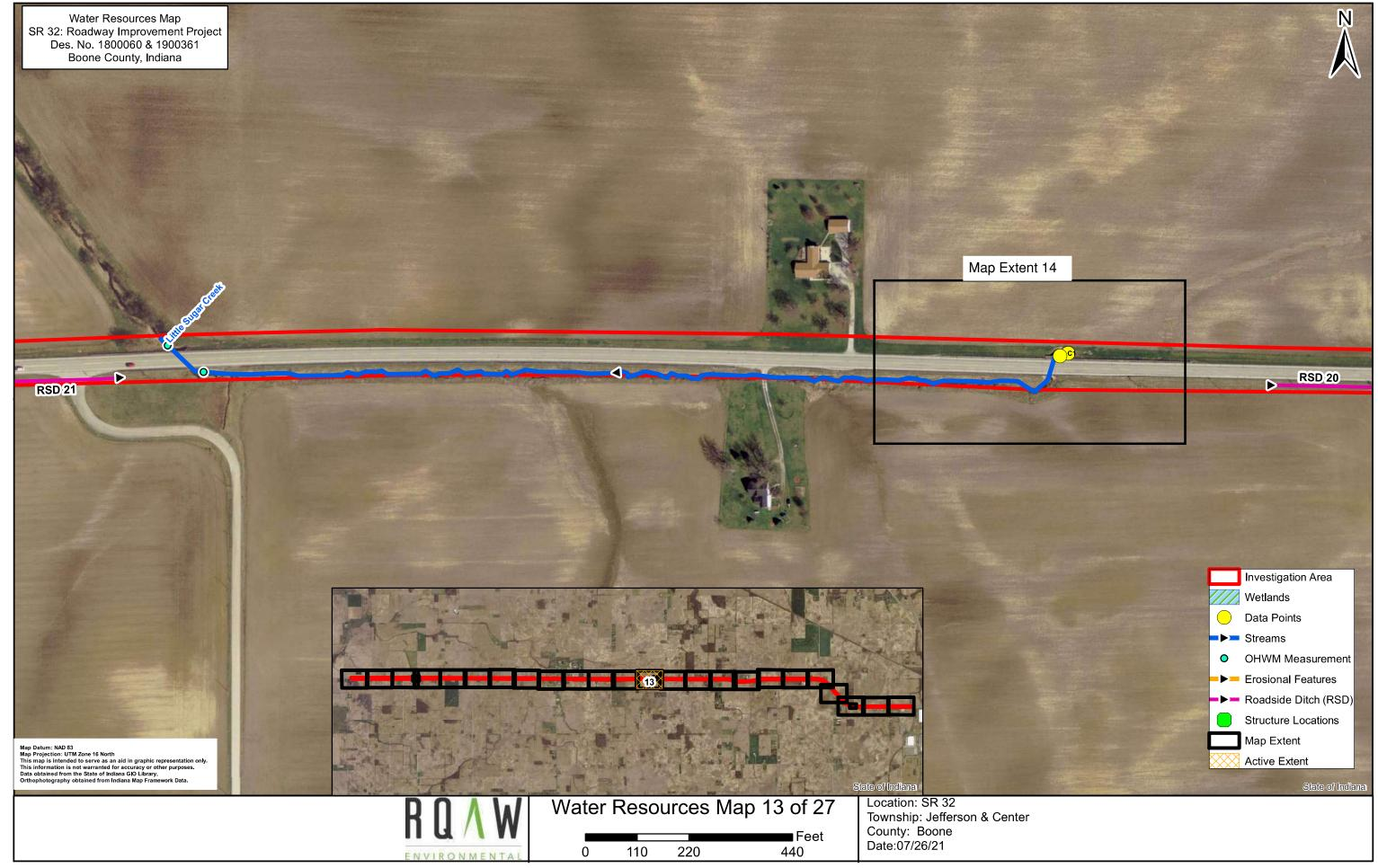


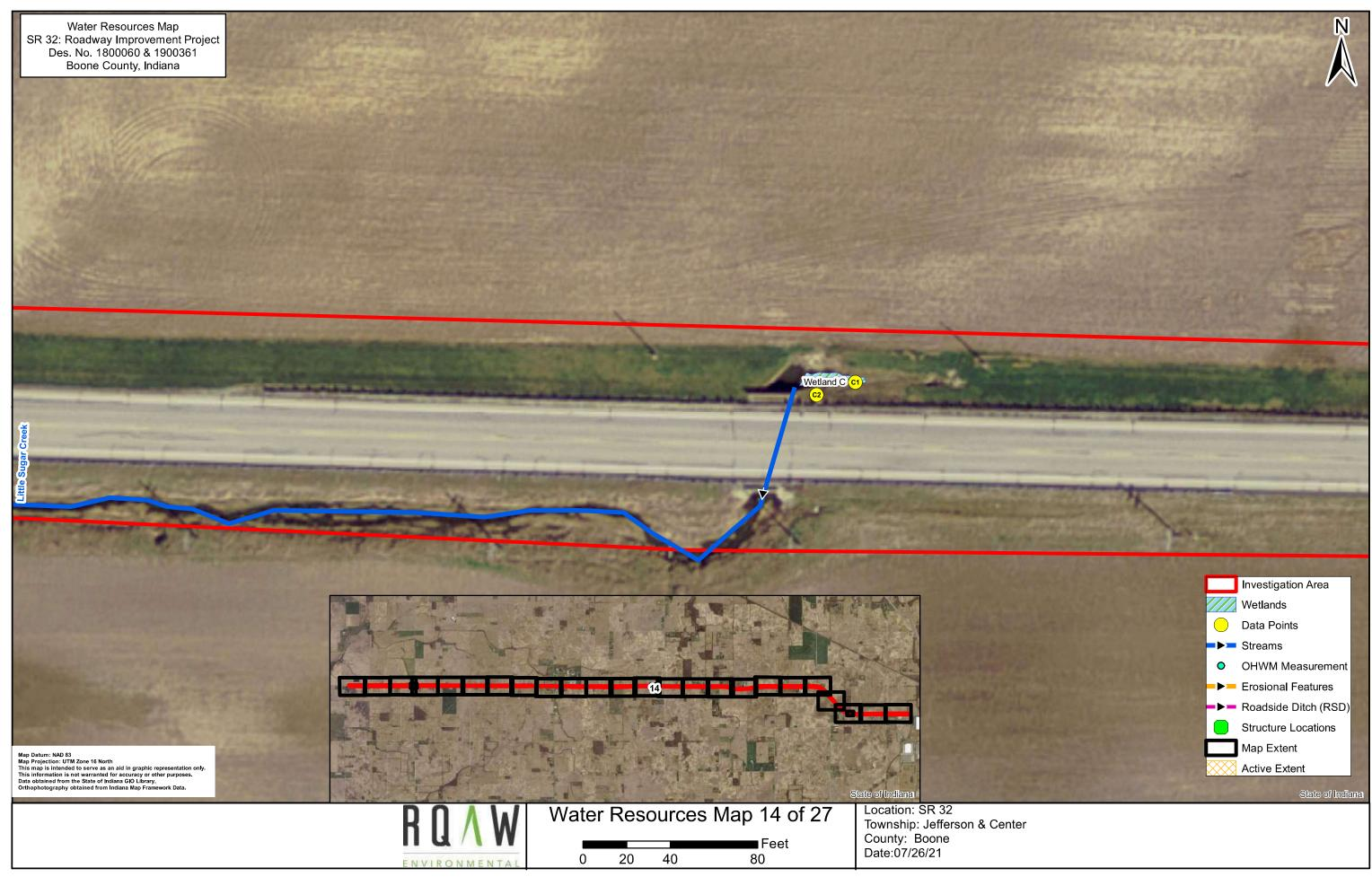


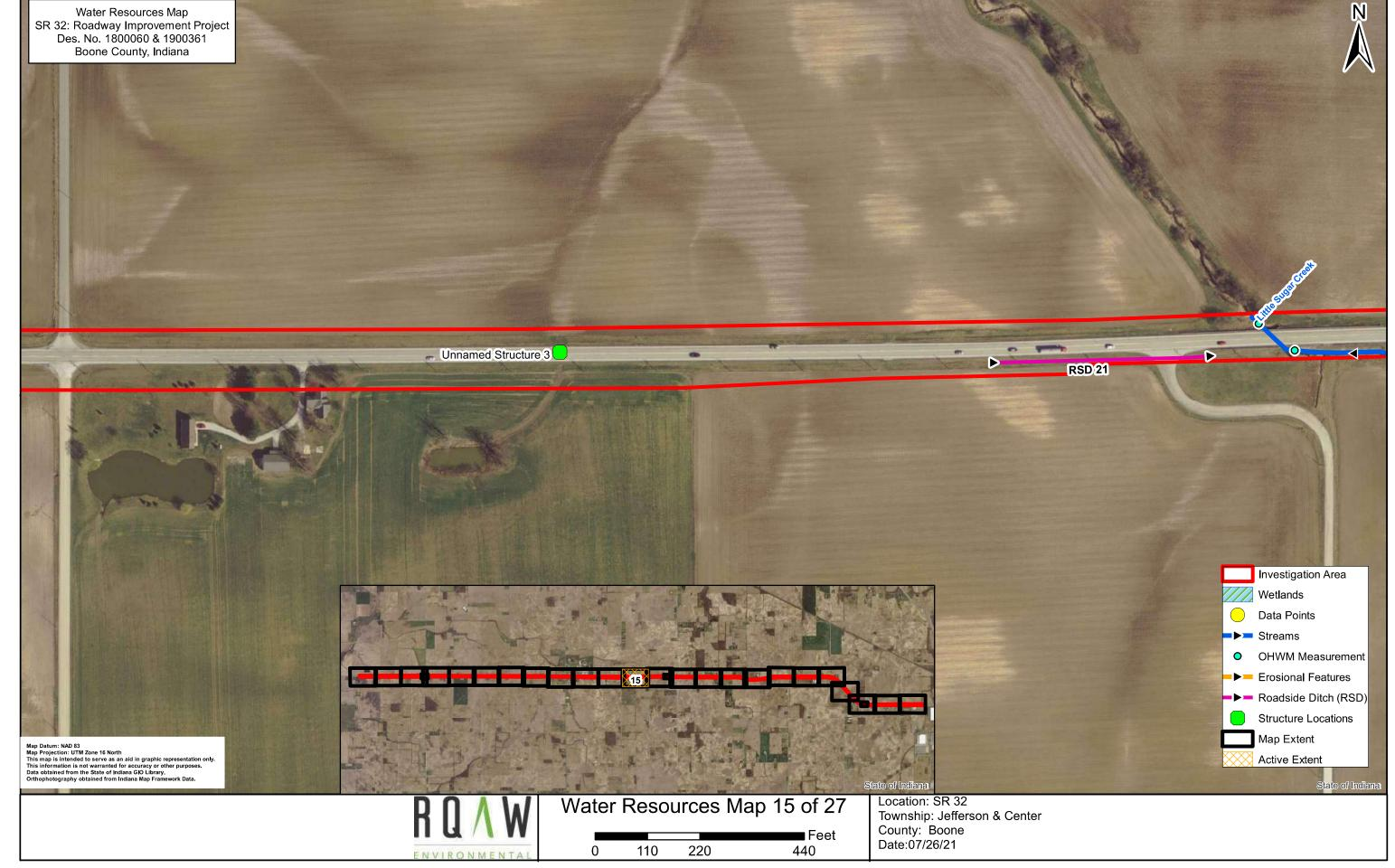


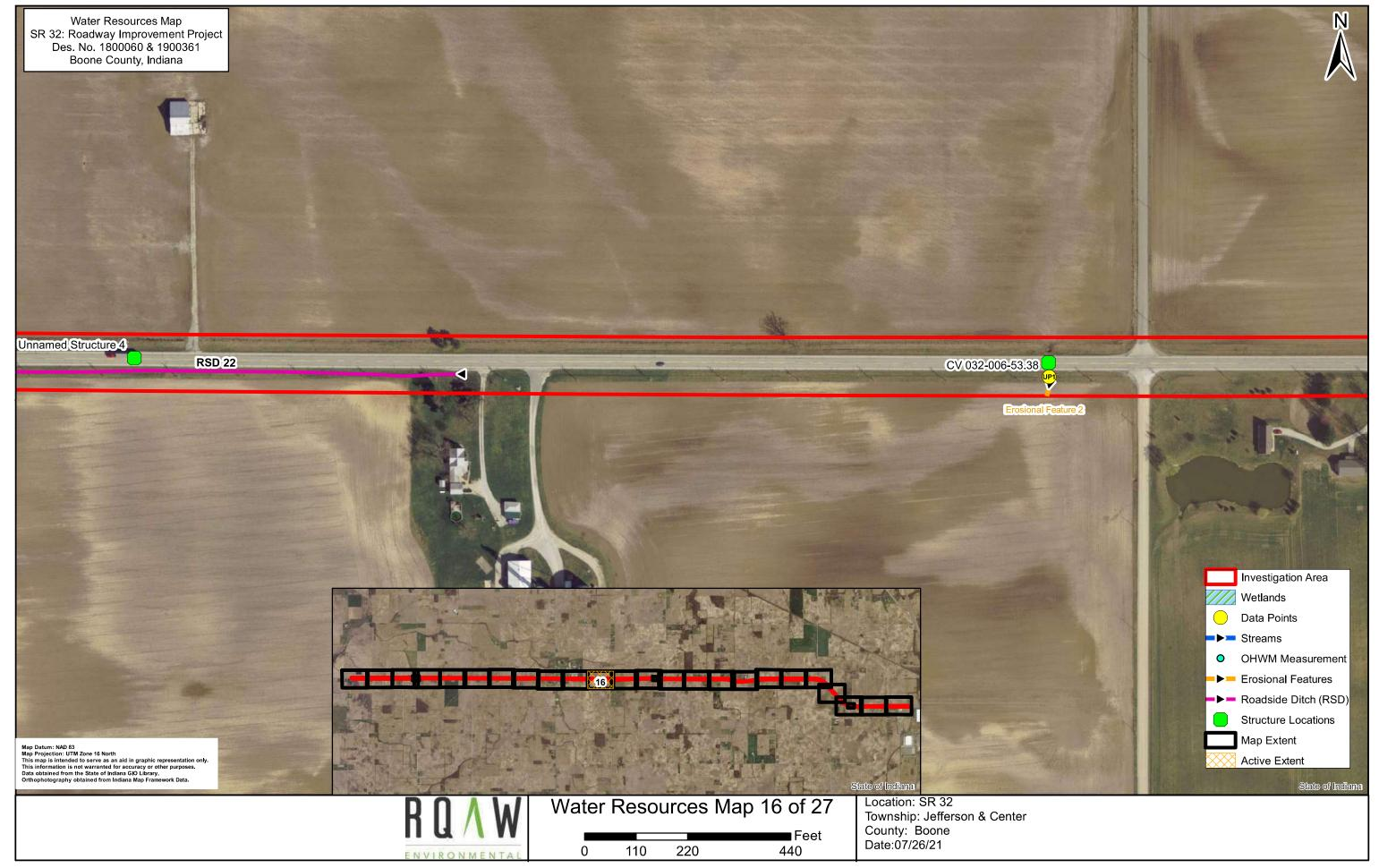


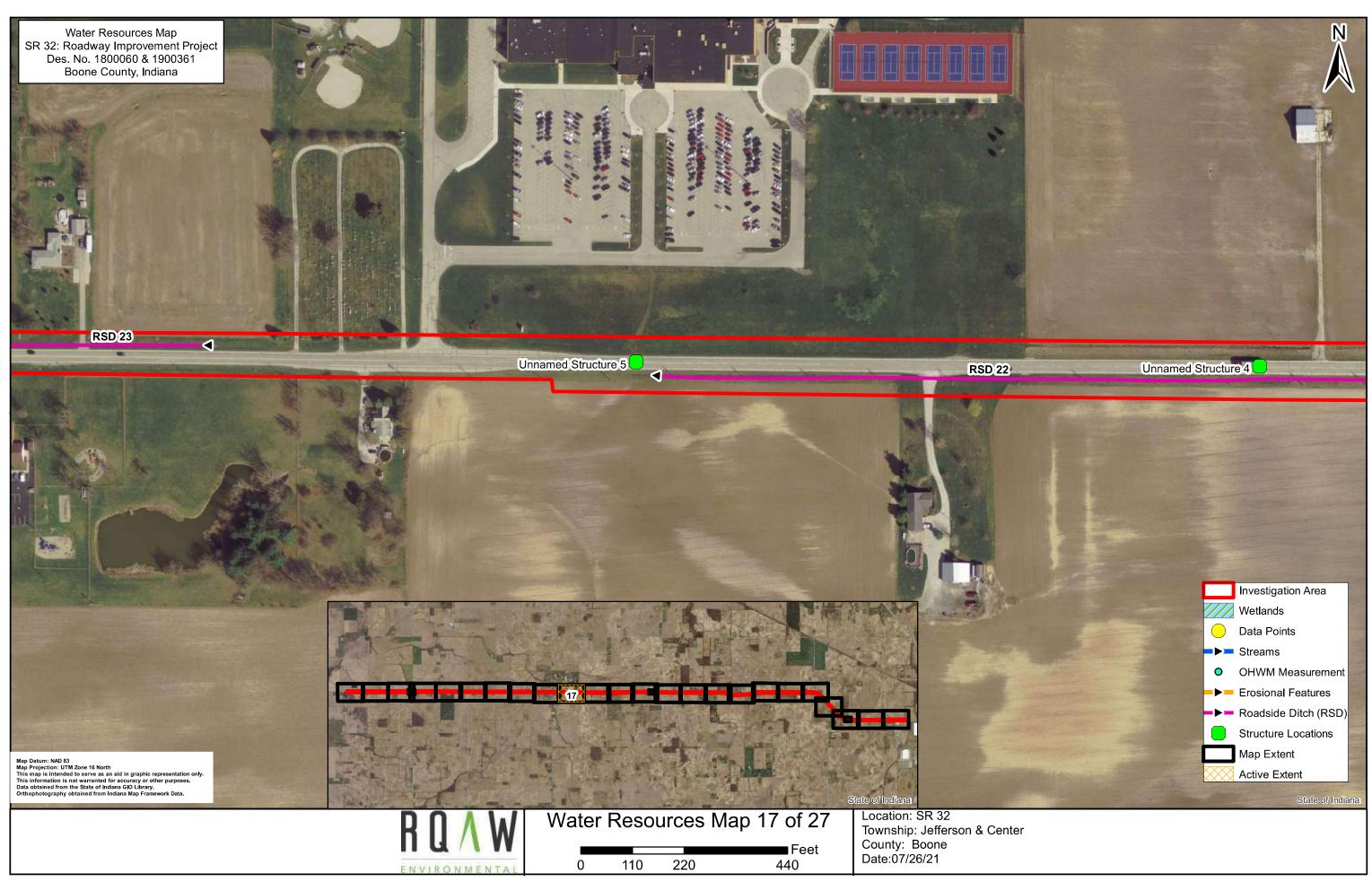


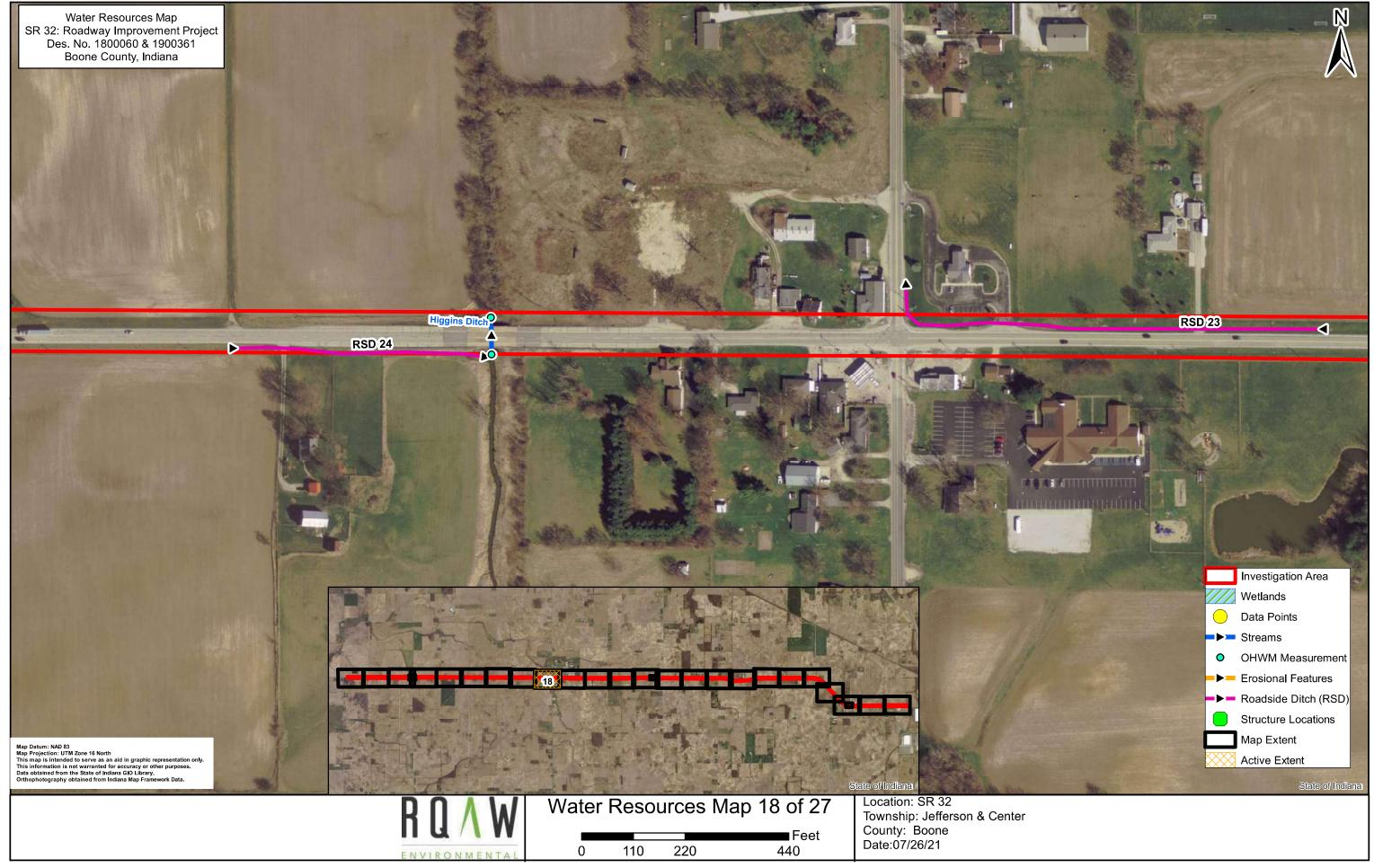


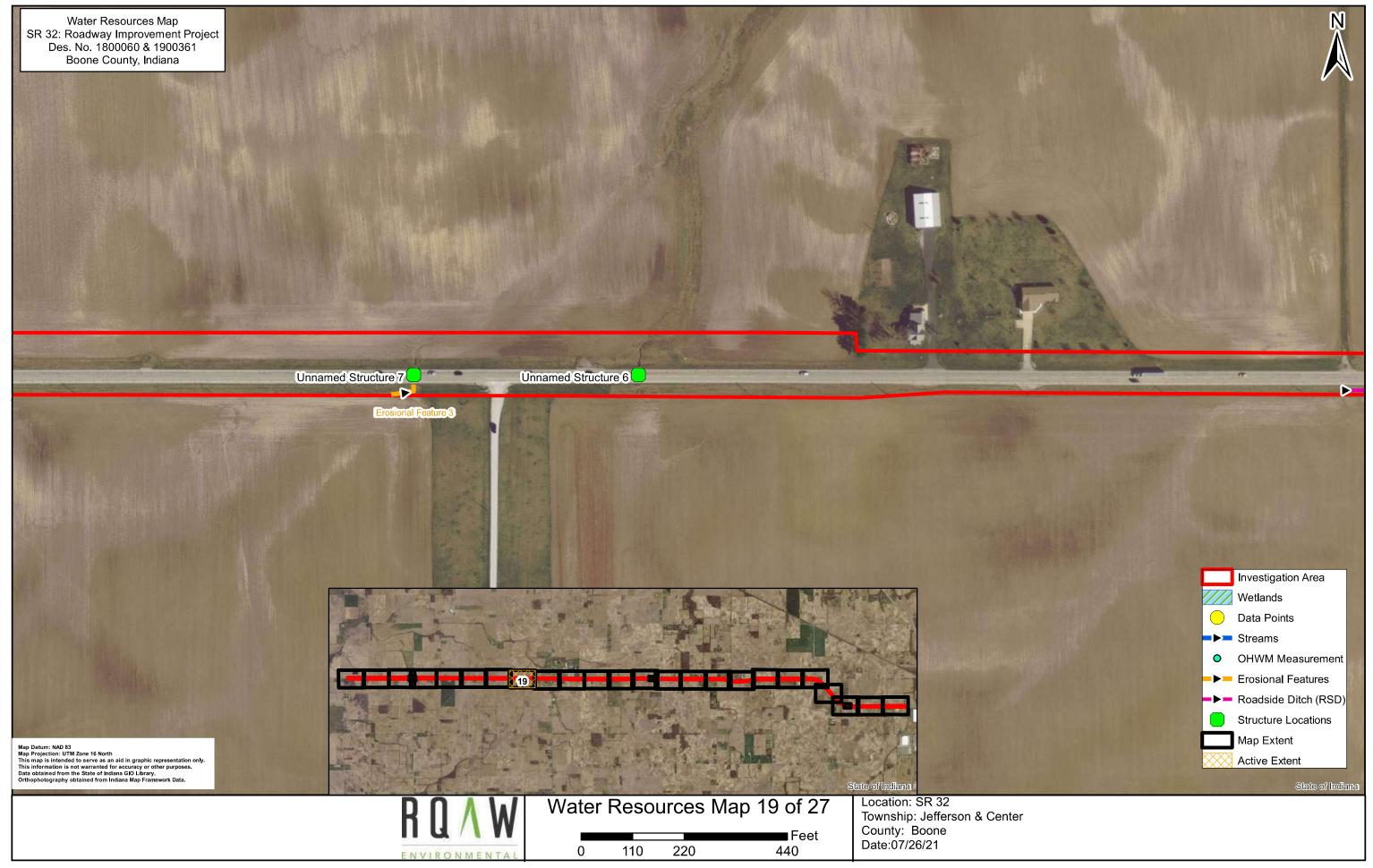


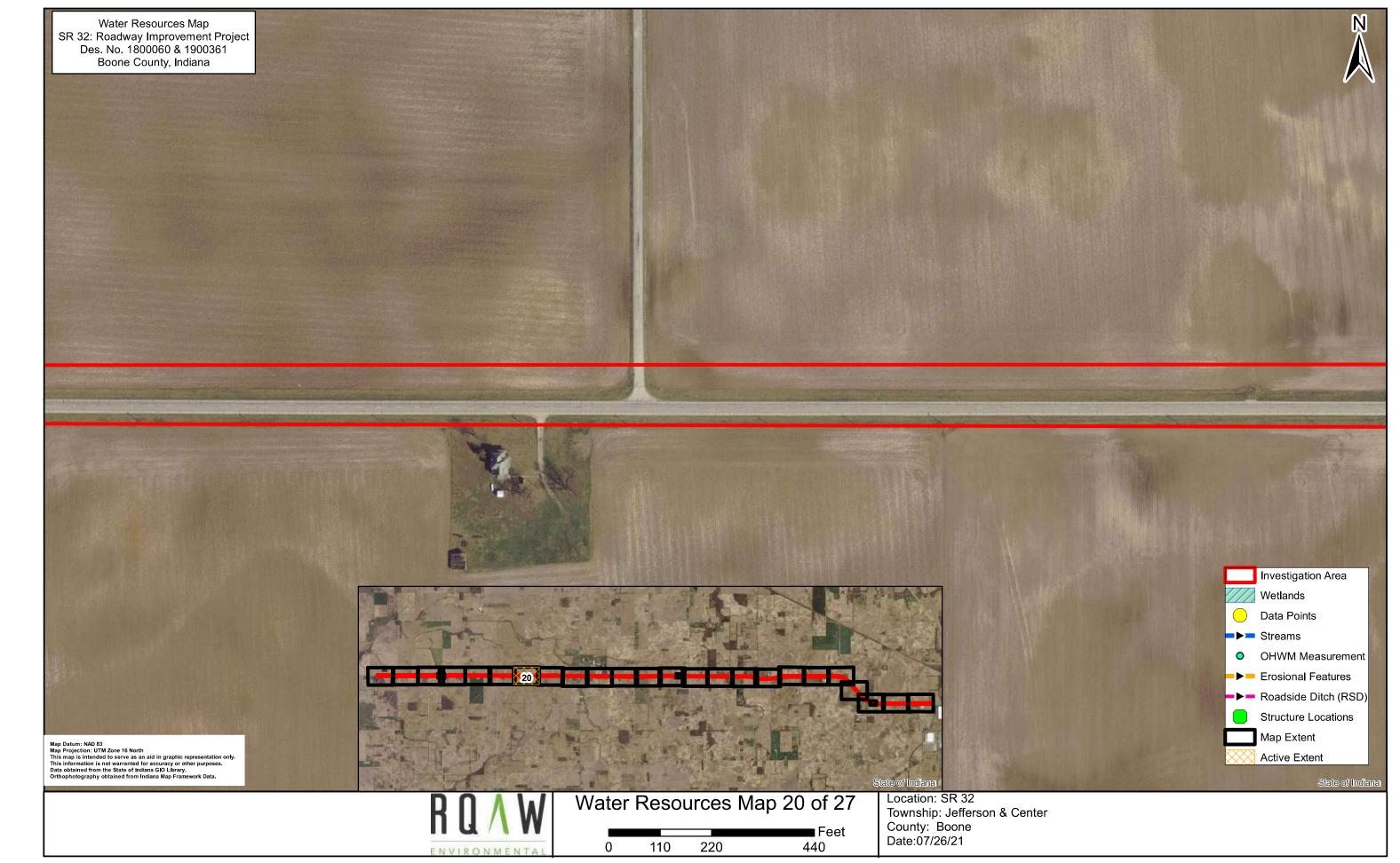


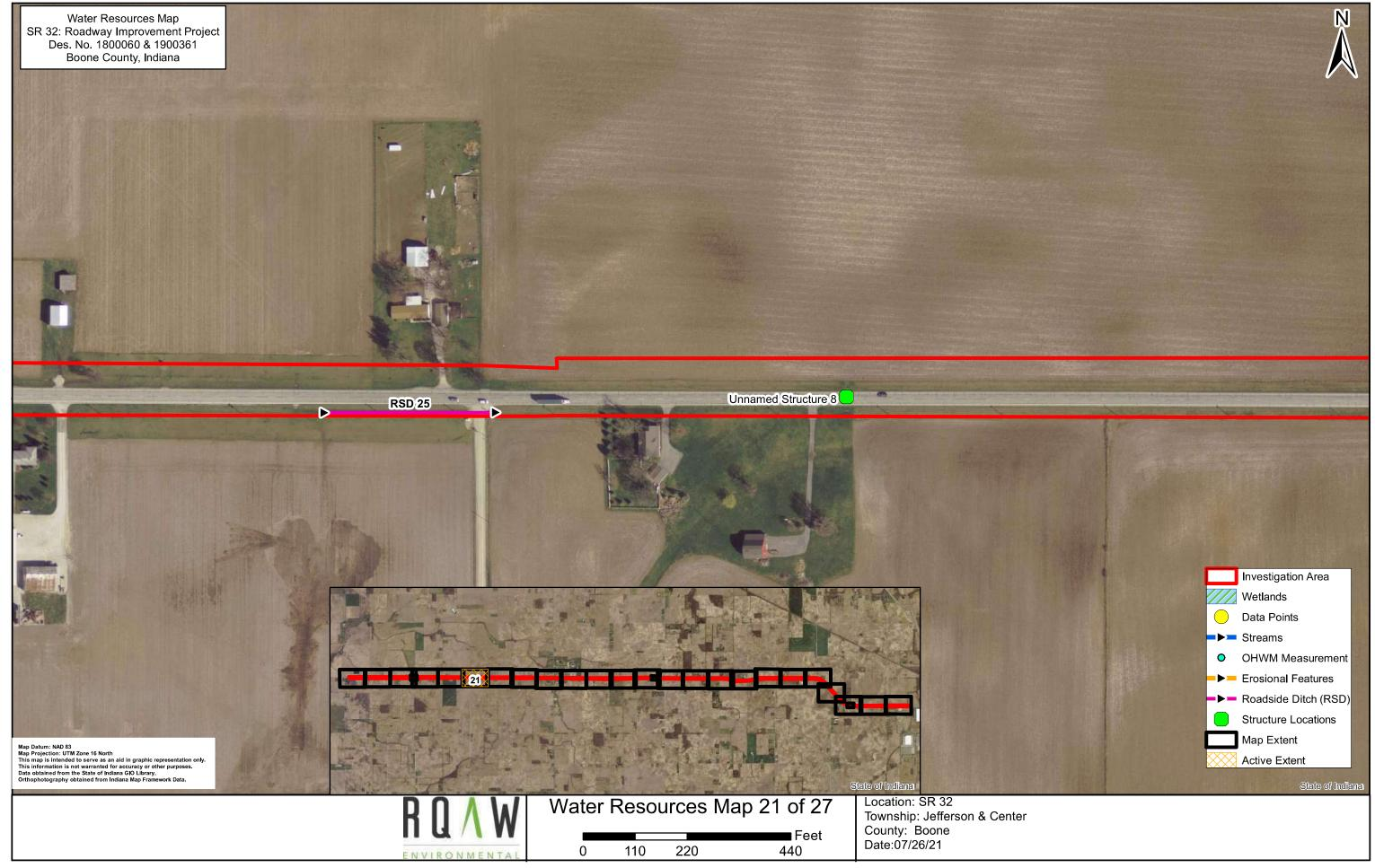


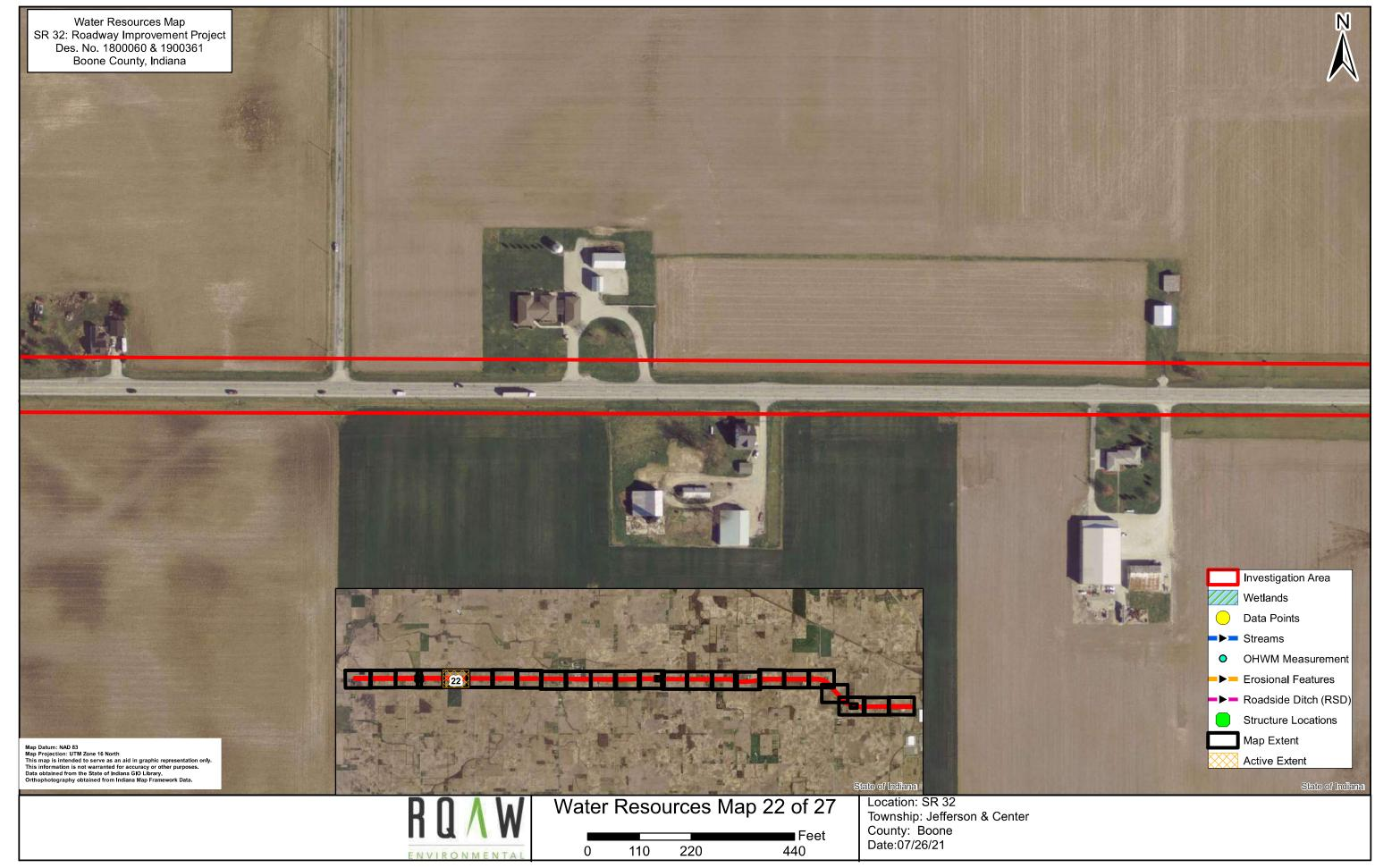


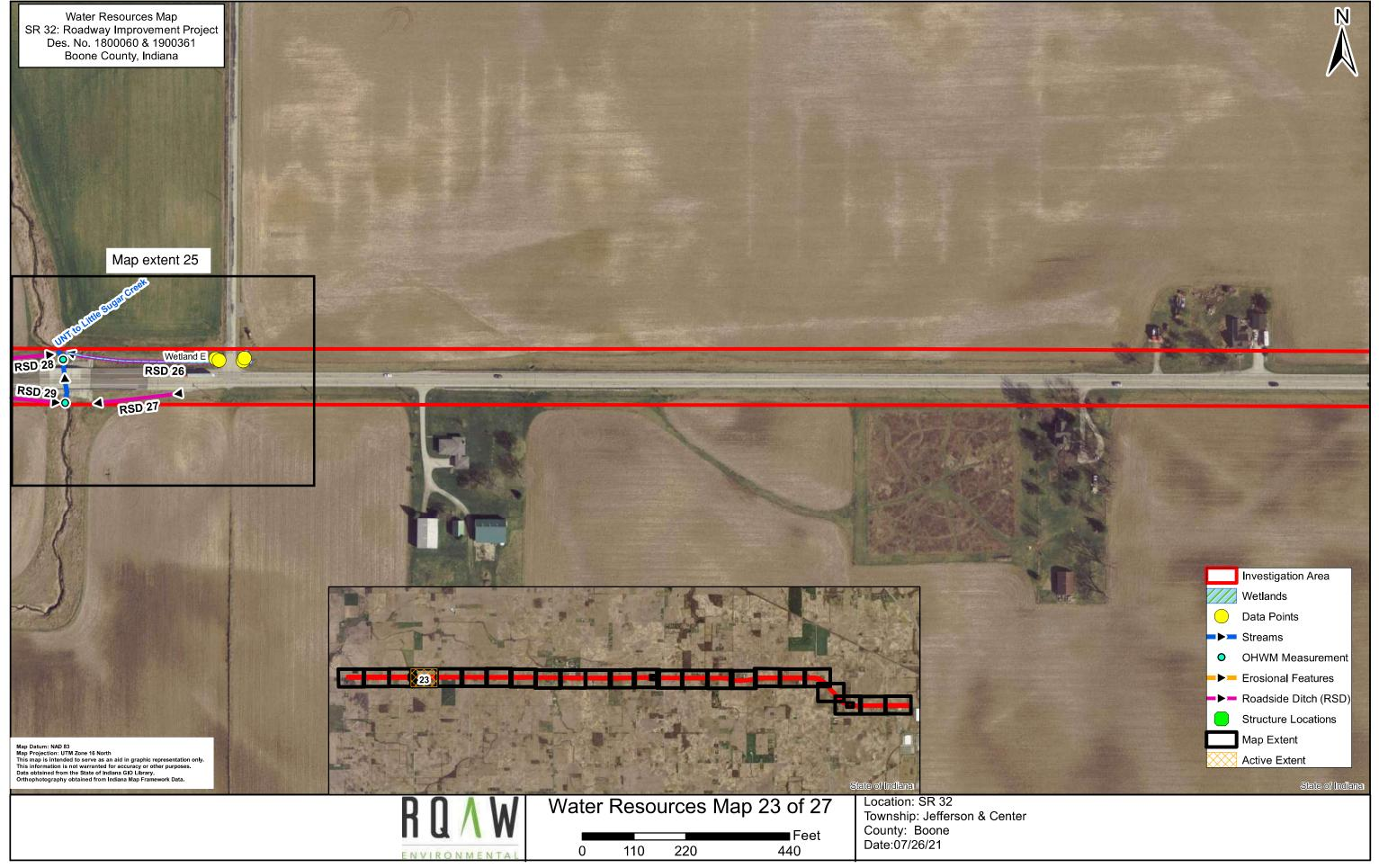


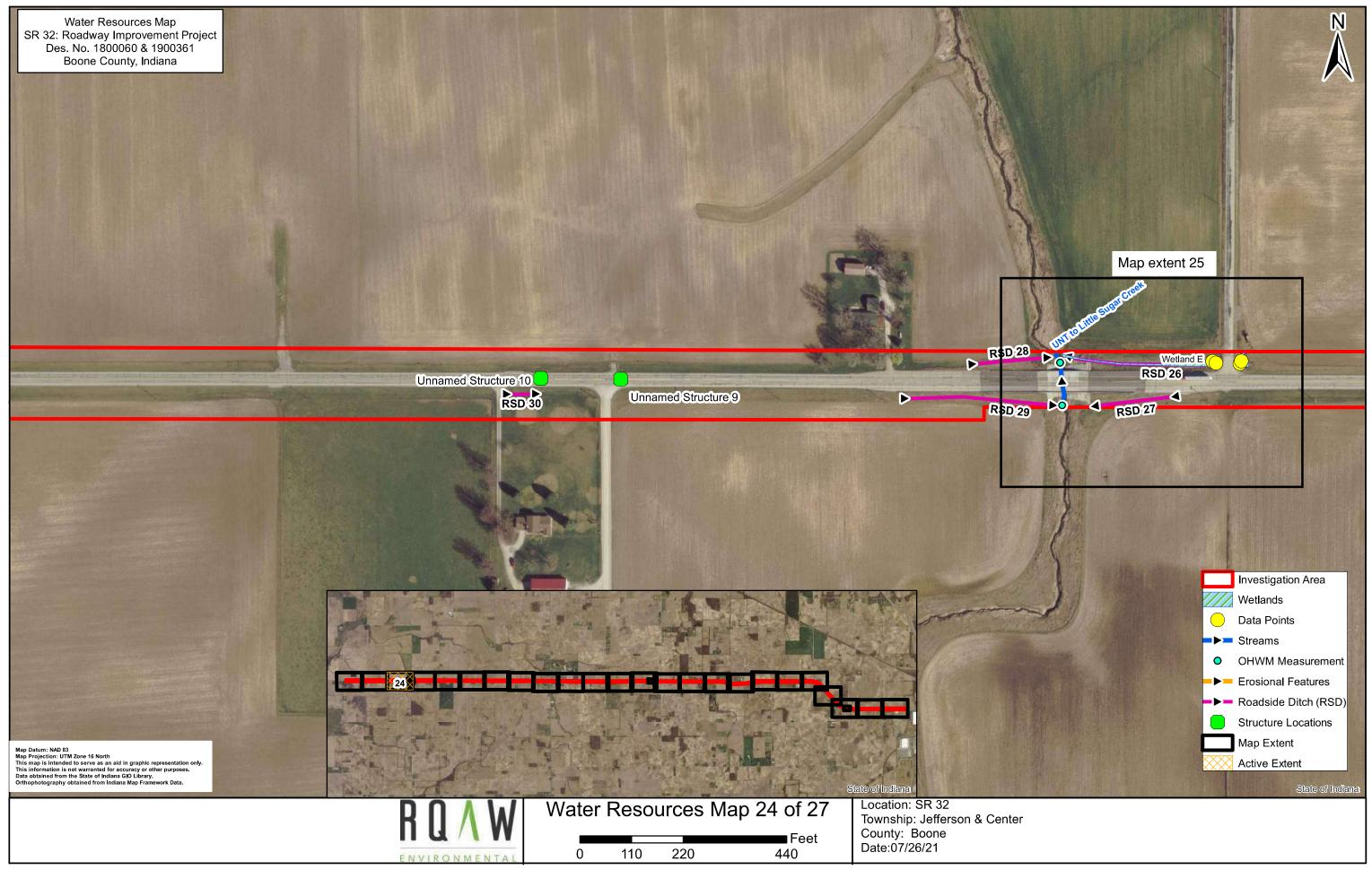


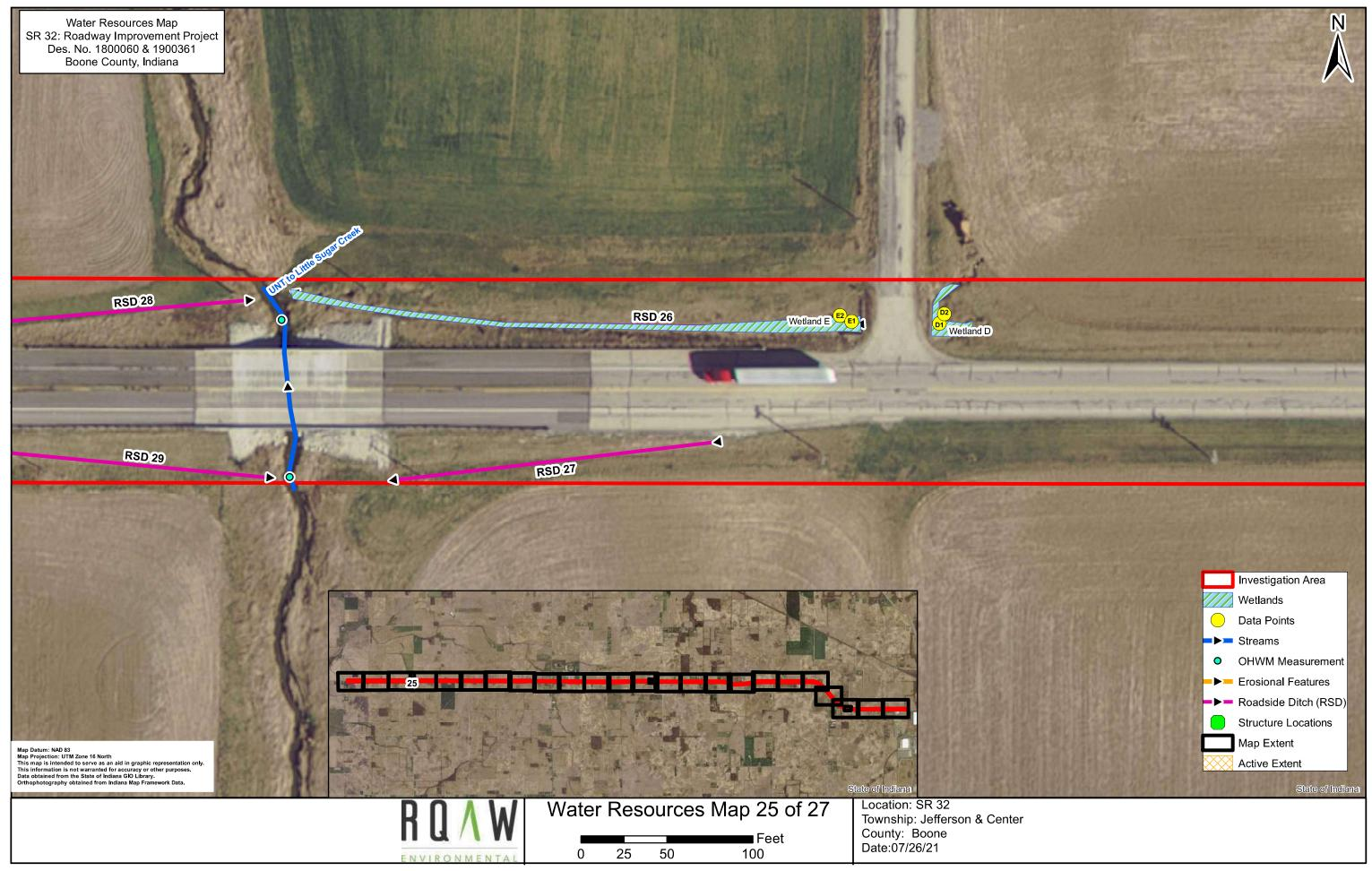


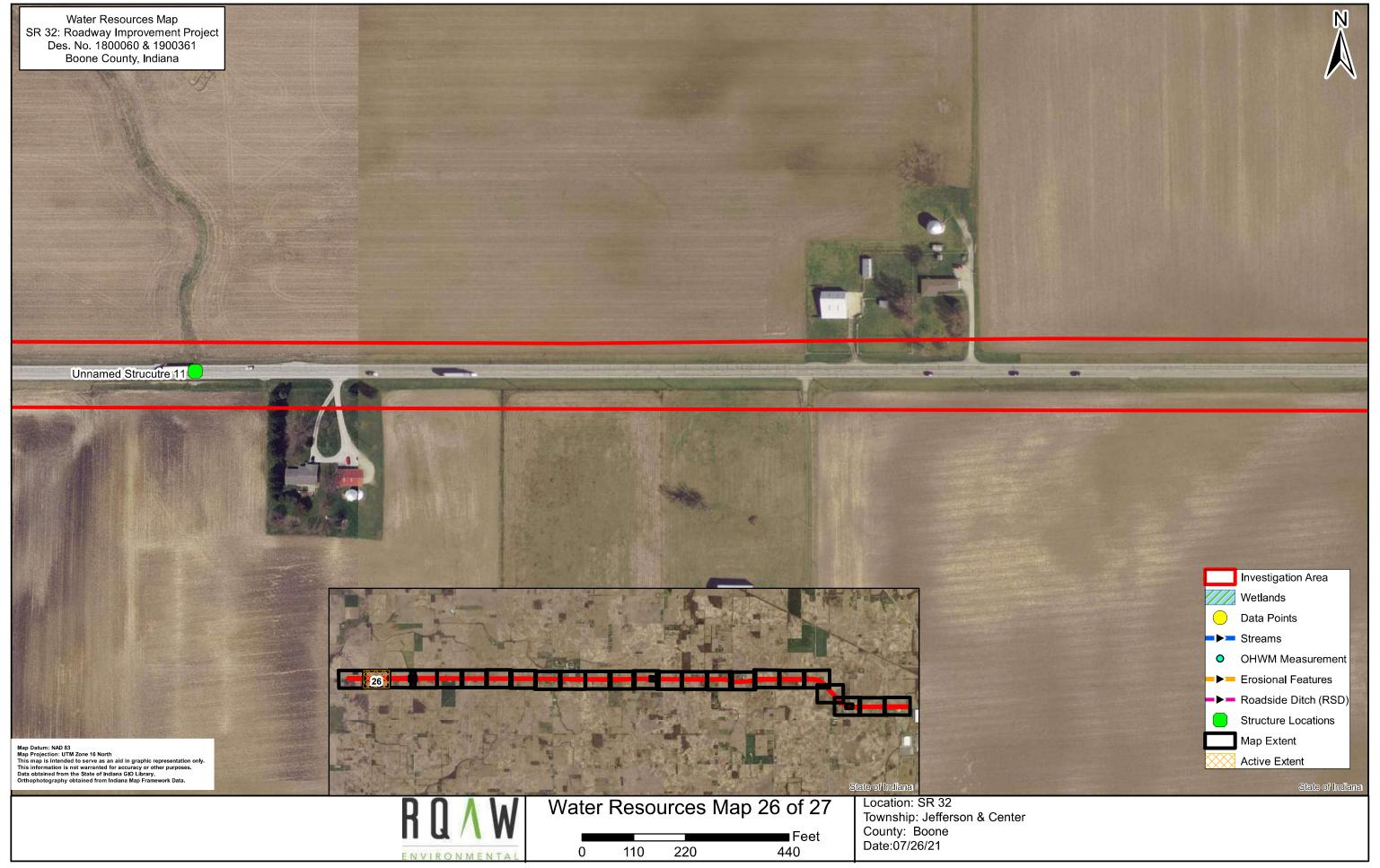


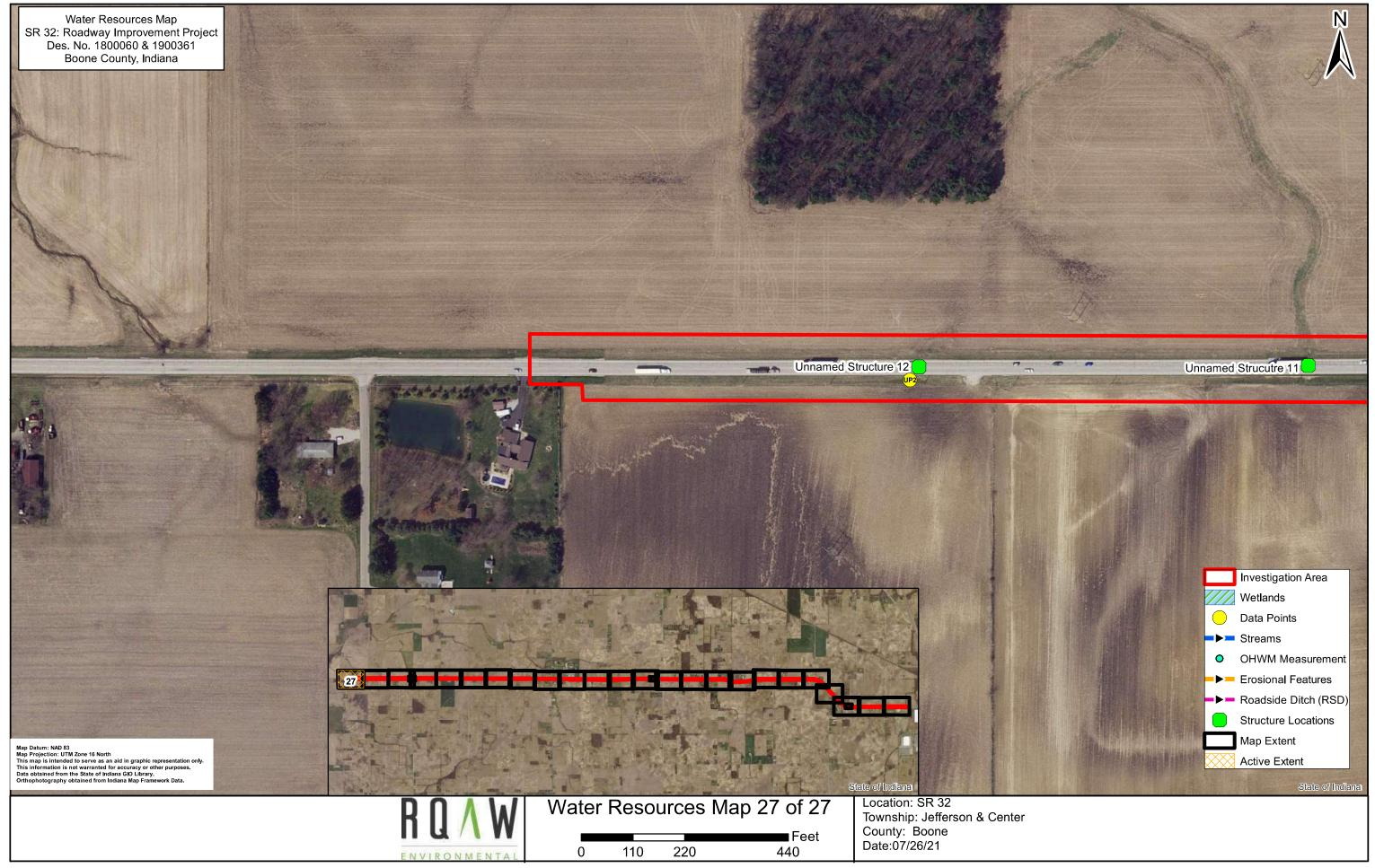












### Appendix 2 - PRELIMINARY JURISDICTIONAL DETERMINATION (PJD) FORM

### **BACKGROUND INFORMATION**

### **A. REPORT COMPLETION DATE FORPJD:** September 15, 2021

**B.** NAME AND ADDRESS OF PERSON REQUESTING PJD: Harlan Ford, RQAW Corporation, 8770 North Street, Suite 110, Fishers, IN. 46038

### **C.** DISTRICT OFFICE, FILE NAME, AND NUMBER:

### **D.** PROJECT LOCATION(S) AND BACKGROUNDINFORMATION:

Des No's 1800060 & 1900361

The Federal Highway Administration (FHWA) and the Indiana Department of Transportation (INDOT) Crawfordsville District propose to proceed with a roadway improvement project located on State Road (SR) 32 from 3.69 miles W. of SR 75 to 0.5 miles W. of I-65 in Boone County, Indiana. The preferred alternative involves a functional Hot Mix Asphalt (HMA) minor structural overlay and the addition of 4 passing lanes (2 eastbound (EB) and 2 westbound (WB) that will each be approximately 1 mile long. The HMA overlay project will be located on SR 32 0.05 mi W of SR 75 to 0.5 mi W of I-65 and the added passing lanes project will be located on SR 32 from 3.69 mi W of SR 75 to 2.47 mi W of I-65. The proposed improvements will involve 6.62 miles of mill and resurface and approximately 4 miles of added passing lanes. This project will perpetuate existing drainage where possible. There are several locations where the ditches are no longer defined. Proposed ditches will be developed in these areas during the design process. Also, new ditches will be established and required in the passing lane areas. The proposed cross section for SR 32 within the HMA overlay portion will include two 12 foot wide travel lanes with 3 foot wide paved shoulders. In the 4 areas where the passing lanes will be installed, the cross section will include three 12 foot wide travel lanes with 3 foot paved shoulder. In addition, thirteen small structures are proposed to be replaced as part of this project.

# (USE THE TABLE BELOW TO DOCUMENT MULTIPLE AQUATIC RESOURCES AND/OR AQUATIC RESOURCES AT DIFFERENT SITES)

State: Indiana County/parish/borough: Boone

City: Lebanon, IN

Center coordinates of site (lat/long in degree decimal format):

Lat.: 40.05420° N Long.: -86.60085° W

Universal Transverse Mercator: 16N 534044 E 443849 N Name of nearest waterbody: Sanitary Ditch

### **E.** REVIEW PERFORMED FOR SITE EVALUATION (CHECK ALL THAT APPLY):

Office (Desk) Determination. Date:

Field Determination. Date(s):

#### TABLE OF AQUATIC RESOURCES IN REVIEW AREA WHICH "MAY BE" SUBJECT TO REGULATORY JURISDICTION.

Site number	Latitude (decimal degrees)	Longitude (decimal degrees)	Estimated amount of aquatic resource in review area (acreage and linear feet, if applicable)	Type of aquatic resource (i.e., wetland vs. non-wetland waters)	Geographic authority to which the aquatic resource "may be" subject (i.e., Section 404 or Section 10/404)
Sanitary Ditch	40.04674	-86.49890	187.60lft./0.025 ac.	Non-wetland	Non Section 10/Section404
Deer Creek	40.04672	-86.51357	44.10lft./0.003 ac.	Non-wetland	Non Section 10/Section404
Wolf Creek	40.05416	-86.56954	118.06lft./0.013 ac.	Non-wetland	Non Section 10/Section404
Little Sugar Creek	40.05417	-86.58984	2,677.75lft./0.184 ac.	Non-wetland	Non Section 10/Section404
Higgins Ditch	40.05449	-86.62284	116.011ft./0.026 ac.	Non-wetland	Non Section 10/Section404
UNT to Little Sugar Creek	40.05472	-86.66828	162.70lft./0.011 ac.	Non-wetland	Non Section 10/Section404
Wetland A	40.04682	-86.51822	0.022 ac.	Wetland	Non Section 10/Section404
Wetland B	40.04682	-86.51847	0.001 ac.	Wetland	Non Section 10/Section404
Wetland C	40.05429	-86.58506	0.005 ac.	Wetland	Non Section 10/Section404
Wetland D	40.05473	-86.66690	0.011 ac.	Wetland	Non Section 10/Section404
Wetland E	40.05473	-86.66769	0.054 ac.	Wetland	Non Section 10/Section404

- The Corps of Engineers believes that there may be jurisdictional aquatic resources in the review area, and the requestor of this PJD is hereby advised of his or her option to request and obtain an approved JD (AJD) for that review area based on an informed decision after having discussed the various types of JDs and their characteristics and circumstances when they may be appropriate.
- 2) In any circumstance where a permit applicant obtains an individual permit, or a Nationwide General Permit (NWP) or other general permit verification requiring "pre- construction notification" (PCN), or requests verification for a non-reporting NWP or other general permit, and the permit applicant has not requested an AJD for the activity, the permit applicant is hereby made aware that: (1) the permit applicant has elected to seek a permit authorization based on a PJD, which does not make an official determination of jurisdictional aquatic resources; (2) the applicant has the option to request an AJD before accepting the terms and conditions of the permit authorization, and that basing a permit authorization on an AJD could possibly result in less compensatory mitigation being required or different special conditions; (3) the applicant has the right to request an individual permit rather than accepting the terms and conditions of the NWP or other general permit authorization; (4) the applicant can accept a permit authorization and thereby agree to comply with all the terms and conditions of that permit, including whatever mitigation requirements the Corps has determined to be necessary; (5) undertaking any activity in reliance upon the subject permit authorization without requesting an AJD constitutes the applicant's acceptance of the use of the PJD; (6) accepting a permit authorization (e.g., signing a proffered individual permit) or undertaking any activity in reliance on any form of Corps permit authorization based on a PJD constitutes agreement that all aquatic resources in the review area affected in any way by that activity will be treated as jurisdictional, and waives any challenge to such jurisdiction in any administrative or judicial compliance or enforcement action, or in any administrative appeal or in any Federal court; and (7) whether the applicant elects to use either an AJD or a PJD, the JD will be processed as soon as practicable. Further, an AJD, a proffered individual permit (and all terms and conditions contained therein), or individual permit denial can be administratively appealed pursuant to 33 C.F.R. Part 331. If, during an administrative appeal, it becomes appropriate to make an official determination whether geographic jurisdiction exists over aquatic resources in the review area, or to provide an official delineation of jurisdictional aquatic resources in the review area, the Corps will provide an AJD to accomplish that result, as soon as is practicable. This PJD finds that there "may be" waters of the U.S. and/or that there "may be" navigable waters of the U.S. on the subject review area, and identifies all aquatic features in the review area that could be affected by the proposed activity, based on the following information:

#### SUPPORTING DATA. Data reviewed for PJD (check all that apply)

Checked items should be included in subject file. Appropriately reference sources below where indicated for all checked items:

Maps, plans, plots or plat submitted by or on behalf of the PJD requestor:
Maps: <u>Indiana GIO Library, IndianaMap, USGS, NWI</u>
<ul> <li>Data sheets prepared/submitted by or on behalf of the PJD requestor.</li> <li>Office concurs with data sheets/delineation report.</li> <li>Office does not concur with data sheets/delineation report. Rationale:</li> </ul>
Data sheets prepared by the Corps:
Corps navigable waters' study:
<ul> <li>U.S. Geological Survey Hydrologic Atlas: <u>USGS-TNM-NHD</u>: <u>Data Refreshed October</u>, 2020</li> <li>USGS NHD data.</li> <li>USGS 8 and 12 digit HUC maps.</li> </ul>
U.S. Geological Survey map(s). Cite scale & quad name: <u>Shannondale, Hazelrigg, and Lebanon/ 1:24,000</u> .
Natural Resources Conservation Service Soil Survey. Citation: <u>NRCS Web Soil Survey</u> : <u>Boone County</u> .
National wetlands inventory map(s). Cite name: <u>USFWS NWI Data: Boone County</u> .
State/local wetland inventory map(s):
FEMA/FIRM maps: FEMA/FIRM Boone County, Indiana
100-year Floodplain Elevation is:       .(National Geodetic Vertical Datum of 1929)         Photographs:       Aerial (Name & Date): Boone County / 2016
or Other (Name & Date): <u>Photos taken: October 7 &amp; 8, 2020, July 6 and August 26, 2021</u>
Previous determination(s). File no. and date of response letter:
Other information (please specify):

IM verified by the Corps and should not be relied upon for later jurisdictional determinations. for the

Signature and date of Regulatory staff member completing PJD

9-15-2021

Signature and date of person requesting PJD (REQUIRED, unless obtaining the signature is impracticable) $^{1}$ 

<sup>&</sup>lt;sup>1</sup> Districts may establish timeframes for requestor to return signed PJD forms. If the requestor does not respond within the established time frame, the district may presume concurrence and no additional follow up is necessary prior to finalizing an action.

From:	Mcgill, Justus <jmcgill@indot.in.gov></jmcgill@indot.in.gov>
Sent:	Thursday, September 16, 2021 8:15 AM
То:	Harlan Ford
Cc:	Rehder, Crystal; Patton, Melissa
Subject:	[EXT] RE: RE: Draft WOUS Report Submittal for Des No's 1800060 & 1900361:
	SR 32 Roadway Improvement Project in Boone County, Indiana

### \*\*\*\* Please use caution this is an externally originating email. \*\*\*\* Do not click on links or open attachments unless you recognize the sender and know the contents is safe.

Hello Harlan,

Thank you for submitting the waters report for **SR 32 Pipe Lining, DES 1800060 Auxiliary Lanes, Passing.** The approved report is attached through the link below and can also be found on Projectwise through this link: <u>Wetland - Waters</u>. It is the responsibility of the Project Manager to forward a copy of this report to the Project Designer.

Please note that this version does included the EWPO specialist approval signature. Make sure to use this version with any document submittals.

The information in the Waters Report should be used by the Designer to determine if Waters of the U.S. or wetlands will be impacted by the project. Avoidance and minimization must occur before mitigation will be considered. If mitigation is required, the Project manager or Designer must include the mitigation work in their project design, request Environmental Services to work on the mitigation, or include the mitigation work in the design contract (if the design of the project is let).

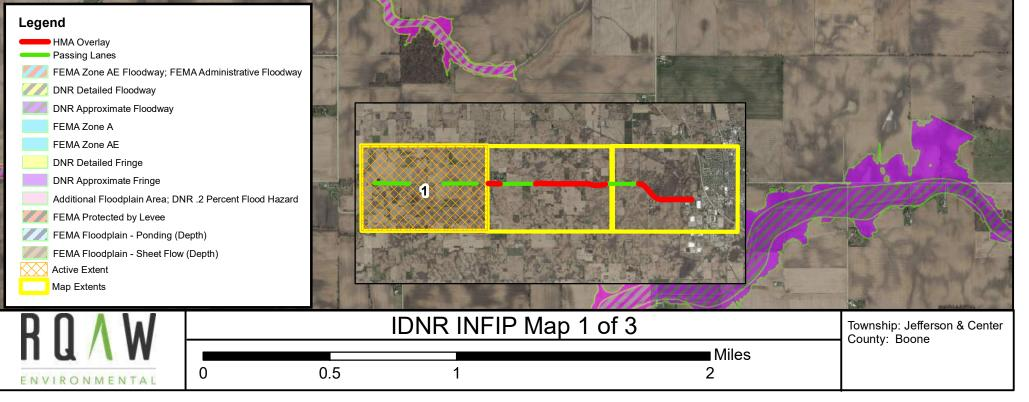
https://documentcloud.adobe.com/link/track?uri=urn:aaid:scds:US:a5a06331-336d-46dc-aee9ad2b61ef0e07

Thanks,

Justus McGill Ecology and Waterway Permitting Office (Crawfordsville District) 100 N Senate Ave. Indianapolis, IN 46204 Office: (317)-509-7296 Office Hours: Mon to Fri 6:30am to 2:30pm. Email: jmcgill@indot.in.gov

From: Harlan Ford <<u>hford@rqaw.com</u>>
Sent: Wednesday, September 15, 2021 10:24 AM
To: Mcgill, Justus <<u>JMcgill@indot.IN.gov</u>>
Subject: RE: [EXT] RE: [EXT] RE: Draft WOUS Report Submittal for Des No's 1800060 & 1900361: SR 32
Roadway Improvement Project in Boone County, Indiana

IDNR Indiana Floodplain Information Portal (INFIP) Map Shannondale, Hazelrigg, & Lebanon USGS Quadrangles SR 32: Roadway Improvement Project Des. Nos. 1800060, 1900361, and 2101655 Boone County, Indiana



Lead Des No. 1800060

the state

32

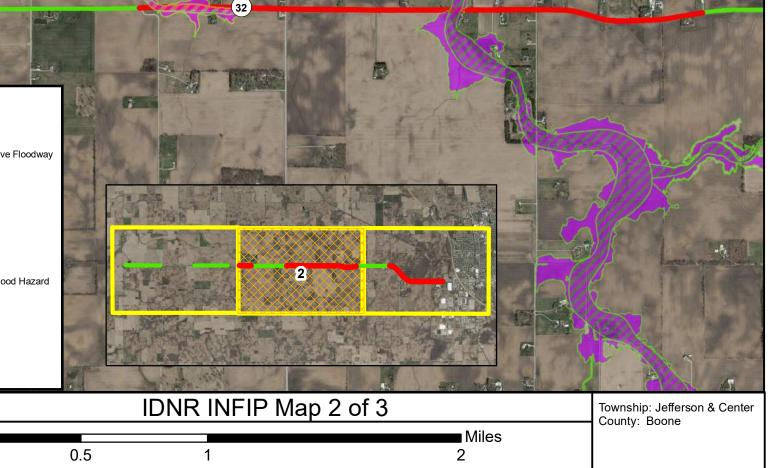
Ν

IDNR Indiana Floodplain Information Portal (INFIP) Map Shannondale, Hazelrigg, & Lebanon USGS Quadrangles SR 32: Roadway Improvement Project Des. Nos. 1800060, 1900361, and 2101655 Boone County, Indiana

#### Legend

HMA Overlay Passing Lanes FEMA Zone AE Floodway; FEMA Administrative Floodway DNR Detailed Floodway DNR Approximate Floodway FEMA Zone A FEMA Zone AE DNR Detailed Fringe	
DNR Detailed Floodway DNR Approximate Floodway FEMA Zone A FEMA Zone AE	
DNR Approximate Floodway         FEMA Zone A         FEMA Zone AE	X
FEMA Zone A FEMA Zone AE	A.
FEMA Zone AE	31
	- ALLER P
DNP Detailed Eringe	- andres
DINK Detailed Fillige	STL.
DNR Approximate Fringe	B one
Additional Floodplain Area; DNR .2 Percent Flood Hazard	
FEMA Protected by Levee	
FEMA Floodplain - Ponding (Depth)	
FEMA Floodplain - Sheet Flow (Depth)	6
Active Extent	1
Map Extents	WILL BE
	04

0



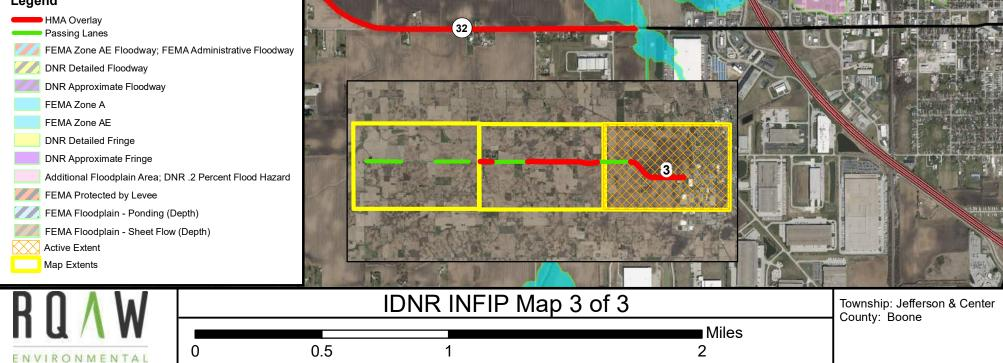
Lead Des No. 1800060

ENVIRONMENTAL

IDNR Indiana Floodplain Information Portal (INFIP) Map Shannondale, Hazelrigg, & Lebanon USGS Quadrangles SR 32: Roadway Improvement Project Des. Nos. 1800060, 1900361, and 2101655 Boone County, Indiana

### Legend

難



52

Lead Des No. 1800060

# Categorical Exclusion Appendix G Public Involvement



March 23, 2020

### **Notice of Survey**

### RE: SR 32 from SR 75 to I-65, Des. No. 1800060 in Boone County, IN

Dear Property Owner,

Certified Engineering, Inc. and RQAW Corporation have been selected by INDOT for field and environmental survey of the above referenced project. Our information indicates that you own property near the above proposed roadway project. Certified Engineering, Inc. and RQAW Corporation will be performing a survey of the project area in the near future. **The survey work may include the identification and mapping of wetlands and historic resources, archaeological investigations (which may involve the survey, testing, or excavation of identified archaeological sites) and various other environmental studies. The information we obtain from these studies is necessary for the proper planning and design of this transportation project. It may be necessary for representatives from Certified Engineering, Inc. or RQAW Corporation to enter your property to complete this work. This is permitted by law per Indiana Code (IC) 8-23-7-26. Anyone performing this type of work has been instructed to identify him or herself, if you are available, before they enter your property. If you no longer own this property or it is currently occupied by someone else, please let us know the name of the new owner or occupant so that we can contact them about the survey.** 

At this stage, we generally do not know what effect, if any, the project may eventually have on your property. If we later determine that your property is involved, you will be contacted with additional information.

The survey is needed for this project. Please be assured of our sincere desire to cause you as little inconvenience as possible during this survey.

If any problems do occur, please contact Jason Hesler of Certified Engineering, Inc. at (317) 546-1599 or at 3939 Millersville Road, Indianapolis, Indiana 46205. Thank you in advance for your cooperation.

Sincerely,

Certified Engineering, Inc.

Jason R. Hesler, PE, PLS

3939 Millersville Road, Indianapolis, IN 46205 phone 317.546.1599 : fax 317.546.2599 www.certifiedenglneering.com

ingenuity that transforms

Appendix G: Public Involvment

# **INDIANA DEPARTMENT OF TRANSPORTATION**



Crawfordsville District 41 West 300 North Crawfordsville, Indiana 47933 PHONE: (855) 463-6848 FAX: (765) 364-9226 Eric Holcomb, Governor Michael Smith, Commissioner

April 05, 2022

Re: Notice of Public Information Meeting SR 32: Roadway Improvement Project in Boone County, Indiana Des. Number(s): 1800060, 1900361, and 2101655

To whom it may concern:

The Indiana Department of Transportation (INDOT), Crawfordsville District will host a public information meeting regarding the proposed SR 32 Roadway Improvement Project in Boone County, Indiana. The meeting will be held on Monday, April 25, 2022, from 5:00 pm to 8:00 pm at the Western Boone Junior-Senior High School, 1205 IN-75, Thorntown, IN 46071. The meeting will inform the community of the project scope and schedule, describe preliminary design plans, and solicit input and comments from the community. The meeting will feature a brief presentation and a question and answer (Q&A) session. INDOT and their representatives will be available to address questions, comments, and concerns. Project maps, displays, and informational handouts will be available.

The project would include a functional Hot Mix Asphalt (HMA) minor structural overlay and the addition of 4 passing lanes (2 eastbound (EB) and 2 westbound (WB)) that would each be approximately 1 mile long. The HMA overlay portion of the project (Des No. 1900361) would be located on SR 32 from 0.05 mile W. of SR 75 to 0.5 mile W. of I-65, and the added passing lanes portion of this project (Des No. 1800060) would be located on SR 32 from 3.69 miles W. of SR 75 to 2.47 miles W. of I-65. In total, the proposed improvements would involve 6.62 miles of mill and resurface and approximately 4 miles of added passing lanes. New roadside ditches would need to be established within the passing lane areas. The proposed cross section for SR 32 within the HMA overlay portion would include two 12-foot wide travel lanes with 3-foot wide paved shoulders. In the 4 areas where the passing lanes would be installed, the cross section would include three 12-foot wide travel lanes with 3 foot paved shoulders. In addition, all small structures within the limits of the 4 passing lane locations would need to be replaced to facilitate the additional pavement width. Des No. 2101655 would include adding a raised curbed concrete island (approximately 6 inches in height) to better define the entrance to the Marathon gas station, located on the southwest corner of the SR 32/SR 75 intersection.

The maintenance of traffic plan will utilize phased construction to limit the impact to commuters during the passing lane construction. A road closure or detour route is not anticipated. After the passing lanes are constructed, the HMA overlay can be constructed by utilizing flagging operations. Two-way traffic is anticipated to be maintained along SR 32 and access to all properties would be maintained during construction. Project stakeholders, including local school corporations and emergency services, will be notified at least two weeks in advance of any construction that would block or limit access. Construction of the project will require additional permanent and temporary right-of-way. The estimated construction cost is \$13,250,000 with federal and local funds to be used.

The FHWA and INDOT have agreed the project falls within the guidelines of a Categorical Exclusion (CE) Level 2 environmental document.

www.in.gov/dot/ An Equal Opportunity Employer



Sincerely,

R. Dyle Siens

Dylan Sievers RQAW | RQAW Project Manager

## AFFIDAVIT OF PUBLICATION

### STATE OF INDIANA County of Boone

City of Lebanon

### **ISSUED**:

The subscriber, being duly sworn, deposes and says that

he (she) is the said Jennifer Hensley of THE LEBANON REPORTER

and that the foregoing notice for

LEGAL NOTICE OF PUBLIC IN

was published in said newspaper in two editions

of said newspaper issued between 04/12/2022 and 04/19/2022

Cost: 77.13

SUBSCRIBED AND SWORN BEFORE ME THIS 26th day of April, A.D. 2022

Annette Burcharts

Notary Public Seal, State of Indiana



### INDIANA MEDIA GROUP PO BOX 607 GREENSBURG IN 47240-0607 (877)253 - 7755Fax (765)648-4229

#### ORDER CONFIRMATION (CONTINUED)

#### Salesperson: JENNIFER HENSLEY

Printed at 04/26/22 14:08 by jhen1

#### Acct #: 193856

Ad #: 1768440 Status: Expired

Legal Notice of Public Informational Meeting The Indiana Department of Transportation (INDOT), Crawfordsville District will host a public information meeting Readway Improvement Project in Boone County, Indiana. The meeting will be held on Monday, April 25, 2022, from 5:00 pm to 8:00 pm at the Western Boone Junior-Senior High School, 1205 IN-75, Thorntown, IN 46071. The meeting will inform the community of the project scope and schedule, describe preliminary design plans, and solicit input and comments from the community. The meeting will feature a brief presentation and a question and answer (Q&A) session. INDOT and their representatives will be available to address questions, comments, and concerns. Broined Community, and the community of feature a brief presentatives will be available to address questions, comments, and concerns. Broined be construction. A road concerte and construction. A road construction. A road construction. A road closure or detour route is not the impact to commuters during the passing lane construction. A road closure or detour route is not construction. A road closure or detour route is not closure or detour route is not

INDOT and their representatives will be available to address questions, comments, and concerns. Project maps, displays, and informational handouts will be available. The project would include a functional Hot Mix Asphalt (HMA) minor structural overlay and the addition of 4 passing lanes (2 eastbound (EB) and 2 westbound (WB)) that would each be approximately 1 mile long. The HMA overlay portion of the project (Des No. 1900361) would be located on SR 32 from 0.05 mile W. of SR 75 to 0.5 mile W. of I-65, and the added passing lanes portion of this project (Des No. 1800060) would be located on SR 32 from 3.69 miles W. of SR 75 to 2.47 miles W. of I-65. In total, the proposed improvements would involve 6 62 miles of mile add Tunctional Hot MiX Asphalt (HMA) hagging operations. Ivo-Way trainic minor structural overlay and the addition of 4 passing lanes (2 eastbound (EB) and 2 westbound (WB)) that would each be approximately 1 mile long. The HMA overlay portion of the project (Des No. 1900361) would be located on SR 32 from 0.05 mile W. of SR 75 to 0.5 mile W. of I-65, and the added on SR 32 from 3.69 miles W. of SR 75 to 2.47 miles W. of I-65. In total, the proposed improvements would involve 6.62 miles of mill and resultace and approximately 4 miles of added passing lanes. New roadside ditches would need to be established within the passing lane areas. The proposed cross section for SR 32 within the HMA overlay

------

the impact to commuters during the passing lane construction. A road closure or detour route is not anticipated. After the passing lanes are constructed, the HMA overlay can be constructed by utilizing flagging operations. Two-way traffic is anticipated to be maintained along CP 22 and accose to all properties



SR 32 Added Passing Lanes Monday, April 25, 2022

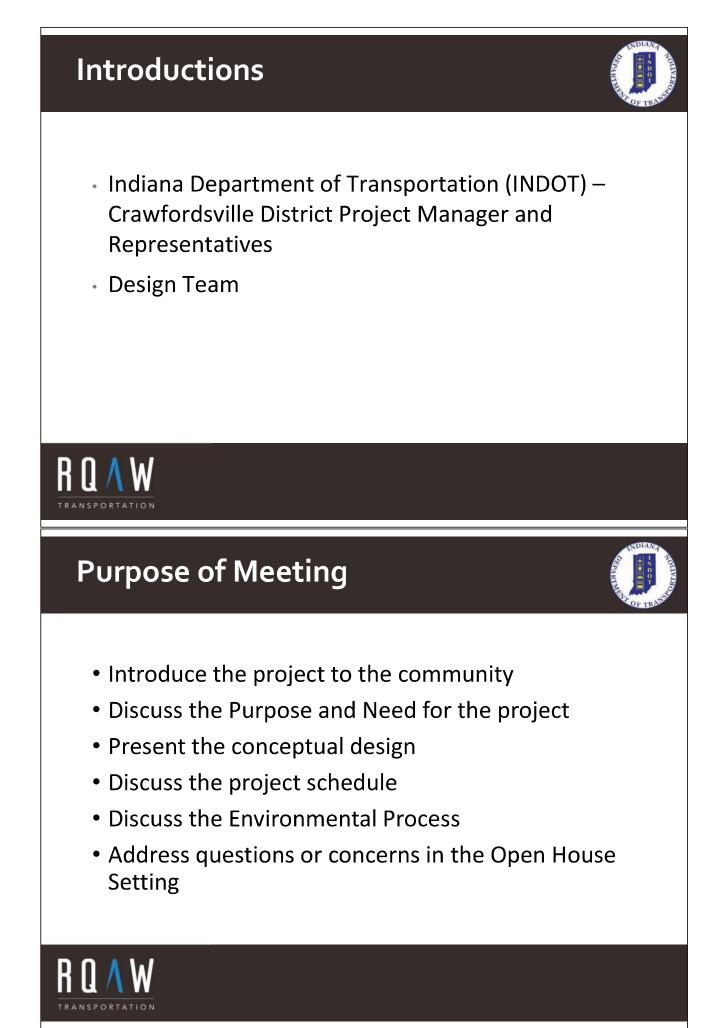


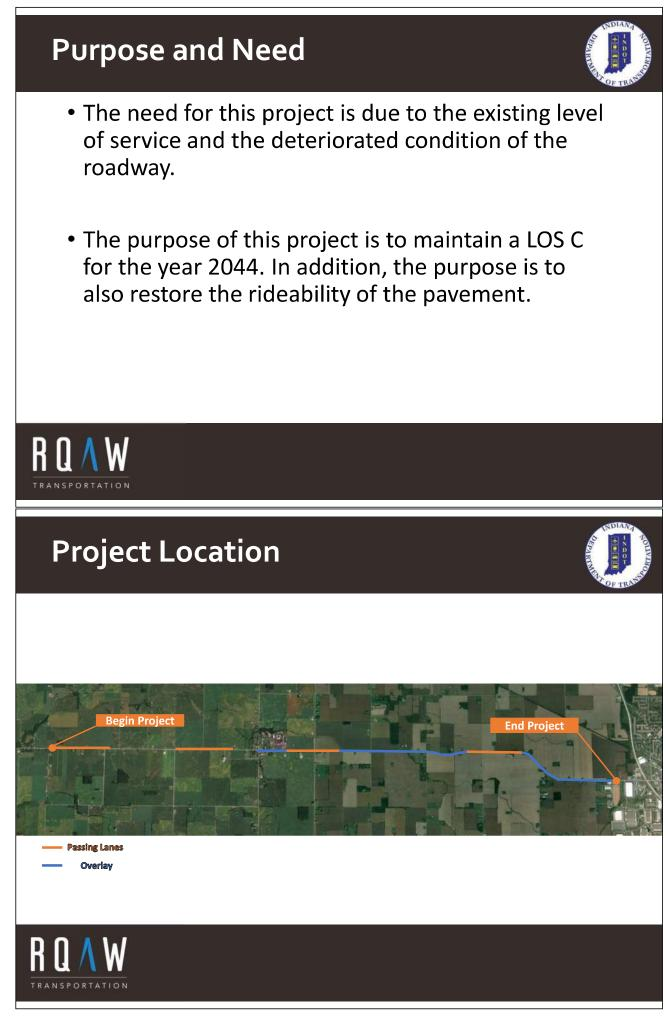
# Welcome

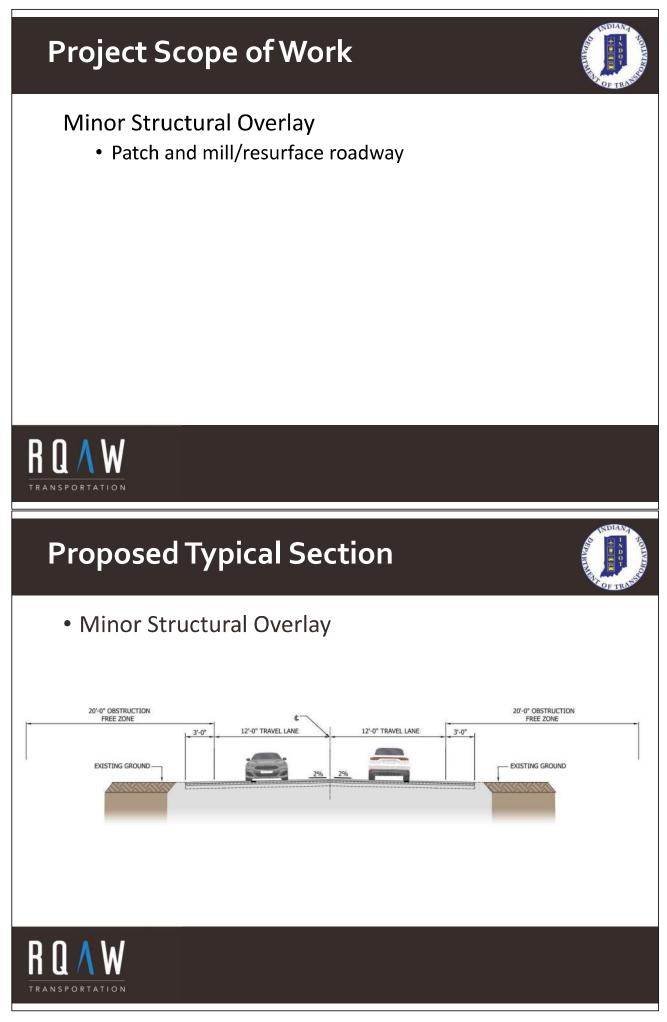


- Introductions
- Meeting format Formal Presentation, Open House
- Purpose of meeting
- Informal Q & A in project display area with project engineers and project officials
- Information packet







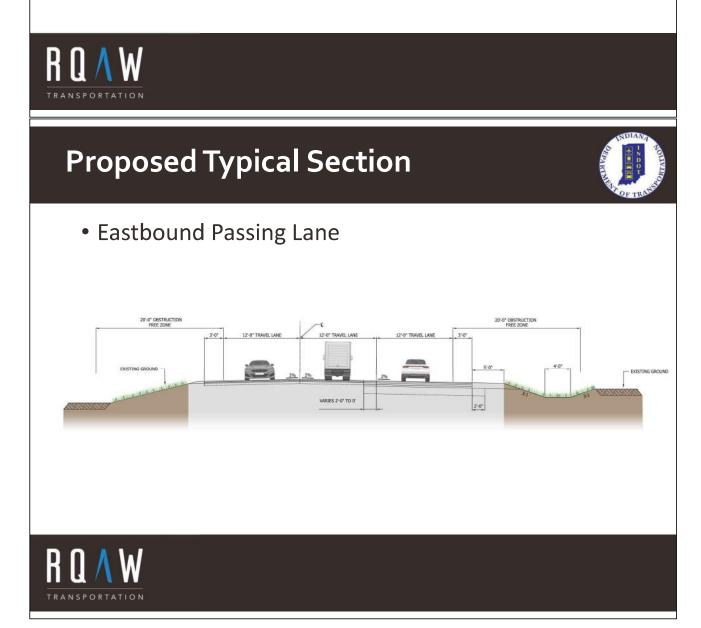


Lead Des No. 1800060

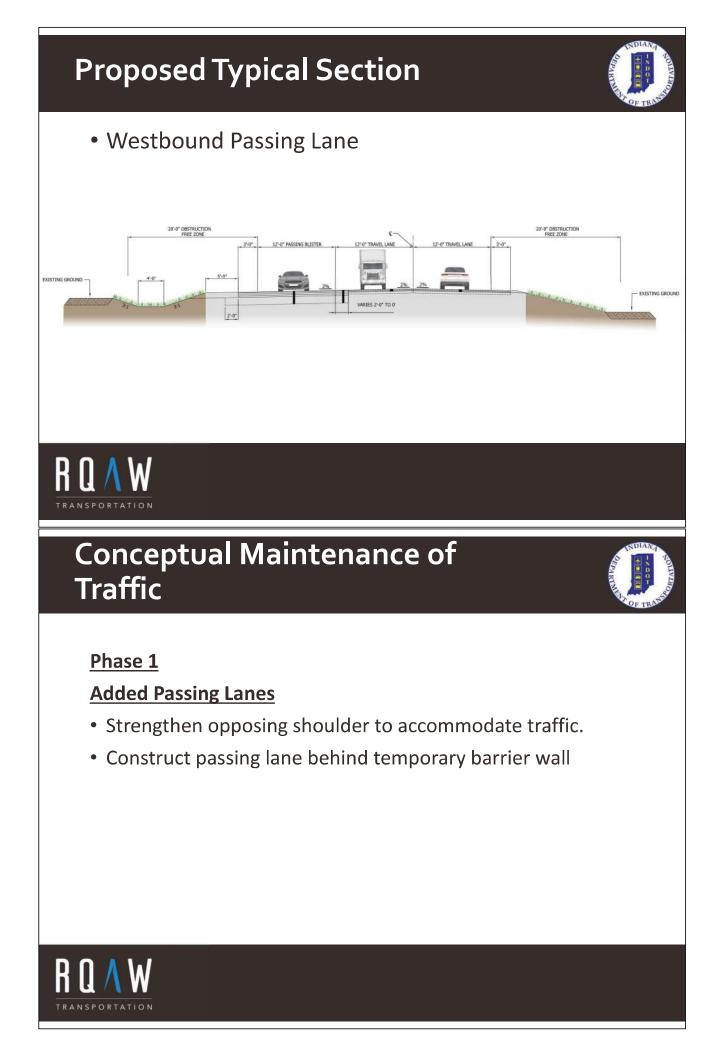
# **Project Scope of Work**

# **Added Passing Lanes**

- Patch and mill/resurface existing road
- Add 12 ft. passing lane
- Add 3 ft. paved shoulder
- Add 5 ft. stone shoulder
- Establish new ditch along passing lane
- No roadside work to occur in overlay areas







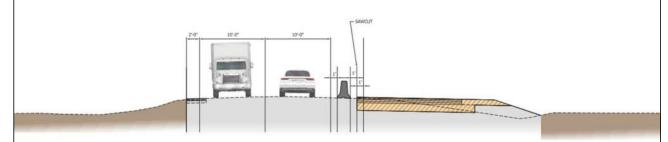
Lead Des No. 1800060

Appendix G: Public Involvment

# Maintenance of Traffic Typical Section



# Phase 1 – Shoulder Strengthening/Added Passing Lanes



# Conceptual Maintenance of Traffic



## Phase 2

**Minor Structural Overlay** 

• Mill/resurface utilizing flaggers.



# **Project Schedule**

- Preliminary Field Check May 2022
- Final Environmental Document Approval November 2022
- Begin Right-of-Way Process August 2022
- Letting November 2023
- Begin Construction Season 1 May 2024
- Begin Construction Season 2 April 2025

# **Environmental Document**

- Environmental Document is being completed as a requirement to the National Environmental Policy Act (NEPA)
- Categorical Exclusion (CE) 2 under development
  - NEPA requires evaluation of potential impacts to surrounding natural, cultural and social environments
  - Impacts are described in the environmental document
  - Requires opportunity for public involvement and comment in the decision-making process of said impacts









# **Elements of Environmental Documentation**



- Public involvement
- Right-of-way
- Streams & wetlands
- Karst
- Threatened & endangered species
- Floodplains
- Farmland

- Historic & Archaeological
- Section 4(f) & 6(f)
- Air quality
- Noise
- Community impacts
- Environmental Justice
- Relocations
- Hazardous materials



# **Environmental Studies**



- Section 106—procedural law that requires federal agencies to consider the effects of projects they carry out, approve or fund have on historic properties
- Meets the Minor Projects Programmatic Agreement (MPPA) Categories A & B





Lead Des No. 1800060

Appendix G: Public Involvment

# Des. Number(s): 1800060, 1900631, and 2101655 SR 32, Roadway Improvement Project Boone County, Indiana

April 25, 2022

No.	Name (Please print)	Address, City, State	Zip Code
1		5595 W. 5R. 32	
	John A. Bush	Lebonon, IN	46052
2		280 N 300 N	11.053
	Jana Anderson	Lebanon. IN 46058	46052
3		325 ADVANCE WEST WHLLS	i francisco de la companya de la company
	Riek FORD	JAMESTURN IN	46147
4		329 HOUANCE WEST WALL ST	110117
	CLIFTON CHRTER	THMESTOWN IN	46147
5		8481 W 200 S	1.1.1.1.1
	Donald Starchn	Jamestown fr	46147
6		HIY SOJTH MAN ST	11000
7	Jon like	ADVANUD	46102
	0	The is so 72 leg Mal	ALTO
	JEFF AVONY	3255 W SR 32 LOBANN	46052
8	Patty Healing		46052

Page 1

RQAW Project Number 20-500-165-1

G16 of 80

Des. Number(s): 1800060, 1900631, and 2101655 SR 32, Roadway Improvement Project Boone County, Indiana

April 25, 2022

No.	Name (Please print)	Address, City, State	Zip Code
9	Curtis CLANTON	404 ADVANCE S. MAZN JAMESTOWN	46147
10		409 ADVAINCE S. MARSING OFFICS TOWN	10111
10	Mypon Cupick Mylland	5400 W SR32	46052
11	0		
	Lauren Connors	4755 & SR 75	46147
12	Vivian Dorman	7265WSR32	46052
13			
	Korsuy Copuland	1550 N 500 W	46052
14	SHAWN TULLY	2163 CINNAMON CT PLAINFIELD IN	46168
15	Jana Secnist	3150 W. Stark Rd 32 Lebanon. IN	46052
16	Taylor Brindla	3655 W 150 S Lebanon, IN	46052

Page 2

RQAW Project Number 20-500-165-1

# Des. Number(s): 1800060, 1900631, and 2101655 SR 32, Roadway Improvement Project Boone County, Indiana

Boone	County, Indiana	April 25, 2022	
<b>No.</b> 49	Name (Please print)	Address, City, State	Zip Code
50	Bill Sue Wallace	604 N. GRANT St. LEDANON, IN	46052
51	Jane Taylor	6250 W.St. Rol 32 Lebenow IN.	46052
52	Mike Fix Day	1185 W. St. Rd 32 LEGEHONIK	
53	Vicky LAND+ MARK BEANKIE	H 2250 West St. Rol 32 Lehna	46052.
54	Jim M: Can	1350N SOON, Lebron	46\$52
	Sunal a. Shine	4570W. STR& 32	46052
55	ROBERT GARRETEA	1380 N STATE RO 75	46071
56		11 S. Markets! Town	46071

Page 7

RQAW Project Number 20-500-165-1

G18 of 80

Des. Number(s): 1800060, 1900631, and 2101655 SR 32, Roadway Improvement Project Boone County, Indiana

April 25, 2022

No.	Name (Please print)	Address, City, State	Zip Code
57	SonShepherd	1195102504	4602
58	Saely Shipherd	1195N250W	46052
59	Tammy Clariton	404 Advance S. Main	46147
60	Karly Clawom	9683 N SR 32	46147
61	Michael Jaryan	1025N.500W.	46052
62	micte lorman	7265 W. St. KD. 32	46052
63	Lisa Pearson	5855W 200x Lebanon	46052
64	EREC E. LAfine	725N.5R75	16052

Page 8

RQAW Project Number 20-500-165-1

G19 of 80

# Des. Number(s): 1800060, 1900631, and 2101655 SR 32, Roadway Improvement Project Boone County, Indiana

April 25, 2022

No.	Name (Please print)	Address, City, State	Zip Code
81	Many Malaterre	4730 W St.RD 32 Lebanon IN	41052
82	Bobalinda GARRAM	1398 S West Jau Lebarow IN	46052
83	El StRawnyER	5463 NOTSW JEBONON For	46052
84	HURERT Stawnyer	1735WSR 47 Laboro	46052
85	Mark Trankerger	15-40 N 1000 W Theratown	460 71
86	Rob Ramey (WBCCSC)	1201 N. St. Rd. 75 Thorntonz, IN 46071	46071
87	Carol Ball	4350 W. STATE RD. 32 LEBANON, IN. 46052	46052
88	LARRY BALL		ي ق

Page 11

RQAW Project Number 20-500-165-1

G20 of 80

Des. Number(s): 1800060, 1900631, and 2101655 SR 32, Roadway Improvement Project Boone County, Indiana

April 25, 2022

No.	Name (Please print)	Address, City, State	Zip Code
89	Rachel Erickson	8149 W 1005 JAMES TO WW	46147
90	Brent Miller	8170 W 1005. Jamestowy	46147
91	SUSAN MCAfee	1925 WSTRd 32 Lebanon IN	46052
92	He Mialy	>/	[/
93	STEVE SENHOWCH	LEBANON, la	
94	Brian Roger	Lebenan IN	4605 r
95	john merson	Thornwon	40071
96	Fach Esse	Lebaren, In	46054

Page 12

RQAW Project Number 20-500-165-1

G21 of 80

Des. Number(s): 1800060, 1900631, and 2101655 SR 32, Roadway Improvement Project Boone County, Indiana

April 25, 2022

No.	Name (Please print)	Address, City, State	Zip Code
97	Britany Claston-Essex	5143 W SR 32. Lebon, IN .	46052
98	Mary Bolk	695N 650W Lebanon, N	46052
99	CHURLES BEHRENS	7655 WITATE ROAD 32	46052
100	Edward Gott	8564 W 2005 Jamestown IN	46147
101	Amanah Shockey	8035 WS+Rd 32, Thorntown	1.127
102	Rick & Melisa Curter	2306 N SOD W	46052
103	Estel Photon		46052
104	Marde MALATERRE	4730 SR 32	HOSL

Page 13

1

RQAW Project Number 20-500-165-1

G22 of 80

# **INDIANA DEPARTMENT OF TRANSPORTATION**



Crawfordsville District 41 West 300 North Crawfordsville, Indiana 47933 PHONE: (855) 463-6848 FAX: (765) 364-9226 Eric Holcomb, Governor Michael Smith, Commissioner

### <u>Legal Notice of Public Hearing – Lead Des. No. 1800060</u> <u>Roadway Improvement Project on SR 32 in Boone County, Indiana</u>

The Indiana Department of Transportation (INDOT), Crawfordsville District will host a public hearing on Thursday, May 11, 2023, from 6:00 pm to 9:00 pm at the Western Boone Junior-Senior High School, 1205 IN-75, Thorntown, IN 46071. The purpose of the public hearing is to offer all interested persons an opportunity to comment on current preliminary design plans for the proposed SR 32 roadway improvement project in Boone County, Indiana. The purpose of this project is to increase opportunity for passing slower traffic and reduce percent time spent following along SR 32. In addition, the purpose is to restore the rideability of the pavement, and to improve access control at the gas station in the southwest quadrant of the SR 32/SR75 intersection.

The scope of work for this project will include constructing a functional Hot Mix Asphalt (HMA) minor structural overlay and the addition of 3 passing lanes (2 eastbound (EB) and 1 westbound (WB)) that will each be approximately 1 mile long. The HMA overlay portion of the project (Des. No. 1900361) will be located on SR 32 from 0.05-mile W. of SR 75 to 0.5 mile W. of I-65, and the added passing lanes portion of this project (Des No. 1800060) will be located on SR 32 from 3.69 miles W. of SR 75 to 1.41 miles E. of SR 75. In total, the proposed improvements will involve 6.62 miles of mill and resurface and approximately 3 miles of added passing lanes. New roadside ditches will need to be established within the passing lane areas. In the three areas where the passing lanes will be installed, the cross section will include two 12-foot-wide travel lanes, one 12-foot-wide passing lane, and 3-foot-wide paved shoulders. An additional 5-foot-wide aggregate shoulder will be installed along the passing lane for a total shoulder width of 8 foot. In addition, all small structures within the limits of the three passing lane locations will need to be replaced to facilitate the additional pavement width. Lastly, Des No. 2101655 will include adding a curbed concrete island (approximately 6 inches in height) to better define the entrance to the gas station, located on the southwest corner of the SR 32/SR 75 intersection.

The Maintenance of Traffic (MOT) plan will utilize phased construction to limit the impact to commuters during the passing lane construction. A road closure or detour route is not anticipated. After the passing lanes are constructed, the HMA overlay can be constructed by utilizing flagging operations. Two-way traffic is anticipated to be maintained along SR 32 and access to all properties will be maintained during construction. INDOT will coordinate with emergency services, local school corporation officials and project stakeholders to ensure potential disruptions and impacts are minimized as much as possible. The project will require approximately 4.10 acre of permanent right-of-way, in addition to some temporary right-of-way needed during construction. No relocations or displacements will occur as a result of this project. The estimated cost of this project is approximately \$16,500,000 and uses both federal and state funds.

Federal and state funds are proposed to be used for construction of this project. INDOT and the Federal Highway Administration have agreed that this project poses minimal impact to natural environment. A Categorical Exclusion (CE) environmental document has been prepared for the project. The environmental documentation and preliminary design information is available to view prior at the following locations:

- 1. Lebanon Public Library at 104 E. Washington St., Lebanon, IN 46052
- 2. INDOT Crawfordsville District at 41 West 300 North, Crawfordsville, IN 47933

www.in.gov/dot/ An Equal Opportunity Employer



Additionally, a project webpage will be created prior to the public hearing to ensure project information is available on-line via the project sponsors web page <u>Crawfordsville.indot.in.gov</u>, if you are unable to attend in person. Lastly, project information, including the environmental document, may be mailed upon request.

Public statements for the record will be taken as part of the public hearing procedure. All verbal statements recorded during the public hearing and all written comments submitted prior to, during and for a period of two (2) weeks following the hearing date, will be evaluated, considered and addressed in subsequent environmental documentation. Written comments may be submitted prior to the public hearing and within the comment period to the attention of Dylan Sievers at 8770 North Street, Suite 110, Fishers, IN 46038, at 317-588-1739, or at dsievers@rgaw.com. INDOT respectfully requests that comments be submitted by May 26, 2023.

With advance notice, INDOT will provide accommodations for persons with disabilities with regards to participation and access to project information as part of the hearings process including arranging auxiliary aids, interpretation services for the hearing impaired, services for the sight impaired and other services as needed. In addition, INDOT will provide accommodations for persons of Limited English Proficiency (LEP) requiring auxiliary aids including language interpretation services and document conversion. Should accommodation be required please contact Karen Arnold, INDOT Project Manager, Crawfordsville District at (765) 361-5241 or at karnold2@indot.in.gov.

### **Inclement Weather Notice**

In the event of inclement weather resulting in hazardous driving conditions, please contact Dylan Sievers, RQAW project manager, at 317-588-1739 or at <u>dsievers@rqaw.com</u> or Karen Arnold, INDOT project manager, at 765-361-5241 or at <u>karnold2@indot.in.gov</u> to learn of any postponement of the public hearing. If the public hearing is postponed due to inclement weather, it will be rescheduled for Thursday, May 16, 2023, from 6:00 pm to 9:00 pm at the Western Boone Junior-Senior High School, 1205 IN-75, Thorntown, IN 46071 and the public comment period would be extended.

This notice is published in compliance with Code of Federal Regulations, Title 23, Section 771 (CFR 771.111(h)(1) states: "Each State must have procedures approved by the FHWA to carry out a public involvement/public hearing program." 23 CFR 450.212(a)(7) states: "Public involvement procedures shall provide for periodic review of the effectiveness of the public involvement process to ensure that the process provides full and open access to all and revision of the process as necessary." approved by the Federal Highway Administration, U.S. Department of Transportation on July 7, 2021.

General Form No. 99P (Revised 2009A)

Indiana Dept. of Transportation - Hearing 1800060 (Governmental Unit) Boone County, Indiana		1 24 111	e Lebanon Reporter
			Washington St. Lebanon, IN 460
Boone County Indiana	30		
boone county, indiana			
PUBLISHE	R'S CLAIM		
	- 300	7	
	\$ 1826617		
Display Master (Must not exceed two actual lines, neithe more than four solid lines of the type in which th advertisement is set) - number of equivalent line	e body of the		
Head - number of lines	······		
Body - number of lines			
Tail - number of lines		******	
Total number of lines in notice			
COMPUTATION OF CHARGES			
columns wid	e equals		
oquivelent lines at 0.0000 south of line	_		• · • · •
equivalent lines at 0.8086 cents per lin		**********	§161.72
Additional charge for notices containing rule or tabular w	/ork		
		*****	
Charge for extra proofs of publication			
Total Amount of Claim			\$161.72
DATA FOR COMPUTING COST			
Width of single column in picas 9.9	Cine of turns		
Width of single column in picas 9.9	Size of type	7point.	
Number of insertions2	2		
Pursuant to the provisions and penalties of IC 5-11-10-1 and correct, that the amount claimed is legally due, after allowing	, I hereby certify tha g all just credits, and	t the foregoin I that no part	g account is just of the same has
been paid.			
I also certify that the printed matter attached hereto is a which was duly published in said paper2 times. The data	true copy, of the sar ates of publication b	ne column wi eing as follow	dth and type size, /s:
	May 2, 2023		

Newspaper does not have a Web site.

x Newspaper has a Web site and this public notice was posted on the same day as it was

published in the newspaper.

\_\_\_\_\_Newspaper has a Web site, but due to technical problem or error, publish notice was posted on

Newspaper has a Web site but refuses to post the public notice.

rithen)

Date: May 2, 2023

Title: Legal Advertising Clerk

Anan law 10ilson

ANAMARIA WILSON Notary Public, State of Indiana SEAL: Commission Number NP0741191 My Commission Expires May 15, 2030



agenda item. TLR-296 4/25 5/2 hspaxlp 1826531

9

April 11, 2023. /s/ Lisa L. Bruder Clerk of the Superior Court of Boone County, Indiana Sarah J. Randall, #26898-29 CHURCH CHURCH HITTLE+

Legal Notice of Public Hearing - Lead Des. No. 1800060 Roadway Improvement Project on SR 32 in Boone County, Indiana The Indiana Department of Transportation (INDOT), Crawfordsville District will host a public hearing on Thursday, May 11, 2023, from 6:00 pm to 9:00 pm at the Western Boone Junior-Senior High School, 1205 IN-75, Thorntown, IN 46071. The purpose of the public hearing is to offer all interested persons an opportunity to comment on current preliminary design plans for the proposed SR 32 roadway improvement project in Boone County, Indiana. The purpose of this project is to increase opportunity for passing slower traffic and reduce percent time spent following along SR 32. In addition, the purpose is to restore the rideability of the pavement, and to improve access control at the gas station in the southwest quadrant of the SR 32/SR75 intersection. The scope of work for this project will include constructing a functional

Southwest duadrant of the SH 32/SH/5 intersection. The scope of work for this project will include constructing a functional Hot Mix Asphalt (HMA) minor structural overlay and the addition of 3 passing lanes (2 eastbound (EB) and 1 westbound (WB)) that will each be approximately 1 mile long. The HMA overlay portion of the project (Des. No. 1900361) will be located on SR 32 from 0.05-mile W. of SR 75 to 0.5 No. 1900361) Will be located on SR 32 from 0.05-mile W. of SR 75 to 0.5 mile W. of I-65, and the added passing lanes portion of this project (Des No. 1800060) will be located on SR 32 from 3.69 miles W. of SR 75 to 1.41 miles E. of SR 75. In total, the proposed improvements will involve 6.62 miles of mill and resurface and approximately 3 miles of added passing lanes. New roadside ditches will need to be established within the passing lane areas. In the three areas where the passing lanes will be installed, the cross section will include two 12-foot-wide travel lanes, one 12-foot-wide passing lane and 3.foot-wide payed shulders. An additional 5.foot-wide passing lane, and 3-foot-wide paved shoulders. An additional 5-foot-wide aggregate shoulder will be installed along the passing lane for a total shoulder width of 8 foot. In addition, all small structures within the limits of the three passing lane locations will need to be replaced to facilitate the additional pavement width. Lastly, Des No. 2101655 will include adding a curbed concrete island (approximately 6 inches in height) to better define the entrance to the gas station, located on the southwest corner of the SR 32/SR 75 intersection.

The Maintenance of Traffic (MOT) plan will utilize phased construction to limit the impact to commuters during the passing lane construction. A road closure or detour route is not anticipated. After the passing lanes are constructed, the HMA overlay can be constructed by utilizing flagging operations. Two-way traffic is anticipated to be maintained along SR 32 and access to all properties will be maintained during construction. INDOT will coordinate with emergency services, local school corporation officials and project stakeholders to ensure potential disruptions and impacts are minimized as much as possible. The project will require approximately 4.10 acre of permanent right-of-way, in addition to some temporary right-of-way needed during construction. No relocations or displacements will occur as a result of this project. The estimated cost of this project is approximately \$16,500,000 and uses both federal and state funds. Federal and state funds are proposed to be used for construction of this project. INDOT and the Federal Highway Administration have agreed that this project poses minimal impact to natural environment. A Categorical Exclusion (CE) environmental document has been prepared for the project. The environmental document has been prepared for the project. The environmental document has been prepared for the project. The environmental document boccations 1. Lebaron Public Library at 104 E. Washington St., Lebanon, IN The Maintenance of Traffic (MOT) plan will utilize phased construction to

Lebanon Public Library at 104 E. Washington St., Lebanon, IN 1.

46052 INDOT Crawfordsville District at 41 West 300 Crawfordsville, IN 47933 2. North.

Additionally, a project webpage will be created prior to the public hearing to ensure project information is available on-line via the project sponsors web page <u>Crawfordsville.indot.in.gov</u>, if you are unable to attend in person. Lastly, project information, including the environmental document, may be mailed upon request.

Public statements for the record will be taken as part of the public hearing

Public statements for the record will be taken as part of the public hearing procedure. All verbal statements recorded during the public hearing and all written comments submitted prior to, during and for a period of two (2) weeks following the hearing date, will be evaluated, considered and addressed in subsequent environmental documentation. Written comments way be submitted prior to the public hearing and within the comment period to the attention of Dylan Sievers at 8770 North Street, Suite 110, Fishers, IN 46038, at 317-588-1739, or at dsievers@raqw.com. INDOT respectfully requests that comments be submitted by May 26, 2023. With advance notice, INDOT will provide accommodations for persons with disabilities with regards to participation and access to project information as part of the hearing process including arranging auxiliary aids, interpretation services for the hearing impaired, services for the sight impaired and other services as needed. In addition, INDOT will provide accommodations for persons of Limited English Proficiency (LEP) requiring auxiliary aids including language interpretation services and document conversion. Should accommodation be required please contact Karen Armold, INDOT Project Manager, Crawfordsville District at (765) 361-5241 or at kanold2@indotin.gov.

Arnold, INDOT Project Manager, Crawfordsville District at (765) 361-5241 or at <u>karnold2@indot.in.gov.</u> <u>Inclement Weather Notice</u> In the event of inclement weather resulting in hazardous driving conditions, please contact Dylan Sievers, RQAW project manager, at 317-588-1739 or at <u>dsievers@rqaw.com</u> or Karen Arnold, INDOT project manager, at 765-361-5241 or at <u>karnold2@indot.in.gov</u> to learn of any postponement of the public hearing. If the public hearing is postponed due to inclement weather, it will be rescheduled for Thursday, May 16, 2023, from 6:00 pm to 9:00 pm at the Western Boone Junior-Senior High School, 1205 IN-75, Thorntown, IN 46071 and the public comment period would be 1205 IN-75, Thorntown, IN 46071 and the public comment period would be extended

extended. This notice is published in compliance with Code of Federal Regulations, Title 23, Section 771 (CFR 771.111(h)(1) states: "Each State must have procedures approved by the FHWA to carry out a public involvement/public hearing program." 23 CFR 450.212(a)(7) states: "Public involvement procedures shall provide for periodic review of the effectiveness of the public involvement process to ensure that the process provides full and open access to all and revision of the process as necessary." approved by the Federal Highway Administration, U.S. Department of Transportation on July 7. 2021. uly 7, 2021. TLR-300 4/25 5/2 hspaxlp 1826617 Jul

which petition requests a Primary Plat for the said property in order to: Primary Plat of said property for 312 single-family residential lots, to be known as Peabody Farms West. This petition, File #PC23-001-PP, will come for hearing at 6:30pm in the Whitestown Municipal Complex, 6210 Veterans Dr, Whitestown, IN 46075, on May 8, 2023. In accordance with the Americans With Disabilities Act. if anyone wishes to Disabilities Act, if anyone wishes to attend the public hearing on the above referenced matter and is in need of reasonable accommodation in order to hear, present evidence, or participate in the proceedings at the public hearing on this matter, please contact the Planning Staff so accommodation can be made. The petition and file on this matter is available for examination by contacting the Planning Staff at (317) 732-4548 or email at planning@whitestown.in.gov. Comments renarding this petition Comments regarding this petition may be submitted at any time to planning@whitestown.in.gov or Whitestown WPC, Whitestown Municipal Complex, 6210 Veterans Dr, Whitestown, IN 46075.

Part of the Northeast, Southeast, Southwest, and Northwest Quarters Southwest, and Northwest Quarters of Section 24, Township 18 North, Range 1 East of the Second Principal Meridian, in Worth Township, Boone County, Indiana, based upon an ALTA/NSPS Land Title Survey prepared by Michael G. Judt, Professional Surveyor #21500017, HWC Engineering, Project #2020-092-B, dated November 19, 2021, more particularly described as follows: COMMENCING at the northeast corner of the West Half of said Northeast Quarter, marked by a mag nail; thence North 89 degrees 52 minutes 11 seconds West (grid mag nail; thence North 89 degrees 52 minutes 11 seconds West (grid bearing, Indiana State Plane - West Zone, NAD 83, 2011, EPOCH 2010.0000) along the north line of the West Half of said Northeast Quarter a distance of 333.00 feet to the northwest corner of Walker Addition, the plat of which is recorded in Plat Book 3, Page 130 in the Office of the Recorder of Boone County, Indiana, and the POINT OF BEGINNING; thence South 00 degrees 36 minutes 36 seconds East along the west line of said Walker Addition and parallel with the east line of the West Half of said east line of the West Half of said Northeast Quarter a distance of 2648.16 feet to the south line of the West Half of said Northeast Quarter; thence North 89 degrees 31 minutes 45 seconds East along said south line a distance of 332.97 feet to the southeast corner of the West Half of said Northeast Quarter; thence South 00 degrees 40 minutes 19 seconds East along the east line of the West Half of said Southeast Quarter a distance of 2089.32 feet to a point being 554.00 feet north of the southeast corner of the West Half of said Southeast Quarter Half of said Southeast Quarter; thence South 89 degrees 12 minutes 28 seconds West parallel with the south line of said Southeast

HIGHWAY 9194.0000.440.415.0.9689 9194.0000.440.415.0.9689

feet; (4) thence North 06 degrees 03 minutes 22 seconds West a distance of 110.12 feet; (5) thence North 13 degrees 44 minutes 12 seconds West a distance of 133.05 feet; (6) thence North 00 degrees 22 minutes 36 seconds East a distance

minutes 36 seconds East a distance of 123.97 feet; (7) thence North 07 degrees 33 minutes 17 seconds West a distance of 111.41 feet; (8) thence North 49 degrees 48 minutes 47 seconds West a distance of 40.57 feet; (9) thence North 75 degrees 58 minutes 07 seconds West a distance of 26 dfs fort; (10) thence minutes 07 seconds West a distance of 36.45 feet; (10) thence North 57 degrees 31 minutes 54 seconds West a distance of 75.13 seconds West a distance of 75.13 feet; (11) thence North 76 degrees 58 minutes 28 seconds West a distance of 45.11 feet; (12) thence North 49 degrees 33 minutes 06 seconds West a distance of 44.82 feet; (13) thence North 64 degrees 12 minutes 14 seconds West a distance of 85.33 feet; (14) thence North 75 degrees 33 minutes 29 seconds West a distance of 84.74 feet; (15) thence South 82 degrees 34 minutes 07 seconds West a 34 minutes 07 seconds West a distance of 106.67 feet; (16) thence North 61 degrees 04 minutes 31 seconds West a distance of 250.13 seconds West a distance of 250.13 feet; 17) thence North 75 degrees 27 minutes 31 seconds West a distance of 65.31 feet; (18) thence North 49 degrees 38 minutes 20 seconds West a distance of 55.33 feet; (19) thence North 18 degrees 52 minutes 17 seconds West a distance of 37.49 feet; (20) thence North 66 degrees 40 minutes 24 seconds West a distance of 43.10 feet; (21) thence South 86 degrees 14 minutes 47 seconds West a distance of 92.20 feet; (22) thence North 66 degrees 02 minutes 56 seconds West a distance of 21.95 feet to the east line of a tract of land feet to the east line of a tract of land described in Instrument Number 2020017674 in said Recorder's Office; thence North 01 degrees 02 Onice; thence North Of degrees 02 minutes 38 seconds West along said east line a distance of 1130.53 feet to the north line of the Southwest Quarter of said Section 24; thence North 89 degrees 31 minutes 45 seconds East along said north line a distance of 256.84 feet to the southeast corner of a tract of to the southeast corner of a tract of Number 2002003167 in said Recorder's Office; thence North 00 Hecorder's Office; thence North 00 degrees 38 minutes 34 seconds West along the east line of said tract a distance of 2658.26 feet (2656.91 feet per deed) to the north line of said Northwest Quarter; thence North 89 degrees 21 minutes 28 seconds East along said north line a distance of 158.14 feet to the porthwest corner of said Northeast northwest corner of said Northeast northwest corner of said Northeast Quarter, marked by a Harrison monument; thence South 89 degrees 52 minutes 11 seconds East along the north line of said West Half of said Northeast Quarter a distance of 1007.81 feet to the POINT OF BEGINNING, containing 137.565 acres, more or less. TLR-306 4/25 hspaxlp 1827031 NOTICE TO TAXPAYERS OF ADDITIONAL APPROPRIATIONS ADDITIONAL REQUESTS Notice is hereby given to the taxpayers of Boone County, Indiana, that the County Council of said County will meet in the Boone County Office Building, 116 W. Washington St., Rm 105, Lebanon, Indiana, on <u>Tuesday May</u> 9th, 2023 at 8:30am to consider the following Additional Appropriations. ADDITIONAL REQUESTS BEQUESTED

Echeverria STATE OF INDIANA COUNTYOF BOONE IN THE BOONE COURT CASE NO. CASE NO. 06C01-2303-MI-447 IN RE THE NAME CHANGE OF MINOR: Brendon Echeverria Name of Minor Jeffrey Craig Aragon Petitioner

TLR-261 4/11,18,25 hspaxlp

March 29, 2023

/s/ Lisa L. Bruder Clerk, Court

Petitioner <u>NOTICE OF PETITION FOR</u> <u>CHANGE OF NAME</u> Notice is hereby given that Petitioner, Jeffrey Craig Aragon, as a self-represented litigant, filed a Verified Petition for Change of Name on March 29, 2023 to change the name of Brendon Echeverria to Brendon Atlas Aragon

The Petition is schedule for hearing in the Boone Circuit Court on May 31, 2023 at 8:15 a.m., which is more than thirty (30) days after the third notice of publication. Any person has the right to appear at the hearing and to file written objections on or before the hearing date. March 29, 2023

/s/ Lisa L. Bruder Clerk, Court TLR-260 4/11,18,25 hspaxlp

Brown

STATE OF INDIANA SS: COUNTY OF BOONE IN THE BOONE SUPERIOR COURT NO. 1 CAUSE NO 06D01-2302-EU-000037 IN RE THE UNSUPERVISED ESTATE OF: GLADYS BROWN.

ADDITION AND A CONTROL AND A C Executor of the Estate of Gladys Brown, deceased.

All persons having claims against must file the claim in the office of the Clerk of this Court within three (3) months from the date of the first publication of this notice, or within nine (9) months after the Decedent's death, whichever is earlier, or the claims will be forever barred

Dated February 23, 2023 /s/ Lisa Bruder CLERK, Superior Court No. 1 of

Boone County

Boone Co Donald K. McClellan McClellan & McClellan 400 N. High Street, Suite 200 Muncie, Indiana 4 7305 Telephone: (765) 288-7746 FAX: (765) 741-9767 outback3917@aol.com UP 206 4/25 5/2 hepaylo 1926 TLR-295 4/25 5/2 hspaxlp 1826749

CALL OUR CLASSIFIED DEPARTMENT AT 1-888-663-1063 WITH YOUR AD NOW! We want to help you sell the items you

no longer use.

REQUESTED

0.4.1	11001	2	
CAN	HEL	Ρ.	YOU
 0/111		•	
\A/IT			
	н тн		

^^^^^

"ABC's" ^^^^^

OF PLACING A CLASSIFIED AD. Call Hoosier Buy Classifieds today! 1-888-663-1063.

SELLING A VEHICLE? 1-888-663-1063

Two North Ninth Street Noblesville, IN 46060 (317)773-2190; FAX (317) 773-5320 TLR-284 4/18,25 hspaxlp 1825806

ANTRIM

#### Auctions

ADDITIONAL REAL ESTATE Auctions can also be found in the Real Estate for Sale section under Real Estate Auctions.



### **Help Wanted**

RADIOMOM 91.1/91.5 FM, ONE of Central Indiana's leading radio stations, seeks two

individuals to fill newly opened sales positions. If you'd like to work in the exciting field of market-ing and non-profit radio, contact Randy Lawson at **765-242-3440** or randy@randylawson.com EOE

	0	b	W	la	n	te	C
--	---	---	---	----	---	----	---

RETIRED NURSE LOOKING to provide part time hours in the surronding Zionsville area Able to help with nurs needs, companionship, light with nursing cleaning and shopping. Call: 317-503-5901



Misc Merchandise

TIARAS AND CROWNS

Prom, Weddings, Parties

State Road 52 North

Country Side

Antique Mall

Dealer 48

for

9194.0000.440.415.0.9689	INDOT 2022 MATCHING GRANT	\$473.300.50
	INDOT 2022 MATCHING GRANT	\$106,589.01
CIRCUIT		•••••
	PAUPER ATTORNEY FEES	\$30,000.00
	shall have a right to be heard. The A	
made, will be referred to the Department	t of Local Government Finance, which v	vill make a written determination as
to the sufficiency of funds to support the	e appropriation made, within 15 days o	of receipt of a Certified Copy of the
action taken.		
TLR-308 4/25 hspaxlp 1827084		
Appendix G: Publ	ic Involvment	
Appondix O. I abi		

#### Lead Des No. 1800060

# **Property Owner Mailing List**

SANDERS DENNIS E & DEBORAH J	1080 N SR 75	
9205 E 200 S	LEBANON, 46052	
ZIONSVILLE, IN 46077		
MUSE E LOUISE	8047 W SR 32	
8048 W SR 32	THORNTOWN, IN 46071	
THORNTOWN, IN 46071-9490		
MUSE E LOUISE	8048 W SR 32	
8048 W SR 32	THORNTOWN, IN 46071	
THORNTOWN, IN 46071-9491	,	
ACTON CHARLES R & HUETTA M	8042 W SR 32	
8042 W SR 32	THORNTOWN, IN 46071	
THORNTOWN, IN 46071-9491		
STATE BANK OF LIZTON	7984 W SR 32	
900 E 56TH ST	LEBANON, 46052	
BROWNSBURG, IN 46112		
CENTRAL INDIANA HEALTH ASSOC. INC	7850 W SR 32	
2605 N LEBANON ST	LEBANON, 46052	
LEBANON, IN 46052		
STIEBER MICHAEL J & CHERI A	7820 W SR 32	
7820 W SR 32	LEBANON, IN 46052	
LEBANON, IN 46052		
WESTERN BOONE COMMUNITY SCHOOL	1203 N SR 75	
CORP C/O HOME NATIONAL BANK	LEBANON, 46052	
1201 N SR 75		
THORNTOWN , IN 46071		
DOVER CEMETERY ATTN ED RICE	7650 W SR 32	
7673 W 350 N	LEBANON, IN 46052	
THORTOWN, IN 46071		
WESTERN BOONE	1205 N SR 75	
MULTI-SCHOOL BLDG CORP	LEBANON, IN 46052	
1201 N SR 75		
THORNTOWN, IN 46071		
TURNER CATHERINE M TRUSTEE OF THE	1835 N 1000 W	
CATHERINE M TURNER	LEBANON, 46052	
DECLARATION OF TRUST		
1500 S 900 E		
ZIONSVILLE, IN 46077		
MARSHALL ELIZABETH POGUE & J RICHARD	6500 W SR 32	
MARSHALL	LEBANON, 46052	
2300 W WILTSHIRE RD		
MUNCIE, IN 47304		

BRUNES GORDON D OR CAROL S BRUNES TR	6100 W SR 32
LIV TR	LEBANON, 46052
1208 MIDNIGHT PASS	·
PLAINFIELD, IN 46168	
TAYLOR WILLIAM JAMES & JANE CREWS	6250 W SR 32
6250 W SR 32	LEBANON, IN 46052
LEBANON, IN 46052	
LITTLE RAYMOND & SANDRA L	6010 W SR 32
6010 W SR 32	LEBANON, IN 46052
LEBANON, IN 46052	
LAFON SHIRLEY R ETAL	5770 W SR 32
C/O TAYLOR HOME PLACE/MARK LAFON	LEBANON, 46052
PO BOX 3529	
APOLLO BEACH, FL 33572	
BREEZER SAVANNAH D	5450 W SR 32
5450 WEST SR 32	LEBANON, IN 46052
LEBANON, IN 46052	
CLARK MYRON J JR & LOIS M &	5430 W SR 32
BRIAN P & CYNTHIA J DONAHUE	LEBANON, IN 46052
5400 W ST RD 32	
LEBANON, IN 46052	
CLARK MYRON J JR & LOIS M	5400 W SR 32
5400 W SR 32	LEBANON, IN 46052
LEBANON, IN 46052	
CLARK MYRON J JR & LOIS M ETAL	5400 W SR 32
5400 W SR 32	LEBANON, IN 46052
LEBANON, IN 46052	
CLARK JOHN L & JUDITH K	5350 W SR 32
5350 W SR 32	LEBANON, IN 46052
LEBANON, IN 46052	
CLARK JOHN L JR	5300 W SR 32
5300 W SR 32	LEBANON, IN 46052
LEBANON, IN 46052	1200 N 500 M
SHEPHERD PETER D & TERESA J	1288 N 500 W
1288 N 500 W	LEBANON, IN 46052
LEBANON, IN 46052	
SHEPHERD PETER D & TERESA J	5132 W ST RD 32
1288 N 500 W	LEBANON, IN 46052
LEBANON, IN 46052	1002 N E00 W
SHEPHERD PETER D & TERESA J	1002 N 500 W
1288 N 500 W	LEBANON, IN 46052
LEBANON, IN 46052	
YARYAN J MICHAEL & JOYCE A	1025 N 500 W
1025 N 500 W	LEBANON, IN 46052
LEBANON, IN 46052	<u> </u>

KLEMME JOSEPH D & JUDITH L	4870 W SR 32
4870 W SR 32	LEBANON, IN 46052
LEBANON, IN 46052	
KLEMME JOSEPH D & JUDITH L	4750 W SR 32
4870 W SR 32	LEBANON, 46052
LEBANON, IN 46052	
MALATERRE MARDA J	4730 W SR 32
105 HELENA CT	LEBANON, 46052
LEBANON, IN 46052	
HINE K A FARMS INC	4570 W SR 32
4570 W SR 32	LEBANON, IN 46052
LEBANON, IN 46052	- ,
SMITH E BRENT & TRICIA K	4240 W SR 32
4302 S 875 E	LEBANON, 46052
ZIONSVILLE, IN 46077	- ,
BALL LARRY W & CAROL L	4350 W SR 32
4350 W SR 32	LEBANON, 46052
LEBANON, IN 46052	,
BALL LARRY W & CAROL L	4350 W SR 32
4350 W SR 32	LEBANON, IN 46052
LEBANON, IN 46052	
SMITH E BRENT & TRICIA K	4400 W SR 32
4302 S 875 E	LEBANON, 46052
ZIONSVILLE, IN 46077	
SMITH E BRENT & TRICIA K	4250 W SR 32
4302 S 875 E	LEBANON, 46052
ZIONSVILLE, IN 46077	
BALL LARRY W & CAROL L	4350 W SR 32
4350 W SR 32	LEBANON, IN 46052
LEBANON, IN 46052	
SMITH E BRENT & TRICIA K	1000 N 400 W
4302 S 875 E	LEBANON, 46052
ZIONSVILLE, IN 46077	
SMITH E BRENT & TRICIA K	3900 W SR 32
4302 S 875 E	LEBANON, IN 46052
ZIONSVILLE, IN 46077	
STAGGS STEVEN & CYNTHIA J	3760 W SR 32
3760 W SR 32	LEBANON, IN 46052
LEBANON, IN 46052	
POOLE JUDI JO	3602 W SR 32
2930 DETFORD CT	LEBANON, IN 46052
LEBANON, IN 46052	
CLARK VIRGINIA L	3420 W SR 32
2265 S 280 W	LEBANON, IN 46052
1	

FREDERICK DURETTA	3260 W SR 32
3260 W SR 32	LEBANON, IN 46052
LEBANON, IN 46052	
BT SMITH FAMILY LLC	1244 N 325 W
4302 S 875 E	LEBANON, IN 46052
ZIONSVILLE, IN 46077	
SECRIST TIMOTHY S & JANA K	3150 W SR 32
3150 WEST SR 32	LEBANON, IN 46052
LEBANON, IN 46052	
BT SMITH FAMILY LLC	3505 W SR 32
4302 S 875 E	LEBANON, IN 46052
ZIONSVILLE, IN 46077	
BT SMITH FAMILY LLC	3505 W SR 32
4302 S 875 E	LEBANON, IN 46052
ZIONSVILLE, IN 46077	
SMITH E BRENT & TRICIA K	2860 W SR 32
4302 S 875 E	LEBANON, IN 46052
ZIONSVILLE, IN 46077	- ,
BT SMITH FAMILY LLC	2700 W SR 32
4302 S 875 E	LEBANON, IN 46052
ZIONSVILLE, IN 46077	
BT SMITH FAMILY LLC	3505 W SR 32
4302 S 875 E	LEBANON, IN 46052
ZIONSVILLE, IN 46077	
SMITH TRICIA K & DONNA L HUFFMAN	800 N 250 W
TRUSTEES C/O TRICIA SMITH	
4302 S 875 E	LEBANON, IN 46052
ZIONSVILLE, IN 46077	
SMITH TRICIA K & DONNA L HUFFMAN	2470 W SR 32
TRUSTEES C/O TRICIA SMITH	LEBANON, IN 46052
4302 S 875 E	
ZIONSVILLE, IN 46077	
BT SMITH FAMILY LLC	3505 W SR 32
4302 S 875 E	LEBANON, IN 46052
ZIONSVILLE, IN 46077	
LAND RAY C & VICKY	2250 W SR 32
BARRICKMAN LAND	LEBANON, IN 46052
2250 W SR 32	
LEBANON, IN 46052	
BT SMITH FAMILY LLC	1355 W SR 32
4302 S 875 E	LEBANON, IN 46052
ZIONSVILLE, IN 46077	
BT SMITH FAMILY LLC	1550 W SR 32
4302 S 875 E	
ZIONSVILLE, IN 46077	LEBANON, IN 46052

JONES SUSAN R & JENNIFER E	1470 W SR 32
118 ULEN BLVD	LEBANON, IN 46052
LEBANON, IN 46052	LEBANON, IN 40032
ASH DEVELOPMENT LLC	1450 W SR 32
12619 DOE LANE	LEBANON, IN 46052
INDIANAPOLIS, IN 46236	LEBANON, IN 40032
STATE OF INDIANA	
	R/W FOR W SR 32 IN 35-19- 1W
STEVEN ANDREW HUCKLEBERRY	
41 W 300 N	LEBANON, IN 46052
CRAWFORDSVILLE, IN 47933 OCONNER GLEN L ETAL	1400 W SR 32
C/O ROGER L KESSLER	LEBANON, IN 46052
10200 LANTERN RD	
FISHERS, IN 46037	1260 W/ 50 22
ARC CAFEUSA001 LLC	1360 W SR 32
C/O TACO BELL 082406	LEBANON, IA 46052
2325 E CAMELBACK RD STE 1100	
PHOENIX , AZ 85016	1200 20 22
ARC CAFEUSA001 LLC	1360 W SR 32
C/O TACO BELL 082406	LEBANON, IN 46052
2325 E CAMELBACK RD STE 1100	
PHOENIX, AZ 85016	4260 14 65 22
ARC CAFEUSA001 LLC	1360 W SR 32
C/O TACO BELL 082406	LEBANON, IN 46052
2325 E CAMELBACK RD STE 1100	
PHOENIX, AZ 85016	
MARKET DYLAN T & CHELSEA I	8089 W SR 32
8089 WEST SR 32	THORNTOWN, IN 46071
THORNTOWN , IN 46071	
UHLER KRISTI A & MUSGRAVE JULIE	8065 W SR 32
8065 W SR 32	THORNTOWN, IN 46071
THORNTOWN, IN 46071	
SHOCKLEY AMANDA K	8035 W SR 32
8035 W SR 32	THORNTOWN, IN 46071
THORNTOWN, IN 46071	
JL FOOD MART INC	8025 W SR 32
8025 WEST SR 32	LEBANON, 46052
THORNTOWN, IN 46071	
GOOD JIM & RENEE M	7995 W SR 32
5762 HENDERSON DR	LEBANON, 46052
BROWNSBURG, IN 46052	
DOVER CHRISTIAN CHURCH INC	955 N SR 75
955 N SR 75	LEBANON, IN 46052
LEBANON, IN 46052	

COVAULT MATTHEW DAVID	7955 W SR 32	
7955 WEST STATE ROAD 32	LEBANON, IN 46052	
LEBANON, IN 46052		
DOVER CHRISTIAN CHURCH	7701 W SR 32	
955 N SR 75	LEBANON, 46052	
LEBANON, IN 46052		
BEHRENS CHARLES E & SHIRLEY JEAN	7655 W SR 32	
7655 W SR 32	LEBANON, IN 46052	
LEBANON, IN 46052		
NORMAN VIVIAN	7501 W SR 32	
7265 W ST RD 32	LEBANON, IN 46052	
LEBANON, IN 46052		
VENIS RYAN J	7555 W/SD 22	
7555 W SR 32	7555 W SR 32 LEBANON, IN 46052	
	LEBANON, IN 40032	
LEBANON, IN 46052 NORMAN VIVIAN	7205 W SR 32	
7265 W ST RD 32	LEBANON, IN 46052	
LEBANON, IN 46052		
NORMAN MITCHELL & VIVIAN A	7265 W SR 32	
7265 W SR 32	LEBANON, IN 46052	
LEBANON, IN 46052		
SLIPHER JOSEPH N & VAUGHNIE M	7255 W SR 32	
4014 WEST 400 N	LEBANON, IN 46052	
THORNTOWN, IN 46071		
SLIPHER VAUGHNETTA	7205 W ST RD 32	
4014 W 400 N	LEBANON, IN 46052	
THORNTOWN, IN 46071		
TIMMONS RICHARD & SUE LIVING TRUST	6895 W SR 32	
6895 W SR 32	LEBANON, IN 46052	
LEBANON, IN 46052		
TIMMONS RICHARD & SUE LIVING TRUST	6895 W SR 32	
6895 W SR 32	LEBANON, IN 46052	
	LLDAINUN, IN 40032	
LEBANON, IN 46052		

MARSHALL ELIZABETH POGUE & J RICHARD	6505 W SR 32
MARSHALL	LEBANON, 46052
2300 W WILTSHIRE RD	
MUNCIE, IN 47304	
MITCHELL LOREN B & CAROLYN SUE	6031 W SR 32
6412 SILVER LEAF DR	LEBANON, 46052
ZIONSVILLE, IN 46077	
LAFOREST ANTHONY & DAWN	6275 W SR 32
4305 WEST 150 SOUTH	LEBANON, 46052
LEBANON, IN 46052	
BOONE COUNTY REMC CORP	6009 W SR 32
PO BOX 563	LEBANON, 46052
LEBANON, IN 46052	
BRUNES DERECK ALAN TRUSTEE	5985 W SR 32
C/O REV TRUST AGREEMENT	LEBANON, 46052
DERECK ALAN BRUNES	
1175 E 600 N	
PITTSBORO, IN 46167	
BRUNES DERECK ALAN TRUSTEE	5751 W SR 32
C/O REV TRUST AGREEMENT	LEBANON, 46052
DERECK ALAN BRUNES	
1175 E 600 N	
PITTSBORO, IN 46167	
STRAWMYER HUBERT M	5301 W SR 32
1735 W SR 47	LEBANON, 46052
LEBANON, IN 46052	
BUSH JOHN A & BRENDA J	5595 W SR 32
5595 W SR 32	LEBANON, IN 46052
LEBANON, IN 46052	
PLEASANT VIEW CEMETERY	5295 W SR 32
C/O J URBAN	LEBANON, IN 46052
908 NORTHFIELD DR	
LEBANON, IN 46052	
PLEASANT VW CONGREGATINAL CHRISTIAN	5295 W SR 32
CH INC	LEBANON, 46052
5295 W SR 32	
LEBANON, IN 46052	

PLEASANT VIEW CEMETERY	6155 W SR 32
C/O J URBAN	LEBANON, 46052
908 NORTHFIELD DR	
LEBANON, IN 46052	
STAUFFER BENJAMIN & TINA M	5161 W SR 32
5161 W SR 32	LEBANON, IN 46052
LEBANON, IN 46052	
ESSEX ZACHARIAH DANIEL &	5143 W SR 32
BRITTANY N CLAYTON-ESSEX	LEBANON, IN 46052
5143 W SR 32	
LEBANON, IN 46052	
KEITH DIANNA L	964 N 500 W
964 N 500 W	LEBANON, IN 46052
LEBANON, IN 46052	
SPECIALITY GROUP	4725 W SR 32
1914 MENDENHALL DRIVE	LEBANON, 46052
LAS VEGAS, IN 89081	
SMITH E BRENT & TRICIA K	4201 W SR 32
4302 S 875 E	LEBANON, IN 46052
ZIONSVILLE, IN 46077	
	4205 11/05 22
MATEIKA BILLY R	4395 W SR 32
4395 W SR 32	LEBANON, 46052
LEBANON, IN 46052	
SMITH E BRENT	4055 W SR 32
4302 S 875 E	LEBANON, IN 46052
ZIONSVILLE, IN 46077	2505 W CD 22
BT SMITH FAMILY LLC	3505 W SR 32
4302 S 875 E	LEBANON, IN 46052
ZIONSVILLE, IN 46077	2505 W 50 22
SMITH E BRENT & TRICIA K	3505 W SR 32
4302 S 875 E ZIONSVILLE, IN 46077	LEBANON, IN 46052
,	2401 W/ 50 22
BT SMITH FAMILY LLC	3401 W SR 32
4302 S 875 E	LEBANON, IN 46052
ZIONSVILLE, IN 46077	
AVERY JEFFREY L & QUINETTA K	3255 W SR 32
3255 W SR 32	LEBANON, IN 46052
LEBANON, IN 46052	,,
BT SMITH FAMILY LLC	2975 W SR 32
4302 S 875 E	LEBANON, IN 46052
ZIONSVILLE, IN 46077	

BT SMITH FAMILY LLC	2975 W SR 32
4302 S 875 E	LEBANON, IN 46052
ZIONSVILLE, IN 46077	
KNECHT BRENT A & LOUISE A	662 N 300 W
662 N 300 W	LEBANON, IN 46052
LEBANON, IN 46052	
CLEARY ANNE ETAL	300 W 50 N
5351 S MAIN ST	LEBANON, IN 46052
WHITESTOWN, IN 46075	
	3255 W SR 32
4302 S 875 E	LEBANON, IN 46052
ZIONSVILLE, IN 46077	
AGNEW YVONNE C & JOHN E	2517 W SR 32
12244 APOLLO DR	LEBANON, IN 46052
FORT MYERS, FL 33908	LEBANON, IN 40032
BT SMITH FAMILY LLC	1355 W SR 32
4302 S 875 E	LEBANON, IN 46052
ZIONSVILLE, IN 46077	LEBANON, IN 40032
BLANKENSHIP TRACY S	2255 W SR 32
2255 W ST RD 32	LEBANON, IN 46052
LEBANON, IN 46052	LEBANON, IN 40032
IVY KNOLL LLC	2051 W SR 32
12618 WINDING CK LANE	LEBANON, IN 46052
FISHERS, IN 46038-1049	LEBANON, IN 40032
FISHERS, IN 40038-1045	
LOWE RICHARD L & JUDY DIANN	2155 W SR 32
2155 W SR 32	LEBANON, IN 46052
LEBANON, IN 46052	,
- ,	
SAVAGE MELISSA	1995 W SR 32
1995 W STATE ROAD 32	LEBANON, IN 46052
LEBANON, IN 46052	
AUTREY BILLY & NANCY	1955 W SR 32
1955 W SR 32	LEBANON, IN 46052
LEBANON, IN 46052	, , , , , , , , , , , , , , , , , , ,
,	
MCAFEE JEFFREY A & SUSAN	1925 W SR 32
1925 W SR 32	LEBANON, IN 46052
LEBANON, IN 46052	
MCAFEE JEFFREY A & SUSAN	1925 W SR 32
1925 W SR 32	LEBANON, IN 46052
LEBANON, IN 46052	
OBRIEN TRUDIE A	1865 W SR 32
1865 W SR 32	LEBANON, IN 46052
LEBANON, IN 46052	
· · · · · · · · · · · · · · · · · · ·	

BOWMAN JOHN J & REBECCA J	1855 W SR 32
1855 W SR 32	LEBANON, IN 46052
LEBANON, IN 46052	
MCGUIRE MICHAEL KENT	1845 W SR 32
1845 W SR 32	LEBANON, IN 46052
LEBANON, IN 46052	
NORTH ENTERPRISES LLC	405 N ENTERPRISE BLVD
C/O POWER TRAIN SERV-LYLE BASS	LEBANON, IN 46052
5140 COMMERCE CIRCLE	
INDIANAPOLIS, IN 46237	
TTS REAL ESTATE LP	449 N ENTERPRISE BLVD
400 N ENTERPRISE BLVD	LEBANON, IN 46052
LEBANON, IN 46052	
LEX LEBANON LP	1285 W SR 32
C/O LEXINGTON REALTY	LEBANON, IN 46052
TR/ NATASHA ROBERTS	
ONE PENN PLAZA STE 4015	
NEW YORK, NY 10119	

Please note that all property owners were mailed a hard copy of the legal notice on April 24, 2023.

## Early Coordination Stakeholders Mailing List

Agency	Address	Email	
INDOT, Crawfordsville	41 W 300 N	Rkurtz@indot.in.gov	
District	Crawfordsville, IN 47933	Karnold2@indot.in.gov	
Federal Highway	575 N. Pennsylvania Street	k.carmanygeorge@dot.gov	
Administration	Room 254		
	Indianapolis, IN 46204		
Natural Resources	6013 Lakeside Boulevard	john.allen@usda.gov	
Conservation Service	Indianapolis, IN 46204		
IDNR, Division of Fish and	402 West Washington	environmentalreview@dnr.in.gov	
Wildlife	Street Room W273		
	Indianapolis, IN 46204		
U.S. Department of Housing	Metcalf Federal Building	erik.r.sandstedt@hud.gov	
and Urban Development	77 West Jackson Boulevard		
	Room 2401		
	Chicago, IL 60604		
U.S. Army Corps of	Indianapolis Reg. Office.	RegulatoryApplicationsLRL@usace.army.mil	
Engineers	Indianapolis, IN 46204		
U.S. Fish and Wildlife Service	620 South Walker St.	robin mcwilliams@fws.gov	
Bloomington Office	Bloomington, IN 47403		
National Park Service	601 Riverfront Drive	Mwro Compliance@nps.gov	
	Omaha, NE 68102		
Indianapolis Metropolitan	200 E. Washington St.	Anna.gremling@indympo.org	
Planning Commission	Suite 2322	Sean.northup@indympo.org	
	Indianapolis, IN 46204		
Local Floodplain	116 W. Washington St.	rwhittington@co.boone.in.us	
Coordinator	Suite 101		
	Lebanon, IN 46052		
Boone County Area Plan	116 W. Washington St.	rcardis@co.boone.in.us	
Commission	Suite 101		
	Lebanon, IN 46052		
Boone County Surveyor	116 W. Washington St.	khedge@co.boone.in.us	
	Lebanon, IN 46052		
Boone County Highway	116 W. Washington St.	Nparr@co.boone.in.us	
Department	Lebanon, IN 46052		
Boone County Soil and	801 W. Pearl St.	svaughn@co.boone.in.us	
Water	Suite C	46050	
	Lebanon, IN 46052		
Boone County	116 W. Washington St.	commissioners@co.boone.in.us	
Commissioners	Lebanon, IN 46052		
Boone County Council	201 Courthouse Square		
MC4 Coordinates	Lebanon, IN 46052	Drawell@laborar.in	
MS4 Coordinator	1301 Lafayette Ave.	Dnewell@lebanon.in.gov	
	Lebanon, IN 46052		

Agency	Address	Email
Pleasant View Church	5295 W. SR 32	N/A
	Lebanon, IN 46052	
Dover Christian Church	955 IN-75	N/A
	Lebanon, IN 46052	
Western Boone Junior-	1205 IN-75	N/A
Senior High School	Thorntown, IN 46071	
IDNR, Oil and Gas Division	402 W. Washington St.	N/A
	Room W293	
	Indianapolis IN 46204	

Please note that all early coordination stakeholders were either emailed or mailed a hard copy of the legal notice on April 24, 2023.

Lead Des. Number: 1800060 SR 32: Auxiliary Lanes Boone County, Indiana

No.	Name (Please print)	Address, City, State	Zip Code
1	JUANitA Miller	8360 W St. Rd 32 Thorntown, IN	46071
2	Karen Arnold		
3	Jessica Müller		
4	Scott J. Chriddep		
5	RICHARDUMONE	6895W32	46052
6	RON WILSON	8089 W32	
7	Jackie Hine	4570W 32	
8	PAM Miller	9225 W. Baseline Rd Jamestown, IN	46147

May 11, 2023

Page 1

RQAW Project Number 20-500-165-1

G39 of 80

## Lead Des. Number: 1800060 SR 32: Auxiliary Lanes

Boone County, Indiana

No.	Name (Please print)	Address, City, State	Zip Code
9	Doul RichARDSON	7629 W 50 S CEBANON, IN	46052
10		Dover Cometerty BOAD. 5483N275W L&Bono-In	4/6052
< 11	Sthawnyer		
	Ronald L. Coy	3934E 8500. Kirklin In	46050
12	1		
13	Ric LAFollette	11333 W.S.A. 32 THORNTOWN	46071
15	Hathy Green	1441 N. Terrace Rd. Thorntain	46071
14	Devon Chawson	9683 W St Rd 32 Jamestown	46147
15	Kathy Clanson	9683 W & Boone Cy Surveyn	
16	J. M. GDGO WAS	9683 W & Boone Cy Surveyn MA POQO- AAVANGE VNG	46/2

Page 2

RQAW Project Number 20-500-165-1

G40 of 80

Lead Des. Number: 1800060 SR 32: Auxiliary Lanes Boone County, Indiana

May 11, 2023

No.	Name (Please print)	Address, City, State	Zip Code
17	Randall Tomes	1501 N. 600 W.	46052
18	Lise Reason	5855 W 200 N	46052
19	Chad Timmony	773N200W	46052
20	Matthew Mong	7835 Sastana Cor, Indels, IN	46278
21	Amanda Shocklung	8835 W St Rol 32, Lebanon	46071
22	Jost Ford	940 StRD75 LeRun	46052
23			
24		-	

Page 3

RQAW Project Number 20-500-165-1

G41 of 80

### Lead Des. Number: 1800060

### SR 32: Auxiliary Lanes

Boone County, Indiana

#### May 11, 2023

No.	Name (Please print)	Address, City, State	Zip Code
65	TIM JANA SECRIST	3150 W, STRA 32 LEBADION	46052
66	CHARLES BEHRENS	7655 W STATE RUAD 32 LEBANON, IN	46052
67	GORG Hore	7565 M. SUGAR CREEK RD TEMM THOMTOWN	46071
68	Terry + Anita Tate	8830 E. St. Rd 32 Crawfordsville, FN	47933
69	Diana Freeman	8440 N 200 W Thorntown, IN	46071
70	Tim Holzhauca	,	
71	Agan Suspitas	5231 WLSON Thomas, IN.	46071
72	Randy HOWARD	7955 W STRD 32	46052

page.

Page 9

RQAW Project Number 20-500-165-1

Please note that the sign in sheets got separated as the public was signing in. This is why there is a gap between the No. of attendees between this page and the previous



## **INDIANA DEPARTMENT OF TRANSPORTATION**

Crawfordsville District 41 West 300 North Crawfordsville, Indiana 47933 PHONE: (855) 463-6848 FAX: (765) 364-9226 Eric Holcomb, Governor Michael Smith, Commissioner

Thursday, May 11, 2023

Welcome Local Resident, Interested Citizen, and Elected / Local Public Official:

## Welcome to the Indiana Department of Transportation's (INDOT) public hearing regarding proposed SR 32 Roadway Improvement Project in Boone County (Lead Des. No. 1800060).

The purpose of this public hearing is to offer all interested persons an opportunity to comment on current design plans and the environmental document for this project.

There are several ways your comments may be presented this evening and following tonight's public hearing. You may submit comments in the following manner:

- 1. **Complete** a comment form and return it to an INDOT representative attending the public hearing. Comment forms are available at the sign-in table and also included in your information packet.
- 2. **Participate** as speaker during the comment session following tonight's presentation.
- 3. **E-mail** comments to the INDOT Project Manager, Karen Arnold at: <u>karnold2@indot.in.gov</u> or RQAW Project Manager at <u>dsievers@rqaw.com</u>.
- 4. **Mail** comments to Karen Arnold at INDOT Crawfordsville District at 41 West 300 North, Crawfordsville, Indiana 47933. Or to Dylan Sievers at RQAW at 8770 North Street, Suite 110, Fishers, IN 46038.
- 5. **Call** Karen Arnold (INDOT PM) at 765-361-5241 or Dylan Sievers (RQAW PM) at 317-588-1739.
- 6. **Visit** the Crawfordsville District webpage to learn more about this project at <u>Crawfordsville.indot.in.gov</u>.
- 7. **Submit comments (or have comments postmarked by)** <u>May 26, 2023.</u> Comments will be reviewed and considered as part of the INDOT decision making process.
- 8. **Questions?** Contact INDOT Customer Service at 1-855-INDOT-4-U (1-855-463-6848) INDOT@indot.in.gov.

The Crawfordsville District is responsible for maintaining 5,003 lane miles of state roads, 850 lane miles of interstate, 1,556 large culverts, 899 state bridges, 159 snow routes, 378 traffic signals, 89 flashers, 48,283 road signs, and 969 panel signs.

There are five subdistricts (Cloverdale, Crawfordsville, Frankfort, Terre Haute and West Lafayette) and 13 counties (Benton, Boone, Clay, Clinton, Fountain, Hendricks, Montgomery, Parke, Putnam, Tippecanoe, Vermillion, Vigo and Warren) in this west central Indiana district.

www.in.gov/dot/ An Equal Opportunity Employer



#### **Public Hearing Agenda**

Meeting Called to Order Formal presentation Public Comment Session Informal Session (Not part of official record)

All substantive comments received prior to, during and following the public hearing will be evaluated and responded to in writing within subsequent project documentation. The documentation will address concerns presented during the public hearing process and describe project decisions reached following careful consideration of the views and concerns of the public.

## The project team will be available in the display area to explain project details and address questions prior to and following the public hearing.

The draft environmental document is available for public review and inspection at the following locations:

- Public Viewing Location:
  - o Lebanon Public Library at: 104 E. Washington St., Lebanon, IN 46052
  - o INDOT Crawfordsville District at: 41 West 300 North, Crawfordsville, IN 47933
- INDOT Crawfordsville District Office Address:
  - o 41 West 300 North, Crawfordsville, Indiana 47933.
- INDOT District Webpage:
  - o <u>Crawfordsville.indot.in.gov</u>

#### Thank you for attending tonight's public hearing.



## **INDIANA DEPARTMENT OF TRANSPORTATION**

Crawfordsville District 41 West 300 North Crawfordsville, Indiana 47933 PHONE: (855) 463-6848 FAX: (765) 364-9226 Eric Holcomb, Governor Michael Smith, Commissioner

#### **Project Location:**

The Federal Highway Administration (FHWA) and the Indiana Department of Transportation (INDOT), Crawfordsville District is proceeding with a federal aid roadway project along SR 32. This project extends along SR 32 from 3.69 miles west of SR 75 to 0.5 mile west of I-65, for a total work length of approximately 8.66 miles.

#### **Project Description:**

The preferred alternative involves a functional Hot Mix Asphalt (HMA) minor structural overlay along SR 32 and the addition of three passing lanes (two eastbound (EB) and one westbound (WB)) that will each be approximately one mile long.

#### HMA Overlay Project Limits:

The limits of the HMA overlay portion of the project (Des. No. 1900361) extends from 0.05 mile west of SR 75 to 0.5 mile west of I-65.

#### Passing Lanes Project Limits:

The limits of the added passing lanes portion of this project (Des. No. 1800060) extends from 3.69 miles west of SR 75 to 1.41 miles east of SR 75.

- Eastbound Passing Lane 1: Begins just east of CR 1175W and ends at CR 1075W.
- <u>Westbound Passing Lane 1:</u> Begins at CR 950W and ends 1 mile east of CR 950W.
- <u>Eastbound Passing Lane 2</u>: Begins just east of the high school and ends at CR 650W.

In total, the proposed improvements will involve 6.62 miles of mill and resurface with approximately three miles of added passing lanes. Please note that the net project length is 8.66 miles, as one passing lane (Eastbound Passing Lane 2) is within the HMA overlay limits, while the other two are outside the HMA overlay limits. New ditches will need to be established within the passing lane areas. In the three areas where the passing lane, and 3-foot-wide paved shoulders. An additional 5-foot-wide aggregate shoulder will be installed along the passing lane for a total shoulder width of 8-foot. In addition, all small structures within the limits of the three passing lane locations will need to be replaced to facilitate the additional pavement width. Please refer to the CE document for all structures to be replaced and associated Des Nos. Lastly, Des No. 2101655 will include adding a curbed concrete island (approximately 6 inches in height) to better define the entrance to the gas station, located on the southwest corner of the SR 32/SR 75 intersection.

#### **Purpose and Need:**

Need:

The need for this project stems from the Level of Service (LOS) along this section of SR 32, which is predicted to drop from a LOS C to a LOS D by 2044. There are six levels of service ranging from A to F. LOS A

www.in.gov/dot/ An Equal Opportunity Employer



represents the best operating conditions from the traveler's perspective and LOS F the worst. In addition, there is a need to correct the deteriorating pavement condition, which is currently exhibiting signs of wheel rutting, longitudinal cracking, and large amounts of crack sealing from previous repairs. Crack sealant helps to temporarily reduce water infiltration, but when water penetrates the crack sealant it will lead to substantial damage to the pavement structure. Lastly, at the gas station located on the southwest corner of the SR 32/SR 75 intersection, there is currently no defined entrance/exit for the gas station. This results in confusion for motorist entering and exiting the gas station, and it creates conflicts for motorist accessing SR 32 from SR 75.

#### Purpose:

The purpose of this project is to increase opportunity for passing slower traffic and reduce percent time spent following along SR 32. In addition, the purpose is to restore the rideability of the pavement, and to improve access control at the gas station in the southwest quadrant of the SR 32/SR75 intersection.

#### **<u>Right-of-Way:</u>**

This project will require approximately 4.10 acres of permanent right-of-way and 2.01 acres of temporary rightof-way. Additionally, this project will need to re-acquire approximately 9.21 acres of right-of-way consisting of the paved surface of SR 32 (from centerline to edge of pavement) and defined roadside ditches, which is currently in transportation use and used to maintain the roadway.

#### **Schedule:**

- Public Comments Due: May 26, 2023
- Finalize Environmental Document: July 2023
- Right-of-Way Acquisition: July 2023
- Contractor Award of Project (Letting): April 2024
- Begin Construction Season 1 June 2024
- Begin Construction Season 2 April 2025

#### Cost:

The estimated cost of this project is approximately \$16,500,000 and uses both federal and state funds.

#### Maintenance of Traffic (MOT):

The MOT plan for this project will consist of phased construction to limit the impact to commuters during construction of the passing lanes. A road closure or detour route is not anticipated. After the passing lanes are constructed, the HMA overlay can be constructed by utilizing flagging operations. Two-way traffic is anticipated to be maintained along SR 32. In addition, access to all properties will be maintained at all times during construction.

#### **Project Resource Locations:**

Lebanon Public Library 104 E. Washington Street Lebanon, IN 46052 INDOT Crawfordsville District 41 West 300 North Crawfordsville, IN 47933

You are also encouraged to visit the project webpage at: (<u>Crawfordsville.indot.in.gov</u>) to learn more about this project and review the project documents, including the design plans and environmental document.



## **INDIANA DEPARTMENT OF TRANSPORTATION**

Crawfordsville District 41 West 300 North Crawfordsville, Indiana 47933 PHONE: (855) 463-6848 FAX: (765) 364-9226 Eric Holcomb, Governor Michael Smith, Commissioner

### PUBLIC HEARING COMMENT SHEET

Thank you for attending this evening's public hearing. Please submit comments by using the space provided below. INDOT appreciates your attendance and participation this evening. <u>Please ensure your comments are postmarked by May 26, 2023, for inclusion into the public hearing transcript</u>. Comments may be mailed or submitted via email to the contacts listed below.

INDOT ATTN: Karen Arnold 41 West 300 North Crawfordsville, IN 47933 Phone: 765-361-5241 Email: <u>karnold2@indot.in.gov</u> RQAW ATTN: Dylan Sievers 8770 North Street, Suite 110 Fishers, IN 46038 Phone: 317-588-1739 Email: <u>dsievers@rqaw.com</u>

Hearing Date: May 11, 2023 Project: SR 32 Roadway Improvement Project (Lead Des. No. 1800060)

Name: (Please Print)

Address: \_\_\_\_\_

COMMENTS:\_\_\_\_\_

Signature: \_\_\_\_\_

www.in.gov/dot/ An Equal Opportunity Employer

