Categorical Exclusion Appendix D Section 106 of the National Historic Preservation Act (NHPA)

Date: 9/29/20

Project Designation Number: 1600886

Route Number: SR 234

Project Description: Small Structure Replacement, 1.56 miles east of US 41

The proposed project involves a small structure replacement located on State Route (SR) 234, approximately 1.56 miles east of US 41, in Fountain County, Indiana. The project will replace the existing 12.7-foot span by 6.8-foot vertical opening concrete box culvert with a new reinforced concrete box culvert that has a 13-foot span by 7-foot vertical opening. The structure will be sumped 1 foot with class 1 riprap at the inlet and outlet for scour protection. Appropriate anchors, headwalls, and wing walls will also be constructed. Additionally, approximately 225 feet of guardrail and end treatments will be installed on the north and south sides of the structure. Approximately 1.19 acres of right-of-way is anticipated to complete the project.

Feature crossed (if applicable): UNT to Panther Creek

City/Township: Millcreek Township	County: Fountain
Information reviewed (please check all that appl	ly):
General project location map VSGS map	Aerial photograph 🔽 Interim Report
Written description of project area 🛛 🔽 Genera	l project area photos 🛛 🔽 Soil survey data
Previously completed historic property reports	Previously completed archaeology reports
Bridge Inspection Information 🔽 SHAARD	SHAARD GIS Streetview Imagery

Other (please specify): Online property record cards:

https://beacon.schneidercorp.com/Application.aspx?AppID=907&LayerID=17344&PageTypeID=1&PageID=779 <u>8</u>; Engineering Assessment, Small Structure Project, SR 234 in Fountain County, Des. No. 1600886, prepared by Crawfordsville District Technical Services Division, March 2017; MPPA information submitted by RQAW, dated <u>8</u>/10/2020

Bundy, Paul D. and Andrew V. Martin

2020 A Phase Ia Archaeological Field Reconnaissance for a Proposed SR 234 Small Structure Replacement Project, 1.56 Miles East of US 41 in Fountain County, Indiana (INDOT Des. No. 1600886). Report on file, Indiana Department of Transportation, Cultural Resources Office, Indianapolis, In.

Please specify all applicable categories and condition(s) (conditions that are applicable are highlighted):

- A-9. Installation, repair, or replacement of erosion control measures along roadways, waterways and bridge piers within previously disturbed soils.
- B-4. Installation of new safety appurtenances, including but not limited to, guardrails, barriers, glare screens, and crash attenuators, under the following conditions *[BOTH Condition A, which pertains to Archaeological Resources, and Condition B, which pertains to Above-Ground Resources, must be satisfied]*:

Condition A (Archaeological Resources)

Page 1 4

One of the two conditions listed below must be met (EITHER Condition i or Condition ii must be satisfied):

- i. Work occurs in previously disturbed soils; OR
- ii. Work occurs in undisturbed soils and an archaeological investigation conducted by the applicant and reviewed by INDOT Cultural Resources Office determines that no National Register-listed or potentially National Register-eligible archaeological resources are present within the project area. If the archaeological investigation locates National Register-listed or potentially National Registereligible archaeological resources, then full Section 106 review will be required. Copies of any archaeological reports prepared for the project will be provided to the DHPA and any archaeological site form information will be entered directly into the SHAARD by the applicant. The archaeological reports will also be available for viewing (by Tribes only) on INSCOPE.

Condition B (Above-Ground Resources)

Work does not occur adjacent to or within a National Register-listed or National Register-eligible district or individual above-ground resource

B-9. Installation, replacement, repair, lining, or extension of culverts and other drainage structures under the conditions listed below *[BOTH Condition A, which pertains to Archaeological Resources, and Condition B, which pertains to Above-Ground Resources, must be satisfied]*:

Condition A (Archaeological Resources)

One of the two conditions listed below must be met *(EITHER Condition i or Condition ii must be satisfied)*:

- i. Work occurs in previously disturbed soils; OR
- ii. Work occurs in undisturbed soils and an archaeological investigation conducted by the applicant and reviewed by INDOT Cultural Resources Office determines that no National Register-listed or potentially National Register-eligible archaeological resources are present within the project area. If the archaeological investigation locates National Register-listed or potentially National Registereligible archaeological resources, then full Section 106 review will be required. Copies of any archaeological reports prepared for the project will be provided to the DHPA and any archaeological site form information will be entered directly into the SHAARD by the applicant. The archaeological reports will also be available for viewing (by Tribes only) on INSCOPE.

Condition B (Above-Ground Resources)

One of the conditions below must be met (EITHER Condition i or Condition ii must be satisfied):

- i. Work does not involve installation of a new culvert and other drainage structure, and there are no impacts to unusual features, including but not limited to historic brick or stone sidewalks, curbs or curb ramps, stepped or elevated sidewalks and retaining walls, under one of the following conditions *(Condition a, Condition b, or Condition c must be satisfied)*:
 - a. The structure exhibits no wood, stone, or brick structures or parts therein; OR
 - b. The structure exhibits only modern wood, stone, or brick structures or parts therein; OR
 - c. The structure exhibits non-modern wood, stone, or brick structures or parts therein and the following conditions are met (*BOTH Condition 1 AND Condition 2 must be met*):
 - 1. Work does not occur adjacent to or within a National Register-listed or National Registereligible district or individual above-ground resource; *AND*
 - The structure lacks sufficient integrity and/or a context that suggests it might have engineering or historical significance. Under this condition, a qualified professional (meeting the Secretary of Interior's Professional Qualification standards [48 Federal Register (FR) 44716]) must prepare an analysis and justification that the structure lacks sufficient integrity

and/or a context that suggests it might have engineering or historical significance. This documentation must be reviewed and approved by INDOT Cultural Resources Office.

- ii. Work involves the installation of a new culvert and other drainage structures AND/OR there may be impacts to unusual features, including historic brick or stone sidewalks, curbs or curb ramps, stepped or elevated sidewalks and retaining walls, under the following conditions (*BOTH Condition a and Condition b must be satisfied*):
 - a. Work does not occur adjacent to or within a National Register-listed or National Register-eligible district or individual above-ground resource; *AND*
 - b. The subject structure exhibits one of the characteristics described below (Condition 1, Condition 2 or Condition 3 must be satisfied).
 - 1. The structure exhibits no wood, stone, or brick structures or parts therein; OR
 - 2. The structure exhibits only modern wood, stone, or brick structures or parts therein; OR
 - 3. The structure exhibits non-modern wood, stone, or brick structures or parts therein but lacks sufficient integrity and/or a context that suggests it might have engineering or historical significance. Under this condition, a qualified professional (meeting the Secretary of Interior's Professional Qualification standards [48 Federal Register (FR) 44716]) must prepare an analysis and justification that the structure lacks sufficient integrity and/or a context that suggests it might have engineering or historical significance. This documentation must be reviewed and approved by INDOT Cultural Resources Office.

Are there any commitments associated	with this project?	' If yes, please explain and include in the
Additional Comments Section below.	yes 🗌	no 🖂

Does the project result in a de minimis impact to a Se	ction 4(f) protect	ed historic resource? If yes, j	please
explain in the Additional Comments Section below.	yes	no 🖂	

Additional Comments:

Above-ground Resources

With regard to above-ground resources, an INDOT Cultural Resources Office (CRO) architectural historian who meets the Secretary of the Interior's Professional Qualification Standards as per 36 CFR Part 61 performed a desktop review, checking the Indiana Register of Historic Sites and Structures (State Register) and National Register of Historic Places (National Register) lists for Fountain County. No listed properties are located near the project area.

The "Fountain County Interim Report" (1988; Millcreek Township Scattered Sites) of the Indiana Historic Sites and Structures Inventory (IHSSI) was checked. The National Register & IHSSI information is available in the Indiana State Historic Architectural and Archaeological Research Database (SHAARD) and the Indiana Historic Buildings, Bridges, and Cemeteries Mapping (IHBBCM). No IHSSI properties are recorded within 0.25 mile of the small structure, which would serve as a more than adequate area of potential effects (APE) given the project scope.

The entire APE on the north side of SR 234 is composed of agricultural fields. Three properties with houses are located on the south side of SR 234 within the APE. None of the houses are present on the USGS 7.5' series Wallace, Indiana topographic quadrangle map from 1961. A review of information found through online property records, including photographs, confirms that the houses are of late-20th century construction. The easternmost house, located at 863 E SR 234, is a ranch style house that was built circa 1993. The second house, located at 923 E SR 234, is a ranch style house that was built circa 1994. The third house, located at 1045 E SR 234, was built circa 2006.

Minor Projects PA Project Assessment Form

The small structure itself is a concrete slab bridge spanning 12.7' to concrete abutments with a 6.8'vertical opening. The total length of the small structure is approximately 24.0', the structure is under approximately 10" to 12" of existing HMA roadway material as cover and is not skewed. It has concrete railings with bush hammered panels. It was likely constructed in the early-mid-20th century. It is a common type seen across the Indiana landscape and it does not appear to possesses any historical or engineering significance that would indicate it is National Register eligible.

Based on the available information, as summarized above, no above-ground concerns exist.

Archaeological Resources

An INDOT Cultural Resources Office (CRO) archaeologist, who meets the Secretary of the Interior's Professional Qualification Standards as per 36 CFR Part 61, reviewed the Phase Ia report prepared by CRA (Bundy and Martin 2020) for the subject project and determined that there are no archaeological concerns. An approximate 1.5 acre survey area was examined for archaeological resources through visual inspection of disturbed r/w, the excavation of 20 shovel probes, one auger, and cleaning and examination of the stream bank. No archaeological sites were identified and though there is a potential for buried deposits, the completed auger probe and stream bank inspection are considered enough effort to determine that no buried archaeological deposits are within the survey area. Therefore, it is recommended that the project be allowed to proceed as planned without additional archaeological work.

<u>Accidental Discovery</u>: If any archaeological artifacts or human remains are uncovered during construction, demolition, or earth moving activities, construction in the immediate area of the find will be stopped, and the INDOT Cultural Resources Office and the Division of Historic Preservation and Archaeology will be notified immediately.

INDOT Cultural Resources staff reviewer(s): Mary Kennedy & Shaun Miller

***Be sure to attach this form to the National Environmental Policy Act documentation for this project. Also, the NEPA documentation shall reference and include the description of the specific stipulation in the PA that qualifies the project as exempt from further Section 106 review.



Where applicable, the use of this form is recommended but not required by the Division of Historic Preservation and Archaeology.

Author: Paul D. Bun	ıdy		
	Date (month, day, year): August 31, 2020		
Project Title: Replace	e Ia Archaeological Field Reconnaissance for a Proposed SR 234 Small Structure ement Project, 1.56 Miles East of US 41 in Fountain County, Indiana (INDOT Des. No. 6) (Cultural Resource Analysts, Inc., Contract Publication Series 20-378)		
	PROJECT OVERVIEW		
Project Description:	The Indiana Department of Transportation (INDOT) has proposed a small structure replacement in Fountain County, Indiana (Figures 1 and 2). The structure is located on SR 234 (CV 234-023-18.14), approximately 1.56 miles east of US 41 in Fountain County, Indiana. The project will replace the existing 3.9 m (12.7 ft) span by 2.1 m (6.8 ft) vertical opening concrete box culvert with a new reinforced concrete box culvert that has a 4.0 m (13.0 ft) span by 2.1 m (7.0 ft) vertical opening. The structure will be sumped 0.3 m (1.0 ft) with class 1 riprap at the inlet and outlet for scour protection. Appropriate anchors, headwalls, and wing walls will also be constructed. Additionally, approximately 68.6 m (225 ft) of guardrail and end treatments will be installed on the north and south sides of the structure. In total, the area archaeologically surveyed for the project encompasses approximately 0.6 ha (1.5 acres) within proposed construction limits and right-of-way.		
INDOT Designation	Number/ Contract Number: Des. No. 1600886 Project Number: CRA No. I20R012		
DHPA Number: N/A Approved DHPA Plan Number: N/A			
Prepared For: RQA	W Corporation		
Contact Person: Ky	le Boot		
Address: 8770 Nort	th Street, Suite 110		
City: Fishers	State: IN ZIP Code: 47038		
Telephone Number:	(317) 588-1795Email Address: kboot@rqaw.com		
Principal Investigator	r: Andrew V. Martin, RPA		
Signature:	MIN. Mai		
Company/Institution: Cultural Resource Analysts, Inc. (CRA)			
Address: 201 North	west Fourth Street, Suite 204		
City: Evansville	State: IN ZIP Code: 47708		
Telephone Number:	(812) 253-3009 Email Address: amartin@crai-ky.com		
Des. Number 1600886	Appendix D: Section 106 of the National Historic Preservation Act (NHPA) D-5		

Recommendation

The archaeological records check has determined that the project area has the potential to contain archaeological resources and a Phase Ia archaeological reconnaissance is recommended.						
	The archaeological records check has determined that the project area does not have the potential to contain archaeological resources and no further work is recommended before the project is allowed to proceed.					
The Phase Ia archaeological reconnai recommended that the project be allo	ssance has located no archaeological sites within the project area and it is wed to proceed as planned.					
have the potential to contain buried and	ssance has determined that the project area includes landforms which rchaeological deposits. It is recommended that Phase Ic archaeological ted before the project is allowed to proceed.					
	ssance has determined that the project area is within 100 feet of a ont Plan is required per IC-14-21-1-26.5.					
Cemetery Name: None						
Other Recommendations/Commitments: The small portion of the survey area mapped on alluvial soils and found to be intact consisted of approximately 9.6 sq m (103.3 sq ft). The completed auger probe and stream bank inspection are considered enough effort to determine that no buried archaeological deposits are within the survey area.						

Pursuant to IC-14-21-1, if any archaeological artifacts or human remains are uncovered during construction, demolition, or earthmoving activities, state law (Indiana Code 14-21-1-27 and 29) requires that the discovery must be reported to the Department of Natural Resources within two (2) business days. In that event, please call (317) 232-1646.

Attachments

\times	Figure	showing	project	location	within	Indiana.
----------	--------	---------	---------	----------	--------	----------

- \boxtimes USGS topographic map showing the project area (1:24,000 scale).
- Aerial photograph showing the project area, land use and survey methods.
- \boxtimes Photographs of the project area.
- Project plans (*if available*)

Other Attachments:	References Cited		
References Cited:	See attachment		
Comments: No further comments			
	Curation		

Curation Facility for Project Documentation: Cultural Resource Analysts, Inc., Evansville, Indiana

Categorical Exclusion Appendix E Red Flag and Hazardous Materials



INDIANA DEPARTMENT OF TRANSPORTATION

Driving Indiana's Economic Growth

100 North Senate Avenue Room N642 Indianapolis, Indiana 46204-2216 (317) 232-5348 FAX: (317) 233-4929

Eric Holcomb, Governor Joe McGuinness, Commissioner

Date: November 30, 2017

- To: Hazardous Materials Unit **Environmental Services** Indiana Department of Transportation 100 N Senate Avenue, Room N642 Indianapolis, IN 46204
- From: Harlan Ford Crawfordsville District 41 W 300 N Crawfordsville, IN Hford1@indot.in.gov
- Re: **RED FLAG INVESTIGATION** 1600886, State Project Small Structure Replacement SR-234, CV 234-023-18.14 Fountain County, Indiana

NARRATIVE

This project is located on SR-234 1.56 miles E. of US-41 at RP 18+14 in Fountain County. SR-234 is not part of the National Highway System or the National Truck Network. SR-234 is classified as being a Rural Major Collector on the 3R System and is not part of the 4R System. The project involves the replacement of a box culvert. Small structure replacement is the only option for this project due to the advanced deterioration of the current structure. The project is not expected to require additional right of way, however if that should change the amount purchased should be limited as much as possible. The type of excavation to occur includes, 50' of full depth pavement removal, small structure removal, and underdrain perpetuation. At this time, the unofficial MOT plan is to use a detour and close SR-234. By closing SR-234 traffic would be required to detour to the north travelling along US-41 to the west and SR-341 to the east in order to connect to SR-32 as an alternate east-west route. This project may also have restriction prohibiting work in the waterway between the dates of April 1st through June 30th in consideration of fish spawning. Also, this project is likely to involve some tree clearing. The tree clearing will be restricted to April 1st through September 30th in consideration of endangered bat species.

SUMMARY

T				
Infrastructure				
Indicate the number of items of concern found within 0.5 mile and an explanation why each item within				
the 0.5 mile search radius	will/will not impact the pr	roject. If there are no item	s, please indicate N/A:	
Religious Facilities	N/A	Recreational Facilities	N/A	
Airports	N/A	Pipelines	N/A	

www.in.gov/dot/ An Equal Opportunity Employer

Cemeteries	N/A	Railroads	N/A
Hospitals	N/A	Trails	N/A
Schools	N/A	Managed Lands	N/A

Explanation: N/A

Water Resources

Indicate the number of items of concern found within 0.5 mile and an explanation why each item within the 0.5 mile search radius will/will not impact the project. If there are no items, please indicate N/A:

			· · · · · · · · · · · · · · · · · · ·
NWI - Points	1	NWI - Wetlands	N/A
Karst Springs	N/A	IDEM 303d Listed Lakes	N/A
Canal Structures – Historic	N/A	Lakes	1
NWI - Lines	1	Floodplain - DFIRM	N/A
IDEM 303d Listed Rivers and Streams (Impaired)	N/A	Cave Entrance Density	N/A
Rivers and Streams	1	Sinkhole Areas	N/A
Canal Routes - Historic	N/A	Sinking-Stream Basins	N/A
Urbanized Area Boundary (UAB)	N/A		

Explanation:

NWI POINTS

One NWI point was located within 0.5 mile radius of the project area. It is located 0.33 miles south of the project area and no impact is expected.

NWI LINES

One NWI line was located passing through the 0.5 mile radius of the project area. It is located 0.09 miles southwest of the project area and no impact is expected.

Rivers and Streams

Panther Creek and was identified within the 0.5 mile search radius of the project area. It is located 0.08 miles southwest of the project area and no impact is expected.

Due to the proximity of the structure it is likely that additional water resources such as unnamed tributaries, regulated drains, wetlands, and roadside ditches are located in the project area. A Waters of the US Report will be prepared and coordination with INDOT Ecology and Waterway Permitting will occur.

<u>Lakes</u>

One lake was identified in the half mile radius of the project area. The lake is un-named on GIS and is located 0.41 miles northwest of the project area. No impact is expected.

Mining/Mineral Exploration				
Indicate the number of items of concern found within 0.5 mile and an explanation why each item within				
the 0.5 mile search radius will/will not impact the project. If there are no items, please indicate N/A:				
Petroleum Wells N/A Petroleum Fields N/A				

www.in.gov/dot/ An Equal Opportunity Employer

Mines – Surface	N/A	Mines – Underground	N/A
-----------------	-----	---------------------	-----

Explanation: N/A

Hazardous Material Concerns Indicate the number of items of concern found within 0.5 mile and an explanation why each item within							
the 0.5 mile search radius will/will not impact the project. If there are no items, please indicate N/A:							
Brownfield Sites	N/A	Restricted Waste Sites	N/A				
Corrective Action Sites (RCRA)	N/A	Septage Waste Sites	N/A				
Confined Feeding Operations	N/A	Solid Waste Landfills	N/A				
Construction Demolition Waste	N/A	State Cleanup Sites	N/A				
RCRA Generators	N/A	Tire Waste Sites	N/A				
Infectious/Medical Waste Sites	N/A	Waste Transfer Stations	N/A				
Lagoon/Surface Impoundments	N/A	RCRA Waste Treatment, Storage, and Disposal Sites (TSDs)	N/A				
Leaking Underground Storage Tanks (LUSTs)	N/A	Underground Storage Tanks (USTs)	N/A				
Manufactured Gas Plant Sites	N/A	Voluntary Remediation Program	N/A				
NPDES Facilities	N/A	Superfund	N/A				
NPDES Pipe Locations	N/A	Institutional Control Sites	N/A				
Open Dump Sites	N/A						

Explanation: N/A

Ecological Information

The Fountain County listing of the Indiana Natural Heritage Data Center information on endangered, threatened, or rare (ETR) species and high quality natural communities is attached with ETR species highlighted. Coordination with IDNR will occur.

A review of the USFWS database did not indicate the presence of endangered bat species in or within 0.5 mile radius of the project area. The project area is in a rural area surrounded mostly by farm fields. A field check on July 10, 2017, confirmed that no evidence of bats was seen or heard under or in the culvert, #CV 234-023-18.14, which is also stated in the June 29, 2017, culvert inspection report. The range-wide programmatic consultation for the Indiana Bat and Northern Long-eared Bat will be completed according to "Using the USFWS's IPaC System for Listed Bat Consultation for INDOT Projects" dated October 25, 2017.

Rusty Patched Bumblebees

An inquiry using the USFWS Information for Planning and Consultation (IPaC) website did not indicate the presence of the federally endangered species, the Rusty Patched Bumble Bee, in or within the 0.5 miles of the project area. No impact is expected.

Cultural Resources

Due to the project's scope, this project falls under categories A-3, A-9, and B-4 of the MPPA. Coordination will occur with INDOT ES Cultural Resources.

RECOMMENDATIONS

Include recommendations from each section. If there are no recommendations, please indicate N/A:

www.in.gov/dot/ An Equal Opportunity Employer

INFRASTRUCTURE: N/A

WATER RESOURCES: Due to the proximity of the structure it is likely that additional water resources such as unnamed tributaries, regulated drains, wetlands, and roadside ditches are located in the project area. A Waters of the US Report will be prepared and coordination with INDOT Ecology and Waterway Permitting will occur.

MINING/MINERAL EXPLORATION: N/A

HAZMAT CONCERNS: N/A

ECOLOGICAL INFORMATION: Coordination with IDNR will occur. The range-wide programmatic consultation for the Indiana Bat and Northern Long-eared Bat will be completed according to "Using the USFWS's IPaC System for Listed Bat Consultation for INDOT Projects" dated October 25, 2017.

CULTURAL RESOURCES: Due to the project's scope, this project falls under categories A-3, A-9, and B-4 of the MPPA. Coordination will occur with INDOT ES Cultural Resources.

INDOT Environmental Services concurrence:	Marlene Mathas	Digrafiy signed by Manene Martnas DN: cn=Martnee Marthas, e=NDOT Environmental Services, ou=Hazardous Materials, email=mmathas@indot.in.gov, c=US Date: 2017.11.30 09:13:35 -05'00'	(Signature)	

Prepared by: Harlan M. Ford Environmental Manager 2 INDOT, Crawfordsville

Graphics:

A map for each report section with a 0.5 mile search radius buffer around all project area(s) showing all items identified as possible items of concern is attached. If there is not a section map included, please change the YES to N/A:

GENERAL SITE MAP SHOWING PROJECT AREA: YES

Some graphics omitted to avoid duplication.

INFRASTRUCTURE: YES

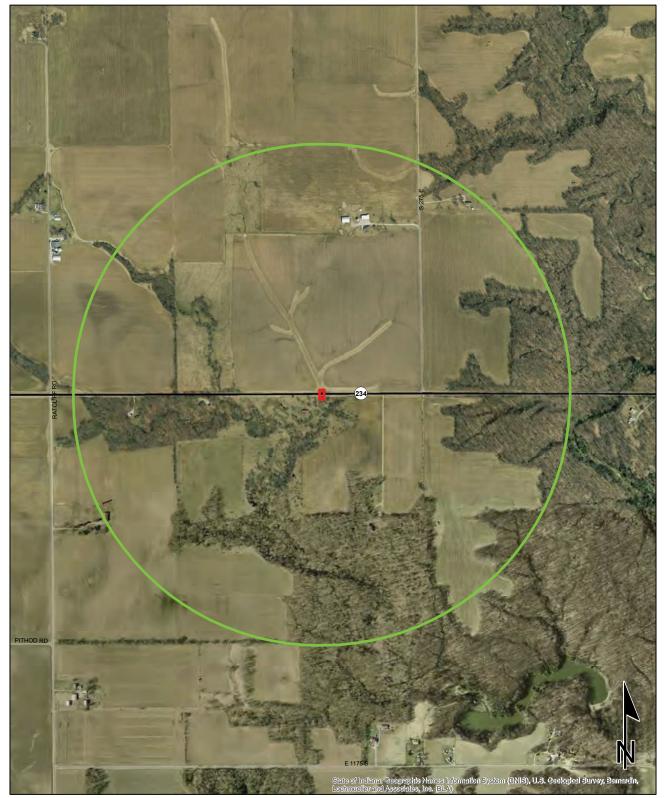
WATER RESOURCES: YES

URBANIZED AREA BOUNDARY: N/A

MINING/MINERAL EXPLORATION: YES

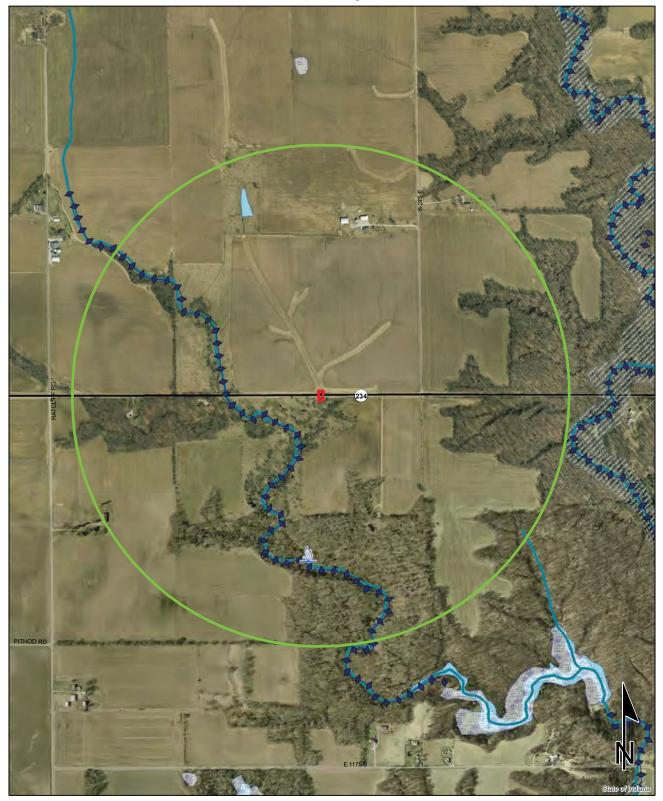
HAZMAT CONCERNS: YES

www.in.gov/dot/ An Equal Opportunity Employer Red Flag Investigation - Infrastructure SR-234 at RP 18+14; 1.56 miles E of SR-41 1600886, Small Structure Replacement Fountain County, Indiana



Sources:	.15 ∎Miles	t	Religious Facility	教教	Recreation Facility		Project Area
<u>Non Orthophotography</u> <u>Data</u> - Obtained from the State of Indiana Geographical			Religious Facility		Pipeline		Half Mile Radius
Information Office Library Orthophotography - Obtained from Indiana Map Framework Data		+	Indiana Map Airport		Railroad	\sim	Interstate
(www.indianamap.org) Map Projection: UTM Zone 16 N Map Datum: NAD83		Ê.	Cemeteries		Trails	\sim	State Route
This map is intended to serve as an aid in graphic			Hospital	్ర	Managed Lands	\sim	US Route
representation only. This information is not warranted		1	School		County Boundary	\sim	Local Road
for accuracy or other parposes. Annendix F	- Red Elar	n and	t Hazardous Mate	rials			

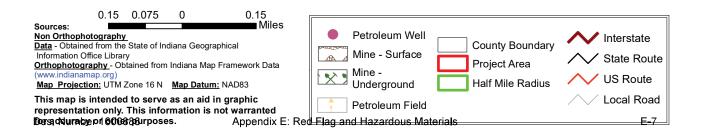
Red Flag Investigation - Water Resources SR-234 at RP 18+14; 1.56 miles E of SR-41 1600886, Small Structure Replacement Fountain County, Indiana



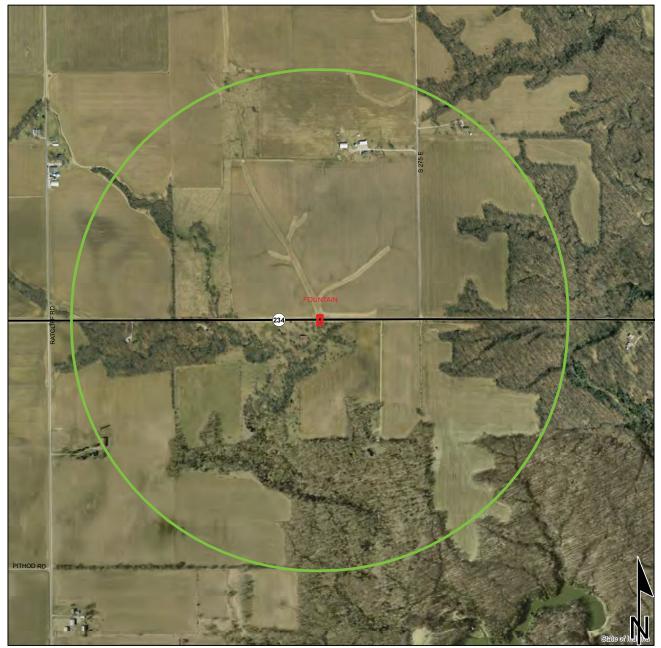
Sources: 0.15 0.075 0 0.15 Non Orthophotography Miles Data Othined from the State of Indiana Geographical Information Office Library Orthophotography Obtained from Indiana Map Framework Data (www.indianamap.org) Map Projection: UTM Zone 16 N Map Datum: NAD83 This map is intended to serve as an aid in graphic representation only. This information is not warranted for accuracy or other purposes. Sources: Sources:	NWI - Point Karst Spring Canal Structure - Historic Canal Structure - Historic NWI- Line NPS NRI listed NPS NRI listed Canal Route - Historic Canal Route - Historic	Half Mile Radius DFIRM Ce Density a a Bain Basin Half Mile Radius Half Mi
	g and Hazardous Materials	E-6

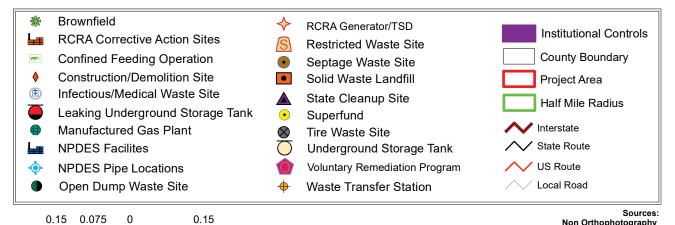
Red Flag Investigation - Mining and Mineral Exploration SR-234 at RP 18+14; 1.56 miles E of SR-41 1600886, Small Structure Replacement Fountain County, Indiana





Red Flag Investigation - HazMat Concerns SR-234 at RP 18+14; 1.56 miles E of SR-41 1600886, Small Structure Replacement Fountain County, Indiana





Miles This map is intended to serve as an aid in graphic representation only. This information is not warranted

for accuracy or other purposes. Des. Number 1600886

Data - Obtained from the State of Indiana Geographical Information Office Library Orthophotography - Obtained from Indiana Map Framework Data (www.indianamap.org) Appendix E: Red Flag and Hazardous Materials

Non Orthophotography

Page 1 of 2 02/11/2016

Indiana County Endangered, Threatened and Rare Species List County: Fountain

					SRANK
Mollusk: Bivalvia (Mussels)				G1Q	<mark>.S1</mark>
Cyprogenia stegaria Epioblasma torulosa torulosa	Eastern Fanshell Pearlymussel		SE SE	G2TX	ST
Epioblasma triquetra	Tubercled Blossom	LE LE	SE	G3	SI
⁻ usconaia subrotunda	Snuffbox		SE	G3	SX
_ampsilis fasciola	Longsolid		SE SSC	G5	S3
_anpsilis lasciola _igumia recta	Wavyrayed Lampmussel		330	G4G5	S2
Dbovaria retusa	Black Sandshell	LE	SX	G1	SZ SX
Obovaria subrotunda	Ring Pink	LE	SA SE	G4	SI
Plethobasus cicatricosus	Round Hickorynut	LE	SE	G1	SX
Plethobasus cyphyus	White Wartyback		SE	G3	SI
Pleurobema clava	Sheepnose Clubshell		SE	G1G2	S1 S1
Pleurobema cordatum	Ohio Pigtoe		SSC	G4	S2
Pleurobema plenum	Rough Pigtoe	LE	SE	G1	S2 S1
Pleurobema pyramidatum	Pyramid Pigtoe		SE	G2G3	SX
Ptychobranchus fasciolaris	Kidneyshell		SSC	G4G5	S2
Quadrula cylindrica cylindrica	Rabbitsfoot	LT	SE	G3G4T3	S2 S1
Simpsonaias ambigua	Salamander Mussel		SSC	G3	S2
Toxolasma lividus	Purple Lilliput		SSC	G3Q	S2 S2
Villosa fabalis	Rayed Bean	LE	SE	G2	S2 S1
/illosa lienosa	Little Spectaclecase		SSC	G5	S3
Insect: Odonata (Dragonflies)	1				
Tachopteryx thoreyi	Gray Petaltail		SR	G4	S2S3
Fish			-		
^P ercina copelandi	Channel Darter		SE	G4	S2
Amphibian					
Acris blanchardi	Northern Cricket Frog		SSC	G5	S4
Hemidactylium scutatum	Four-toed Salamander		SSC	G5	S2
<u>ithobates areolatus circulosus</u>	Northern Crawfish Frog		SE	G4T4	<mark>.</mark>
Reptile			_		
Terrapene ornata ornata	Ornate Box Turtle		SE	G5T5	S1
Bird			_	_	
Cistothorus platensis	Sedge Wren		SE	G5	S3B
Dendroica cerulea	Cerulean Warbler		SE	G4	S3B
Haliaeetus leucocephalus	Bald Eagle		SSC	G5	S2
Helmitheros vermivorus	Worm-eating Warbler		SSC	G5	S3B
xobrychus exilis	Least Bittern		SE	G5	S3B
					<mark>S1</mark>

ANK: Global Heritage Rank: G1 = critically imperiled globally; G2 = imperiled globally; G3 = rare or uncommon globally; G4 = widespread and abundant globally but with long term concerns; G5 = widespread and abundant globally; G? = unranked; GX = extinct; Q = uncertain rank; T = taxonomic subunit rank

SRANK: State Heritage Rank: S1 = critically imperiled in state; S2 = imperiled in state; S3 = rare or uncommon in state; G4 = widespread and abundant in state but with long term concern; SG = state significant; SH = historical in state; SX = state extirpated; B = breeding status; S? = unranked; SNR = unranked; SNA = nonbreeding status unranked

surveys.

Page 2 of 2 02/11/2016

Indiana County Endangered, Threatened and Rare Species List County: Fountain

Species Name	Common Name	FED	STATE	GRANK	SRANK
Taxidea taxus	American Badger		SSC	G5	S2
Vascular Plant				<u></u>	
Androsace occidentalis	Western Rockjasmine		ST	G5	S2
Camassia angusta	Wild Hyacinth		SE	G5?Q	S1
Carex pedunculata	Longstalk Sedge		SR SN	G5	S2
Circaea alpina	Small Enchanter's Nightshade		SX	G5	SX
Clematis pitcheri Diervilla lonicera	Pitcher Leather-flower		SR	G4G5	S2
	Northern Bush-honeysuckle		SR	G5	S2
Erysimum capitatum	Prairie-rocket Wallflower		ST	G5	S2
Euphorbia obtusata	Bluntleaf Spurge		SE	G5	S1
Fragaria vesca var. americana	Woodland Strawberry		SE	G5T5	S1
Hypericum pyramidatum	Great St. John's-wort		ST	G4	<mark>S1</mark>
Juglans cinerea	Butternut		WL	G4	S3
	Least Duckweed		SE	GNR	<mark>S1</mark>
Napaea dioica	Glade Mallow		SR	G4	S2
Onosmodium hispidissimum)	Shaggy False-gromwell		SE	G4	<mark>S1</mark>
Oryzopsis racemosa	Black-fruit Mountain-ricegrass		SR	G5	S2
Pinus strobus	Eastern White Pine		SR	G5	S2
Saxifraga forbesii	Forbes Saxifrage		SE	G4Q	<mark>S1</mark>
Selaginella rupestris	Ledge Spike-moss		ST	G5	<mark>S2</mark>
Silene regia	Royal Catchfly		ST	G3	<mark></mark>
Taxus canadensis	American Yew		SE	G5	<mark>S1</mark>
Tragia cordata	Heart-leaved Noseburn		WL	G4	S2
<mark>√accinium myrtilloides</mark>	Velvetleaf Blueberry		SE	G5	<mark>S1</mark>
High Quality Natural Community Forest - floodplain mesic	Mesic Floodplain Forest		SG	G3?	S1
Forest - floodplain wet	Wet Floodplain Forest		SG	G3?	S3
Forest - upland dry-mesic	Dry-mesic Upland Forest		SG	G4	S4
Forest - upland mesic	Mesic Upland Forest		SG	G3?	S3
Prairie - mesic	Mesic Prairie		SG	G2	S2
Primary - cliff sandstone	Sandstone Cliff		SG	GU	S2 S3
Wetland - marsh	Marsh		SG	GU	S4
Wetland - seep circumneutral	Circumneutral Seep		SG	GU	S1
Other Significant Element Geomorphic - Nonglacial Erosional Feature - Water Fall and Cascade	Water Fall and Cascade		-	GNR	SNR

Indiana Natural Heritage Data Center	Fed:	LE = Endangered; LT = Threatened; C = candidate; PDL = proposed for delisting
Division of Nature Preserves	State:	SE = state endangered; $ST =$ state threatened; $SR =$ state rare; $SSC =$ state species of special concern;
Indiana Department of Natural Resources		SX = state extirpated; $SG =$ state significant; $WL =$ watch list
This data is not the result of comprehensive county	GRANK:	Global Heritage Rank: $G1 = critically$ imperiled globally; $G2 = imperiled$ globally; $G3 = rare$ or uncommon
surveys.		globally; G4 = widespread and abundant globally but with long term concerns; G5 = widespread and abundant
		globally; G? = unranked; GX = extinct; Q = uncertain rank; T = taxonomic subunit rank
	SRANK:	State Heritage Rank: $S1 =$ critically imperiled in state; $S2 =$ imperiled in state; $S3 =$ rare or uncommon in state;
		G4 = widespread and abundant in state but with long term concern; SG = state significant; SH = historical in
		state; SX = state extirpated; B = breeding status; S? = unranked; SNR = unranked; SNA = nonbreeding status
		unranked

Categorical Exclusion Appendix F Water Resources

Waters of the U.S. Determination / Wetland Delineation Report

SR-234, Small Structure Replacement Fountain County, Indiana INDOT DES # 1600886 Prepared By: Harlan Ford Prepared Date: 7/14/2017

Project Description:

Sections 28 & 33, Township 18N, and Range 7W Wallace Indiana, Quadrangle Fountain County, Indiana

Project Information: The Indiana Department of Transportation intends to proceed with a project involving bridge structure CV 234-023-18.14 in Fountain County. The current structure is located on SR-234 over a UNT to Panther Creek approximately 1.56 miles east of US-41. The current concrete box beam structure has large amount of spalling and shows major signs of cracking and deterioration on the substructure and superstructure.

INDOT proposes to replace the existing steel beam culvert (12.7' span X 6.8' rise) with a new reinforced concrete box culvert that has a 13' span X 7' rise. The structure will be sumped 1' with class 1 riprap at the inlet and outlet. Appropriate anchors, headwalls, and wing walls will also be constructed. Also approximately 225' of guardrail will be installed on the north and south sides of the structure.

Desktop Reconnaissance:

Soils

According to the Soil Survey Geographic (SSURGO) Database for Fountain County, Indiana, did not contain hydric soils.

Nationally Listed Hydric Soils	Map Abbreviations	<u>Hydric Range</u>
Eel and Beckville soil	EdeAK	3
Strawn Loam	SvqG	0

NWI Wetlands

There are no National Wetlands Inventory (NWI) mapped wetlands within or adjacent to the investigated area. The nearest mapped NWI wetland is located 0.33 miles south of the project area and is classified as a "PUBF" wetland.

Field Reconnaissance:

Date of Field Investigation(s): July 10, 2017

A field visit to the project area was conducted to determine potential Waters of the U.S or Waters of the State. Found wetlands had their boundaries delineated in accordance to United States Army Corps of Engineers *Wetlands Delineation Manual* (1987) and the appropriate regional supplements to the Corps Delineation Manual. Ordinary high water mark (OHWM) measurements were taken when present at a water feature. If present, roadside ditches along the roadway were examined for possible jurisdictional status.

Streams

One or more waterways were observed in the investigated area. A UNT to Panther Creek flows south beneath the structure. The UNT is not a mapped blue line stream, and due to that reason the closest point upstream (.160 miles north from the project area) was selected via StreamStats. This point showed the drainage area at this location as being 0.129 square miles. However, the engineers report states that the drainage area is 0.35 square miles at the project area. This is an intermittent stream that exhibits and ordinary high water mark (OHWM) width (13') and depth (2') measured approximately 10 ' south of the structure. This stream seems to follow an irregular pattern and would be considered to have moderate sinuosity as it twists and turns around south of the structure. The substrate was considered to be silty within the project area and agricultural and livestock fields surrounds the stream and structure. Also livestock was observed within 100 yards of the stream indicating that a lot of the water entering into this stream is runoff from these fields. Due to all of these factors this stream would be considered to be of poor quality. Due to the presence of an OHWM and distinct bank characteristics, the UNT to Panther Creek is likely to be considered a jurisdictional waterway. This UNT to Panther Creek was the only stream identified within the review area. The project area is 0.17 stream miles north of the convergence with Panther Creek and the UNT to Panther Creek. Panther creek continues to flow to the south for approximately 2.15 stream miles until it converges with Sugar Mill Creek. Sugar Mill Creek flows 8.61 miles to the south/southwest until it converges with Sugar Creek which is a traditional navigable waterway.

Roadside Ditches

No roadside ditches were observed in the investigated area.

Wetlands

One or more wetlands were observed in the investigated area. A wetland (Wetland A) was identified in the northeast quadrant of the existing structure, approximately 15ft. east of the existing structure. *Conium maculatum* (Poison Hemlock) and *Phalaris arundinaceae* (Reed Canary Grass) dominated this quadrant, and both are facultative wet species. Two data points were taken in this area: A1 and A2. Data point A1 exhibited wetland vegetation and notably saturated soil. The type of soil found at A1 was a loamy gleyed matrix starting at 8 inches from the surface. The first 8" of soil was clay loam and it did not exhibit any redox features. This wetland is considered to be of poor quality because it appears to be formed by runoff from nearby fields and the roadway. The wetland also contains a sizeable amount of reed canary grass. Data point A2 did not pass the dominance test for vegetation and did not exhibit any indicators of a wetland. Data point A2 was determined not to be within a wetland. A third data point A3 was performed on the southeast quadrant due to hydrophytic vegetation being present. No hydric soil or wetland hydrology was present at this site and therefore no wetlands were determined to be in

this area. Please see the attached Midwest Region Wetland Determination Data Forms (Version 2.0) for the project.

Open Water

No open water areas were observed in the investigated area.

Conclusions:

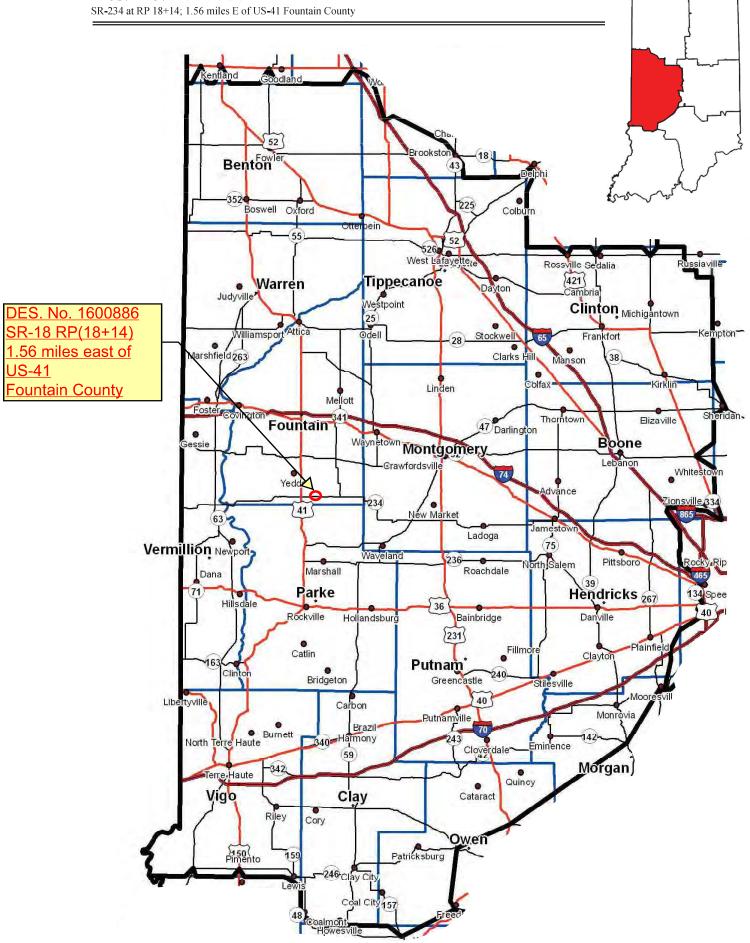
Field observations revealed that the investigated area contained **one likely jurisdictional stream (UNT to PANTHER Creek) and one likely jurisdictional wetland (Wetland A).** Every effort should be taken to avoid and minimize impacts to these waterways. If impacts are necessary, then mitigation may be required. The INDOT Office of Environmental Services should be contacted immediately if impacts occur. The final determination of jurisdictional waters is ultimately made by the U.S. Army Corps of Engineers (USACE). This report is our best judgement based on the guidelines set forth by the USACE.

Water Feature Name	Photos	Lat/Long	OHWM Width (ft or in)	OHWM Depth (ft or in)	USGS Blue- line? Type?	Riffles? Pools?	Quality	Substrate	Likely Water of U.S.?
UNT To Panther Creek	1,5,6,7, 12,14	39.967538°N -87.213268°W	13'	2'	No	No	Poor	Silt	Yes

Table 1: Stream Summary Table

Table 2: Wetland Summary Table

Wetland Name	Photos	Lat/Long	Туре	Total Area (acres)	Quality	Likely Water of U.S.?
	2 15 16	39.967691°N		0.011	Poor	No.
Wetland A	3,15,16	-87.213129°W	PEM1A	0.011		Yes



Project Location SR-234 at RP 18+14 1.56 miles E of SR-41 1600886 , Small Structure Replacement Fountain County, Indiana



<u>Orthophotography</u> - Obtained from Indiana Map Framework Data (www.indianamap.org) <u>Map Projection</u>: UTM Zone 16 N <u>Map Datum:</u> NAD83



U.S. Fish and Wildlife Service National Wetlands Inventory

1600886



May 8, 2017

Wetlands

- Estuarine and Marine Wetland
- Estuarine and Marine Deepwater
- Freshwater Emergent Wetland
- Freshwater Forested/Shrub Wetland
- Freshwater Pond


l ake Other Riverine This map is for general reference only. The US Fish and Wildlife Service is not responsible for the accuracy or currentness of the base data shown on this map. All wetlands related data should be used in accordance with the layer metadata found on the Wetlands Mapper web site.

Des. Number 1600886

Appendix F: Water Resources

National Wetlands Inventory (NWI) This page was produced by the NWI mapper F-6

Field Identified Water Resources SR-234 at RP 18+14, 1.56 miles E of US-41 DES No. 1600886 Small Strucuture Replacement Fountian County, Indiana



0 0.0025 0.005 0.01 0.015 0.02

Orthophotography - Obtained from Indiana Map Framework Data (www.indianamap.org) Map Projection: UTM Zone 16 N Map Datum: NAD83 Determination Points
 Likely Jurisdictional Waterway
 Delineated Wetlands
 Project Area

NRCS Soils SR-234 at RP 18+14 1.56 miles E of US-41 1600886, Small Strucutre Replacement Fountain County, Indiana

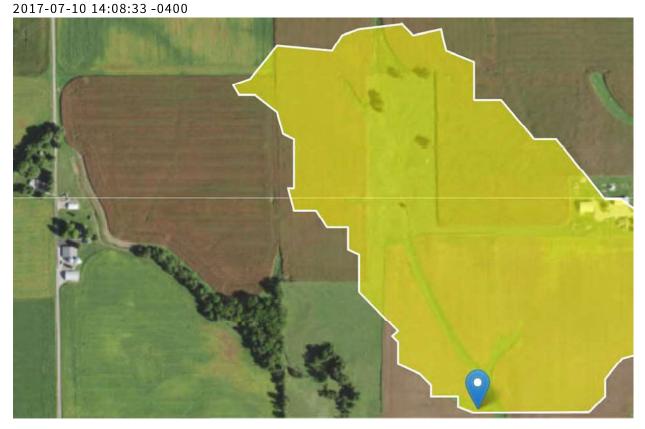


Orthophotography - Obtained from Indiana Map Framework Data (www.indianamap.org) Map Projection: UTM Zone 16 N Map Datum: NAD83

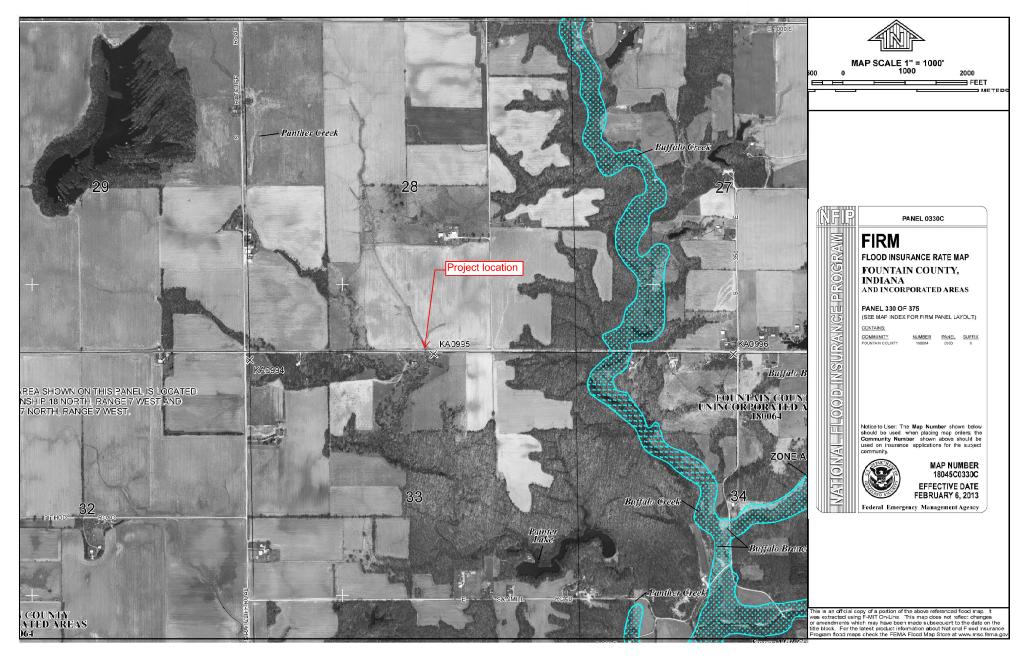
USGS Stream Stats Map Des. No. 1600886 SR-234 at RP 18+14

StreamStats Report

Region ID: IN Workspace ID: IN20170710140740825000 Clicked Point (Latitude, Longitude): 39.96941, -87.21469 Time:



Basin Characteristics						
Parameter Code	Parameter Description	Value	Unit			
DRNAREA	Area that drains to a point on a stream	0.129	square miles			



ATTACHMENT

PRELIMINARY JURISDICTIONAL DETERMINATION FORM

BACKGROUND INFORMATION

A. REPORT COMPLETION DATE FOR PRELIMINARY JURISDICTIONAL DETERMINATION (JD): 7-14-17

 B. NAME AND ADDRESS OF PERSON REQUESTING PRELIMINARY JD: Harlan Ford
 INDOT, Crawfordsville District
 41 W 300 N

C. DISTRICT OFFICE, FILE NAME, AND NUMBER:

D. PROJECT LOCATION(S) AND BACKGROUND INFORMATION: Des

1600886 Small Strucutre Replacement SR-234 over UNT to Panther Creek Sections 28 & 33, Township 18N, Range 7W Wallace USGS Quadrangle

The existing structure is located on SR-234 over a UNT to Panther Creek, approximately 1.56 miles east of US-41. The current concrete box beam structure will be replaced with a new reinforced concrete box culvert. Pacement of rip rap will occur at the inlet and outlet of the structure to aid in scour protection. Also, approximately 225' of new guardrail will be installed on the north and south side of SR-234.

(USE THE ATTACHED TABLE TO DOCUMENT MULTIPLE WATERBODIES AT DIFFERENT SITES)

State: IN

County/parish/borough: Fountain City: Wallace Center coordinates of site (lat/long in degree decimal format): Lat. 39.96764° **N**, Long. -87.21325° **W**.

Universal Transverse Mercator: NAD 1983 Name of nearest waterbody: UNT to Panther Creek

Identify (estimate) amount of waters in the review area: Non-wetland waters: 90 linear feet: 13 width (ft) and/or 0.03 acres. Cowardin Class: Riverine Stream Flow: Intermittent Wetlands: 0.011 acres. Cowardin Class: Emergent

Name of any water bodies on the site that have been identified as Section 10 waters:

Tidal: N/A Non-Tidal: N/A

E. REVIEW PERFORMED FOR SITE EVALUATION (CHECK ALL THAT APPLY):

Office (Desk) Determination. Date:

Field Determination. Date(s):

1. The Corps of Engineers believes that there may be jurisdictional waters of the United States on the subject site, and the permit applicant or other affected party who requested this preliminary JD is hereby advised of his or her option to request and obtain an approved jurisdictional determination (JD) for that site. Nevertheless, the permit applicant or other person who requested this preliminary JD has declined to exercise the option to obtain an approved JD in this instance and at this time.

2. In any circumstance where a permit applicant obtains an individual permit, or a Nationwide General Permit (NWP) or other general permit verification requiring "pre-construction notification" (PCN), or requests verification for a non-reporting NWP or other general permit, and the permit applicant has not requested an approved JD for the activity, the permit applicant is hereby made aware of the following: (1) the permit applicant has elected to seek a permit authorization based on a preliminary JD, which does not make an official determination of jurisdictional waters; (2) that the applicant has the option to request an approved JD before accepting the terms and conditions of the permit authorization, and that basing a permit authorization on an approved JD could possibly result in less compensatory mitigation being required or different special conditions: (3) that the applicant has the right to request an individual permit rather than accepting the terms and conditions of the NWP or other general permit authorization; (4) that the applicant can accept a permit authorization and thereby agree to comply with all the terms and conditions of that permit, including whatever mitigation requirements the Corps has determined to be necessary; (5) that undertaking any activity in reliance upon the subject permit authorization without requesting an approved JD constitutes the applicant's acceptance of the use of the preliminary JD, but that either form of JD will be processed as soon as is practicable; (6) accepting a permit authorization (e.g., signing a proffered individual permit) or undertaking any activity in reliance on any form of Corps permit authorization based on a preliminary JD constitutes agreement that all wetlands and other water bodies on the site affected in any way by that activity are jurisdictional waters of the United States, and precludes any challenge to such jurisdiction in any administrative or judicial compliance or enforcement

action, or in any administrative appeal or in any Federal court; and (7) whether the applicant elects to use either an approved JD or a preliminary JD, that JD will be processed as soon as is practicable. Further, an approved JD, a proffered individual permit (and all terms and conditions contained therein), or individual permit denial can be administratively appealed pursuant to 33 C.F.R. Part 331, and that in any administrative appeal, jurisdictional issues can be raised (see 33 C.F.R. 331.5(a)(2)). If, during that administrative appeal, it becomes necessary to make an official determination whether CWA jurisdiction exists over a site, or to provide an official delineation of jurisdictional waters on the site, the Corps will provide an approved JD to accomplish that result, as soon as is practicable. This preliminary JD finds that there *"may be"* waters of the United States on the subject project site, and identifies all aquatic features on the site that could be affected by the proposed activity, based on the following information:

SUPPORTING DATA. Data reviewed for preliminary JD (check all that apply

- checked items should be included in case file and, where checked and requested, appropriately reference sources below):

 \boxtimes Maps, plans, plots or plat submitted by or on behalf of the

applicant/consultant:

Data sheets prepared/submitted by or on behalf of the applicant/consultant.

Office concurs with data sheets/delineation report.

Office does not concur with data sheets/delineation report.

Data sheets prepared by the Corps:

Corps navigable waters' study:

U.S. Geological Survey Hydrologic Atlas:

USGS NHD data.

USGS 8 and 12 digit HUC maps.

U.S. Geological Survey map(s). Cite scale & quad name:

USDA Natural Resources Conservation Service Soil Survey. Citation: SSURGO.

 \boxtimes National wetlands inventory map(s). Cite name: USFWS.

State/Local wetland inventory map(s):

FEMA/FIRM maps: DFIRM.

100-year Floodplain Elevation is: (National Geodectic Vertical Datum of 1929)

 \boxtimes Photographs: \boxtimes Aerial (Name & Date):ESRI 2005.

or \boxtimes Other (Name & Date): July 2017 Field Reconnaissance with pictures.

Previous determination(s). File no. and date of response letter:

Other information (please specify):

IMPORTANT NOTE: The information recorded on this form has not necessarily been verified by the Corps and should not be relied upon for later jurisdictional determinations.

7/14/2017

Signature and date of Regulatory Project Manager (REQUIRED) Signature and date of person requesting preliminary JD (REQUIRED, unless obtaining the signature is impracticable)

Site number	Latitude	Longitude	Cowardin Class	Estimated amount of aquatic resource in review area	Class of aquatic resource
UNT of Panther Creek	39.967538° N	-87.213268° W	Riverine	0.03 acre	Non-section 10 – non-wetland
Wetland A	39.967691° N	-87.213129° W	PEM1A	0.011 acre	Non-section 10 – wetland

Des. No. 1600886: Likely Waters of the U.S.

WETLAND DETERMINATION DATA FORM - Midwest Region

Project/Siter SR-234 Bridge Replacement Des 1600886	City/County Fountain County	Sampling Date: 7/10/2017				
Applicant/Owners INDOT Crawfordsville District	Statei IN	Sampling Point: <u>A1</u>				
Investigator(s): <u>Sandy Hoover, Harlan Ford, Lisa Libka</u>	Section, Township, Ranger Section 28	Section, Township, Ranger Section 28, Township 18N, Range 7W				
Landform (hillslope, terrace, etc.): Plains	Local relief (concave, conve	Local relief (concave, convex, none): None				
Slope (%): <u><5</u> Lat: <u>39.967691 N</u>	Longi <u>-87.213129</u> W	Datum: NAD 1983, UTM 16 N				
Soil Map Unit Namer Eel and Beckville Soils NWI classification: N/A						
Are climatic / hydrologic conditions on the site typical for this time of year? Yes $_$ X No (If no, explain in Remarks.)						
Are Vegetation, Soil, or Hydrology significantly disturbed? Are "Normal Circumstances" present? Yes _X No						
Are Vegetation, Soil, or Hydrology naturally problematic? (If needed, explain any answers in Remarks.)						
SUMMARY OF FINDINGS - Attach site map showing sampling point locations, transects, important features, etc.						
Hydrophytic Vegetation Present? Yes X No Hydric Soil Present? Yes X No Wetland Hydrology Present? Yes X No Demoder Yes X No	within a Wetland?	/es_X_No				
Remarks						

VEGETATION – Use scientific names of plants.

1.	- 	Absolute	Dominant		Dominance Test worksheet:	
3.	1	1.				(A)
5.	3					(B)
Sapling/Shrub Stratum (Plot size:15 ft. radius) Prevalence Index worksheet: 1		1912				(A/B)
2.	Sapling/Shrub Stratum (Plot size:15 ft. radius)				- A 2019 YEL MED MATERIA ST - MEMORY AND AND ST AND	
3.						-
4.						-
5.					100 March 100 Ma	-
Herb Stratum (Plot size:5 ft. radius _)						_
Herb Stratum (Plot size:	5				State of the state	-
1. Conium maculatum (Poison Hemlock) 60 Y FACW FACW Prevalence Index = B/A =(tr) (tr) (tr)	Herb Stratum (Plot size: 5 ft, radius)	<u>A</u>	= Total Cov	er		- (D)
2. Phalaris arundinacea (Reed Canary Grass) 35 Y FACW Prevalence Index = B/A =0 3.		60	Y	FACW	Column Totals: (A)	_ (B)
3.			Y		Prevalence Index = B/A =2.00	_
4.			•		Hydrophytic Vegetation Indicators:	
5.					1 - Rapid Test for Hydrophytic Vegetation	
6.	1.4				X 2 - Dominance Test is >50%	
7.					\times 3 - Prevalence Index is ≤3.0 ¹	
9.	7	-1.0.				orting
10.					Problematic Hydrophytic Vegetation (Explai	n)
Woody Vine Stratum (Plot size:30 ft. radius) 95 = Total Cover Hydrophytic Vegetation Present? YesX_ No 2					Indicators of hydric soil and wetland hydrology m	ust
Woody Vine Stratum (Plot size:30 ft. radius) Hydrophytic 1 Hydrophytic 2				()	be present, unless disturbed or problematic.	
2 Vegetation = Total Cover Ves <u>X</u> No	Woody Vine Stratum (Plot size:30 ft. radius)	95	= Total Cov	er		
Present? Yes X No = Total Cover	1					
= Total Cover	2	193			Present? Yes X No	
Remarks: (Include photo numbers here or on a separate sheet.)		<u>.</u>	= Total Cov	er		
	Remarks: (Include photo numbers here or on a separate	sheet.)			1	

Des. Number 1600886

SOIL

Sampling Point A1

Depth	Matrix	1	Redox Features						
(inches)	Color (moist)	%	Color (moist)		Type ¹	_Loc ²	Texture	Remarks	
0-8	7.5YR 2.5/1	100					Clay loam		
8-24	Gley 1 3/10Y	85	10YR 5/8	15	<u> </u>		Clay loam		
				_					
¹ Type: C=Co	oncentration, D=Deple	tion, RM	=Reduced Matrix, MS	S=Masked	Sand Gra	ains.	² Location:	PL=Pore Lining, M=Matrix.	
Hydric Soil	Indicators:						Indicators for Pro	oblematic Hydric Soils ³ :	
Histosol (A1) Sandy Gleyed				Gleyed Mat	rix (S4)		Coast Prairie Redox (A16)		
Histic Epipedon (A2)		Sandy Redox (S5)				Dark Surface (S7)			
Black Histic (A3)		Stripped Matrix (S6)				Iron-Manganese Masses (F12)			
Hydrogen Sulfide (A4)		Loamy Mucky Mineral (F1)				Very Shallow Dark Surface (TF12)			
Stratified Layers (A5)		X Loamy Gleyed Matrix (F2)				Other (Explain in Remarks)			
	ick (A10)		and the second sec	d Matrix (F	10000000				
2 - <u>8</u> 4	d Below Dark Surface	(A11)		Dark Surfac	(0) D.0		3	1	
Thick Dark Surface (A12)		Depleted Dark Surface (F7)				³ Indicators of hydrophytic vegetation and			
Sandy Mucky Mineral (S1)		Redox Depressions (F8)				wetland hydrology must be present, unless disturbed or problematic.			
	icky Peat or Peat (S3)						uniess disturb	ed or problematic.	
	Layer (if observed):								
Type: N//									
Depth (in	ches)I						Hydric Soil Preser	nt? Yes <u>X</u> No	
Remarks									

HYDROLOGY

Wetland Hydrology Indicators				
Primary Indicators (minimum of one is required; check all that apply) Secondary Indicators (minimum of two required)				
Surface Water (A1) Water-Stained Leaves (B9) High Water Table (A2) Aquatic Fauna (B13) Saturation (A3) True Aquatic Plants (B14) Water Marks (B1) Hydrogen Sulfide Odor (C1) Sediment Deposits (B2) Oxidized Rhizospheres on Living Roots (C3) Drift Deposits (B3) Presence of Reduced Iron (C4) Algal Mat or Crust (B4) Recent Iron Reduction in Tilled Soils (C6) Iron Deposits (B5) Thin Muck Surface (C7) Inundation Visible on Aerial Imagery (B7) Gauge or Well Data (D9) Sparsely Vegetated Concave Surface (B8) Other (Explain in Remarks)	 Surface Soil Cracks (B6) Drainage Patterns (B10) Dry-Season Water Table (C2) Crayfish Burrows (C8) Saturation Visible on Aerial Imagery (C9) Stunted or Stressed Plants (D1) X Geomorphic Position (D2) X FAC-Neutral Test (D5) 			
Field Observations:				
Surface Water Present? Yes No X Depth (inches):				
Water Table Present? Yes No X Depth (inches):				
Saturation Present? Yes X No Depth (inches): 8 Wetland (includes capillary fringe)	Hydrology Present? Yes X No			
Describe Recorded Data (stream gauge, monitoring well, aerial photos, previous inspections), if av	ailable:			
Remarks:				
un 6330477194536				

WETLAND DETERMINATION DATA FORM - Midwest Region

Project/Siter SR-234 Bridge Replacement Des 1600886	City/County Fountain County	Sampling Date: 7/10/2017
Applicant/Owners INDOT Crawfordsville District	States IN	Sampling Point: A2
Investigator(s): <u>Sandy Hoover, Harlan Ford, Lisa Libka</u>	Section, Township, Range: Section 28	, Township 18N, Range 7W
Landform (hillslope, terrace, etc.): Plains	Local relief (concave, conve	ex, none): <u>None</u>
Slope (%): <u><5</u> Lati <u>39.96777 N</u>	Langi <u>-87.213094</u> W	Datum: NAD 1983, UTM 16 N
Soil Map Unit Name: Eel and Beckville Soils		NWI classification
Are climatic / hydrologic conditions on the site typical for this time of	ofyear? Yes <u>×</u> No (If no, ex	plain in Remarks.)
Are Vegetation, Soil, or Hydrology significa	ntly disturbed? Are "Normal Circums	stances" present? Yes 🗶 No
Are Vegetation, Soil, or Hydrology naturally	problematic? (If needed, explain a	ny answers in Remarks.)
SUMMARY OF FINDINGS – Attach site map show	ing sampling point locations, tra	insects, important features, etc.
Hydrophytic Vegetation Present? Yes No × Hydric Soil Present? Yes No × Wetland Hydrology Present? Yes No ×	within a Wetland?	res No
Remarks:	<u> </u>	

VEGETATION – Use scientific names of plants.

	Absolute	Dominant		Dominance Test worksheet:	
Tree Stratum (Plot size: <u>30 ft. radius</u>) 1		Species?		Number of Dominant Species That Are OBL, FACW, or FAC:0	_ (A)
2 3				Total Number of Dominant Species Across All Strata:2	_ (B)
4 5				Percent of Dominant Species That Are OBL, FACW, or FAC:0	_ (A/B)
Sapling/Shrub Stratum_ (Plot size:15 ft. radius)	-	= Total Cove	er	Prevalence Index worksheet:	
				Total % Cover of:Multiply by:	
1				OBL species 0 x 1 = 0	
2				FACW species x 2 =	-
3				FAC species x 2 =	_
4				FACU species $90 \times 4 = 360$	
5		= Total Cove		UPL species $0 \times 5 = 0$	
Herb Stratum (Plot size: 5 ft. radius)	2 <u>0</u> 2	- 10/21 00/0	31		(B)
1. Festuca arundinacea (Tall fescue)	55	Y	FACU		_ (0)
2. Dactylis glomerata (Orchard grass)	30	Y	FACU	Prevalence Index = B/A =4.00	
3. Asclepias syriaca (Milkweed)	-			Hydrophytic Vegetation Indicators:	
4				1 - Rapid Test for Hydrophytic Vegetation	
5.				2 - Dominance Test is >50%	
6				3 - Prevalence Index is ≤3.0 ¹	
7	1.50		. <u> </u>	4 - Morphological Adaptations ¹ (Provide sup data in Remarks or on a separate sheet	porting
8				Problematic Hydrophytic Vegetation (Expla	ain)
9				Indicators of hydric soil and wetland hydrology r	nust
10		•	(<u> </u>	be present, unless disturbed or problematic.	
Woody Vine Stratum (Plot size: 30 ft. radius)	90	= Total Cove	er		
1				Hydrophytic	
				Vegetation	
2		= Total Cov	ər	Present? Yes No _X	
Remarks: (Include photo numbers here or on a separate	sheet.)				
80° (136) 13	66				

Des. Number 1600886

SOIL

Depth	Matrix		Redo	x Feature	S					
(inches)	Color (moist)	%	Color (moist)	%	Type ¹	_Loc ²	Texture	Remarks		
0-20	7.5YR 3/3	100				. <u></u>	Sand loam	Dry & Crumbly		
	; ;									
Type: C=Co	ncentration, D=Deplet	tion, RM=	Reduced Matrix, M	S=Masked	d Sand Gra	ains.		cation: PL=Pore Lining, M=Matrix.		
Histosol			Sandy (Sleved Ma	atrix (S4)			Prairie Redox (A16)		
	ipedon (A2)		Sandy Gleyed Matrix (S4) Sandy Redox (S5)				Dark Surface (S7)			
Black His			Stripped Matrix (S6)				Iron-Manganese Masses (F12)			
 Contraction (Section Contraction) 	n Sulfide (A4)		Loamy Mucky Mineral (F1)				Very Shallow Dark Surface (TF12)			
	Layers (A5)		Loamy Gleyed Matrix (F2)				Other (Explain in Remarks)			
2 cm Mu				d Matrix (Other			
	Below Dark Surface (A11)		Dark Surfa	100000					
	rk Surface (A12)	00					³ Indicators	s of hydrophytic vegetation and		
	ucky Mineral (S1)		Depleted Dark Surface (F7) Redox Depressions (F8)				wetland hydrology must be present,			
	cky Peat or Peat (S3)							s disturbed or problematic.		
Restrictive L	ayer (if observed):									
Type: N/A	\									
Depth (inc	hes):						Hydric Soil	Present? Yes No		
Remarks	-						_			

HYDROLOGY

Wetland Hydrology Indicators:	
Primary Indicators (minimum of one is required; check all that apply)	Secondary Indicators (minimum of two required)
	Drainage Patterns (B10) Dry-Season Water Table (C2) Crayfish Burrows (C8) Living Roots (C3) Saturation Visible on Aerial Imagery (C9) (C4) Stunted or Stressed Plants (D1) Illed Soils (C6) Geomorphic Position (D2) FAC-Neutral Test (D5)
Field Observations:	
Surface Water Present? Yes No X Depth (inches):	
Water Table Present? Yes No X Depth (inches):	
Saturation Present? Yes No X Depth (inches): (includes capillary fringe)	Wetland Hydrology Present? Yes NoX
Describe Recorded Data (stream gauge, monitoring well, aerial photos, previous	inspections), if available:
Remarks:	

L

WETLAND DETERMINATION DATA FORM - Midwest Region

Project/Site: SR-234 Bridge Replacement Des 1600886	City/County: Fountain County	Sampling Date: 7/10/2017
Applicant/Owners INDOT Crawfordsville District	State: IN	Sampling Points A3
Investigator(s): <u>Sandy Hoover, Harlan Ford, Lisa Libka</u>	Section, Township, Range: Section 33, To	wnship 18N, Range 7W
Landform (hillslope, terrace, etc.): Plains	Local relief (concave, convex, n	ane)ı <u>Nane</u>
Slope (%): <5 Lati 39.967561 N	Longi <u>-87.213115 W</u>	Datum: NAD 1983, UTM 16 N
Soil Map Unit Namer Eel and Beckville Soils	N	WI classification
Are climatic / hydrologic conditions on the site typical for this time of ye	ear? Yes 🗙 No (If no, explair	n in Remarks.)
Are Vegetation, Soil, or Hydrology significantly	v disturbed? Are "Normal Circumstand	ces" present? Yes 🗶 No
Are Vegetation, Soil, or Hydrology naturally pr	oblematic? (If needed, explain any a	nswers in Remarks.)
SUMMARY OF FINDINGS - Attach site map showing	g sampling point locations, trans	ects, important features, etc.
Hydrophytic Vegetation Present? Yes No _X Hydric Soil Present? Yes No _X Wetland Hydrology Present? Yes No _X	Is the Sampled Area within a Wetland? Yes	No <u>×</u>
Remarksi		

VEGETATION – Use scientific names of plants.

	Absolute	Dominant		Dominance Test worksheet:	
Tree Stratum (Plot size: <u>30 ft. radius</u>) 1		Species?		Number of Dominant Species That Are OBL, FACW, or FAC:1	(A)
2 3				Total Number of Dominant Species Across All Strata:1	(B)
4 5	1992			Percent of Dominant Species That Are OBL, FACW, or FAC:100.00	(A/B)
Sapling/Shrub Stratum (Plot size: 15 ft. radius)	ी	= Total Cove	er	Prevalence Index worksheet:	
1				Total % Cover of:Multiply by:	
2				OBL species $0 x 1 = 0$	
3.				FACW species 55 x 2 = 110	
4				FAC species x 3 =	_
5				FACU species x 4 = 100	
		= Total Cove		UPL species 0 x 5 = 0	
Herb Stratum (Plot size: 5 ft. radius)	1	- 100010000		Column Totals: <u>80</u> (A) <u>210</u>	(B)
1. Conium maculatum (Poison Hemlock)	55	Y	FACW	(, , ,	_ (-)
2. Dactylis glomerata (Orchard grass)	15	<u>N</u>	FACU	Prevalence Index = B/A =2.63	
3. Asclepias syriaca (Milkweed)	10			Hydrophytic Vegetation Indicators:	
4				1 - Rapid Test for Hydrophytic Vegetation	
5				X 2 - Dominance Test is >50%	
6				X 3 - Prevalence Index is ≤3.0 ¹	
7	-165	· <u> </u>		4 - Morphological Adaptations ¹ (Provide supplications in Remarks or on a separate sheet)	
8				Problematic Hydrophytic Vegetation (Expla	in)
9				Indicators of hydric soil and wetland hydrology m	nust
10		••		be present, unless disturbed or problematic.	
Woody Vine Stratum (Plot size: 30 ft. radius)	80	= Total Cove	er	175 - 01 - 105 - 108	
1		<u> </u>	<u> </u>	Hydrophytic Vegetation	
2	199			Present? Yes X No	
	<u>.</u>	= Total Cove	ər		
Remarks: (Include photo numbers here or on a separate	sheet.)				

Des. Number 1600886

SOIL

Depth	Matrix		Redo	x Feature	S					
inches)	Color (moist)	%	Color (moist)	%	Type ¹	Loc ²	Texture	Rema	arks	
0-20	7.5YR 4/3	100					Sand loam			
_										
Type: C=Co	ncentration, D=Deple	tion, RM=	Reduced Matrix, M	S=Masked	d Sand Gra	ains.	² Location	PL=Pore Lini		
_ Histosol			Sandy	Gleyed Ma	atrix (S4)			e Redox (A16)		
Histic Ep	ipedon (A2)		Sandy Redox (S5)			Dark Surface (S7)				
_ Black His	stic (A3)		Stripped Matrix (S6)				Iron-Manganese Masses (F12)			
_ Hydroge	n Sulfide (A4)		Loamy Mucky Mineral (F1)				Very Shallow Dark Surface (TF12)			
_ Stratified	Layers (A5)		Loamy Gleyed Matrix (F2)				Other (Explain in Remarks)			
2 cm Mu	ck (A10)		Deplete	ed Matrix (F3)			ana 2000 (1997) (2000 (2000 (2000 (2000 (2000 (2000 (2000 (2000 (2000 (2000 (2000 (2000 (2000 (2000 (2000 (200		
	Below Dark Surface	(A11)		Dark Surfa	10 A.		2			
	rk Surface (A12)		Depleted Dark Surface (F7)				³ Indicators of hy			
	lucky Mineral (S1)		Redox	Depressio	ns (F8)			ology must be	C	
	cky Peat or Peat (S3)						unless distu	rbed or problen	natic.	
	_ayer (if observed):									
Type: N/A	4									
Depth (inc	ches):						Hydric Soil Pres	ent? Yes	No	
Remarks										

HYDROLOGY

Wetland Hydrology Indicators	
Primary Indicators (minimum of one is required; check all that apply)	Secondary Indicators (minimum of two required)
	iving Roots (C3) Saturation Visible on Aerial Imagery (C9) C4) Stunted or Stressed Plants (D1)
Field Observations:	
Surface Water Present? Yes No X Depth (inches):	
Water Table Present? Yes No X Depth (inches):	
Saturation Present? Yes No X Depth (inches): (includes capillary fringe)	Wetland Hydrology Present? Yes NoX
Describe Recorded Data (stream gauge, monitoring well, aerial photos, previous in	nspections), if available:
Remarks:	

L

Mcgill, Justus

From:	Curry, Jennifer
Sent:	Friday, July 28, 2017 3:04 PM
То:	Ford, Harlan
Cc:	Hoover, Sandra (Sandy); Todd, Kristi (INDOT); Bishop, Ann
Subject:	APPROVED Waters of U.S. Report for Des. No. 1600886
Attachments:	SR234 Des 1600886 Waters of the U.S. Report- Final.pdf

Hi Harlan,

Thank you for submitting the waters report for SR 234 over UNT to Panther Creek, small structure replacement in Fountain County, Designation 1600886. The approved report is attached and can also be found on Projectwise through this link: <u>SR234 Des 1600886 Waters of the U.S. Report- Final.pdf</u>. *It is the responsibility of the Project Manager to forward a copy of this report to the Project Designer.*

The information in this report should be used by the Project Designer to determine if waters of the U.S. will be impacted by the project. Avoidance and minimization of impacts must occur *before* mitigation will be considered. If mitigation is required, the Project Manager or Project Designer must coordinate with the Ecology and Waterway Permitting Office to discuss how adequate compensatory mitigation will be provided.

The Project Manager should notify the Ecology and Waterway Permitting Office if there is any change to the project footprint presented in this report. Such changes may require additional fieldwork and submittal of an updated waters report covering areas not previously investigated. *This report is only valid for a period of five years from the date of earliest fieldwork*. If the report expires prior to waterway permit application submittal, additional fieldwork and a revised waters report will be required.

It will not be sent to the United States Army Corps of Engineers (USACE) or the Indiana Department of Environmental Management (IDEM) until the waterways permit applications are submitted to these agencies.

Jenni Curry

Ecology & Waterway Permitting Specialist Indiana Department of Transportation Ph. (317) 232-5135

From: Ford, Harlan
Sent: Friday, July 28, 2017 1:57 PM
To: Curry, Jennifer <JCurry1@indot.IN.gov>
Subject: RE: Waters of U.S. Report for Des. No. 1600886

Hey Jenni,

The revised Waters of U.S. Report for Des. No. 1600886 is attached.

Thanks,

Categorical Exclusion Appendix G Public Involvement

This page is intentionally left blank. Reserved for the Legal Notice and Publisher's Affidavit required for Public Involvement.

Categorical Exclusion Appendix H Air Quality

Indiana Department of Transportation (INDOT)

	and Loc	al Initiat	ted Proje	ots FY 2020 - 2024			-											
SPONSOR	CONTR ACT #/ LEAD DES	STIP NAME	ROUTE	WORK TYPE	LOCATION	DISTRICT	MILES	FEDERAL CATEGORY	Estimated Cost left to Complete Project*	PROGRAM	PHASE	FEDERAL	МАТСН	2020	2021	2022	2023	2024
Fountain County	_	_	_	_	_	_	_	_	_	_								
Indiana Department of Transportation	2000127	A 17	US 41	Bridge Thin Deck Overlay	0.27 mi N of I-74, NB over Dry Run	Crawfordsville	C	STBG	\$213,737.00	Bridge Construction	CN	\$154,989.60	\$38,747.40				\$193,737.00	
										Bridge Consulting	PE	\$16,000.00	\$4,000.00	\$20,000.00				
Comments:New Proje	ct, Add FY2	20 \$20,000	0, Add FY2	3 CN \$193,737. No MPO														
Indiana Department	2000130	A 17	US 41	Bridge Thin Deck	0.27 mi N of I-74, SB over Dry	Crawfordsville	C	STBG	\$213,737.00	Bridge	CN	\$154,989.60	\$38,747.40				\$193,737.00	1
of Transportation				Overlay	Run					Construction								
										Bridge Consulting	PE	\$16,000.00	\$4,000.00	\$20,000.00				
Comments:New Proje	ct, Add FY2	20 \$20,000	0, Add FY2	3 CN \$193,737. No MPO														
Indiana Department	2000848	A 17	SR 341	HMA Overlay,	From SR 234 to 1.88 mi N of SR	Crawfordsville	1.85	STBG	\$795,777.00	Road	CN	\$548,621.60	\$137,155.40		I	1	\$685,777.00]
of Transportation				Preventive Maintenance	234					Construction							,	
										Road Consulting	PE	\$88,000.00	\$22,000.00	\$110,000.00				
Comments:New Proje	ct. Add FY2	0 PE \$11	0,000, Add	FY23 CN \$685,777. No M	PO													
Indiana Department	2001093	A 17	US 136	Small Structure Maint	0.63 mi W of SR 341 S jct	Crawfordsville	C	STBG	\$86,613.00	Bridge	CN	\$62,890.40	\$15,722.60			\$78,613.00]
of Transportation				and Repair						Construction								
										Bridge Consulting	PE	\$6,400.00	\$1,600.00	\$8,000.00				
Comments:New Proje	ct, Added F	Y20 PE \$	10,000, Ad	d FY22 CN \$78,613, No M	PO													
Fountain County	38262 /	Init.	VA VARI	Bridge Inspections	Countywide Bridge Inspection	Crawfordsville	0	Multiple		Local Funds	PE	\$0.00	\$32,079.57	\$27,168.14	\$4,911.43			
	1500232				and Inventory Program for Cycle Years 2018-2021									-				
										Local Bridge Program	PE	\$128,318.30	\$0.00	\$108,672.57	\$19,645 <u>.</u> 73			
Indiana Department of Transportation	39364 / 1592770	Init.	174	Bridge Painting	Shale Pit Rd & Coal CR 0.8mi W US 41, EBL	Crawfordsville	C	NHPP		Bridge Construction	CN	\$1,612,029.60	\$179,114.40	\$1,791,144.00				
Veedersburg	39863 /	Init.	ST 1001	Signing	Traffic signs & upgrade	Crawfordsville	.625	STPBG		Local Funds	CN	\$0.00	\$27,800.00	\$27,800.00				
	1600758				warning and regulatory signs in the Town of Veedersburg									\$27,000.00				
			-				-			Local Safety Program	CN	\$111,200.00	\$0.00	\$111,200.00				
Indiana Department of Transportation	39957 / 1601095	Init.	US 136	Br Repl, Comp.Cont.Pr es.Conc. I-Beam	Bridge over East Fork Coal Creek, 1.97 mi W of SR 25	Crawfordsville	C	STPBG		Bridge Construction	CN	\$2,386,434.40	\$596,608.60		\$2,983,043.00			
Indiana Department	39957 /	A 01	US 136	Br Repl, Comp.Cont.Pr	Bridge over East Fork Coal	Crawfordsville	0	STPBG	\$3,013,043.00	Bridge ROW	RW	\$24,000.00	\$6,000.00	\$30,000.00				
of Transportation	1601095			es Conc. I-Beam	Creek, 1.97 mi W of SR 25					-				+,				
Comments:RW Phase	for \$30,00	0 FY20, N	lo MPO															
Indiana Department of Transportation	40100 / 1602073	Init.	US 41	Bridge Thin Deck Overlay	Bridge over Little Shawnee Creek, 0.82 mi S of SR 55	Crawfordsville	C	STPBG		Bridge Construction	CN	\$505,185.60	\$126,296.40	\$631,482.00				

Page 130 of 567 Report Created:9/18/2020 8:54:07AM

*Estimated Costs left to Complete Project column is for costs that may extend beyond the four years of a STIP. This column is not fiscally constrained and is for information purposes.

Categorical Exclusion **Appendix I** Other Information

Land and Water Conservation Fund (LWCF) County Property List for Indiana (Last Updated July 2020)

ProjectNumber	SubProjectCode	County	Property
180012	2 1800122	Fountain	Ravine Park
180017	9 1800179	Fountain	Portland Arch Nature Preserve
1800334	4 1800334A	Fountain	Covington Park and Pool
180061	0 1800610	Fountain	Covington City Park and Pool

*Park names may have changed. If acquisition of publically owned land or impacts to publically owned land is anticipated, coordination with IDNR, Division of Outdoor Recreation, should occur.

Culvert Inspection Report

CV 234-023-18.14 SR 234 over



Inspection Date: 05/13/2020 Inspected By: Melvin Hughes Inspection Type(s): Culvert Inspector: Melvin Hughes Inspection Date: 05/13/2020

Culvert Inspection Report

Executive Summary

2020 Inspection, The structure is in overall very poor condition.M.H.

Scheduled to be replaced under contract B-39957, Des.# 1601095, with a letting date of 10/2020.

Appendix I: Other Information

tructure Number: CV 234-023-18.14	Large Culvert Insp	action Panart	Inspector: Hug	hes,Melvin
·····		······	·····	
(8) Asset Code:	93000900	(27) Year Built:	0000	
Asset Name:	CV 234-023-18.14	(90) Inspection Date:	05/13/2020	0
OLD Culvert ID:	234-23-18.14	(91) Inspection Frequ	iency: 12	
Team Assignment:	01		al Treatment Exists	
	Identifica	tion		
(2) Highway Agency District:	01	(3) Cou	inty Code: 023	
Sub District:	1200	Ramp I	D:	
(42B) Type of Service (Under):	5	C	Adjacent to Roadway	
(7) Facility Carried: SR 234		(6) Features Intersected:		
(9) Location: 1.56 E US 41	(9.01) Location	Additional Description:		
(11) Milepoint: 18.14 Classification:	(16) Latitude:	39.96764	(17) Longitude: -87	7.21325
(104) Highway System of the Inventory	Route: 0	(26) Functional Classification	on of Inventory Route:	02
	Geometric	Data		
Culvert: Kind of Material: 1. Conc	rete Culvert: Type	of Structure: 19. 4 Sided Box Culvert	Min Est Fill Cover (ft):	1.00
Culvert: Max. Horizontal Opening (ft.):	12.7 Culvert: Ma	x. Vertical Opening (ft.): 6.8	(34) Skev	v:
Barrel Length (ft.): 24.0	Original Culve	ert Shape: Box		
Measurement Remarks:				
Structure Additional 12.7' x 6.8' Description:	Encased Steel Beam			
Openings:				
Direction Opening	Opening		pening	Opening
1. Latitude	Longitude	3.	atitude	Longitud
2.		4.		
Openings Comments:				
☐Follow Up Required:				
**If checked, please describe for follow up:				
	Endangered Species	<u>S</u>		
Bats: seen or h	neard under structure? *	Ν		
Birds/swallows	/nests seen? Empty nests	present? N		
* If yes, add or	e photo to the dropdown f	field		

Appendix I: Other Information

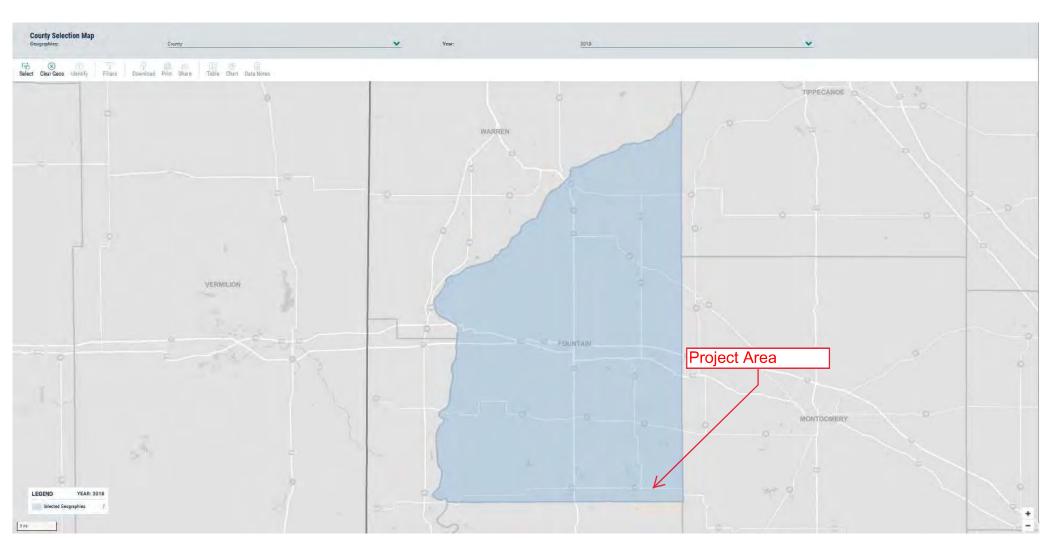
General Condition Ratings

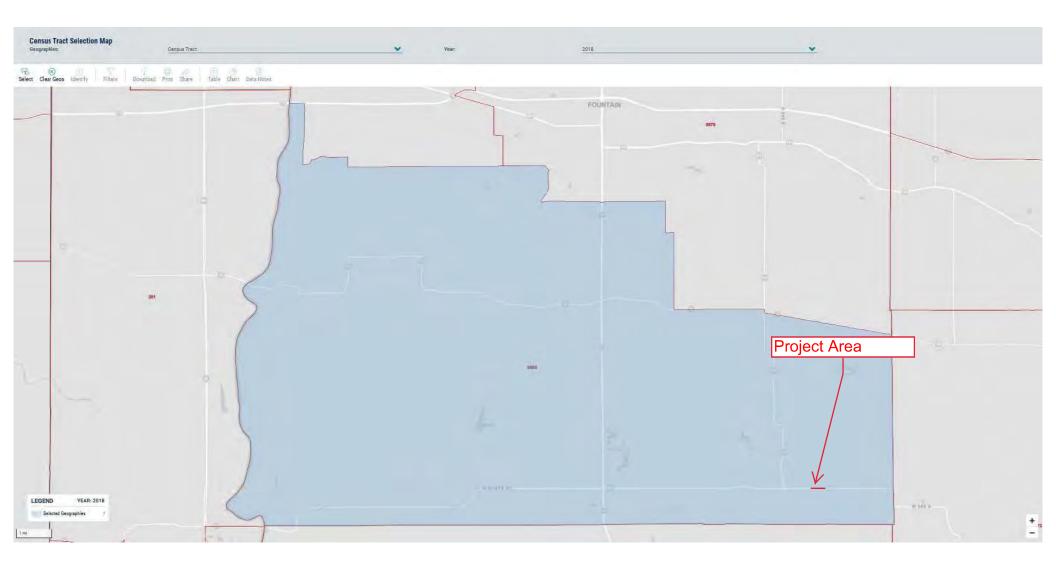
(36A) Bridge Railings:	0	(36C) Approach Guardrail:	Ν
(36B) Transitions:	Ν	(36D) Approach Guardrail Ends:	Ν
<u>Culvert:</u>			
(62) Culvert - Rating:	3		
(62) Culvert Rating Comments:		' based on core of slab that indicates it is cruml have severe spalling. There is severe spalling a I beams.	
<u>Deck:</u>			
(58) Deck:	3		
(58a) Deck Comments: <u>Superstructure:</u>	See Superstructure for dec	ck rating comments.	
(59) Superstructure:	3		
(59.01) Superstructure Comments:	There is severe spalling at	3' based on core of slab that indicates it is crum the south end of the structure with exposed sto exposed at the south corners with heavy rusting ction loss.	eel beams. The
Substructure:			
(60) Substructure:	4		
(60.01) Substructure Comments:	There is a moderate amou Also the northeast and sou	nt of cracking with some areas of efflorescence thwest ends of the abutments have spalling.	e on the abutments.
CV-Headwall/Anchor Rating	7		
CV-Wingwalls Rating	4		
<u>Channel:</u>			
(61) Channel and Channel Protection:	5		
(61.01) Channel and Channel Protection Comments:		orth to the south. There is a large area of scou e apron on the south end is broken up and wat	
Bank Erosion Rating:	6		
Drift/Sediment Rating	6		
Channel Alignment Rating	7		
	Check this b	oox if culvert has OBSTRUCTED flow	
Describe Obstruction:			
Overtopping Frequency:	1		
Overtopping Frequency Comments:			

Page 6 of 16

Analysis of One Census Tract in Fountain County, Indiana

		coc	AC 1
		Fountain County, Indiana	Census Tract 9580, Fountain County, Indiana
	LOW-INCOME		
B17001001	Population for whom poverty status is determined: Total	16,225	3,236
B17001002	Population for whom poverty status is determined: Income in past 12 months below poverty level	1,912	323
	Percent Low-income	11.8%	10.0%
	125 Percent of COC	14.7%	AC < 125% COC
	Potential Low-income EJ Impact?		No
B03002001	MINORITY Total population: Total	16486	3272
B03002001	Total population: Not Hispanic or Latino	16080	3227
B03002003	Total population: Not Hispanic or Latino; White alone	15732	3193
B03002004	Total population: Not Hispanic or Latino; Black or African American alone	60	2
B03002005	Total population: Not Hispanic or Latino; American Indian and Alaska Native alone	10	0
B03002006	Total population: Not Hispanic or Latino; Asian alone	88	0
B03002007	Total population: Not Hispanic or Latino; Native Hawaiian and Other Pacific Islander alone	0	0
B03002008	Total population: Not Hispanic or Latino; Some other race alone	0	0
B03002009	Total population: Not Hispanic or Latino; Two or more races	190	32
B03002010	Total population: Hispanic or Latino	406	45
B03002011	Total population: Hispanic or Latino; White alone	347	28
B03002012	Total population: Hispanic or Latino; Black or African American alone	0	0
B03002013	Total population: Hispanic or Latino; American Indian and Alaska Native alone	17	17
B03002014	Total population: Hispanic or Latino; Asian alone	0	0
B03002015	Total population: Hispanic or Latino; Native Hawaiian and Other Pacific Islander alone	0	0
B03002016	Total population: Hispanic or Latino; Some other race alone	42	0
B03002017	Total population: Hispanic or Latino; Two or more races	0	0
	Number Non-white/minority (B03002001-B03002003)	754	79
	Percent Non-white/Minority	4.6%	2.4%
	125 Percent of COC	5.7%	AC < 125% COC
	Potential Minority EJ Impact?		No





HISPANIC OR LATINO ORIGIN BY RACE

Survey/Program: American Community Survey TableID: 803002 Product: 2018: ACS 5-Year Estimates Detailed Tables Universe: Total population

Label	Fountain County, Indiana		Census Tract 9580, Fountain County, Indiana		
	Estimate	Margin of Error	Estimate	Margin of Error	
Total	16,486	-	3,272	±220	
V Not Hispanic of Latino:	16,060	45496	3,227	±212	
White alone	15,732	±18	a,193	±211	
Black or African American alone	60	±32	2	±4	
American Indian and Alaska Native alone	10	±13	0	±11	
Asian alone	88	±67	0	÷11	
Native Hawailan and Other Pacific Islander alone	0	±19	,p	±11	
Some other race alone	٥	±18	Ð	±11	
> Two or more races:	190	±72	32	±22	
✓ Hispanic or Latino:	406	145400	45	±51	
White alone	347	±60	28	±43	
Black or African American alone	0	±18	0	±11	
American Indian and Alaska Native alone	17	±26	17	±26	
Asian alone	0	±18	Q	±11	
Native Hawaiian and Other Pacific Islander alone	0	±18	0	±11	
Some other race alone	42	±51	0	±11	
> Two or more races:	0	±18	0	±11	

POVERTY STATUS IN THE PAST 12 MONTHS BY SEX BY AGE

Survey/Program: American Community Survey Universe: Population for whom poverty status is determined TableID: 817001 Product: 2018: ADS 5-Year Estimates Detailed Tables 🛩

Data Notes Selections 2 Geographies Years Topic	Survey Code Hide Filter	्रम् Transpose Table Margin of En	ror Restore Layout Download	Print More Data Map
	Fountain County, Indiana		Census Tract 9580, Fountain County, Ind	lana
Label	Estimate	Margin of Error	Estimate	Margin of Error
♥ Total:	16.225	±71	3,296	±219
> income in the past 12 months below poverty lever	1,912	±280	323	±129
Income in the past 12 months at or above poverty level:	14,313	±280	2,913	±238