CATEGORICAL EXCLUSION LEVEL 1 FORM

X Initial Version		Additional Information to CE Leve	l 1 Dated:							
Purpose of this document of the control of the cont	mentation for	State-funded categorical exemption documentation								
Approval CE Level 1	or State-Funded CE:	Environmental Scoping Mar Environmental Policy Ma		Date						
Release for Public Invol	lvement	Certification of Public Inv								
REB	4-2-2020									
ESM/ES Initials	Date	Office of Public Involven	nent	Date						
PROJECT INFORM	IATION									
County, Route	Marion County, East	Fall Creek Parkway	Des Number	2001151						
Purpose and Need:	Need									
	lane from Central Ave Avenue bridge, which Avenue bridge project East Fall Creek Parky been permanently ren	tiency along East Fall Creek Parkway denue to East 30 th Street was altered due to the occurred from 2017 through the surt has been completed, poor traffic conditional way from Central Avenue to 30 th Street moved. This loss of capacity is especial and Fall Creek Parkway traffic is continuous.	o construction act mmer of 2019. A tions continue to because the rever lly impactful duri	Although the Central affect the segment of rsible center lane has ang the evening peak						
	<u>Purpose</u>									
	1 1	The purpose of this project is to restore traffic efficiency and movement along East Fall Creek Parkway, particularly in the evening peak hour.								
Project Description:	(FHWA) intend to pro of Central Avenue an project is located in S Indianapolis, Indiana Existing Conditions	ment of Transportation (INDOT) and occeed with a project involving East Fall d 400 feet north of East 30 th Street in 1 Sections 24 and 25, Township 16 Nort (Appendix B, pages 1–4).	Creek Parkway b Marion County. M th, Range 3 East	etween 300 feet west More specifically, the in Center Township,						
	two through lanes in 6	way is classified as a minor arterial. Wi each direction, with a center lane that se left turn lane in some locations. Land t	erves as a continuo	ous two-way left turn						

Date: March 30, 2020

residential with scattered commercial. Land use on the south side of the roadway is comprised of

Fall Creek Parkway Corridor

Des No:

2001151

Categorical Exclusion Level 1 Form

Project:

Form Version: June 2013

SCOPE OF THE PROPOSED AC	CTION		SCOPE OF THE PROPOSED ACTION								
Public Involvement* No: Yes: X Possible:											
comments and/or request a public hearing due to changes in the refore, a legal notice will appear in a local publication of	hrough lanes ontingent up	s, turn lane on the rel	es, and ease o	traffic movements. f this document for							
permanent and temporary, in acres)	No: X	Yes:		Possible:							
If the scope of work or permanent or temporary ROW amounts change, the INDOT Environmental Service Division (ESD) and the INDOT District Environmental Section will be contacted immediately.											
public facilities/services (such as schools, emergency	No: X	Yes:		Possible:							
aerial map of the project area (Appendix B, page 2), there are 38 public facilities located within 0.5 mile of the project. Broadway United Methodist Church is located on the north side of East Fall Creek Parkway between Park Street and Broadway Street. The Fall Creek corridor is comprised of the Fall Creek and 30 th Street Park which extends along Fall Creek from College Street to 30 th Street and the Fall Creek Greenway, which is located adjacent to East Fall Creek Parkway, and extends from Central Avenue to north of the project termini. No work will occur outside of the existing pavement. Access to all properties will be maintained during construction. Therefore, no impacts are expected.											
Early coordination letters were sent to the Marion Commissioners, City of Indianapolis Department of Metro Indianapolis Fire Department, Indianapolis Metropolitan Coordinator, Indiana Department of Public Works (DPW), Office of Aviation, Downtown Heliport, Indiana University Mayor, Indianapolis Metropolitan Police Department, Indiana 25, 2020. An initial notice of proposed improvement letter was early coordination letter was sent to the City of Indianapolis and an early coordination letter was sent to Broadway United Three public airports are located within 3.8 miles of the proposed in Indianapolis Organization on February 25, 2020 (Appendix C, page 2020, indicated that there are no issues with surrounding airs of the Indianapolis Metropolitan Planning Organization (MP) NDOT had coordinated the project with the Indianapolis Transportation Improvement Program (TIP) (Appendix Condicated that coordination with Indianapolis DPW was underoject into the State Transportation Improvement Program (The Marion County Surveyor responded on March 2, 2020 and monuments in the project limits and that concerns regarding	politan Dev Planning O Marion Co Health, Indiapolis Publicas sent to valis Floodplained Methodist ject area. A less 1-4). The space or airromagnetic of the space	elopment, rganizatio unty Eme ianapolis e Schools, rious utilit a Adminis Church o response forts (Apped on February In Properties of the project in response to the project in response the Indianathey do no the Indianathey do not the Indianathey do no the Indianathey do not the In	Marion, Marion, Marion, Marion, Marion, Marion on trator on Marion ordina receive endix enuary et is nonse, HT wou apolis of have	on County Sheriff, prion County MS4 of Services, INDOT County Council and andyGo on February February 28, 2020; on March 24, 2020; on March 24, 2020; on Ethical County County County County 26, 2020. It ion letter was sent ed on February 26, C, page 6). 26, 2020 asking if ot included in the INTB Corporation ld be amending the MPO TIP.							
	urveys conducted for this project were limited to the apparary (ROW); therefore, Notice of Entry letters were not sent of the project has been determined by INDOT to warrant cherefore, a legal notice will appear in a local publication of ublic involvement. This document will be revised after the opermanent and temporary, in acres) The existing ROW along East Fall Creek Parkway is approvial occur within existing ROW. No permanent or temporary ROW amount in the scope of work or permanent or temporary ROW amount in the scope of work or permanent or temporary ROW amount in the scope of work or permanent or temporary ROW amount in the scope of work or permanent or temporary ROW amount in the scope of work or permanent or temporary ROW amount in the scope of work or permanent or temporary ROW amount in the scope of work or permanent or temporary ROW amount in the scope of work or permanent or temporary ROW amount in the scope of work or permanent or temporary ROW amount in the scope of work or permanent or temporary ROW amount in the scope of work or permanent or temporary ROW amount in the project. In the scope of the scop	urveys conducted for this project were limited to the apparent and exizaly (ROW); therefore, Notice of Entry letters were not sent to potential the project has been determined by INDOT to warrant offering the formments and/or request a public hearing due to changes in through lanes herefore, a legal notice will appear in a local publication contingent upublic involvement. This document will be revised after the public involvement. This document will be revised after the public involvement and temporary, in acres) No: X The existing ROW along East Fall Creek Parkway is approximately 11 for the scope of work or permanent or temporary ROW amounts change, to bivision (ESD) and the INDOT District Environmental Section will be to bivision (ESD) and the INDOT District Environmental Section will be to be ublic facilities/services (such as schools, emergency No: X Lased on a desktop review of GIS data, a site visit on February 18, 20 agrial map of the project area (Appendix B, page 2), there are 38 public the project. Broadway United Methodist Church is located on the nortic etween Park Street and Broadway Street. The Fall Creek corridor is contract Park which extends along Fall Creek from College Street to 30th Sphich is located adjacent to East Fall Creek Parkway, and extends for roject termini. No work will occur outside of the existing pavement anintained during construction. Therefore, no impacts are expected. Larly Coordination Larly Coordination letters were sent to the Marion County Survey Commissioners, City of Indianapolis Department of Metropolitan Devolutionator, Indiana Department, Indianapolis Metropolitan Devolutionator, Indiana Department, Indianapolis Fire Department, Indianapolis Metropolitan Planning Ocoordinator, Indianapolis Metropolitan Planning Ocoordinator, Indianapolis Metropolitan Planning Ocoordinator, Indianapolis Metropolitan Planning Ocoordination letter was sent to the City of Indianapolis Floodplain and an early coordination letter was sent to the City of Indianapolis Floodplain and	urveys conducted for this project were limited to the apparent and existing City (ROW); therefore, Notice of Entry letters were not sent to potentially affected the project has been determined by INDOT to warrant offering the public a comments and/or request a public hearing due to changes in through lanes, turn lane herefore, a legal notice will appear in a local publication contingent upon the rel ublic involvement. This document will be revised after the public involvement repermanent and temporary, in acres) No: X Yes: The existing ROW along East Fall Creek Parkway is approximately 110 to 120 to 12	urveys conducted for this project were limited to the apparent and existing City of Incay (ROW); therefore, Notice of Entry letters were not sent to potentially affected proportice of the project has been determined by INDOT to warrant offering the public an opportments and/or request a public hearing due to changes in through lanes, turn lanes, and herefore, a legal notice will appear in a local publication contingent upon the release of ublic involvement. This document will be revised after the public involvement requirer permanent and temporary, in acres) The existing ROW along East Fall Creek Parkway is approximately 110 to 120 feet in ill occur within existing ROW. No permanent or temporary ROW will be required for fithe scope of work or permanent or temporary ROW amounts change, the INDOT Envision (ESD) and the INDOT District Environmental Section will be contacted immediately into the project area (Appendix B, page 2), there are 38 public facilities located by the project Broadway United Methodist Church is located on the north side of East Fetween Park Street and Broadway Street. The Fall Creek corridor is comprised of the treet Park which extends along Fall Creek from College Street to 30th Street and the Falchich is located adjacent to East Fall Creek Parkway, and extends from Central Averoject termini. No work will occur outside of the existing pavement. Access to all maintained during construction. Therefore, no impacts are expected. **Larky Coordination** arrly coordination letters were sent to the Marion County Surveyor, Marion Commissioners, City of Indianapolis Department of Metropolitan Development, Mariodianapolis Fire Department, Indianapolis Metropolitan Planning Organization, Metropolitan Police Office of Aviation, Downtown Heliport, Indiana University Health, Indianapolis City Cayor, Indianapolis Metropolitan Police Department, Indianapolis Floodplain Administrator of an early coordination letter was sent to the City of Indianapolis Floodplain Administrator on early coordination the reb							

Form Version: June 2013

IndyGo responded on March 17, 2020 indicating that this project would have no negative impacts to

SCOPE OF THE PROPOSED ACTION

IndyGo's current service or future service (Appendix C, pages 9-10).

Project:

The City of Indianapolis DPW (MS4) responded on March 6, 2020 indicating that the project must comply with the City of Indianapolis Storm Water Design and Construction Manual including Chapter 700 Stormwater Quality and Chapter 600 Erosion and Sediment Control; that if the project disturbs an acre or more, the Stormwater Polution Prevention Plan (SWPPP) will need to be sent to Marion County Soil and Water Conservation District (SWCD) for Rule 5 review and approval; and projects within the 100-year floodplain must submit plan information to the Department of Business and Neighborhood Services for a floodway/floodplain (FLD) permit (Appendix C, page 11).

The City of Indianapolis DPW responded to the utility coordination letter submitted for this project (Appendix C, pages 26-29). Indianapolis DPW provided a variety of information related to the location and ownership of a variety of infrastructure in the project area. Additionally, they indicated the following.

- Old streetcar tracks still may be within the roadway along East Fall Creek Parkway.
- A portion of the project limits fall within a Historic Indianapolis Parks and Boulevard System and/or Historic District. Please contact the Indianapolis Historic Preservation Commission (IHPC) as additional reviews may be required. Early coordination was provided to IHPC and continued consultation with IHPC is included as a firm commitment.
- Project limits lie within a floodway and 100-year floodplain. Ensure floodplain boundaries are clearly labeled, distinguishing between floodway and floodplain zones. To create assurances that the design and construction meet the required article of City Code, FEMA requires DPW to obtain a floodplain permit through the Department of Business and Neighborhood Services (DBNS). Please submit a floodplain permit application along with your final plans to Infrastructure@indy.gov and copy the DPW Project Manager.
- If the project disturbs less than one acre, an erosion and sediment control plan must still be developed and implemented to prevent the migration of sediment and other construction-related materials to storm sewers and waterways. This plan will be reviewed at the time of the Preliminary Final Plans and Utility Work Plan Request stage of the utility coordination process.

All applicable recommendations are included in the Environmental Commitments section of this CE document.

The MOT plan for this project will be accomplished using INDOT standard drawings for MOT procedures and standard intersection traffic control as shown in the MUTCD. When work is occurring, traffic signals may switch over to four-way flashers or be temporarily shut down with appropriate signage and traffic control utilized in place of the signal. The addition of or restriping of turn lanes may require temporary lane closures. Specifications will be in place limiting the time of day that work can be completed. Localized temporary closures will be completed using flaggers, etc., as needed.

The lane restrictions will pose a temporary inconvenience to traveling motorists (including school buses and emergency services); however, no substantial delays are anticipated, and all inconveniences will cease upon project completion. Delays may occur during construction but will cease with project completion.

It is the responsibility of the project sponsor to notify school corporations and emergency services at least two weeks prior to any construction that would block or limit access.

Involvement	with existing bridge(s) (Include structure number(s)	No:	X	Yes:	Possible:	
Comments:	No bridges or small structures are located within the project area.					

^{*} Limited public involvement, CE-1 level projects will typically have no public hearing opportunity offered.

INVOLVEMENT WITH RESOURCES Streams, Rivers, and Watercourses Impacted (linear feet) X No: Yes: Possible: Based on a site visit on February 18, 2020 by HNTB Corporation, the USGS topographic map (Appendix B page 3), the standard water resource GIS layers, and the National Wetland Inventory (NWI) mapping (Appendix F, page 1), one stream is located within 0.5 mile search radius. One stream, Fall Creek, is located adjacent to the project area. Fall Creek is located outside of the construction limits, and no work will occur outside of the existing pavement. Therefore, no permanent or temporary impacts to Fall Creek are expected. **Early Coordination** Early coordination letters were sent on February 25, 2020 (Appendix C, pages 1-4). The U.S. Fish and Wildlife Service (USFWS) responded on March 11, 2020, with recommendations to avoid or minimize impacts to streams (Appendix C, pages 22-23). These recommendations pertained to erosion and sediment control measures, bank stabilization, minimization of in-stream channel work, and evaluation of wildlife Comments: crossings. The Indiana Department of Natural Resources Division of Fish and Wildlife (IDNR DFW) early coordination response dated March 25, 2020. The letter contains recommendations pertaining to storm water quality measures to be implemented during construction and after project completion. An automated letter was generated from the Indiana Department of Environmental Management's (IDEM's) website on March 18, 2020 (Appendix C, pages 12-18). The letter contains recommendations pertaining to storm water quality measures to be implemented during construction and after project completion. All applicable recommendations are included in the Environmental Commitments section of this CE document. Wetlands (acres) No: X Yes: Possible: Based on a review of the NWI online mapper (https://www.fws.gov/wetlands/data/Mapper.html), a site visit on February 18, 2020 by HNTB Corporation, the USGS topographic map (Appendix B page 3), and standard water resource GIS Layers, three wetlands and one NWI line are located within 0.5 mile search radius. One wetland, Fall Creek which is listed as a riverine wetland, is located adjacent to the project area. Fall Creek is located outside of the construction limits, and no work will occur outside of the existing pavement. Therefore, no permanent or temporary impacts to any wetlands are expected. **Early Coordination** The USFWS early coordination response dated March 11, 2020, did not provide recommendations pertaining Comments: to wetlands (Appendix C, pages 22-23). The IDNR DFW early coordination response dated March 25, 2020, did not provide recommendations pertaining to wetlands (Appendix C, pages 24-25). An automated letter was generated from IDEM's website on February 18, 2020 (Appendix C, pages 12-18). The letter contains recommendations pertaining to controlling storm water runoff and obtaining proper permits. All applicable recommendations are included in the Environmental Commitments section of this CE document. Disturbance of Terrestrial Habitat (acres) X Possible: No: Yes: Based on a desktop review, a site visit on February 17, 2020, by HNTB and the aerial map of the project

Comments:

Based on a desktop review, a site visit on February 17, 2020, by HNTB and the aerial map of the project area (Appendix B, page 2), the north side of East Fall Creek Parkway consists of mowed and maintained yards with street trees and the south side of East Fall Creek Parkway includes mowed and maintained lawn and naturalized riparian corridor associated with Fall Creek, the Fall Creek and 30th Street Park, and the Fall Creek Greenway. No work will occur outside of the existing pavement and no disturbance of the terrestrial

INVOLVEMENT WITH RESOURCES

habitat is anticipated. Therefore, no impacts are expected.

Early Coordination

USFWS responded to early coordination on March 11, 2020, with recommendations to avoid or minimize impacts to terrestrial habitat (Appendix C, pages 22-23). These recommendations included limiting tree clearing and understory vegetation to within the construction zone boundaries.

IDNR DFW responded on March 25, 2020, with recommendations to avoid or minimize impacts to terrestrial habitat (Appendix C, pages 24-25). These recommendations included post-construction revegetation measures, clearing restriction of any trees suitable for the Indiana bat or Northern Long-eared bat roosting during the active season, and replanting suggestions for any tree removal.

An automated letter was generated from IDEM's website on February 18, 2020 (Appendix C, pages 12-18). The letter contains recommendations pertaining to permitting requirements and restrictions regarding disturbance of vegetation.

Karst Features No: X Yes: Possible:

Comments:

Based on a desktop review, the project is located outside the designated karst region of Indiana as outlined in the October 13, 1993 Memorandum of Understanding (MOU). According to the topo map of the project area (Appendix B, page 3), there no karst features identified within or adjacent to the project area. In the early coordination response, the Indiana Geological Survey (IGS) did not indicate that karst features exist in the project area. The IGS response indicated that there is a high liquification potential, is located within the floodway, there is a high potential for bedrock resource and for sand and gravel resource, and no documented active or abandoned mineral resources extraction sites in the area (Appendix C, pages 19-21). Response from IGS was communicated with the designer on March 18, 2020. No impacts are expected.

Threatened and Endangered Species

The IDNR Marion County Endangered, Threatened and Rare (ETR) Species List has been checked and is included in Appendix E, pages 1-3. The highlighted species on the list reflect the federal and state identified ETR species located within the county. According to the IDNR DFW early coordination response letter dated March 25, 2020 (Appendix C, pages 24-25), the Natural Heritage Program's Database has been checked and found no plant or animal species listed as state or federally threatened, endangered, or rare in the project vicinity.

X

Yes:

Possible:

No:

Project information was submitted through the USFWS's Information for Planning and Consultation (IPaC) portal, and an official species list was generated (Appendix C, pages 30-35). The project is within range of the federally endangered Indiana bat (*Myotis sodalis*) and the federally threatened northern long-eared bat (NLEB) (*Myotis septentrionalis*). No additional species were found within or adjacent to the project area other than the Indiana bat and northern long-eared bat. In addition, the project is not within 0.5 mile of known bat hibernaculum or roost sites (Appendix C, page 36-44).

Comments:

The project qualifies for the Range-wide Programmatic Informal Consultation for the Indiana bat and northern long-eared bat (NLEB), dated May 2016 (revised February 2018), between FHWA, Federal Railroad Administration (FRA), Federal Transit Administration (FTA), and USFWS. An effect determination key was completed on February 12, 2020, and based on the responses provided, the project was found to "May Affect - Not Likely to Adversely Affect" the Indiana bat and/or the NLEB. INDOT reviewed and verified the effect finding on February 14, 2020 and requested USFWS's review of the finding (Appendix C, pages 36-44). No response was received from USFWS within the 14-day review period; therefore, it was concluded they concur with the finding. Avoidance and Minimization Measures (AMMs) are included as firm commitments in the Environmental Commitments section of this document.

Project information was submitted through the USFWS's IPaC portal, and an official species list was generated (Appendix C, pages 30-35). The project is located outside a High Potential Zone for the Rusty Patched Bumble Bee. Therefore, no impacts are expected.

INVOLVEMENT WITH RESOURCES

This precludes the need for further consultation on this project as required under Section 7 of the Endangered Species Act, as amended. If new information on endangered species at the site becomes available, or if project plans are changed, USFWS will be contacted for consultation.

Drinking Water Resources

No:

X

Yes:

Possible:

Sole Source Aquifer

The project is located in Marion County, which is not located within the area of the St. Joseph Sole Source Aquifer, the only legally designated sole source aquifer in the state of Indiana. Therefore, the FHWA/ Environmental Protection Agency (EPA) Sole Source Aquifer Memorandum of Understanding (MOU) is not applicable to this project. No impacts are expected.

Wellhead Protection Area and Source Water

The Indiana Department of Environmental Management's Wellhead Proximity Determinator website (http://www.in.gov/idem/cleanwater/pages/wellhead/) was accessed on March 24, 2020, by HNTB Corporation. This project is not located within a Wellhead Protection Area or Source Water Area. No impacts are expected.

Water Wells

The IDNR Water Well Record Database website (https://www.in.gov/dnr/water/3595.htm) was accessed on March 24, 2020, by HNTB Corporation. No wells are located near this project. Therefore, no impacts are expected.

Comments:

Urban Area Boundary

Based on a desktop review of the INDOT MS4 website (https://entapps.indot.in.gov/MS4/) by HNTB Corporation on March 20, 2020, these projects are located in an Urban Area Boundary (UAB) location. An early coordination letter was sent on February 25, 2020, to the Marion County MS4 coordinator (Appendix C, pages 1-4). The MS4 coordinator responded on March 6, 2020 with recommendations regarding stormwater (Appendix C, page 11). These are included as project commitments. Avoidance alternatives are not practicable due to the location of the project area within the UAB. Appropriate erosion and sediment control measures will be implemented per INDOT standard specifications.

Public Water System

Based on a desktop review, a site visit on February 17, 2020, and the aerial map of the project area (Appendix B, page 2), this project is located where there is a public water system. The public water system exists within the project limits but will not be affected because the project will not require excavation or relocation of adjacent utilities. A utility coordination letter was sent on February 28, 2020 to Citizen's Energy, Water Division (Appendix C, page 5). A response to utility coordination has not yet been received. No impacts are expected.

Flood Plains (note transverse or longitudinal impact)

No:

Yes:

X

Possible:

Comments:

Based on a desktop review of The Indiana Department of Natural Resources Indiana Floodway Information Portal website (http://dnrmaps.dnr.in.gov/appsphp/fdms/) by HNTB Corporation on March 24, 2020, this project is located in a regulatory floodplain as determined from approved IDNR floodplain maps (Appendix F, page 2). An early coordination letter was sent on March 24, 2020 to the local Floodplain Administrator. No response has been received. This project qualifies as a Category 1 per the current INDOT CE Manual, which states: Although this project involves work within the horizontal limits of the 100-year floodplain, no work is being performed below the 100-year flood elevation and as a result this project does not encroach upon the base floodplain.

Form Version: June 2013

Farmland (acres)	No:	X	Yes:	Possible:
------------------	-----	---	------	-----------

Comments:

Based on a desktop review, a site visit on February 17, 2020 by HNTB Corporation, and the aerial map of the project area (Appendix B, page 2), there is no land that meets the definition of farmland under the Farmland Protection Policy Act (FPPA) within or adjacent to the project area. The requirements of the FPPA do not apply to this project; therefore, no impacts are expected.

Cultural Resources No: X Yes: Possible:

On February 24, 2020, INDOT Cultural Resource Office (CRO) determined that the East Fall Creek Parkway Corridor project falls under Category A-4 and A-5 of the Minor Projects Programmatic Agreement (MPPA) (Appendix D, pages 1-3).

Comments:

MPPA Category A-4 projects include roadway work associated with surface replacement, reconstruction, rehabilitation, or resurfacing projects, including overlays, shoulder treatments, pavement repair, seal coating, pavement grinding, and pavement marking within previously disturbed soils where replacement, repair, or installation of curbs, curb ramps or sidewalks will not be required.

MPPA Category A-5 projects include repair, in-kind replacement or upgrade of existing lighting, signals, signage, and other traffic control devices in previously disturbed soils.

No further consultation is required. This completes the Section 106 process and the responsibilities of the FHWA under Section 106 have been fulfilled.

Section 4(f) and Section 6(f) Resources No: Yes: X Possible:

Section 4(f)

Section 4(f) of the U.S. Department of Transportation Act of 1966 prohibits the use of certain public and historic lands for federally funded transportation facilities unless there is no feasible and prudent alternative. The law applies to significant publicly owned parks, recreation areas, wildlife / waterfowl refuges, and NRHP eligible or listed historic properties regardless of ownership. Lands subject to this law are considered Section 4(f) resources.

Based on a desktop review, a site visit on February 17, 2020 by HNTB, the aerial map of the project area (Appendix B, page 2), and review of the standard infrastructure GIS Layers, there are 17 potential recreational or historic 4(f) resources located within the 0.5 mile search radius. The closest is the Fall Creek Greenway which is also part of the Indianapolis Parks and Boulevards Historic District, a Section 4(f) cultural resource. The Fall Creek Greenway, including public parks and multi-use trails, is open to the public and publicly owned. The Fall Creek Greenway extends along the east side of East Fall Creek Parkway for the entire length of the project. Construction activities will not occur within the Greenway and access will not be impacted. The project will not use this resource by acquiring permanent right-of-way and will not alter the environment in such a way as to constitute constructive use of this resource. Therefore, no use is expected.

Comments:

Section 6(f)

The U.S. Land and Water Conservation Fund Act of 1965 established the Land and Water Conservation Fund (LWCF), which was created to preserve, develop, and assure accessibility to outdoor recreation resources. Section 6(f) of this Act prohibits conversion of lands purchased with LWCF monies to a non-recreation use.

A review of 6(f) properties on the Land and Water Conservation Fund (LWCF) list maintained by the IDNR Division of Outdoor Recreation for the identification of LWCF properties and provided by INDOT ESD revealed a total of 30 properties in Marion County and four properties in various counties (Appendix I, page 1). The Fall Creek Corridor/Greenway is noted on the list twice with reference to the City of Indianapolis and is located adjacent to the project area. No right-of-way acquisition will occur from this resource; therefore, there will be no impacts to 6(f) resources as a result of this project.

Categorical Exclusion Level 1 Form Project: Fall Creek Parkway Corridor Des No: 2001151

Air Quality Impacts No: X Yes: Possible:

The project is currently included in Amendment 20-18 to the Fiscal Year (FY) 2020-2024 STIP under the lead Des. No. 1902693 (Appendix H, page 1). The FY 2020-2024 STIP amendment includes Des. No. 2001151 by reference with the contract number T-42856. It is anticipated the amendment will be completed prior to project letting. If the projects are not added to the STIP prior to project letting, a reevaluation of the environmental document must occur. This is included in the Environmental Commitments section of this CE document.

This project is located in Marion County, which is currently a nonattainment area for the 2010 1-Hour SO₂ Standard according to IDEM's Current and Historical List of Nonattainment Areas by County (https://www.in.gov/idem/airquality/files/nonattainment_county_list.pdf). This project has been identified as being exempt from air quality analysis in accordance with 40 CFR Part 93.126 and this project is not a project of air quality concern (40 CFR Part 93.123). Therefore, the project will have no significant impact on air quality.

Comments:

Marion County is currently a maintenance area for Ozone under the 1997 Ozone 8-hour standard which was revoked in 2015 but is being evaluated for conformity due to the February 16, 2018 South Coast Air Quality Management District V. Environmental Protection Agency, Et. Al. Decision. The project's design concept and scope are anticipated to be accurately reflected in both the 2045 Long-Range Transportation Plan (LRTP) and TIP (Appendix H, page 1) and both conform to the State Implementation Plan (SIP). Therefore, the conformity requirements of 40 CFR 93 have been met.

MSAT Level 1a Analysis

This project is of a type qualifying as a categorical exclusion (Group 1) under 23 CFR 771.117(c), or exempt under the Clean Air Act conformity rule under 40 CFR 93.126, and as such, a Mobile Source Air Toxics analysis is not required.

Community/Economic Impacts No: Yes: Possible: X

Indirect impacts are effects which are caused by the action and are later in time or farther removed in distance but are still reasonably foreseeable. Indirect effects may include growth inducing effects and other effects related to induced changes in the pattern of land use, population density, or growth rate. Cumulative impacts affect the environment which result from the incremental impact of the action when added to other past, present, and reasonably foreseeable future actions regardless of what agency or person undertakes such actions.

This project is not of a type that is likely to cause substantial indirect or cumulative effects. This project is not expected to affect growth, changes in land use, or population density. The project will not add capacity to the existing roadway network or provide additional access to any currently undeveloped area. Therefore, the project is not expected to increase development in the area or result in substantial indirect or cumulative impacts.

Comments:

Under FHWA Order 6640.23A, FHWA and the project sponsor, as a recipient of funding from FHWA, are responsible to ensure that their programs, policies, and activities do not have a disproportionately high and adverse effect on minority or low-income populations. This project will have no relocations and will require less than 0.5 acre of additional permanent ROW; therefore, an EJ analysis is not required per the current INDOT Categorical Exclusion Manual.

The MOT plan for these projects will be accomplished using INDOT standard drawings for MOT procedures and standard intersection traffic control as shown in the MUTCD. When work is occurring, traffic signals may switch over to four-way flashers or be temporarily shut down with appropriate signage and traffic control utilized in place of the signal. The addition of or restriping of turn lanes may require temporary lane closures. Specifications will be in place limiting the time of day that work can be completed. Localized temporary closures will be completed using flaggers, etc., as needed.

Per the Fairs and Festivals website (www.fairsandfestivals.net) and the Indiana Festival website (www.indianafestivals.org), accessed on January 21, 2020, there are numerous regularly scheduled festivals

supersede these recommendations.

It is the responsibility of the project sponsor to identify and obtain all required permits.

ENVIRONMENTAL COMMITMENTS:

Firm

- 1) If the scope of work or permanent or temporary right-of-way amounts change, the INDOT Environmental Services Division (ESD) and the INDOT District Environmental Section will be contacted immediately. (INDOT ESD and INDOT District)
- 2) It is the responsibility of the project sponsor to notify school corporations and emergency services at least two weeks prior to any construction that would block or limit access. (INDOT ESD)
- The project must comply with the City of Indianapolis Storm Water Design and Construction Manual including Chapter 700 Stormwater Quality and Chapter 600 Erosion and Sediment Control. (City of Indianapolis MS4)
- If the project disturbs an acre or more, the SWPPP will need to be sent to Marion County SWCD for Rule 5 review and approval. The email address for submittal is chevenne-hoffa@iaswcd.org. (City of Indianapolis MS4)
- 5) Projects within the 100-year floodplain must submit plan information to the Department of Business and Neighborhood Services for a FLD permit. If this project is within a 100-year floodplain, please refer to design memo no. 2017.11. (City of Indianapolis MS4)
- 6) This project is anticipated to be added to the Indianapolis MPO Transportation Improvement Program (TIP) and the Statewide Transportation Improvement Program (STIP) prior to project letting. If the project is not added to the TIP and STIP prior to project letting, a reevaluation of the environmental document must occur. (INDOT)
- General AMM 1. Ensure all operators, employees, and contractors working in areas of known or presumed bat habitat are aware of all Transportation Agency environmental commitments, including all applicable AMMs. (USFWS)
- Lighting AMM 1. Direct temporary lighting away from suitable habitat during the active season. (USFWS)
- Coordinate with the Indianapolis Historic Preservation Commission (IHPC) as additional reviews may be required. (Indianapolis DPW)
- 10) Project limits lie within a floodway and 100-year floodplain. Ensure floodplain boundaries are clearly labeled, distinguishing between floodway and floodplain zones. To create assurances that the design and construction meet the required article of City Code, FEMA requires DPW to obtain a floodplain permit through the Department of Business

Form Version: June 2013

and Neighborhood Services (DBNS). Please submit a floodplain permit application along with your final plans to Infrastructure@indy.gov and copy the DPW Project Manager. (Indianapolis DPW)

11) If the project disturbs less than one acre, an erosion and sediment control plan must still be developed and implemented to prevent the migration of sediment and other construction-related materials to storm sewers and waterways. This plan will be reviewed at the time of the Preliminary Final Plans and Utility Work Plan Request stage of the utility coordination process. (Indianapolis DPW)

For Consideration

- 12) Do not cut any trees suitable for Indiana bat or Northern Long-eared bat roosting from April 1 through September 30. (IDNR DFW)
- 13) Plant five trees, at least 2 inches in diameter-at-breast height, for each tree which is removed that is ten inches or greater in diameter-at-breast height. (IDNR DFW)

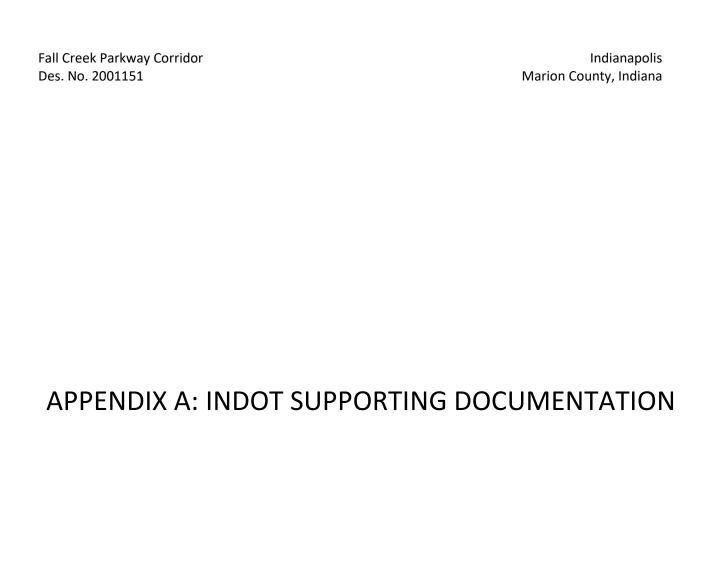
THE CATEGORICAL EXCLUSION CANNOT BE PROCESSED AS A LEVEL ONE IF YES IS SELECTED FOR ANY OF THE FOLLOWING ITEMS*:								
Formal noise analysis required?	No:	X	Yes:					
Environmental Justice analysis required?	No:	X	Yes:					
Right-of-Way acquisition greater than 0.5 acre?	No:	X	Yes:					
Relocation of residences/businesses/etc.?	No:	X	Yes:					
Added through-traffic lanes?	No:	X	Yes:					
Facility on new location or realignment?	No:	X	Yes:					
Permanent alteration of local traffic pattern?	No:	X	Yes:					
Section 4(f) and Section 6(f) resource impacts?	No:	X	Yes:					
Sole Source Aquifer Groundwater Assessment required?	No:	X	Yes:					
Is the project "Likely to Adversely Affect" Threatened and Endangered Species?	No:	X	Yes:					
Stream impacts greater than 300 linear feet, or work beyond 75 feet from pavement?	No:	X	Yes:					
Wetland impacts greater than 0.1 acre?	No:	X	Yes:					
Does the project have historic bridge involvement, or a Section 106 finding of No Adverse Effect / Adverse Effect?	No:	X	Yes:					

^{*} Please note, this table is not applicable for state funded CE's.

Form Version: June 2013

Appendix Table of Contents Appendix A: INDOT Supporting Documentation

Categorical Exclusion Level Thresholds Table	1
Appendix B: Graphics	
Project Location Map	1
Project Aerial Map	2
Indianapolis East, Indiana USGS 7.5 Minute Topographic Quadrangle Map	3
Photo Location Map	4
Site Photos	5
Road Plans	7
Appendix C: Early Coordination	
Sample Early Coordination Letter	1
Sample Utility Coordination Letter	5
INDOT, Office of Aviation	6
Indianapolis Metropolitan Planning Organization	7
Marion County Surveyor	8
IndyGo	9
City of Indianapolis Department of Public Works (MS4)	11
Indiana Department of Environmental Management	12
Indiana Geological Survey Environmental Assessment Report	19
U.S. Fish and Wildlife Service	22
Indiana Department of Natural Resources	
City of Indianapolis Response to Utility Coordination	26
INDOT Greenfield District USFWS Bat Database Check	
USFWS Official Species List	
USFWS Range-wide Programmatic Informal Consultation Concurrence Verification Letter	36
Appendix D: Section 106 of the NHPA	
INDOT-CRO MPPA Concurrence	1
Appendix E: Endangered and Threatened Species List	
Endangered and Threatened Species List	1
Appendix F: Water Resource Mapping	
National Wetlands Inventory (NWI) Map	1
FEMA Floodplain Map	2
Appendix G: Public Involvement	
Legal Notice of Opportunity to Request a Public Hearing	1
Appendix H: Air Quality	
Amendment 20-18 to INDOT FY 2020-2024 Statewide Transportation Improvement Program	1
Appendix I: Additional Studies	
Marion County Land and Water Conservation Fund (LWCF) County Listing	1



Categorical Exclusion Level Thresholds

	PCE	Level 1	Level 2	Level 3	Level 4 ¹
Section 106	Falls within guidelines of Minor Projects PA	"No Historic Properties Affected"	"No Adverse Effect"	-	"Adverse Effect" Or Historic Bridge involvement ²
Stream Impacts	No construction in waterways or water bodies	< 300 linear feet of stream impacts	≥ 300 linear feet of stream impacts	-	Individual 404 Permit
Wetland Impacts	No adverse impacts to wetlands	< 0.1 acre	-	< 1 acre	≥ 1 acre
Right-of-way ³	Property acquisition for preservation only or none	< 0.5 acre	≥ 0.5 acre	-	-
Relocations	None	-	-	< 5	≥ 5
Threatened/Endangered Species (Species Specific Programmatic for Indiana bat & northern long eared bat)	"No Effect", "Not likely to Adversely Affect" (Without AMMs ⁴ or with AMMs required for all projects ⁵)	"Not likely to Adversely Affect" (With any other AMMs)	-	"Likely to Adversely Affect"	Project does not fall under Species Specific Programmatic
Threatened/Endangered Species (Any other species)	Falls within guidelines of USFWS 2013 Interim Policy	"No Effect", ""Not likely to Adversely Affect"	-	-	"Likely to Adversely Affect"
Environmental Justice	No disproportionately high and adverse impacts	-	-	-	Potential ⁶
Sole Source Aquifer	Detailed Assessment Not Required	-	-	-	Detailed Assessment
Floodplain	No Substantial Impacts	-	-	-	Substantial Impacts
Coastal Zone Consistency National Wild and Scenic River	Consistent Not Present	-	-	-	Not Consistent Present
New Alignment	None	-	-	-	Any
Section 4(f) Impacts	None	-	-	_	Any
Section 6(f) Impacts	None	-	-	-	Any
Added Through Lane	None	-	-	-	Any
Permanent Traffic Alteration	None	=	-	-	Any
Coast Guard Permit	None	=	-	-	Any
Noise Analysis Required	No	=	-	-	Yes
Air Quality Analysis Required	No	-	-	-	Yes ⁷
Approval Level	Concurrence by INDOT District				
District Env. SupervisorEnv. Services Division	Environmental or Environmental	Yes	Yes	Yes Yes	Yes Yes
• FHWA	Services				Yes

¹Coordinate with INDOT Environmental Services. INDOT will then coordinate with the appropriate FHWA Environmental Specialist.

Although the impacts of this project do not meet the Level 1 criteria on this threshold chart, INDOT has determined the project warrants the offering of an opportunity for a public hearing due to changes in through lanes, turn lanes, and traffic movements. It is therefore being documented as a CE-1.

²Any involvement with a bridge processed under the Historic Bridge Programmatic Agreement.

³Permanent and/or temporary right-of-way.

⁴AMMs = Avoidance and Mitigation Measures.

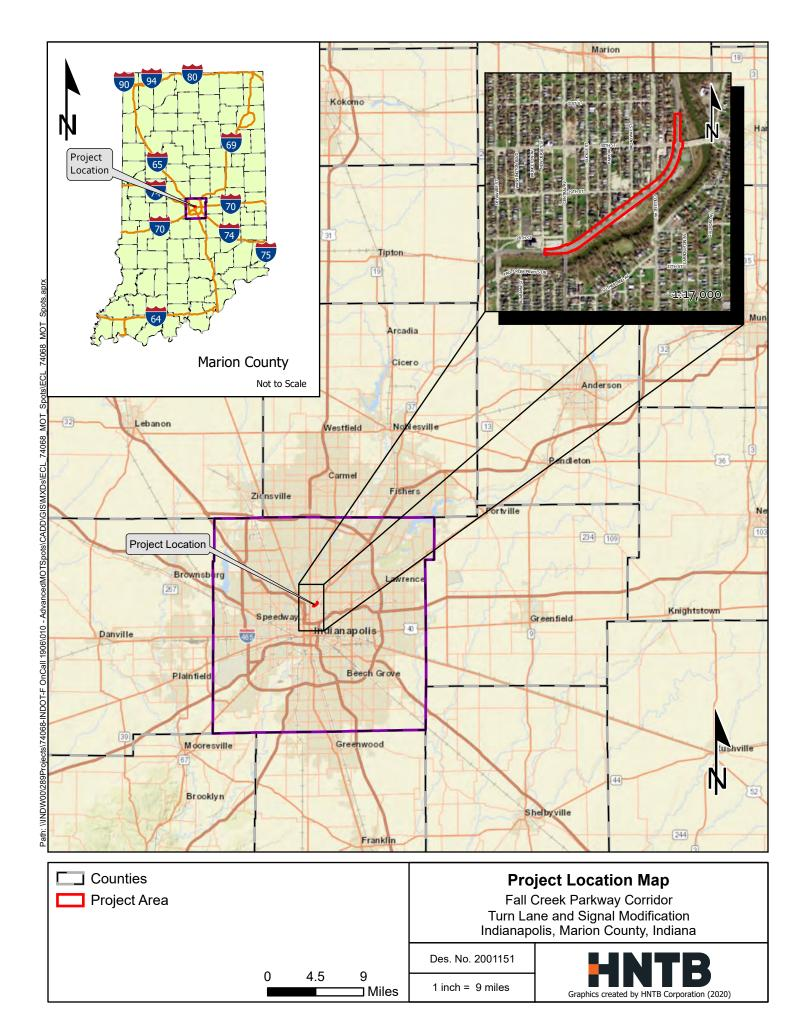
⁵AMMs determined by the IPAC decision key to be needed that are listed in the USFWS *User's Guide for the Range-wide Programmatic Consultation*

for Indiana bat and Northern long-eared bat as "required for all projects". ⁶Potential for causing a disproportionately high and adverse impact.

⁷Hot Spot Analysis and/or MSAT Quantitative Emission Analysis.

^{*}Substantial public or agency controversy may require a higher-level NEPA document.

APPENDIX B: GRAPHICS



Des. No. 2001151 Appendix B, Page 1 of 15





Project Area

Project Aerial Map

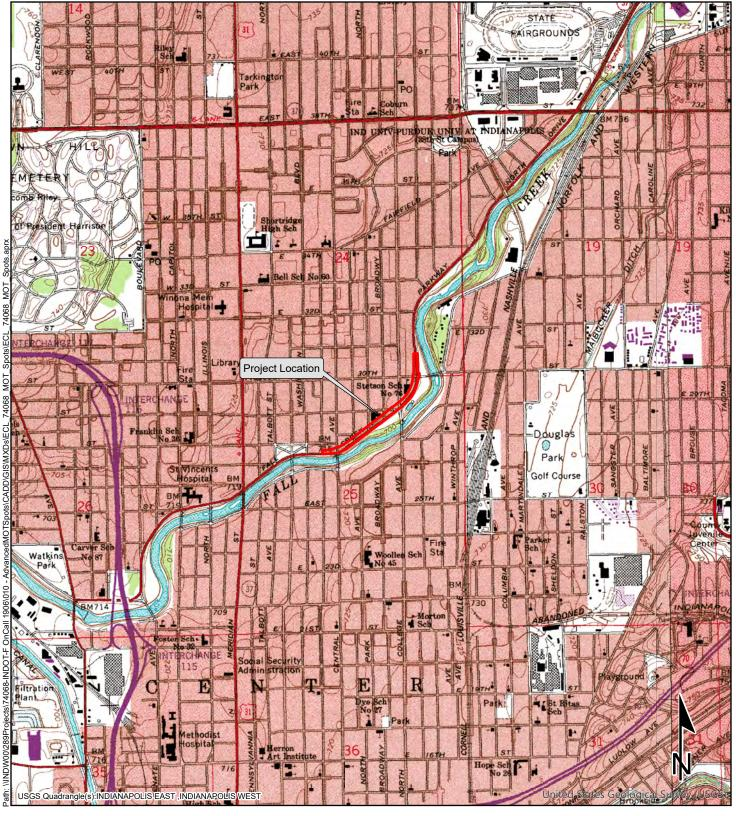
Fall Creek Parkway Corridor Turn Lane and Signal Modification Indianapolis, Marion County, Indiana

Des. No. 2001151

1 inch = 300 ft

Fraphics created by HNTB Corporation (2020)

Des. No. 2001151 Appendix B, Page 2 of 15



Project Area 0 1,000 2,000 Feet

USGS (1:24,000 scale) Topographic Map

Fall Creek Parkway Corridor Turn Lane and Signal Modification Indianapolis, Marion County, Indiana

Des. No. 2001151

1 inch = 2,000 ft



Des. No. 2001151 Appendix B, Page 3 of 15






Photo Location Map

Fall Creek Parkway Corridor Turn Lane and Signal Modification Indianapolis, Marion County, Indiana

Des. No. 2001151

1 inch = 300 ft

Graphics created by HNTB Corporation (2020)

Des. No. 2001151 Appendix B, Page 4 of 15

Marion County Photos Taken 2/18/2020



1. Looking north towards 30th St. along Fall Creek Parkway. Note center left turn lane which will become reversible lane.



2. Looking southwest along Fall Creek Parkway from 30th Street. Note left turn lane which will become reversable lane.

Des. No. 2001151

Appendix B, Page 5 of 15

Marion County Photos Taken 2/18/2020



3. Looking southwest along Fall Creek Parkway from College Avenue. Note left turn lane which will become reversable lane.



4. Looking northeast along Fall Creek Parkway from Central Avenue. Note center turn lane which will become reversable lane

Des. No. 2001151 Appendix B, Page 6 of 15

PROJECT	DESIGNATION
1902693	1902693
CONTRACT	
T-42856	

INDIANA DEPARTMENT OF TRANSPORTATION





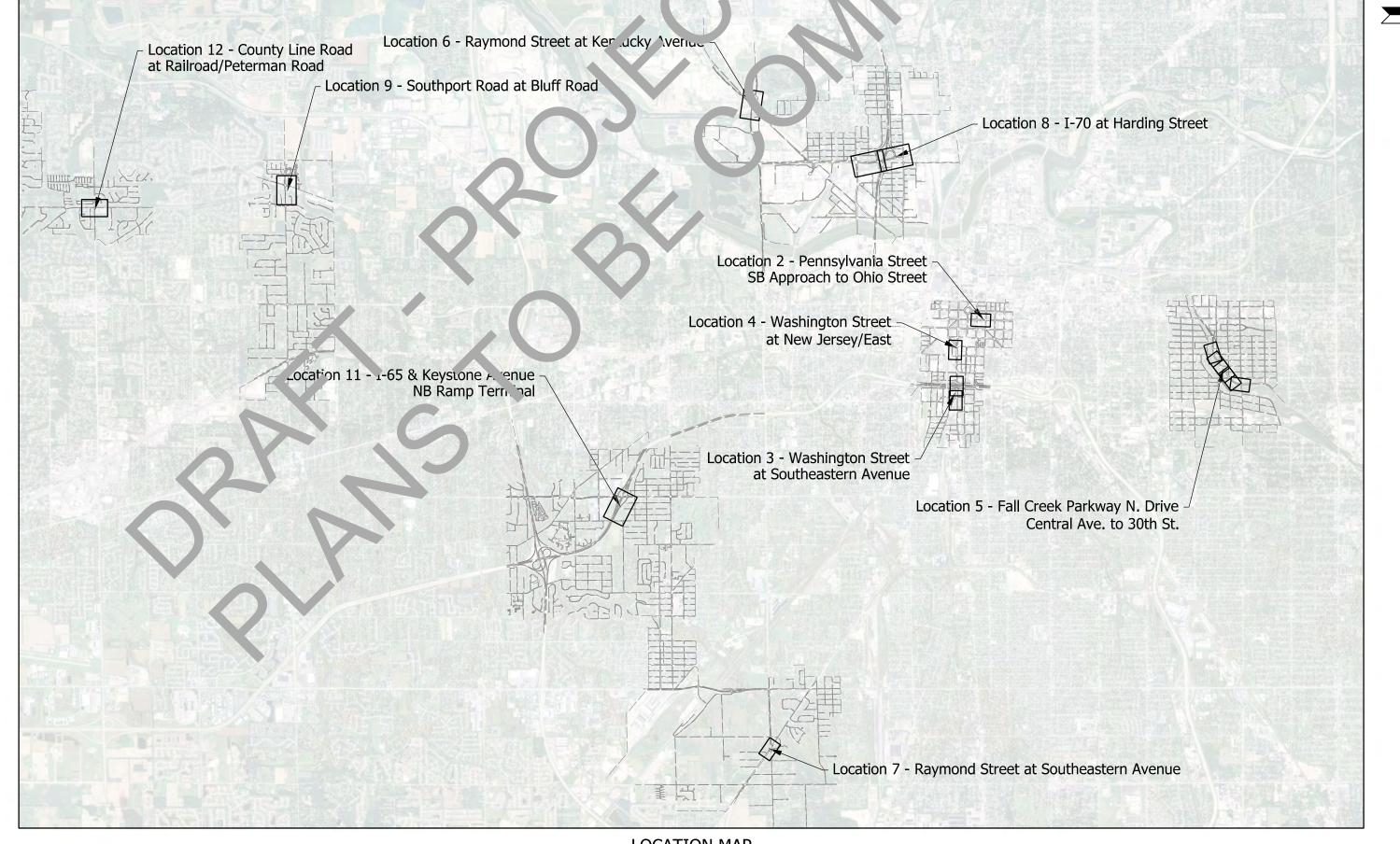
ROAD AND TRAFFIC PLANS ADVANCED M.O.T. SPOT IMPROVEMENTS

PROJECT NO. 1902693 P.E.

PROJECT DESCRIPTION

ITS SIGNAL COMMUNICATIONS UPGRADE AND SPOT LOCATION IMPROVEMENTS. TEN PROJECT LOCATIONS IN THE CITY OF INDIANAPOLIS, MARION COUNTY. PROJECT WILL REPAIR OR UPGRADE VARIOUS TRAFFIC SIGNAL EQUIP. ENT AT EACH LOCATION ALONG WITH LANE ADDITIONS AND UPDATED STGNING AND PAVEMENT MARKINGS.

DESIGNATION	PROJECT LOCATION
LEAD Des. 1902693	PENNSYLVANIA ST. SB TO OHIO ST. (LOCATION 2) WASHINGTON ST. AT NEW JERSEY/EAST (LOCATION 4) RAYMOND ST. AT KENTUCKY AVE. (LOCATION 6) RAYMOND ST. AT SOUTHEASTERN AVE. (LOCATION 7) SOUTHPORT RD. AT BLUFF RD. (LOCATION 9) COUNTY LINE RD. AT RAILROAD RD. (LOCATION 12)
Des. 2001151	FALL CREEK CORRIDOR (LOCATION 5)
Des. 2001152	I-70 & HARDING (LOCATION 8)
Des. 2001132	I-65 & KEYSTONE NB RAMP (LOCATION 11)
Des. 2001153	WASHINGTON ST. AT SOUTHEASTERN AVE. (LOCATION 3)



LOCATION MAP



GROSS LENGTH: N/A

NET LENGTH: N/A

MAX. GRADE: N/A

INDIANA DEPARTMENT OF TRANSPORTATION STANDARD SPECIFICATIONS DATED 2020 TO BE USED WITH THESE PLANS

HNTB INDIANA, INC
THE HNTB COMPANIES
ENGINEERS ARCHITECTS P

111 MONUMENT CIRCLE
SUITE 1200
INDIANAPOLIS, IN 46204



PLANS PREPARED BY:	HNTB INDIANA, INC	PHONE NUMBER
CERTIFIED BY:		DATE
APPROVED FOR LETTING:		
	INDIANA DEPARTMENT OF TRANSPORTATION	DATE

		N/A					
		DESIGNATION					
	3	_					
	SURVEY BOOK	SHEETS COV-C					
	ELECTRONIC	1	of	87			
	CONTRACT	PROJECT					
T-42856 1902693							

UTILITY CONTACTS

FIBER

Intelligent Fiber Network
Shawn Wright
722 N. High School Road
Indianapolis, IN 46124
317-77-7119

swright@intellegentfiber.com

IU Fiber
Philip Nichols
1800 N. Range Road
Bloomington, IN 47408
812-855-3552
pdnichol@indiana.edu

Centurylink Dave Huckfeldt 19675 W. 10 Mile Road Southfield, MI 48075 517-812-2592 dave.huckfeldt@centurylink.com

Crown Castle David Antol 2000 Corporate Dr. Cannonsburg, PA 15317 724-416-2180 fiber.dig@crowncastle.com

TCS Communication Mike Marafine 4355 Lafayette Blvd. Indianapolis, IN 46254 241-597-4716 mike.marafine@tesincllc.com

Zayo Bandwidth Waylon Higgins 9209 Castlegate Dr. Indianapolis, IN 46256 765-341-1199 waylon.higgins@zayo.com

US Signal (RVP Fiber) John Lundell 201 Iona Ave. SW Grand Rapids, MI 49503 616-988-7117 jlundell@ussignal.com

Metronet Lori Kemper 3701 Communications Way Evansville, IN 47715 812-213-1050 lori.kemper@metronetinc.com

Windstream Scott Builta 102 E Shafer St. Forsyth, IL 62535 217-876-7194 donald.builta@windstream.com **TELEPHONE**

AT&T Matt Spindler 240 N Meridian St. Room 1791 Indianapolis, IN 46204 317-265-3050 ms4822@att.net

MCI/Verizon Ron Kocienski 720 W. Henry Street Indianapolis, IN 46225 469-886-4238 investigations@verizon.com

Sprint/Nextel Steven Hughes 11370 Enterprise Park Dr. Sharonville, OH 45241 513-459-5796 steven.hughes@sprint.com

<u>SIGNALS</u>

City of Indianapolis Theresa Mendoza 1200 S. Madison Avenue Suite 200 Indianapolis, IN 46225 317-327-2302 theresa.mendoza@Indy.Gov

<u>CABLE</u>

Comcast

Brighthouse Jason Kirkman 3030 Roosevelt Av. Indianapolis, IN 46218 317-632-9077 jason.kirkman@charter.com

Will Morris 5330 E 65th St. Indianapolis, IN 46220 317-516-2237 william_morris@cable.comcast.com

<u>GAS</u>

Citizens Energy utilitycoordination@citizensenergygroup.com

publicproject@vectren.com

WATER/SEWER

Citizens Energy utilitycoordination@citizensenergygroup.com

City of Greenwood Doug Lindle 367 S. Washington St. Greenwood, IN 46143 317-888-1254 lindled@greenwood.in.gov

Indiana American Water Jared Burnett 135 N. Emerson Ave. Greenwood, IN 46143 317-885-2428 jared.burnett@amwater.com

ELECTRIC

IPL Janet Snodgrass 1230 W. Morris Street Indianapolis, IN 46221 317-261-8617 janet.snodgrass@aes.com

South Central Indiana REMC Kevin Shelley 750 International Dr. Franklin, IN 46131 317-738-7630 shelleyk@jcremc.com GENERAL NOTES

The final cross sections of the grading contract will be the original cross sections of the paving contract. However, partial or complete cross sections shall be taken if necessary to determine the actual excavation quantities.

The paper relocation lines will be cross sectioned by the engineer before construction.

Existing asphalt pavement located outside the constuction limits shall be removed as directed.

All earth shoulders, median areas, cut and fill slopes shall be plain or mulched seeded

except where sodding is specified.

XX All existing storm drainage pipes, inlets, and manholes shall remain unless otherwise noted.

All existing right of way fence shall be removed unless otherwise noted.

All disturbed areas shall be seeded with seed mixture "U" unless otherwise noted.

All slopes are to be repaired with a minimum amount of grading so as not to disturb

** Denotes General Notes Required.

existing vegetation more than necessary.

SHEET NO.

DWG NO.

Indiana 811

TI-00 TITLE SHEET 2 IN-01 INDEX AND GENERAL NOTES PENNSYLVANIA ST. SB TO OHIO ST. (LOCATION 2) MOT-01 MAINTENANCE OF TRAFFIC SPM-01 SIGNING AND PAVEMENT MARKING PLANS TBL-01 SUMMARY TABLE WASHINGTON ST. AT SOUTHEASTERN AVE. (LOCATION 3) TS-01 TYPICAL SECTIONS MOT-02 MAINTENANCE OF TRAFFIC 8 - 9 CD-01 - CD-02 CONSTRUCTION DETAILS 10 SPOT ELEVATION DETAIL ID-01 11 - 12 SPM-02 - SPM-03 SIGNING AND PAVEMENT MARKING PLANS 13 SUMMARY TABLE WASHINGTON ST. AT NEW JERSEY/EAST (LOCATION 4) 14 MOT-03 MAINTENANCE OF TRAFFIC 15 - 16 SG-01 - SG-02 SIGNAL DETAILS 17 CRD-01 **CURB RAMP DETAILS** 18 TBL-03 SUMMARY TABLE FALL CREEK PARKWAY N. DRIVE CENTRAL AVE. TO 30TH ST. (LOCATION 5) 19 MOT-04 MAINTENANCE OF TRAFFIC 20 - 24 SPM-04 - SPM-08 SIGNING AND PAVEMENT MARKING PLANS 25 TBL-04 SUMMARY TABLE RAYMOND ST. AT KENTUCKY AVE. (LOCATION 6) MAINTENANCE OF TRAFFIC 26 MOT-05 27 SG-03 SIGNAL DETAILS 28 **SUMMARY TABLE** TBL-05 RAYMOND ST. AT SOUTHEASTERN AVE. (LOCATION 7) 29 MOT-06 MAINTENANCE OF TRAFFIC 30 ID-02 SPOT ELEVATION DETAIL SPM-01 31 SIGNING AND PAVEMENT MARKING PLANS 32 TBL-06 SUMMARY TABLE I-70 & HARDING (LOCATION 8) 33 - 37 TS-02 - TS-06 TYPICAL CROSS SECTIONS MOT-07 - MOT-10 | 38 - 41 MAINTENANCE OF TRAFFIC 42 - 43 CD-01 - CD-02 CONSTRUCTION DETAILS 44 - 45 ID-03 - ID-04 SPOT ELEVATION AND INTERSECTION DETAIL 46 - 47 SPM-10 - SPM-11 SIGNING AND PAVEMENT MARKING PLANS 48 - 49 SG-04 - SG-05 SIGNAL DETAILS 50 TBL-07 SUMMARY TABLE 51 - 63 XS-01 - XS-13 ROADWAY CROSS SECTIONS SOUTHPORT RD. AT BLUFF RD. (LOCATION 9) 64 MOT-11 MAINTENANCE OF TRAFFIC 65 SIGNAL DETAILS SG-06 66 SUMMARY TABLE I-65 & KEYSTONE NB RAMP (LOCATION 11) 67 - 68 TS-07 - TS-08 TYPICAL CROSS SECTIONS 69 - 70 MOT-12 - MOT-13 | MAINTENANCE OF TRAFFIC ROADWAY PLAN 72 SED-01 SUPERELEVATION DIAGRAM 73 - 74 CD-03 - CD-04 CONSTRUCTION DETAILS SPOT ELEVATION AND INTERSECTION DETAIL 75 76 CURB RAMP DETAILS CRD-03 77 SESC-01 EROSION CONTROL DETAIL 78 SPM-12 SIGNING AND PAVEMENT MARKING PLANS 79 SUMMARY TABLE TBL-09 80 - 84 XS-14 - XS-17 | ROADWAY CROSS SECTIONS COUNTY LINE RD. AT RAILROAD RD. (LOCATION 12) 85 MOT-14 MAINTENANCE OF TRAFFIC 86 SIGNAL DETAILS

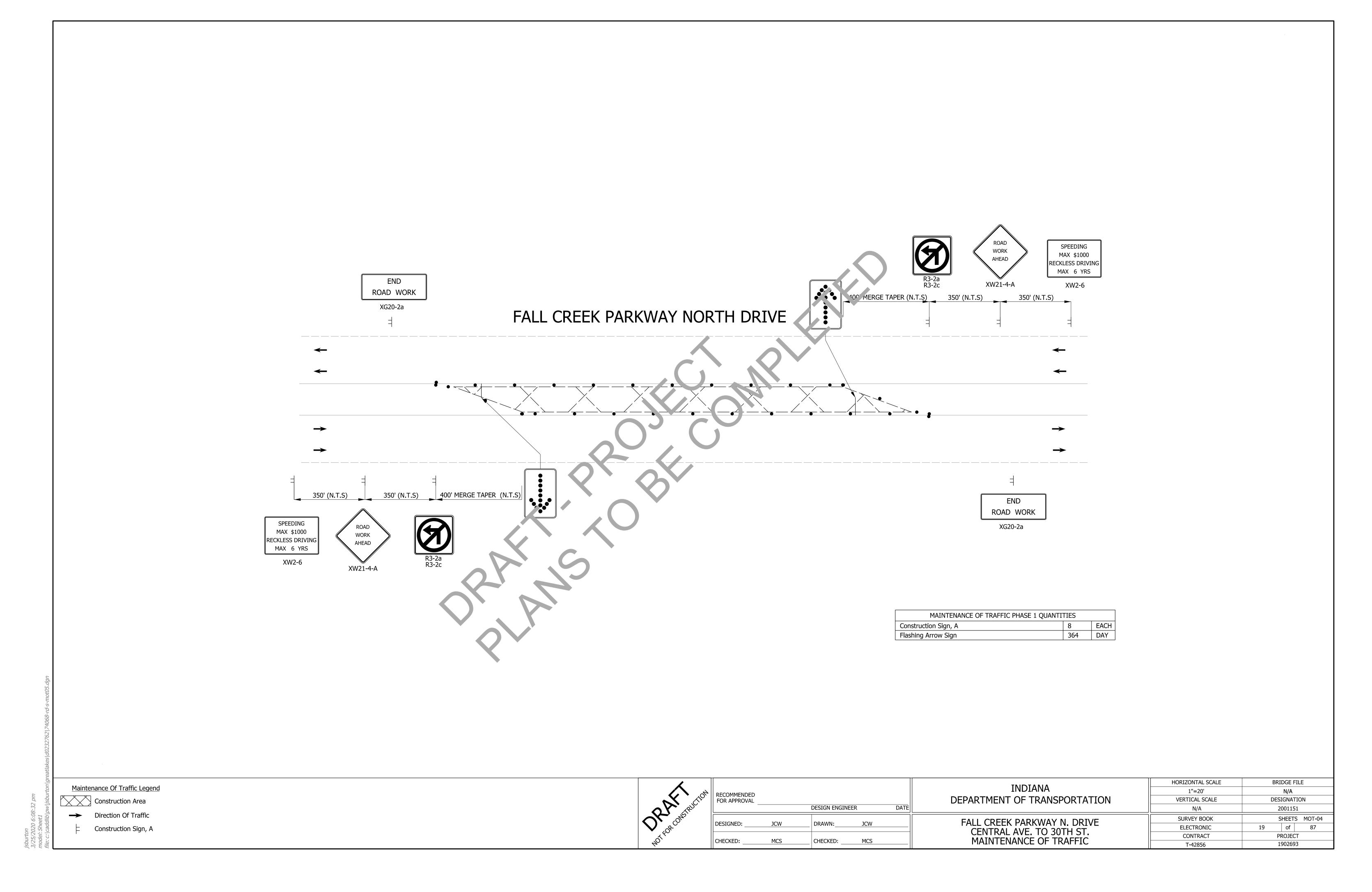
SHEET INDEX

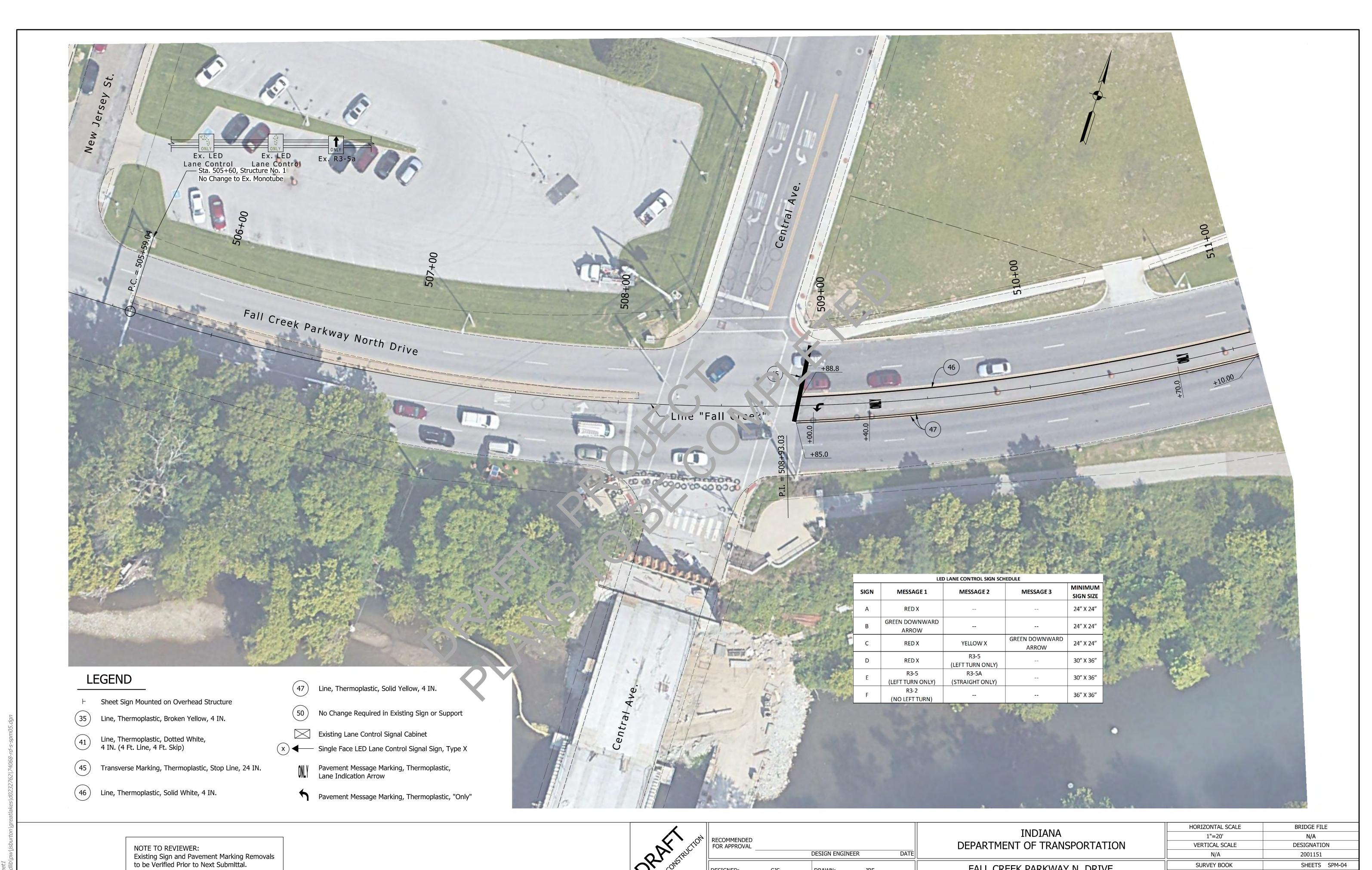
DESIGNATION

															8/ TE	BL-10 SUMMAR	Y TABLE			
Location	on 2	3	3	4	4	4		6	6	7	7	8	8	8	9	9	11	11	12	12
TRAFFIC DATA	Pennsylvania	Washington	Southeastern	Washington	New Jersey	East	fall Criek	Raymond	Kentucky	Daymond Ct	Southeastern	Harding	I-70 EB	I-70 WB	Southport	Bluff	Keystone	I-65 NB	County Line	Railroad
TRAFFIC DATE	St.	St.	Ave	St.	St.	St.	ar! way	St.	Ave.	Raymond St.	Ave.	St.	Ramps	Ramps	Rd.	Rd.	Ave.	Ramps	Rd.	Rd.
AADT (2019	9) 13,300	31,500	11,400	23,700	3,800	12,200	32, ~00	18,900	13,300	13,500	15,400	20,200	11,300	11,700	15,200	13,000	24,600	8,800	13,200	5,500
AADT (2040) 14,800	35,000	12,700	26,300	4,200	13,500	36,100	21,000	14,800	15,000	17,100	22,400	12,500	13,000	16,900	14,400	27,300	9,800	14,700	6,100
DHV (2040	1,470	2,870	1,070	2,590	470	1,360	3,500	2,520	1,420	1,420	1,560	1,960	1,430	990	1,400	1,270	2,020	1,260	960	590
DIRECTIONAL DISTRIBUTION	N 100%	65%	64%	81%	100%	100%	78%	58%	58%	56%	62%	64%	75%	57%	58%	70%	59%	100%	72%	53%
TRUCKS, % AADT	2.4%	4.4%	5.1%	3.1%	2.8%	2.9%	1.3%	16.7%	20.7%	6.8%	6.5%	10.8%	11.4%	12.5%	2.1%	1.7%	2.6%	3.6%	1.5%	0.8%
TRUCKS, % DHV	1.3%	1.9%	1.7%	1.4%	0.7%	1.3%	1.2%	8.4%	7.6%	4.0%	3.4%	8.2%	7.4%	6.7%	1.1%	0.8%	1.9%	1.9%	1.5%	0.9%
DESIGN DATA																				
DESIGN SPEED	25 MPH	35 MPH	35 MPH	25 MPH	25 MPH	25 MPH	35 MPH	45 MPH	35 MPH	40 MPH	40 MPH	40 MPH	30 MPH	30 MPH	40 MPH	45 MPH	40 MPH	35 MPH	40 MPH	35 MPH
PROJECT DESIGN CRITERIA	3R	3R	3R	3R	3R	3R	3R	3R	3R	3R	3R	3R	3R	3R	3R	3R	3R	3R	3R	3R
FUNCTIONAL CLASSIFICATION	ONARTERIAL	ARTERIAL	ARTERIAL	ARTERIAL	ARTERIAL	ARTERIAL	ARTERIAL	ARTERIAL	ARTERIAL	ARTERIAL	ARTERIAL	ARTERIAL	INTERSTATE RAMP	INTERSTATE RAMP	ARTERIAL	ARTERIAL	ARTERIAL	INTERSTATE RAME	ARTERIAL	COLLECTOR
RURAL/URBAN	URBAN (Built Up)	URBAN (Built Up)	URBAN (Built Up)	URBAN (Built Up)	URBAN (Built Up) URBAN (Built Up)	URBAN (Built Up)	URBAN (Built Up)	URBAN (Built Up)	URBAN (Intermediate)	URBAN (Intermediate)	URBAN (Intermediate) URBAN	URBAN	URBAN (Suburba	n) URBAN (Suburban)	URBAN (Intermediate)	URBAN	URBAN (Suburban)	URBAN (Suburban)
TERRAIN	LEVEL	LEVEL	LEVEL	LEVEL	LEVEL	LEVEL	LEVEL	LEVEL	LEVEL	LEVEL	LEVEL	LEVEL	LEVEL	LEVEL	LEVEL	LEVEL	LEVEL	LEVEL	LEVEL	LEVEL
ACCESS CONTROL	NONE	NONE	NONE	NONE	NONE	NONE	NONE	NONE	NONE	NONE	NONE	PARTIAI	FULL	FULL	NONE	NONE	PARTIAI	FULL	NONE	NONE

	INONE		PARHAL	FULL	FULL	INONE	INONE	IPAKHAL	JFULL	NONE		NONE	
						TA	LIDTANIA		HORIZONTA	L SCALE	B	RIDGE FI	LE
	RECOMMENDED FOR APPROVAL				INDIANA DEPARTMENT OF TRANSPORTATION			N/A		N/A			
								VERTICAL	SCALE	DESIGNATION			
		DESIGN ENGINEER DATE						N/A		1902693			
	DESIGNED:	JSB D	DD AVA/AL-	ICD	INDEX AND GENERAL NOTES	SURVEY E	SOOK	SHEETS IND-0					
			DRAWN:	JSB		ELECTRO	NIC	2	of	87			
	CHECKED:	MDC	CLIECKED	MDC	INDEX AND GENERAL NOTES			CONTRA	4CT		•		
		MDC	CHECKED:	MDC					T-428	56		1902693	

3/25/2020 6:42:26 pm model: Sheet1





DESIGNED:

CHECKED:

CHECKED: CJS

Des. No. 2001151

SHEETS SPM-04

of

PROJECT

1902693

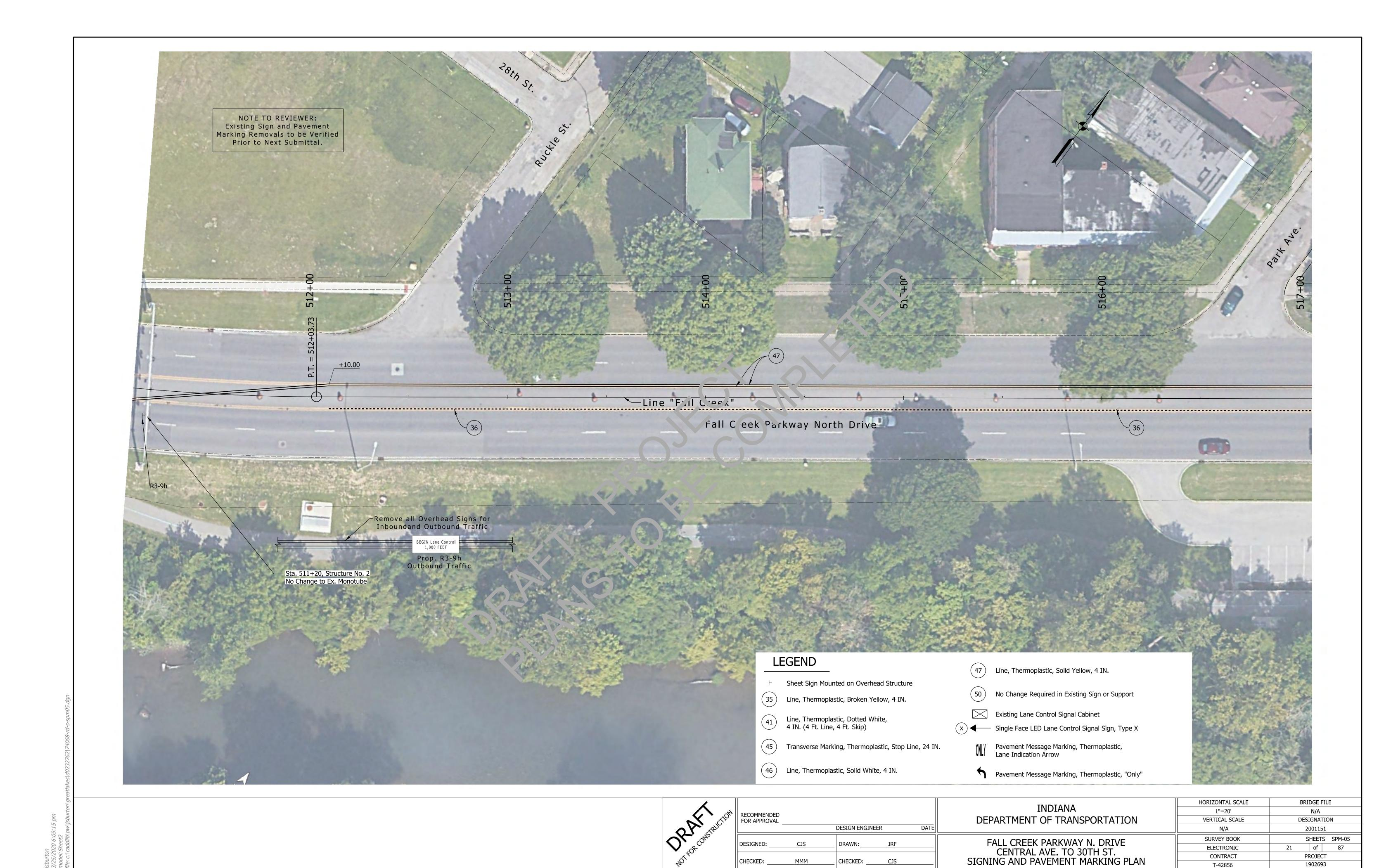
SURVEY BOOK

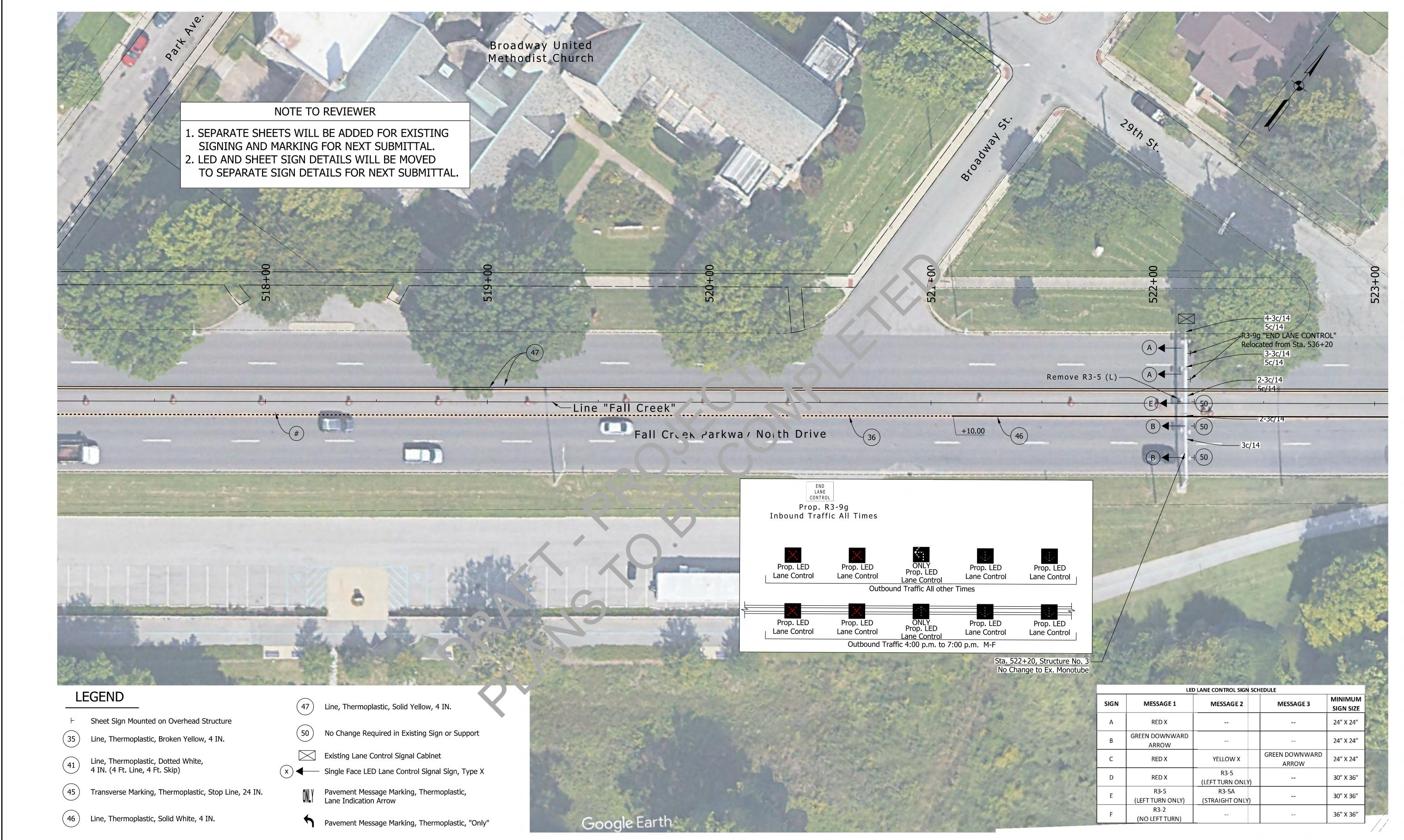
ELECTRONIC

CONTRACT

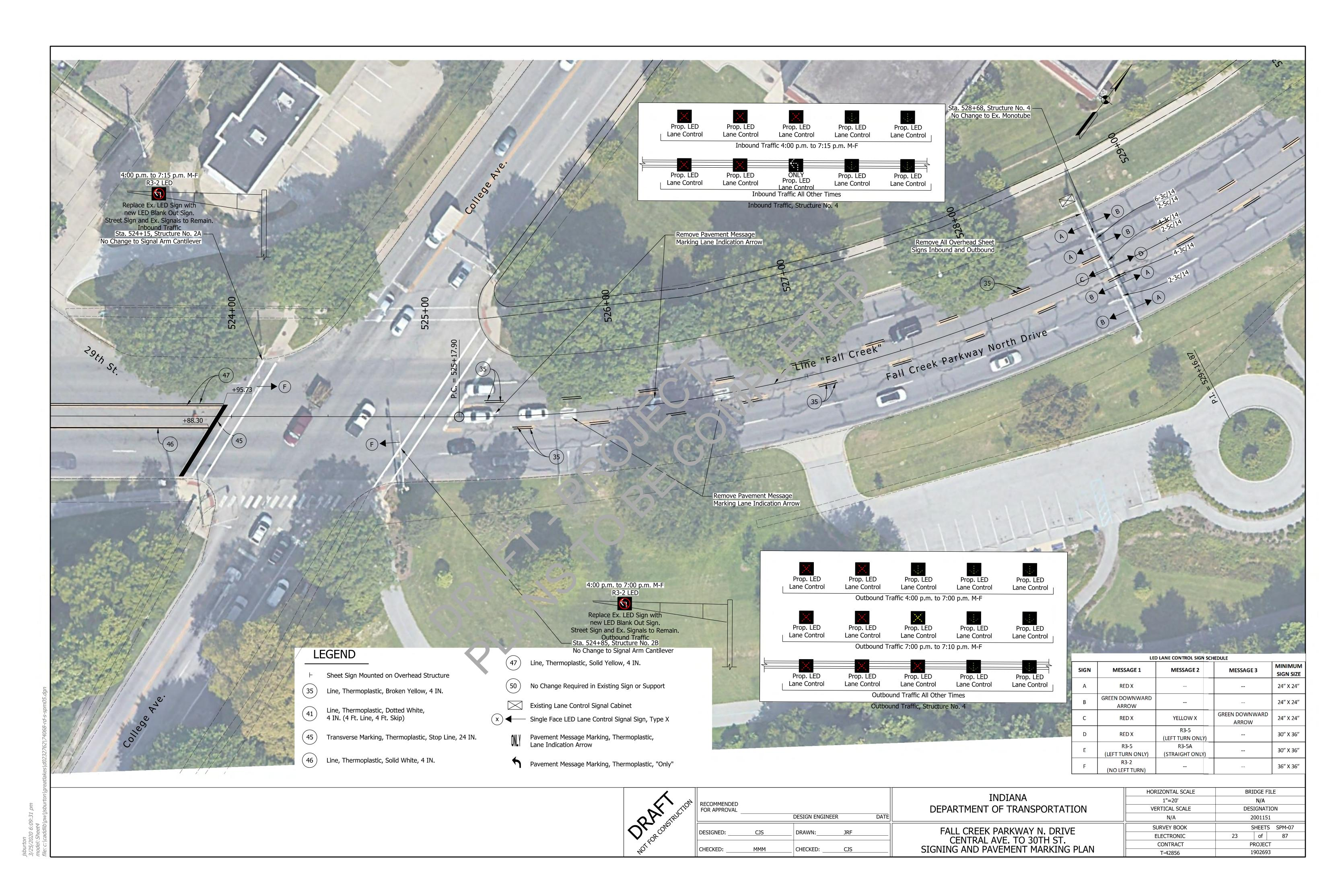
T-42856

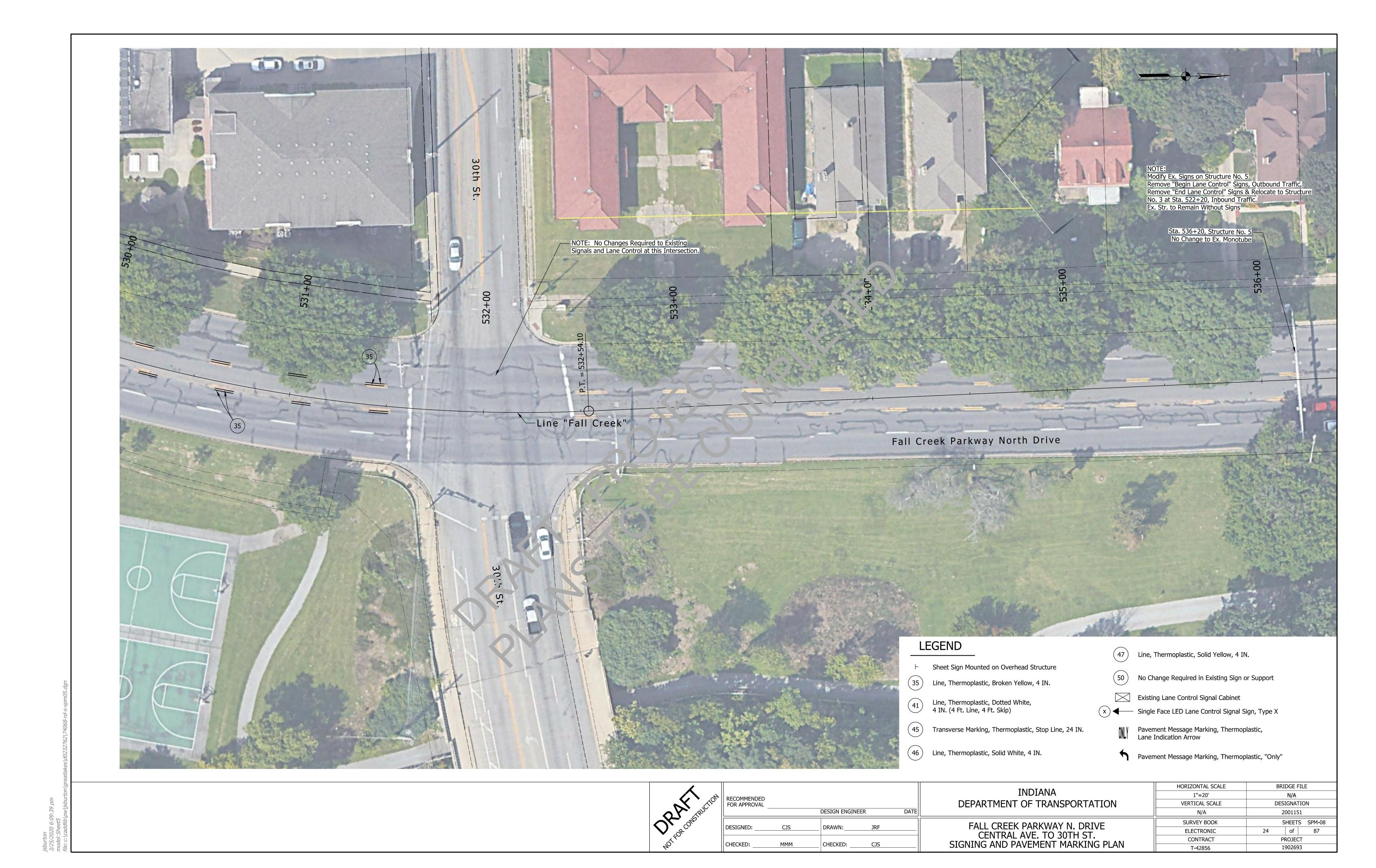
FALL CREEK PARKWAY N. DRIVE CENTRAL AVE. TO 30TH ST. SIGNING AND PAVEMENT MARKING PLAN





					_					
40						TAIDTANIA	HORIZONTAL SCALE	BRIDGE FILE		
	RECOMMENDED					INDIANA	1"=20'	N/A		
TION	FOR APPROVAL					DEPARTMENT OF TRANSPORTATION	VERTICAL SCALE	DESIGNATION		
<u>S</u>		DESIGN ENGINEER DATE			DATE		N/A	2001151		
	DESIGNED:	CJS	DRAWN:	10.5		FALL CREEK PARKWAY N. DRIVE CENTRAL AVE. TO 30TH ST. SIGNING AND PAVEMENT MARKING PLAN	SURVEY BOOK		SHEETS	SPM-06
				JRF	JKF		ELECTRONIC	22	of	87
	CHECKED:	МММ	M CHECKED: CJS	616	CJS		CONTRACT	PROJECT		Г
				CJS			T-42856	1902693		







ORAK CONSTRUCTION

Cilon						TAIDTANIA	HORIZONTAL SCALE	BRIDGE FILE		
	 RECOMMENDED					INDIANA	N/A	N/A		
	FOR APPROVAL					DEPARTMENT OF TRANSPORTATION	VERTICAL SCALE	DESIGNATION		
			DESIGN ENGINEER		DATE		N/A	2001151		
	DESIGNED:	JCW	DRAWN: J	7014	JCW	SUMMARY TABLE	SURVEY BOOK		TBL-04	
				JCW			ELECTRONIC	25	of	87
	CHECKED:	MCC	CHECKED	IECKED: MCS			CONTRACT	PROJECT		
		MCS	CHECKED:				T-42856		1902693	

APPENDIX C: EARLY COORDINATION

111 Monument Circle Suite 1200 Indianapolis, IN 46204-5178 Telephone (317) 636-4682 Facsimile (317) 917-5211 www.hntb.com

February 25, 2020

Joe Hogsett Mayor City of Indianapolis 200 East Washington Street 2501 Indianapolis, IN 46204

Sample Early Coordination Letter

Re: Early Coordination Letter

Lead Des. No. 1902693

Multiple Projects - Transportation Efficiency

Indianapolis, Marion County, Indiana

Dear Mr. Hogsett:

The Indiana Department of Transportation (INDOT) and Federal Highway Administration (FHWA) intend to proceed with multiple projects related to increasing the efficiency of the roadway system within Indianapolis. These include the addition of turn lanes, changes to or loss of turn lanes, and traffic signal maintenance and modernization in Indianapolis, Marion County, Indiana. This letter is part of the early coordination phase of the environmental review process. We request comments from you within your area of expertise regarding any potential environmental or community effects associated with these proposed projects. Please use the above designation number and description in your reply. We will incorporate your comments into a study of the project's environmental effects.

This early coordination includes multiple projects which will alter turn lanes and traffic signals within Marion County that currently do not function to their maximum efficiency. The modernization and maintenance of these locations within Marion County is proposed as one project group which will allow the local roadway system to operate at optimal efficiency. This project group is scheduled for letting in May 2020 and construction completed by spring of 2021 in order to accommodate planned 2021 to 2022 construction projects proposed in Marion County by INDOT, Indianapolis Department of Public Works (DPW), IndyGo, and multiple utility companies. It is anticipated these projects will be documented under multiple environmental documents. These projects include the following:

Washington Street at Southeastern Avenue

INDOT and FHWA intend to proceed with a project involving Washington Street at Southeastern Avenue in Marion County. More specifically, the project is located in Sections 1 and 12, Township 15 North, Range 3 East in Center Township, Indianapolis, Indiana. The intent of this project is to provide additional storage for westbound Washington Street to southbound I-65/I-70 queued vehicles. Currently queued vehicles block the west bound through lanes of Washington Street. Additional lanes for storage of queued traffic are currently striped with a raised median island as both the east and west bound left lanes on Washington Street at Southeastern Avenue.

The project proposes to restrict turn movements at the intersection of Washington Street and Southeastern Avenue with restriping, removal of the raised median island, and traffic signal head modifications. The left turn lanes will be converted to through lanes at this intersection allowing traffic to flow more smoothly east-west through the intersection. It is anticipated that left turn movements from Washington Street will be eliminated.

Fall Creek Parkway Corridor

Des. No. 2001151 Appendix C, Page 1 of 44

INDOT and FHWA intend to proceed with a project involving East Fall Creek Parkway North Drive between Central Avenue and East 30th Street in Marion County. More specifically, the project is located in Sections 24 and 25, Township 16 North, Range 3 East in Center Township, Indianapolis, Indiana. The intent of this project is to increase the through traffic capacity of Fall Creek Parkway during the PM peak hours. Currently, the center lane is a dedicated turn lane.

The project proposes to restore the reversible center through lane on East Fall Creek Parkway North Drive between Central Avenue and 30th Street, which had been converted to a left turn lane during prior construction. A reversible lane is a lane in which traffic may travel in either direction and is controlled by lane control structures. Restoration of this lane will require upgrading of pavement markings, traffic signals, and signage between Central Avenue and 30th Street and restriction of left turn movements from Fall Creek Parkway to College Avenue during weekday evening peak hours.

• I-70 at Harding Street

INDOT and FHWA intend to proceed with a project involving Harding Street at I-70 in Marion County, Indiana. More specifically, the project is located in Section 10, Township 15 North, Range 3 East in Center Township, Indianapolis, Indiana. The intent of this project is to provide turn lanes proportional to the traffic volumes on the roadway and reduce queuing at the turn lanes. Currently the left turn volumes are a predominant traffic movement with only one left turn lane present to either east or west bound I-70.

The project proposes to create dual northbound left turn lanes from Harding Street to the eastbound and westbound I-70 entrance ramps and lengthen the southbound right turn lane from Harding Street to the westbound I-70 entrance ramp. The project will include modifications to the median, pavement markings, signage, and traffic signals.

• I-65 & Keystone Northbound Ramp Terminal

INDOT and FHWA intend to proceed with a project involving I-65 and Keystone Street in Marion County. More specifically, the project is located in Sections 29 and 30, Township 15 North, Range 4 East in the Perry Township, Indianapolis, Indiana. The intent of the project is to provide more time for through traffic at Keystone Avenue and reduce the time for northbound I-65 to southbound Keystone Avenue turning movements.

The project proposes to add a second left turn lane from the northbound I-65 exit ramp to southbound Keystone Avenue. This will allow a greater volume of traffic to move through the intersection in the same amount of time.

All work for each project will take place within existing City of Indianapolis or INDOT right-of-way and in previously disturbed soils. No streams or waterways are present within the project areas. No tree clearing is anticipated. The project does not involve permanent lighting alternations.

The maintenance of traffic (MOT) plan for these projects will be accomplished using INDOT standard drawings for MOT procedures and standard intersection traffic control as shown in the Manual on Uniform Traffic Control Devices (MUTCD). When work is occurring, traffic signals may switch over to four-way flashers or be temporarily shut down with appropriate signage and traffic control utilized in place of the signal. The addition of or restriping of turn lanes may require temporary lane closures. Specifications will be in place limiting the time of day that work can be completed. Localized temporary closures will be completed using flaggers, etc., as needed.

Des. No. 2001151 Appendix C, Page 2 of 44

These projects qualify for the application of the United States Fish and Wildlife Service (USFWS) range-wide programmatic informal consultation for the Indiana bat and northern long-eared bat. The USFWS Information, Planning, and Consultation System (IPaC) will be utilized to determine the project's potential to affect the Indiana bat and northern long-eared bat. A review of the USFWS database did not indicate the presence of endangered bat species in or within 0.5 mile of the project area.

Comments Request: You are asked to review this information and provide any comments you may have relative to the anticipated effects of these projects on areas which you have jurisdiction or special expertise. Please send your comments to Christine Meador, of HNTB Corporation, at cmeador@hntb.com or 317-917-5338. Should we not receive your response within thirty (30) calendar days from the date of this letter, it will be assumed that your agency feels that there will be no adverse effects incurred as a result of the proposed projects. However, should you find that an extension to the response time is necessary; a reasonable amount may be granted upon request.

If you have any questions regarding this matter, please feel free to contact Christine Meador, HNTB, cmeador@hntb.com or 317-917-5338, or Kyanna Moon, INDOT Project Manager, at KMoon1@indot.in.gov or 812-203-2009. Thank you in advance for your input.

For reference to attachments see

Appendix B. Attachments have been

removed here to avoid duplication.

Sincerely,

HNTB Indiana, Inc.

Christine Meador

Science Project Manager

Christa of Meeda

Attachments: Figure 1: Project Location Maps

Figure 2: Project Area Aerials

Figure 3: USGS 7.5 Minute Topographic Quad Maps

Photo Location Map and Photographs

Cc: Kyanna Moon, INDOT Project Manager

Jen Goins, HNTB

Debra Jenkins, Marion County Surveyor

Joseph O'Connor, Marion County Board of Commissioners

City of Indianapolis Department of Metropolitan Development

Kerry Forestal, Marion County Sheriff

Ernest Malone, Indianapolis Fire Department

Anna Gremling, Indianapolis Metropolitan Planning Organization

Virgil Hartley, Marion County MS4 Coordinator

Dan Parker, Indiana Department of Public Works

Dennis Peters, Marion County Emergency Services

Rickie Clark, Manager of Public Hearings

Jennie Curry, INDOT Greenfield District

Christie Stanifer, Indiana Department of Natural Resources

Julian Courtade, Indiana Department of Transportation, Office of Aviation

Robert Dirks, Federal Highway Administration

Robin McWilliams-Munson, US Fish and Wildlife Service

Ron Bales, INDOT Central Office

Keith Berlen, Sr. Director of Operation and Public Safety, Downtown Heliport

Des. No. 2001151 Appendix C, Page 3 of 44

Matt Lewis, Director of Airport Operations and Maintenance, Downtown Heliport Bryan Moll, Director of Construction, Indiana University Health City County Council
Joe Hogsett, Mayor City of Indianapolis
Bryan Roach, Indianapolis Metropolitan Police Department
Ericka Miller, Indianapolis Department of Public Works - Chief Engineer
Aleesia Johnson, Indianapolis Public Schools
Inez Evans, IndyGo
Indiana Geological Survey, via webform
Indiana Department of Environmental Management, via web form

Emailed to Indianapolis MS4 Coordinator on February 28, 2020

Emailed to Indianapolis Floodplain Administrator on March 24, 2020

Emailed to Broadway United Methodist Church on March 26, 2020

Emailed to the Indianapolis Historic Preservation Commission on

March 27, 2020

Des. No. 2001151 Appendix C, Page 4 of 44



The HNTB Companies

Infrastructure Solutions

111 Monument Circle

Telephone (317) 636-4682

Suite 1200

Facsimile (317) 917-5211

Indianapolis, IN 46204-5178

www.hntb.com

February 28, 2020

Sample Utility Coordination Letter

Citizens Energy Group 2150 Dr. Martin Luther King Jr. St. Indianapolis, IN 46202

Subject: Initial Notice of Proposed Improvement Project Des. No. 1902693

Our firm has been assigned the task of utility coordination for the project referenced above by the Indiana Department of Transportation. In accordance with 105 IAC 13-3-1(c), this letter serves as your initial notice of the proposed improvement project Des. No. 1902693 on various intersections in Marion County, Indiana.

In accordance with 105 IAC 13-3-1(c), the following information is provided. The dates listed in items (4) and (5) below are the currently scheduled dates.

(1) Name or route number: Varies(2) Geographical limits: Varies

(3) General description of work: Miscellaneous Intersection Improvements

(4) Date approved work plan will 3/29/20

be needed:

(5) Ready for contracts date: 4/29/20

(6) Name of designer and Contact utility coordinator listed below

contact information:

(7) Major or minor project: Minor

In accordance with 105 IAC 13-3-1(d), within 30 days after receiving the initial notice, the utility shall respond in writing with a:

- (1) Description of the type and location of its facilities within the geographical limits of the proposed improvement project; or
- (2) If the utility has determined to the best of their abilities that they do not have facilities within the geographical limits of the improvement project; complete, sign, and return Page 1of the attached Work Plan.

Additionally, please provide us the name, telephone number, postal address and email address of the person selected as your designated contact for this project to expedite future communications. We will contact Indiana 811 and request locates for this project prior to our survey. If you would prefer to provide us location information by some other means please contact this office to discuss.

Please send your response to Julian Hayes, PE, HNTB Indiana, 111 Monument Circle, Indianapolis, IN

46204, telephone: 317-917-5224 jkhayes@hntb.com. Letter sent to the following utilities

Sincerely,

Julian Hayes, PE

Julian Houses

AT&T Brighthouse
Citizens Energy Group Comcast
Crown Castle IPL
Centurylink MCI

TCS Zayo Bandwidth

Intellegent Fiber Network IU Fiber
RVP Fiber City of Indy

Metro Fibernet City of Greenwood

Indiana American Water Vectren
South Central Indiana REMC Sprint/Nextel

Windstream

Appendix C, Page 5 of 44

From: Courtade, Julian
To: Christine Meador

Subject: RE: Early Coordination Letter - Lead Des. No. 1902693

Date: Wednesday, February 26, 2020 7:57:14 AM

Attachments: <u>image001.png</u>

image002.png image019.png image010.png image011.png image012.png image014.png image015.png image016.png image017.png

Christine -

I reviewed the Early Coordination Letters and found no issues with surrounding airspace or airports. This is due to all the projects meeting the required glideslope requirements to the nearest public-use facility. Please let me know if you have any questions!

Thanks,

Julian L. Courtade

Chief Airport Inspector INDOT, Office of Aviation IGCN Room N955 100 North Senate Avenue Indianapolis, IN 46204 **Office:** (317) 232-1477

Email: jcourtade@indot.in.gov



From: Christine Meador < CMeador@HNTB.com>

Sent: Tuesday, February 25, 2020 5:43 PM **To:** Courtade, Julian <JCourtade@indot.IN.gov>

Subject: Early Coordination Letter - Lead Des. No. 1902693

**** This is an EXTERNAL email. Exercise caution. DO NOT open attachments or click links from unknown senders or unexpected email. ****

The Indiana Department of Transportation (INDOT) and Federal Highway Administration (FHWA) intend to proceed with multiple projects related to increasing the efficiency of the roadway system within Indianapolis. These include the addition of turn lanes, changes to or loss of turn lanes, and traffic signal maintenance and modernization in

Des. No. 2001151 Appendix C, Page 6 of 44

 From:
 Christine Meador

 To:
 "Gremling, Anna M."

 Cc:
 Cunningham, Steve

Subject: RE: Early Coordination Letter - Lead Des. No. 1902693

Date: Wednesday, February 26, 2020 8:51:00 AM

Attachments: <u>image002.png</u>

image003.png image004.png image005.png

We have coordinated and INDOT is in the process of getting them amended into the TIP. We have a multiple projects that include maintenance or simple upgrades that will hopefully help avoid a MOT traffic catastrophe in the future. All of them are a bit behind in the traditional project planning sequence of events so are all being amended into the TIP a bit late.

Thanks

Chris

Christine Meador

Senior Project Manager Environmental Planning

Cell (317) 459-3629 Direct (317) 917-5338 Email: cmeador@hntb.com

From: Gremling, Anna M. <Anna.Gremling@IndyMPO.org>

Sent: Wednesday, February 26, 2020 8:39 AM **To:** Christine Meador < CMeador@HNTB.com>

Cc: Cunningham, Steve <Steve.Cunningham@IndyMPO.org> **Subject:** RE: Early Coordination Letter - Lead Des. No. 1902693

Chris,

Have you coordinated with DPW on this? None of these projects appear to be in our TIP.

From: Christine Meador < CMeador@HNTB.com>

Sent: Tuesday, February 25, 2020 5:53 PM

To: Gremling, Anna M. < <u>Anna.Gremling@IndyMPO.org</u>> **Subject:** Early Coordination Letter - Lead Des. No. 1902693

CAUTION: This email originated from outside of the organization and contains an attachment. Unless you recognize the sender and know the contents are safe, do not open the attachment.

The Indiana Department of Transportation (INDOT) and Federal Highway Administration (FHWA) intend to proceed with multiple projects related to increasing the efficiency of the roadway system within Indianapolis. These include the addition of turn lanes, changes to or loss of turn lanes, and traffic signal maintenance and modernization in Indianapolis, Marion County, Indiana. This letter is part of the early coordination phase of the environmental review process. We request comments from you within your area of expertise regarding any potential environmental or community effects associated with these proposed projects. **Please use the above designation number and description in your reply.** We will incorporate your comments into a study of the project's environmental effects.

Des. No. 2001151 Appendix C, Page 7 of 44

From: <u>Catlin, Bryan F.</u>
To: <u>Christine Meador</u>

Cc: <u>Jenkins, Debra S.</u>; <u>Lindo, Joshua</u>; <u>Wilburn, James L.</u>

Subject: Lead Des. No. 1902693, Multiple Projects – Transportation Efficiency, Indianapolis, Marion County, Indiana

Date: Monday, March 2, 2020 9:10:52 AM

Dear Ms. Meador:

The Marion County Surveyor's Office does not have any section corner monuments within the limits of the following four project areas:

Washington Street at Southeastern Avenue Fall Creek Parkway Corridor I-70 at Harding Street I-65 & Keystone Northbound Ramp Terminal.

If we were notified under an assumption that our office is responsible for legal drains, we are not. Since Marion County was reorganized under Unigov, the responsibilities for legal drains the Marion County Surveyor's Office once had are now part of the responsibilities of the Indianapolis Department of Public Works. This was apparently included in the Unigov enabling legislation so there would only be one agency responsible for county wide drainage. Any drainage questions should be directed to DPW.

Please feel free to contact me if you have any further questions,

Bryan F. Catlin, PS

Technical Supervisor
Marion County Surveyor's Office
City-County Building
200 East Washington St. Suite 742
Indianapolis, Indiana 46204-3327
Office (317) 327-4150
Fax (317) 327-4146
Bryan.Catlin@indy.gov

Des. No. 2001151 Appendix C, Page 8 of 44



Indianapolis Public Transportation Corporation 1501 W. Washington Street Indianapolis, IN 46222 317.635.3344 www.IndyGo.net @IndyGoBus

March 17, 2020

Christine Meador
Science Project Manager
HNTB
111 Monument Circle, Suite 1200
Indianapolis, IN 46204

Via: cmeador@hntb.com

Re: Early Coordination Letter (Lead Designation Number 1902693) - IndyGo Response

Dear Ms. Meador and the HNTB project team,

Indianapolis Public Transportation Corporation (IndyGo) thanks you for the opportunity to review and provide comments on the proposed transportation efficiency projects in Marion County as part of project designation number 1902693. As the public transportation provider for Marion County, IndyGo always appreciates being engaged in these projects to ensure that the proposed roadway changes do not negatively impact the services that we provide to our customers.

After reviewing the four project areas and the proposed roadway reconfigurations, IndyGo does not see any negative impacts to our current fixed-route transit service, and only one potential impact to our future services. A more detailed response on each proposed project is included below:

Washington St at Southeastern Ave

- No negative impacts to IndyGo's current service. The extension of the turn lane on westbound Washington Street to southbound I-65/I-70 will likely be a benefit to IndyGo, as it will help to keep Route 8 buses moving more consistently along Washington Street during peak traffic periods.
- The removal of the median island near the intersection of Washington St & Southeastern Ave doesn't pose a problem to IndyGo's short-term operations; however, a proposed Blue Line station at Southeastern Ave is currently planned for this location. It would be helpful to be provided with a detailed plan demonstrating the specific changes for this proposed change. This would allow IndyGo to comment more directly on any potentially negative impacts to the planned Blue Line station at this location.

Fall Creek Pkwy Corridor

No negative impacts to IndyGo's current service or future service.

I-70 at Harding Street

No negative impacts to IndyGo's current service or future service.

Des. No. 2001151

I-65 & Keystone Northbound Ramp Terminal

• No negative impacts to IndyGo's current service or future service. The proposed change will likely be a benefit to IndyGo's service, if it does indeed extend signal timing for straight movements along Keystone Ave. This will reduce delays for current Route 26 and future Route 23.

IndyGo looks forward to the opportunity to review in more detail the proposed change to Washington Street & Southeastern Avenue, as it relates to the planned Blue Line station. If you have any questions in the meantime, please do not hesitate to reach out to me or the IndyGo team.

Sincerely,

Inez Evans

President & CEO

Cc:

Annette Darrow, Director of Service Planning Brooke Thomas, Director of Strategic Planning Kevin McNally, Manager of Service Planning



TO: Christine Meador DATE: March 6, 2020

HNTB

FROM: Kathy Allen

Contractor to the City of Indianapolis

SUBJECT: Environmental Early Coordination for Des 1902693 Multiple

Transportation Efficiency Projects

Mrs. Meador,

This letter summarizes stormwater comments for the Environmental Early Coordination for the project referenced above.

- 1. The project must comply with the City of Indianapolis Storm Water Design and Construction Manual including Chapter 700 Stormwater Quality and Chapter 600 Erosion and Sediment Control.
- 2. If the project disturbs an acre or more, the SWPPP will need to be sent to Marion County SWCD for Rule 5 review and approval. The email address for submittal is cheyenne-hoffa@iaswcd.org.
- 3. Projects within the 100-year floodplain must submit plan information to the Department of Business and Neighborhood Services for a FLD permit. If this project is within a 100-year floodplain, please refer to design memo no. 2017.11.

Should you have any questions or require additional information, please contact me at 317-327-8428 or by email at Kathy.allen@indy.gov.

Sincerely,

Kathy Allen, PLA, CPESC, CPMSM



Des. No. 2001151 Appendix C, Page 11 of 44



Indiana Department of Environmental Management

We Protect Hoosiers and Our Environment.

100 North Senate Avenue - Indianapolis, IN 46204 (800) 451-6027 - (317) 232-8603 - www.idem.IN.gov

INDOT Kyanna Moon 3650 S US 41 Vincennes , IN 47591

HNTB Corporation Sharon Anton 111 Monument Circle Suite 1200 Indianapolis , IN 46204

Date

To Engineers and Consultants Proposing Roadway Construction Projects:

RE: INDOT and FHWA intend to proceed with a project involving East Fall Creek Parkway North Drive between Central Avenue and East 30th Street in Marion County. The intent of this project is to increase the through traffic capacity of Fall Creek Parkway during the PM peak hours. Currently, the center lane is a dedicated turn lane. The project proposes to restore the reversible center through lane on East Fall Creek Parkway North Drive between Central Avenue and 30th Street, which had been converted to a left turn lane during prior construction. A reversible lane is a lane in which traffic may travel in either direction and is controlled by lane control structures. Restoration of this lane will require upgrading of pavement markings, traffic signals, and signage between Central Avenue and 30th Street and restriction of left turn movements from Fall Creek Parkway to College Avenue during weekday evening peak hours.

This letter from the Indiana Department of Environmental Management (IDEM) serves as a standardized response to enquiries inviting IDEM comments on roadway construction, reconstruction, or other improvement projects within existing roadway corridors when the proposed scope of the project is beneath the threshold requiring a formal National Environmental Policy Act-mandated Environmental Assessment or Environmental Impact Statement. As the letter attempts to address all roadway-related environmental topics of potential concern, it is possible that not every topic addressed in the letter will be applicable to your particular roadway project.

For additional information on specific roadway-related topics of interest, please visit the appropriate Web pages cited below, many of which provide contact information for persons within the various program areas who can answer questions not fully addressed in this letter. Also please be mindful that some environmental requirements may be subject to change and so each person intending to include a copy of this letter in their project documentation packet is advised to download the most recently revised version of the letter; found at: http://www.in.gov/idem/5283.htm (http://www.in.gov/idem/5283.htm).

To ensure that all environmentally-related issues are adequately addressed, IDEM recommends that you read this letter in its entirety, and consider each of the following issues as you move forward with the planning of your proposed roadway construction, reconstruction, or improvement project:

WATER AND BIOTIC QUALITY

1. Section 404 of the Clean Water Act requires that you obtain a permit from the U.S. Army Corps of Engineers (USACE) before discharging dredged or fill materials into any wetlands or other waters, such as rivers,

Des. No. 2001151 Appendix C, Page 12 of 44

lakes, streams, and ditches. Other activities regulated include the relocation, channelization, widening, or other such alteration of a stream, and the mechanical clearing (use of heavy construction equipment) of wetlands. Thus, as a project owner or sponsor, it is your responsibility to ensure that no wetlands are disturbed without the proper permit. Although you may initially refer to the U.S. Fish and Wildlife Service National Wetland Inventory maps as a means of identifying potential areas of concern, please be mindful that those maps do not depict jurisdictional wetlands regulated by the USACE or the Department of Environmental Management. A valid jurisdictional wetlands determination can only be made by the USACE, using the 1987 Wetland Delineation Manual.

USACE recommends that you have a consultant check to determine whether your project will abut, or lie within, a wetland area. To view a list of consultants that have requested to be included on a list posted by the USACE on their Web site, see USACE Permits and Public Notices (http://www.lrl.usace.army.mil/orf/default.asp) (http://www.lrl.usace.army.mil/orf/default.asp) (http://www.lrl.usace.army.mil/orf/default.asp)) and then click on "Information" from the menu on the right-hand side of that page. Their "Consultant List" is the fourth entry down on the "Information" page. Please note that the USACE posts all consultants that request to appear on the list, and that inclusion of any particular consultant on the list does not represent an endorsement of that consultant by the USACE, or by IDEM.

Much of northern Indiana (Newton, Lake, Porter, LaPorte, St. Joseph, Elkhart, LaGrange, Steuben, and Dekalb counties; large portions of Jasper, Starke, Marshall, Noble, Allen, and Adams counties; and lesser portions of Benton, White, Pulaski, Kosciusko, and Wells counties) is served by the USACE District Office in Detroit (313-226-6812). The central and southern portions of the state (large portions of Benton, White, Pulaski, Kosciosko, and Wells counties; smaller portions of Jasper, Starke, Marshall, Noble, Allen, and Adams counties; and all other Indiana counties located in north-central, central, and southern Indiana) are served by the USACE Louisville District Office (502-315-6733).

Additional information on contacting these U.S. Army Corps of Engineers (USACE) District Offices, government agencies with jurisdiction over wetlands, and other water quality issues, can be found at http://www.in.gov/idem/4396.htm (http://www.in.gov/idem/4396.htm). IDEM recommends that impacts to wetlands and other water resources be avoided to the fullest extent.

- 2. In the event a Section 404 wetlands permit is required from the USACE, you also must obtain a Section 401 Water Quality Certification from the IDEM Office of Water Quality Wetlands Program. To learn more about the Wetlands Program, visit: http://www.in.gov/idem/4384.htm (http://www.in.gov/idem/4384.htm).
- 3. If the USACE determines that a wetland or other water body is isolated and not subject to Clean Water Act regulation, it is still regulated by the state of Indiana. A State Isolated Wetland permit from IDEM's Office of Water Quality (OWQ) is required for any activity that results in the discharge of dredged or fill materials into isolated wetlands. To learn more about isolated wetlands, contact the OWQ Wetlands Program at 317-233-8488.
- 4. If your project will involve over a 0.5 acre of wetland impact, stream relocation, or other large-scale alterations to water bodies such as the creation of a dam or a water diversion, you should seek additional input from the OWQ Wetlands Program staff. Consult the Web at: http://www.in.gov/idem/4384.htm (http://www.in.gov/idem/4384.htm) for the appropriate staff contact to further discuss your project.
- 5. Work within the one-hundred year floodway of a given water body is regulated by the Department of Natural Resources, Division of Water. The Division issues permits for activities regulated under the follow statutes:
 - IC 14-26-2 Lakes Preservation Act 312 IAC 11

Des. No. 2001151-5 Lowering of Ten Acre Lakes Act No related code

- IC 14-28-1 Flood Control Act 310 IAC 6-1
- IC 14-29-1 Navigable Waterways Act 312 IAC 6
- IC 14-29-3 Sand and Gravel Permits Act 312 IAC 6
- IC 14-29-4 Construction of Channels Act No related code

For information on these Indiana (statutory) Code and Indiana Administrative Code citations, see the DNR Web site at: http://www.in.gov/dnr/water/9451.htm (http://www.in.gov/dnr/water/9451.htm). Contact the DNR Division of Water at 317-232-4160 for further information.

The physical disturbance of the stream and riparian vegetation, especially large trees overhanging any affected water bodies should be limited to only that which is absolutely necessary to complete the project. The shade provided by the large overhanging trees helps maintain proper stream temperatures and dissolved oxygen for aquatic life.

- 6. For projects involving construction activity (which includes clearing, grading, excavation and other land disturbing activities) that result in the disturbance of one (1), or more, acres of total land area, contact the Office of Water Quality Watershed Planning Branch (317/233-1864) regarding the need for of a Rule 5 Storm Water Runoff Permit. Visit the following Web page
 - http://www.in.gov/idem/4902.htm (http://www.in.gov/idem/4902.htm)

To obtain, and operate under, a Rule 5 permit you will first need to develop a Construction Plan (http://www.in.gov/idem/4917.htm#constreq (http://www.in.gov/idem/4917.htm#constreq)), and as described in 327 IAC 15-5-6.5 (http://www.in.gov/legislative/iac/T03270/A00150 [PDF] (http://www.in.gov/legislative/iac/T03270/A00150.PDF), pages 16 through 19). Before you may apply for a Rule 5 Permit, or begin construction, you must submit your Construction Plan to your county Soil and Water Conservation District (SWCD) (http://www.in.gov/isda/soil/contacts/map.html (http://www.in.gov/isda/soil/contacts/map.html)).

Upon receipt of the construction plan, personnel of the SWCD or the Indiana Department of Environmental Management will review the plan to determine if it meets the requirements of 327 IAC 15-5. Plans that are deemed deficient will require re-submittal. If the plan is sufficient you will be notified and instructed to submit the verification to IDEM as part of the Rule 5 Notice of Intent (NOI) submittal. Once construction begins, staff of the SWCD or Indiana Department of Environmental Management will perform inspections of activities at the site for compliance with the regulation.

Please be mindful that approximately 149 Municipal Separate Storm Sewer System (MS4) areas are now being established by various local governmental entities throughout the state as part of the implementation of Phase II federal storm water requirements. All of these MS4 areas will eventually take responsibility for Construction Plan review, inspection, and enforcement. As these MS4 areas obtain program approval from IDEM, they will be added to a list of MS4 areas posted on the IDEM Website at: http://www.in.gov/idem/4900.htm (http://www.in.gov/idem/4900.htm).

If your project is located in an IDEM-approved MS4 area, please contact the local MS4 program about meeting their storm water requirements. Once the MS4 approves the plan, the NOI can be submitted to IDEM.

Regardless of the size of your project, or which agency you work with to meet storm water requirements, IDEM recommends that appropriate structures and techniques be utilized both during the construction phase, and after completion of the project, to minimize the impacts associated with storm water runoff. The use of appropriate planning and site development and appropriate storm water quality measures are recommended to prevent soil from leaving the construction site during active land disturbance and for post Des. No. 2001151

Appendix C, Page 14 of 44

construction water quality concerns. Information and assistance regarding storm water related to construction activities are available from the Soil and Water Conservation District (SWCD) offices in each county or from IDEM.

- 7. For projects involving impacts to fish and botanical resources, contact the Department of Natural Resources Division of Fish and Wildlife (317/232-4080) for addition project input.
- 8. For projects involving water main construction, water main extensions, and new public water supplies, contact the Office of Water Quality Drinking Water Branch (317-308-3299) regarding the need for permits.
- 9. For projects involving effluent discharges to waters of the State of Indiana, contact the Office of Water Quality Permits Branch (317-233-0468) regarding the need for a National Pollutant Discharge Elimination System (NPDES) permit.
- For projects involving the construction of wastewater facilities and sewer lines, contact the Office of Water Quality - Permits Branch (317-232-8675) regarding the need for permits.

AIR QUALITY

The above-noted project should be designed to minimize any impact on ambient air quality in, or near, the project area. The project must comply with all federal and state air pollution regulations. Consideration should be given to the following:

Regarding open burning, and disposing of organic debris generated by land clearing activities; some types
of open burning are allowed (http://www.in.gov/idem/4148.htm (http://www.in.gov/idem/4148.htm)) under
specific conditions. You also can seek an open burning variance from IDEM.

However, IDEM generally recommends that you take vegetative wastes to a registered yard waste composting facility or that the waste be chipped or shredded with composting on site (you must register with IDEM if more than 2,000 pounds is to be composted; contact 317/232-0066). The finished compost can then be used as a mulch or soil amendment. You also may bury any vegetative wastes (such as leaves, twigs, branches, limbs, tree trunks and stumps) onsite, although burying large quantities of such material can lead to subsidence problems, later on.

Reasonable precautions must be taken to minimize fugitive dust emissions from construction and demolition activities. For example, wetting the area with water, constructing wind barriers, or treating dusty areas with chemical stabilizers (such as calcium chloride or several other commercial products). Dirt tracked onto paved roads from unpaved areas should be minimized.

Additionally, if construction or demolition is conducted in a wooded area where blackbirds have roosted or abandoned buildings or building sections in which pigeons or bats have roosted for 3-5 years precautionary measures should be taken to avoid an outbreak of histoplasmosis. This disease is caused by the fungus Histoplasma capsulatum, which stems from bird or bat droppings that have accumulated in one area for 3-5 years. The spores from this fungus become airborne when the area is disturbed and can cause infections over an entire community downwind of the site. The area should be wetted down prior to cleanup or demolition of the project site. For more detailed information on histoplasmosis prevention and control, please contact the Acute Disease Control Division of the Indiana State Department of Health at (317) 233-7272.

2. The U.S. EPA and the Surgeon General recommend that people not have long-term exposure to radon at levels above 4 pCi/L. (For a county-by-county map of predicted radon levels in Indiana, visit: http://www.in.gov/idem/4145.htm (http://www.in.gov/idem/4145.htm).)

Appendix C, Page 15 of 44

The U.S. EPA further recommends that all homes (and apartments within three stories of ground level) be tested for radon. If in-home radon levels are determined to be 4 pCi/L, or higher, EPA recommends a follow-up test. If the second test confirms that radon levels are 4 pCi/L, or higher, EPA recommends the installation of radon-reduction measures. (For a list of qualified radon testers and radon mitigation (or reduction) specialists visit: http://www.in.gov/isdh/regsvcs/radhealth/pdfs/radon_testers_mitigators_list.pdf (http://www.in.gov/isdh/regsvcs/radhealth/pdfs/radon_testers_mitigators_list.pdf).) It also is recommended that radon reduction measures be built into all new homes, particularly in areas like Indiana that have moderate to high predicted radon levels.

To learn more about radon, radon risks, and ways to reduce exposure visit: http://www.in.gov/isdh/regsvcs/radhealth/radon.htm (http://www.in.gov/isdh/regsvcs/radhealth/radon.htm), http://www.in.gov/idem/4145.htm (http://www.epa.gov/radon/index.html (http://www.epa.gov/radon/index.html).

3. With respect to asbestos removal: all facilities slated for renovation or demolition (except residential buildings that have (4) four or fewer dwelling units and which will not be used for commercial purposes) must be inspected by an Indiana-licensed asbestos inspector prior to the commencement of any renovation or demolition activities. If regulated asbestos-containing material (RACM) that may become airborne is found, any subsequent demolition, renovation, or asbestos removal activities must be performed in accordance with the proper notification and emission control requirements.

If no asbestos is found where a renovation activity will occur, or if the renovation involves removal of less than 260 linear feet of RACM off of pipes, less than 160 square feet of RACM off of other facility components, or less than 35 cubic feet of RACM off of all facility components, the owner or operator of the project does not need to notify IDEM before beginning the renovation activity.

For questions on asbestos demolition and renovation activities, you can also call IDEM's Lead/Asbestos section at 1-888-574-8150.

However, in all cases where a demolition activity will occur (even if no asbestos is found), the owner or operator must still notify IDEM 10 working days prior to the demolition, using the form found at http://www.in.gov/icpr/webfile/formsdiv/44593.pdf (http://www.in.gov/icpr/webfile/formsdiv/44593.pdf).

Anyone submitting a renovation/demolition notification form will be billed a notification fee based upon the amount of friable asbestos containing material to be removed or demolished. Projects that involve the removal of more than 2,600 linear feet of friable asbestos containing materials on pipes, or 1,600 square feet or 400 cubic feet of friable asbestos containing material on other facility components, will be billed a fee of \$150 per project; projects below these amounts will be billed a fee of \$50 per project. All notification remitters will be billed on a quarterly basis.

For more information about IDEM policy regarding asbestos removal and disposal, visit: http://www.in.gov/idem/4983.htm (http://www.in.gov/idem/4983.htm).

4. With respect to lead-based paint removal: IDEM encourages all efforts to minimize human exposure to lead-based paint chips and dust. IDEM is particularly concerned that young children exposed to lead can suffer from learning disabilities. Although lead-based paint abatement efforts are not mandatory, any abatement that is conducted within housing built before January 1, 1978, or a child-occupied facility is required to comply with all lead-based paint work practice standards, licensing and notification requirements. For more information about lead-based paint removal visit: http://www.in.gov/isdh/19131.htm (http://www.in.gov/isdh/19131.htm).

Des. No. 2001151 Appendix C, Page 16 of 44

- 5. Ensure that asphalt paving plants are permitted and operate properly. The use of cutback asphalt, or asphalt emulsion containing more than seven percent (7%) oil distillate, is prohibited during the months April through October. See 326 IAC 8-5-2, Asphalt Paving Rule (http://www.ai.org/legislative/iac/T03260/A00080.PDF (http://www.ai.org/legislative/iac/T03260/A00080.PDF)).
- 6. If your project involves the construction of a new source of air emissions or the modification of an existing source of air emissions or air pollution control equipment, it will need to be reviewed by the IDEM Office of Air Quality (OAQ). A registration or permit may be required under 326 IAC 2 (View at: www.ai.org/legislative/iac/t03260/a00020.pdf (http://www.ai.org/legislative/iac/t03260/a00020.pdf).) New sources that use or emit hazardous air pollutants may be subject to Section 112 of the Clean Air Act and corresponding state air regulations governing hazardous air pollutants.
- 7. For more information on air permits visit: http://www.in.gov/idem/4223.htm (http://www.in.gov/idem/4223.htm), or to initiate the IDEM air permitting process, please contact the Office of Air Quality Permit Reviewer of the Day at (317) 233-0178 or OAMPROD atdem.state.in.us.

LAND QUALITY

In order to maintain compliance with all applicable laws regarding contamination and/or proper waste disposal, IDEM recommends that:

- 1. If the site is found to contain any areas used to dispose of solid or hazardous waste, you need to contact the Office of Land Quality (OLQ)at 317-308-3103.
- 2. All solid wastes generated by the project, or removed from the project site, need to be taken to a properly permitted solid waste processing or disposal facility. For more information, visit http://www.in.gov/idem/4998.htm (http://www.in.gov/idem/4998.htm).
- 3. If any contaminated soils are discovered during this project, they may be subject to disposal as hazardous waste. Please contact the OLQ at 317-308-3103 to obtain information on proper disposal procedures.
- 4. If PCBs are found at this site, please contact the Industrial Waste Section of OLQ at 317-308-3103 for information regarding management of any PCB wastes from this site.
- 5. If there are any asbestos disposal issues related to this site, please contact the Industrial Waste Section of OLQ at 317-308-3103 for information regarding the management of asbestos wastes (Asbestos removal is addressed above, under Air Quality).
- 6. If the project involves the installation or removal of an underground storage tank, or involves contamination from an underground storage tank, you must contact the IDEM Underground Storage Tank program at 317/308-3039. See: http://www.in.gov/idem/4999.htm (http://www.in.gov/idem/4999.htm).

FINAL REMARKS

Should you need to obtain any environmental permits in association with this proposed project, please be mindful that IC 13-15-8 requires that you notify all adjoining property owners and/or occupants within ten days your submittal of each permit application. However, if you are seeking multiple permits, you can still meet the notification requirement with a single notice if all required permit applications are submitted with the same ten day period.

Des. No. 2001151 Appendix C, Page 17 of 44

Should the scope of the proposed project be expanded to the extent that a National Environmental Policy Act Environmental Assessment (EA) or Environmental Impact Statement (EIS) is required, IDEM will actively participate in any early interagency coordination review of the project.

Meanwhile, please note that this letter does not constitute a permit, license, endorsement or any other form of approval on the part of the Indiana Department of Environmental Management regarding any project for which a copy of this letter is used. Also note that is it the responsibility of the project engineer or consultant using this letter to ensure that the most current draft of this document, which is located at http://www.in.gov/idem/5284.htm (http://www.in.gov/idem/5284.htm), is used.

Signature(s) of the Applicant

I acknowledge that the following proposed roadway project will be financed in part, or in whole, by public monies.

Project Description

INDOT and FHWA intend to proceed with a project involving East Fall Creek Parkway North Drive between Central Avenue and East 30th Street in Marion County. The intent of this project is to increase the through traffic capacity of Fall Creek Parkway during the PM peak hours. Currently, the center lane is a dedicated turn lane. The project proposes to restore the reversible center through lane on East Fall Creek Parkway North Drive between Central Avenue and 30th Street, which had been converted to a left turn lane during prior construction. A reversible lane is a lane in which traffic may travel in either direction and is controlled by lane control structures. Restoration of this lane will require upgrading of pavement markings, traffic signals, and signage between Central Avenue and 30th Street and restriction of left turn movements from Fall Creek Parkway to College Avenue during weekday evening peak hours.

With my signature, I do hereby affirm that I have read the letter from the Indiana Department of Environment that appears directly above. In addition, I understand that in order to complete that project in which I am interested, with a minimum of impact to the environment, I must consider all the issues addressed in the aforementioned letter, and further, that I must obtain any required permits.

Date: 3/23/2020		
Signature of the INDO ⁻ Project Engineer or Otl	T her Responsible Agent <u>Kyanna Moon</u>	
	Kyanna Moon	
Date: 3/24/2020		
Signature of the For Hire Consultant	Sunfaran	
	Sharon Anton	

Des. No. 2001151 Appendix C, Page 18 of 44



Organization and Project Information

Project ID:

Des. ID: 2001151

Project Title: Fall Creek Parkway Corridor Turn Lane and Signal Modification

Name of Organization: HNTB Corporation

Requested by: Sharon Anton

Environmental Assessment Report

- 1. Geological Hazards:
 - High liquefaction potential
 - Floodway
- 2. Mineral Resources:
 - Bedrock Resource: High Potential
 - Sand and Gravel Resource: High Potential
- 3. Active or abandoned mineral resources extraction sites:
 - None documented in the area

DISCLAIMER:

This document was compiled by Indiana University, Indiana Geological Survey, using data believed to be accurate; however, a degree of error is inherent in all data. This product is distributed "AS-IS" without warranties of any kind, either expressed or implied, including but not limited to warranties of suitability to a particular purpose or use. No attempt has been made in either the design or production of these data and document to define the limits or jurisdiction of any federal, state, or local government. The data used to assemble this document are intended for use only at the published scale of the source data or smaller (see the metadata links below) and are for reference purposes only. They are not to be construed as a legal document or survey instrument. A detailed on-the-ground survey and historical analysis of a single site may differ from these data and this

This information was furnished by Indiana Geological Survey

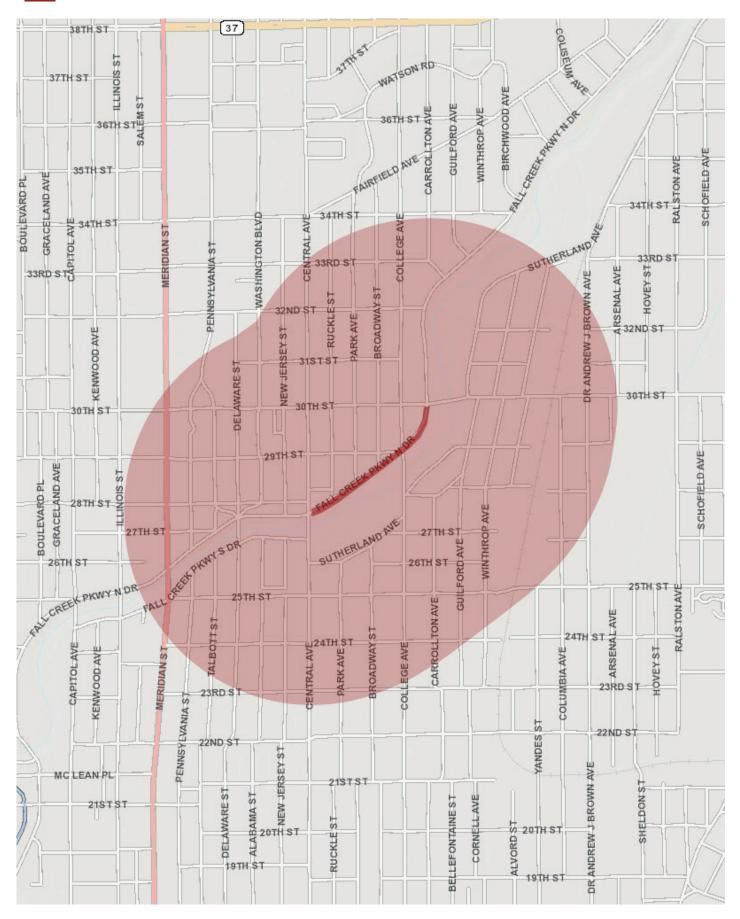
Address: 420 N. Walnut St., Bloomington, IN 47404

Email: IGSEnvir@indiana.edu

Phone: 812 855-7428 Date: March 18, 2020 Appendix C. Page 19 of 44

^{*}All map layers from Indiana Map (maps.indiana.edu)







Metadata:

- https://maps.indiana.edu/metadata/Geology/Seismic Earthquake Liquefaction Potential.html
- https://maps.indiana.edu/metadata/Geology/Industrial Minerals Sand Gravel Resources.html
- https://maps.indiana.edu/metadata/Hydrology/Floodplains_FIRM.html
- https://maps.indiana.edu/metadata/Geology/Bedrock Geology.html

Appendix C, Page 21 of 44

From: McWilliams, Robin
To: Christine Meador

Subject: Re: Early Coordination Letter - Lead Des. No. 1902693

Date: Wednesday, March 11, 2020 3:59:26 PM

Attachments: image003.png

image004.png image005.png image006.png

Dear Christine,

This responds to your recent letter requesting our comments on the aforementioned project.

These comments have been prepared under the authority of the Fish and Wildlife Coordination Act (16 U.S.C. 661 et. seq.) and are consistent with the intent of the National Environmental Policy Act of 1969, the Endangered Species Act of 1973, and the U. S. Fish and Wildlife Service's Mitigation Policy.

The project is within the range of the Indiana bat (Myotis sodalis) and northern long-eared bat (Myotis septentrionalis) and should follow the new Indiana bat/northern long-eared bat programmatic consultation process, if applicable (i.e. a federal transportation nexus is established). The Service has 14 days after the "Not Likely to Adversely Affect" determination letter is generated. We will review that information once it is received; if you do not receive a response within 14 days, we have no additional comments.

Based on a review of the information you provided, the U.S. Fish and Wildlife Service has no objection to the project as currently proposed. However, should new information arise pertaining to project plans or a revised species list be published, it will be necessary for the Federal agency to reinitiate consultation. Standard recommendations are provided below.

We appreciate the opportunity to comment at this early stage of project planning. If you have any questions about our recommendations, please call (812) 334-4261 x. 207.

Sincerely,
Robin McWilliams Munson

Standard Recommendations:

- 1. Do not clear trees or understory vegetation outside the construction zone boundaries. (**This** restriction is not related to the "tree clearing" restriction for potential Indiana Bat habitat.)
- 2. Restrict below low-water work in streams to placement of culverts, piers, pilings and/or footings, shaping of the spill slopes around the bridge abutments, and placement of riprap. Culverts should span the active stream channel, should be either embedded or a 3-sided or openarch culvert, and be installed where practicable on an essentially flat slope. When an open-bottom culvert or arch is used in a stream, which has a good natural bottom substrate, such as gravel, cobbles and boulders, the existing substrate should be left undisturbed beneath the culvert to provide natural habitat for the aquatic community.
- 3. Restrict channel work and vegetation clearing to the minimum necessary for installation of the stream crossing structure.

Des. No. 2001151 Appendix C, Page 22 of 44

- 4. Minimize the extent of hard armor (riprap) in bank stabilization by using bioengineering techniques whenever possible. If riprap is utilized for bank stabilization, extend it below low-water elevation to provide aquatic habitat.
- 5. Implement temporary erosion and sediment control methods within areas of disturbed soil. All disturbed soil areas upon project completion will be vegetated following INDOT's standard specifications.
- 6. Avoid all work within the inundated part of the stream channel (in perennial streams and larger intermittent streams) during the fish spawning season (April 1 through June 30), except for work within sealed structures such as caissons or cofferdams that were installed prior to the spawning season. No equipment shall be operated below Ordinary High Water Mark during this time unless the machinery is within the caissons or on the cofferdams.
- 7. Evaluate wildlife crossings under bridge/culverts projects in appropriate situations. Suitable crossings include flat areas below bridge abutments with suitable ground cover, high water shelves in culverts, amphibian tunnels and diversion fencing

Robin McWilliams Munson Fish and Wildlife Biologist U.S. Fish and Wildlife Service 620 South Walker Street Bloomington, IN 46142 812-334-4261

Mon-Tues 8-3:30p Wed-Thurs 8:30-3p Telework

From: Christine Meador < CMeador@HNTB.com>

Sent: Tuesday, February 25, 2020 5:58 PM

To: McWilliams, Robin < robin mcwilliams@fws.gov>

Subject: [EXTERNAL] Early Coordination Letter - Lead Des. No. 1902693

The Indiana Department of Transportation (INDOT) and Federal Highway Administration (FHWA) intend to proceed with multiple projects related to increasing the efficiency of the roadway system within Indianapolis. These include the addition of turn lanes, changes to or loss of turn lanes, and traffic signal maintenance and modernization in Indianapolis, Marion County, Indiana. This letter is part of the early coordination phase of the environmental review process. We request comments from you within your area of expertise regarding any potential environmental or community effects associated with these proposed projects. **Please use the above designation number and description in your reply.** We will incorporate your comments into a study of the project's environmental effects. This early coordination includes multiple projects which will alter turn lanes and traffic signals within Marion County that currently do not function to their maximum efficiency. The modernization and maintenance of these locations within Marion County is proposed as one project group which will allow the local roadway system to operate at optimal efficiency. This project group is scheduled for letting in May 2020 and construction completed by spring of 2021 in order to accommodate planned 2021 to 2022 construction projects proposed in Marion County by INDOT, Indianapolis Department of Public Works (DPW), IndyGo, and multiple utility companies. It is anticipated these projects will be documented under multiple environmental documents. These projects include the following:

Washington Street at Southeastern Avenue

INDOT and FHWA intend to proceed with a project involving Washington Street at Southeastern Avenue in

Des. No. 2001151 Appendix C, Page 23 of 44

State of Indiana DEPARTMENT OF NATURAL RESOURCES Division of Fish and Wildlife

Early Coordination/Environmental Assessment

DNR #: ER-22264 Request Received: February 25, 2020

Requestor: HNTB Corporation

Christine Meador

111 Monument Circle, Suite 1200 Indianapolis, IN 46204-5178

Project: Transportation Efficiency Projects, Indianapolis; Des #1902693 (lead):

1) Washington Street and Southeastern Avenue intersection turn lane and signal

modification

2) Fall Creek Parkway Corridor turn lane and signal modification

3) I-65 and Keystone Avenue northbound ramp terminal added turn lanes

4) I-70 and Harding Street intersection added turn lanes

County/Site info: Marion

The Indiana Department of Natural Resources has reviewed the above referenced project per your request. Our agency offers the following comments for your information and in accordance with the National Environmental Policy Act of 1969.

If our agency has regulatory jurisdiction over the project, the recommendations contained in this letter may become requirements of any permit issued. If we do not

have permitting authority, all recommendations are voluntary.

Regulatory Assessment: The Fall Creek Parkway Corridor proposal may require the formal approval of our

agency pursuant to the Flood Control Act (IC 14-28-1) for any proposal to construct, excavate, or fill in or on the floodway of Fall Creek, unless it qualifies under the INDOT and IDNR Memorandum of Understanding for Maintenance Activity Exemption, dated March 1997. Please include a copy of this letter with the permit application, if required.

Natural Heritage Database:

The Natural Heritage Program's data have been checked.

To date, no plant or animal species listed as state or federally threatened, endangered, or rare have been reported to occur in the vicinity of the I-70 & Harding Street intersection. However, the species below have been documented within 1/2 mile of the other project areas, as indicated.

I. Washington Street & Southeastern Avenue:

A) REPTILE: Kirtland's Snake (Clonophis kirtlandii); state endangered

B) BIRD: Common Nighthawk (Chordeiles minor); state special concern

II. Fall Creek Parkway Corridor:

A) MANAGED LANDS (Indy Parks):

1. Broadway & 29th Park

2. Fall Creek Greenway

3. Fall Creek & 30th Park

B) MUSSELS (in Fall Creek):

1. Snuffbox (Epioblasma triquetra); federal & state endangered

2. Clubshell (Pleurobema clava); federal & state endangered

3. Wavyrayed Lampmussel (Lampsilis fasciola); state special concern

III. I-65 & Keystone Avenue:

A) REPTILE: Kirtland's Snake (Clonophis kirtlandii); state endangered

B) MAMMAL: American Badger (Taxidea taxus); state special concern

Fish & Wildlife Comments:

We do not foresee any impacts to the Kirtland's Snake or Common Nighthawk as a result of these projects. Also, badgers are a wide ranging species that prefer an open, prairie-type habitat, with Indiana being at the eastern edge of their natural range. The

State of Indiana DEPARTMENT OF NATURAL RESOURCES Division of Fish and Wildlife

Early Coordination/Environmental Assessment

range of the badger continues to expand as a result of land-use changes from forest to farmland and open pastureland. Impacts to the American badger or its preferred habitat are unlikely as a result of these projects as well.

As long as erosion control procedures are implemented along Fall Creek, we do not foresee any impacts to the mussel species above as a result of the Fall Creek Parkway Corridor project.

The measures below should be implemented to avoid, minimize, or compensate for impacts to fish, wildlife, and botanical resources:

- 1. Revegetate all bare and disturbed areas with a mixture of grasses (excluding all varieties of tall fescue) and legumes as soon as possible upon completion; low endophyte tall fescue may be used in the ditch bottom and side slopes only.
- 2. Minimize and contain within the project limits all tree and brush clearing.
- 3. Do not cut any trees suitable for Indiana bat or Northern Long-eared bat roosting (greater than 5 inches dbh, living or dead, with loose hanging bark, or with cracks, crevices, or cavities) from April 1 through September 30.
- 4. Appropriately designed measures for controlling erosion and sediment must be implemented to prevent sediment from entering the stream or leaving the construction site; maintain these measures until construction is complete and all disturbed areas are stabilized.
- 5. Plant five trees, at least 2 inches in diameter-at-breast height, for each tree which is removed that is ten inches or greater in diameter-at-breast height.

Christie L. Stanifer, Environ. Coordinator, Fish & Wildlife Our agency appreciates this opportunity to be of service. Please contact the above staff member at (317) 232-4080 if we can be of further assistance.

Christie L Stanifer Date: March 25, 2020

Christie L. Stanifer Environ. Coordinator

Division of Fish and Wildlife

Des. No. 2001151

Contact Staff:

DATE: *March 23, 2020*

TO: *Julian Haynes, PE*

HNTB Corporation

FROM: Theresa Mendoza

Project Manager/Utility Liaison

SUBJECT: *Miscellaneous Intersection Improvements DES* 1902693

Initial Conflict Notice Comments

Dear Mr. Haynes,

The City of Indianapolis, Department of Public Works (DPW) Engineering Division received an initial notice of proposed improvement for the above referenced project. The City of Indianapolis does have facilities located within the geographical limits of your proposed improvements. The City of Indianapolis, including the Marion County Stormwater Management District (MCSWMD), makes no representations or warranties of any kind about the completeness or accuracy of the data. All information is based on information found in the City's GIS and no field checks were performed. If you would like IndyGIS information, GIS base files are available for public use at http://data.indy.gov. MapIndy will also allow you to view GIS utility information at http://maps.indy.gov/MapIndy. You can also contact Andrew Dunkman, DPW GIS Specialist at andrew.dunkman@indy.gov for assistance.

Comments are as follows:

- The City of Indianapolis own some storm sewers within your project limits. Attached in the email is the zipped stormwater shapefiles. Some of your project area is within a combined sewer service area. Any additions or changes to the combined sewer system will need to be coordinated and approved by Citizens Energy Group. You may contact them at utilitycoordination@citizensenergygroup.com.
- The City of Indianapolis owns some traffic signals and some are INDOT owned.
 Please refer to the as-builts on record for underground facility locations for DPW owned traffic signals. As-builts are attached for your convenience.

Washington St & East St
Southport Rd & Bluff Rd
Pennsylvania St & Ohio St
Washington St & Southeastern Ave
Washington St & Southeastern Ave
Fall Creek Pkwy & College Ave
Raymond St & Kentucky Ave
Fall Creek Pkwy & Southeastern Ave
Fall Creek Pkwy & Central Ave
Fall Creek Pkwy & 30th St

• Resurfacing projects must not reduce stormwater infrastructure effectiveness such as reducing the inlet casting openings. If there is additional impervious area,

Des. No. 2001151

DEPARTMENT OF PUBLIC WORKS

- the project must consider the downstream capacity of the existing stormsewer system.
- The City of Indianapolis, Information Services Agency (ISA) owns fiber within your project limits, specifically along Washington St, Pennsylvania St and Ohio St. Please coordinate with them directly by emailing Fiber.Request@indy.gov.
- Old Street Car tracks still may be within the following roadways; Washington St, Pennsylvania St, Ohio St and Fall Creek Pkwy
- Small Cell/Wireless facilities were identified within your project limits. Please note that some wireless companies have failed to update their information with IUPPS/Indiana 811 in a timely manner. Should you have questions regarding ownership, please contact me directly.
- A Railroad line crosses County Line Rd, Kentucky Ave and Southport Rd, please coordinate with the Railroad Roadmaster for permission to work within their ROW.
- o IndyGo's is establishing the Blue Line Bus Route along Washington St, please be sure to include them in the coordination process.
- There are numerous parking meters within the project limits owned by ParkIndy.
 If required, parking meter restriction can be taken care of during the Right-of-Way
 (ROW) permitting process. If meters are to be permanently removed, please contact Alan Bacon at Alan.Bacon@indy.gov
- There is a Blue Indy (Electric Car) Station located within your project limits at Pennsylvania St and Ohio St. Car restriction/removal can be handled of during the Right-of-Way (ROW) permitting process; however, if a station is to be permanently removed, please contact <u>requests@blue-indy.com</u> for further project coordination.
- A portion of your project limits fall within a Historic Indianapolis Parks and Boulevard System and/or Historic District please contact the Indianapolis Historic Preservation Commission (IHPC) as additional reviews may be required.
- A portion of your project limits fall within the Regional Center, please contact the Department of Metropolitan Development (DMD) for additional requirements
- There are multiple Loading Zones downtown. Please be sure to maintain loading zones when possible to allow for deliveries.
- Project limits lie within a floodway and 100-year floodplain. Ensure floodplain boundaries are clearly labeled, distinguishing between floodway and floodplain zones. To create assurances that the design and construction meet the required



article of City Code, FEMA requires DPW to obtain a floodplain permit through the Department of Business and Neighborhood Services (DBNS). Please submit a floodplain permit application along with your final plans to Infrastructure@indy.gov and copy the DPW Project Manager. The permit review will be abbreviated, gratis (no review charge) and issued via an automated email.

- The designer shall obtain all applicable state and federal permits for work within a jurisdictional waterway. The Fall Creek is within the project limits.
- O If the project disturbs an acre or more, a Stormwater Pollution Prevention Plan (SWPPP) will need to be reviewed and approved by the Marion County Soil and Water Conservation District (MCSWCD) prior to submittal of the Rule 5 Notice of Intent (NOI) to the Indiana Department of Environmental Management (IDEM). Their email address is marioncountyswcd@iaswcd.org.
- o If the project disturbs less than one acre, an erosion and sediment control plan must still be developed and implemented to prevent the migration of sediment and other construction-related materials to storm sewers and waterways. This plan will be reviewed at the time of the Preliminary Final Plans and Utility Work Plan Request stage of the utility coordination process.
- Please include all DPW facilities on future utility coordination.

If you have any questions, feel free to contact me at The City of Indianapolis, Department of Public Works, 1200 S. Madison Avenue, Suite 200, Indianapolis, IN 46225 or call at 317-327-2302 or email me at theresa.mendoza@indy.gov.



Sharon Anton

From: Curry, Jennifer <JCurry1@indot.IN.gov>
Sent: Tuesday, February 11, 2020 2:32 PM

To: Sharon Anton

Subject: RE: Bat Check - Advanced Spot Improvements Project (Des. 1902693)

Sharon,

A review of the USFWS GIS database for Indiana bat and Northern long-eared bat roosting, hibernacula and capture sites was conducted for Des 1902693 on February 11, 2020. There are no documented sites within a half mile the project area. The USFWS Information for Planning and Conservation (IPaC) website must be consulted and a new project created to obtain an official species list and complete the questionnaire for the project to determine the applicability of the programmatic consultation. If needed, the IPaC generated documents must be forwarded to the USFWS for verification.

Thanks,

Jenni Curry

Environmental Manager II
Indiana Department of Transportation
32 South Broadway
Greenfield, IN 46140
317-467-3929

From: Sharon Anton [mailto:santon@HNTB.com] **Sent:** Tuesday, February 11, 2020 9:09 AM **To:** Curry, Jennifer <JCurry1@indot.IN.gov>

Subject: RE: Bat Check - Advanced Spot Improvements Project (Des. 1902693)

**** This is an EXTERNAL email. Exercise caution. DO NOT open attachments or click links from unknown senders or unexpected email. ****

Jenni,

Sorry about that! I haven't emailed a shapefile in a while and thought it would work with just the 4 pieces that IPaC asks for, but here is a .zip with all of the components. If that one doesn't work, please let me know!

Thanks,

Sharon Anton

Environmental Planning

Tel (317) 917-5275 Email santon@hntb.com

From: Curry, Jennifer < JCurry1@indot.IN.gov>
Sent: Tuesday, February 11, 2020 8:53 AM
To: Sharon Anton < Santon@HNTB.com>

Subject: RE: Bat Check - Advanced Spot Improvements Project (Des. 1902693)

Could you send me a shapefile of the locations please?



United States Department of the Interior

FISH AND WILDLIFE SERVICE

Indiana Ecological Services Field Office 620 South Walker Street Bloomington, IN 47403-2121

Phone: (812) 334-4261 Fax: (812) 334-4273

http://www.fws.gov/midwest/Endangered/section7/s7process/step1.html



In Reply Refer To: February 13, 2020

Consultation Code: 03E12000-2020-SLI-0809

Event Code: 03E12000-2020-E-03697

Project Name: Fall Creek Parkway Corridor

Subject: List of threatened and endangered species that may occur in your proposed project

location, and/or may be affected by your proposed project

To Whom It May Concern:

The attached species list identifies any federally threatened, endangered, proposed and candidate species that may occur within the boundary of your proposed project or may be affected by your proposed project. The list also includes designated critical habitat if present within your proposed project area or affected by your project. This list is provided to you as the initial step of the consultation process required under section 7(c) of the Endangered Species Act, also referred to as Section 7 Consultation.

Section 7 of the Endangered Species Act of 1973 requires that actions authorized, funded, or carried out by Federal agencies not jeopardize federally threatened or endangered species or adversely modify designated critical habitat. To fulfill this mandate, Federal agencies (or their designated non-federal representative) must consult with the Service if they determine their project "may affect" listed species or critical habitat.

Under 50 CFR 402.12(e) (the regulations that implement Section 7 of the Endangered Species Act) the accuracy of this species list should be verified after 90 days. This verification can be completed formally or informally. You may verify the list by visiting the ECOS-IPaC website http://ecos.fws.gov/ipac/ at regular intervals during project planning and implementation and completing the same process you used to receive the attached list. As an alternative, you may contact this Ecological Services Field Office for updates.

Please use the species list provided and visit the U.S. Fish and Wildlife Service's Region 3 Section 7 Technical Assistance website at - http://www.fws.gov/midwest/endangered/section7/s7process/index.html. This website contains step-by-step instructions which will help you

Des. No. 2001151 Appendix C, Page 30 of 44

determine if your project will have an adverse effect on listed species and will help lead you through the Section 7 process.

For all wind energy projects and projects that include installing towers that use guy wires or are over 200 feet in height, please contact this field office directly for assistance, even if no federally listed plants, animals or critical habitat are present within your proposed project or may be affected by your proposed project.

Although no longer protected under the Endangered Species Act, be aware that bald eagles are protected under the Bald and Golden Eagle Protection Act (16 U.S.C. 668 *et seq.*) and Migratory Bird Treaty Act (16 U.S.C. 703 *et seq*), as are golden eagles. Projects affecting these species may require measures to avoid harming eagles or may require a permit. If your project is near an eagle nest or winter roost area, see our Eagle Permits website at http://www.fws.gov/midwest/midwestbird/EaglePermits/index.html to help you determine if you can avoid impacting eagles or if a permit may be necessary.

We appreciate your concern for threatened and endangered species. Please include the Consultation Tracking Number in the header of this letter with any request for consultation or correspondence about your project that you submit to our office.

Attachment(s):

Official Species List

Official Species List

This list is provided pursuant to Section 7 of the Endangered Species Act, and fulfills the requirement for Federal agencies to "request of the Secretary of the Interior information whether any species which is listed or proposed to be listed may be present in the area of a proposed action".

This species list is provided by:

Indiana Ecological Services Field Office 620 South Walker Street Bloomington, IN 47403-2121 (812) 334-4261

Des. No. 2001151 Appendix C, Page 32 of 44

Project Summary

Consultation Code: 03E12000-2020-SLI-0809

Event Code: 03E12000-2020-E-03697

Project Name: Fall Creek Parkway Corridor

Project Type: TRANSPORTATION

Project Description: The Indiana Department of Transportation (INDOT) and the Federal

Highway Administration (FHWA) intend to proceed with a project involving East Fall Creek Parkway North Drive between Central Avenue and East 30th Street in Marion County. More specifically, the project is located in Sections 24 and 25, Township 16 North, Range 3 East in Center

Township, Indianapolis, Indiana.

The project proposes to restore the reversible center through lane on East Fall Creek Parkway North Drive, which had been altered due to prior construction and is currently a regular turn lane or a two way left turn lane. Restoration of this lane may require upgrading of signage and signal modification. Multiple large trees suitable for roosting by both the Indiana bat and the northern long-eared bat exist along the Fall Creek corridor on either side of Fall Creek and in the Fall Creek greenway. No tree clearing is anticipated. Work is anticipated to take place from approximately August 2020 through spring of 2021. The project does not involve permanent lighting alternations. Temporary lighting may be necessary. A query of the USFWS Bat Database by INDOT Greenfield District staff conducted on February 11, 2020 did not identify any documented sites within 0.5 mile of the project area.

Project Location:

Approximate location of the project can be viewed in Google Maps: https://www.google.com/maps/place/39.80820588063544N86.14570985980238W

Des. No. 2001151 Appendix C, Page 33 of 44



Counties: Marion, IN

Des. No. 2001151 Appendix C, Page 34 of 44

Endangered Species Act Species

There is a total of 2 threatened, endangered, or candidate species on this species list.

Species on this list should be considered in an effects analysis for your project and could include species that exist in another geographic area. For example, certain fish may appear on the species list because a project could affect downstream species. Note that 1 of these species should be considered only under certain conditions.

IPaC does not display listed species or critical habitats under the sole jurisdiction of NOAA Fisheries¹, as USFWS does not have the authority to speak on behalf of NOAA and the Department of Commerce.

See the "Critical habitats" section below for those critical habitats that lie wholly or partially within your project area under this office's jurisdiction. Please contact the designated FWS office if you have questions.

1. <u>NOAA Fisheries</u>, also known as the National Marine Fisheries Service (NMFS), is an office of the National Oceanic and Atmospheric Administration within the Department of Commerce.

Mammals

NAME STATUS

Indiana Bat *Myotis sodalis*

Endangered

There is **final** critical habitat for this species. Your location is outside the critical habitat.

Species profile: https://ecos.fws.gov/ecp/species/5949

Species survey guidelines:

https://ecos.fws.gov/ipac/guideline/survey/population/1/office/31440.pdf

Northern Long-eared Bat Myotis septentrionalis

Threatened

No critical habitat has been designated for this species.

This species only needs to be considered under the following conditions:

 Incidental take of the NLEB is not prohibited here. Federal agencies may consult using the 4(d) rule streamlined process. Transportation projects may consult using the programmatic process. See www.fws.gov/midwest/endangered/mammals/nleb/index.html

Species profile: https://ecos.fws.gov/ecp/species/9045

Critical habitats

THERE ARE NO CRITICAL HABITATS WITHIN YOUR PROJECT AREA UNDER THIS OFFICE'S JURISDICTION.

Des. No. 2001151 Appendix C, Page 35 of 44



United States Department of the Interior

FISH AND WILDLIFE SERVICE

Indiana Ecological Services Field Office 620 South Walker Street Bloomington, IN 47403-2121

Phone: (812) 334-4261 Fax: (812) 334-4273

http://www.fws.gov/midwest/Endangered/section7/s7process/step1.html



In Reply Refer To: February 14, 2020

Consultation Code: 03E12000-2020-I-0809 Event Code: 03E12000-2020-E-03801

Project Name: Fall Creek Parkway Corridor (Lead Des. No.1902693)

Subject: Concurrence verification letter for the 'Fall Creek Parkway Corridor (Lead Des. No.

1902693)' project under the revised February 5, 2018, FHWA, FRA, FTA

Programmatic Biological Opinion for Transportation Projects within the Range of the

Indiana Bat and Northern Long-eared Bat.

To whom it may concern:

The U.S. Fish and Wildlife Service (Service) has received your request to verify that the **Fall Creek Parkway Corridor (Lead Des. No.1902693)** (Proposed Action) may rely on the concurrence provided in the February 5, 2018, FHWA, FRA, FTA Programmatic Biological Opinion for Transportation Projects within the Range of the Indiana Bat and Northern Longeared Bat (PBO) to satisfy requirements under Section 7(a)(2) of the Endangered Species Act of 1973 (ESA) (87 Stat. 884, as amended; 16 U.S.C 1531 *et seq.*).

Based on the information you provided (Project Description shown below), you have determined that the Proposed Action is within the scope and adheres to the criteria of the PBO, including the adoption of applicable avoidance and minimization measures, and may affect, but is <u>not likely to adversely affect</u> (NLAA) the endangered Indiana bat (*Myotis sodalis*) and/or the threatened Northern long-eared bat (*Myotis septentrionalis*).

The Service has 14 calendar days to notify the lead Federal action agency or designated non-federal representative if we determine that the Proposed Action does not meet the criteria for a NLAA determination under the PBO. If we do <u>not</u> notify the lead Federal action agency or designated non-federal representative within that timeframe, you may proceed with the Proposed Action under the terms of the NLAA concurrence provided in the PBO. This verification period allows Service Field Offices to apply local knowledge to implementation of the PBO, as we may identify a small subset of actions having impacts that were unanticipated. In such instances, Service Field Offices may request additional information that is necessary to verify inclusion of the proposed action under the PBO.

Des. No. 2001151 Appendix C, Page 36 of 44

For Proposed Actions that include bridge/structure removal, replacement, and/or maintenance activities: If your initial bridge/structure assessments failed to detect Indiana bats, but you later detect bats during construction, please submit the Post Assessment Discovery of Bats at Bridge/Structure Form (User Guide Appendix E) to this Service Office. In these instances, potential incidental take of Indiana bats may be exempted provided that the take is reported to the Service.

If the Proposed Action is modified, or new information reveals that it may affect the Indiana bat and/or Northern long-eared bat in a manner or to an extent not considered in the PBO, further review to conclude the requirements of ESA Section 7(a)(2) may be required. If the Proposed Action may affect any other federally-listed or proposed species, and/or any designated critical habitat, additional consultation between the lead Federal action agency and this Service Office is required. If the proposed action has the potential to take bald or golden eagles, additional coordination with the Service under the Bald and Golden Eagle Protection Act may also be required. In either of these circumstances, please contact this Service Office.

Project Description

The following project name and description was collected in IPaC as part of the endangered species review process.

Name

Fall Creek Parkway Corridor (Lead Des. No.1902693)

Description

The Indiana Department of Transportation (INDOT) and the Federal Highway Administration (FHWA) intend to proceed with a project involving East Fall Creek Parkway North Drive between Central Avenue and East 30th Street in Marion County. More specifically, the project is located in Sections 24 and 25, Township 16 North, Range 3 East in Center Township, Indianapolis, Indiana.

The project proposes to restore the reversible center through lane on East Fall Creek Parkway North Drive, which had been converted to a left turn lane during prior construction. Restoration of this lane may require upgrading of signage and signal modification. Multiple large trees suitable for roosting by both the Indiana bat and the northern long-eared bat exist along the Fall Creek corridor on either side of Fall Creek and in the Fall Creek greenway. No tree clearing is anticipated. Work is anticipated to take place from approximately August 2020 through spring of 2021. The project does not involve permanent lighting alternations. Temporary lighting may be necessary. A query of the USFWS Bat Database by INDOT Greenfield District staff conducted on February 11, 2020 did not identify any documented sites within 0.5 mile of the project area.

Des. No. 2001151 Appendix C, Page 38 of 44

Determination Key Result

Based on your answers provided, this project(s) may affect, but is not likely to adversely affect the endangered Indiana bat and/or the threatened Northern long-eared bat, therefore, consultation with the U.S. Fish and Wildlife Service pursuant to Section 7(a)(2) of the Endangered Species Act of 1973 (ESA) (87 Stat. 884, as amended 16 U.S.C. 1531 *et seq.*) is required. However, also based on your answers provided, this project may rely on the concurrence provided in the revised February 5, 2018, FHWA, FRA, FTA Programmatic Biological Opinion for Transportation Projects within the Range of the Indiana Bat and Northern Long-eared Bat.

Qualification Interview

- 1. Is the project within the range of the Indiana bat^[1]?
 - [1] See Indiana bat species profile

Automatically answered

Yes

- 2. Is the project within the range of the Northern long-eared bat^[1]?
 - [1] See Northern long-eared bat species profile

Automatically answered

Yes

- 3. Which Federal Agency is the lead for the action?
 - A) Federal Highway Administration (FHWA)
- 4. Are *all* project activities limited to non-construction^[1] activities only? (examples of non-construction activities include: bridge/abandoned structure assessments, surveys, planning and technical studies, property inspections, and property sales)
 - [1] Construction refers to activities involving ground disturbance, percussive noise, and/or lighting. No
- 5. Does the project include *any* activities that are **greater than** 300 feet from existing road/rail surfaces^[1]?
 - [1] Road surface is defined as the actively used [e.g. motorized vehicles] driving surface and shoulders [may be pavement, gravel, etc.] and rail surface is defined as the edge of the actively used rail ballast.

No

Des. No. 2001151 Appendix C, Page 39 of 44

- 6. Does the project include *any* activities **within** 0.5 miles of a known Indiana bat and/or NLEB hibernaculum^[1]?
 - [1] For the purpose of this consultation, a hibernaculum is a site, most often a cave or mine, where bats hibernate during the winter (see suitable habitat), but could also include bridges and structures if bats are found to be hibernating there during the winter.

No

7. Is the project located **within** a karst area?

No

- 8. Is there *any* suitable^[1] summer habitat for Indiana Bat or NLEB **within** the project action area^[2]? (includes any trees suitable for maternity, roosting, foraging, or travelling habitat)
 - [1] See the Service's summer survey guidance for our current definitions of suitable habitat.
 - [2] The action area is defined as all areas to be affected directly or indirectly by the Federal action and not merely the immediate area involved in the action (50 CFR Section 402.02). Further clarification is provided by the national consultation FAQs.

Yes

- 9. Will the project remove *any* suitable summer habitat^[1] and/or remove/trim any existing trees **within** suitable summer habitat?
 - [1] See the Service's $\underline{\text{summer survey guidance}}$ for our current definitions of suitable habitat. No
- 10. Does the project include activities **within documented Indiana bat habitat**^{[1][2]}?
 - [1] Documented roosting or foraging habitat for the purposes of this consultation, we are considering documented habitat as that where Indiana bats and/or NLEB have actually been captured and tracked using (1) radio telemetry to roosts; (2) radio telemetry biangulation/triangulation to estimate foraging areas; or (3) foraging areas with repeated use documented using acoustics. Documented roosting habitat is also considered as suitable summer habitat within 0.25 miles of documented roosts.)
 - [2] For the purposes of this key, we are considering documented corridors as that where Indiana bats and/or NLEB have actually been captured and tracked to using (1) radio telemetry; or (2) treed corridors located directly between documented roosting and foraging habitat.

No

02/14/2020

- 11. Does the project include activities within documented NLEB habitat^{[1][2]}?
 - [1] Documented roosting or foraging habitat for the purposes of this consultation, we are considering documented habitat as that where Indiana bats and/or NLEB have actually been captured and tracked using (1) radio telemetry to roosts; (2) radio telemetry biangulation/triangulation to estimate foraging areas; or (3) foraging areas with repeated use documented using acoustics. Documented roosting habitat is also considered as suitable summer habitat within 0.25 miles of documented roosts.)
 - [2] For the purposes of this key, we are considering documented corridors as that where Indiana bats and/or NLEB have actually been captured and tracked to using (1) radio telemetry; or (2) treed corridors located directly between documented roosting and foraging habitat.

No

12. Does the project include wetland or stream protection activities associated with compensatory wetland mitigation?

No

13. Does the project include slash pile burning?

No

- 14. Does the project include *any* bridge removal, replacement, and/or maintenance activities (e.g., any bridge repair, retrofit, maintenance, and/or rehabilitation work)?

 No
- 15. Does the project include the removal, replacement, and/or maintenance of *any* structure other than a bridge? (e.g., rest areas, offices, sheds, outbuildings, barns, parking garages, etc.)

No

- 16. Will the project involve the use of **temporary** lighting *during* the active season? *Yes*
- 17. Is there *any* suitable habitat **within** 1,000 feet of the location(s) where **temporary** lighting will be used?

Yes

18. Will the project install new or replace existing **permanent** lighting?

No

19. Does the project include percussives or other activities (not including tree removal/ trimming or bridge/structure work) that will increase noise levels above existing traffic/ background levels?

No

20. Are *all* project activities that are **not associated with** habitat removal, tree removal/ trimming, bridge and/or structure activities, temporary or permanent lighting, or use of percussives, limited to actions that DO NOT cause any additional stressors to the bat species?

Examples: lining roadways, unlighted signage, rail road crossing signals, signal lighting, and minor road repair such as asphalt fill of potholes, etc.

Yes

21. Will the project raise the road profile **above the tree canopy**?

No

22. Are the project activities that are not associated with habitat removal, tree removal/ trimming, bridge and/or structure activities, temporary or permanent lighting, or use of percussives consistent with a No Effect determination in this key?

Automatically answered

Yes, other project activities are limited to actions that DO NOT cause any additional stressors to the bat species as described in the BA/BO

23. General AMM 1

Will the project ensure *all* operators, employees, and contractors working in areas of known or presumed bat habitat are aware of *all* FHWA/FRA/FTA (Transportation Agencies) environmental commitments, including all applicable Avoidance and Minimization Measures?

Yes

24. Lighting AMM 1

Will *all* **temporary** lighting be directed away from suitable habitat during the active season?

Yes

Project Questionnaire

1. Have you made a No Effect determination for *all* other species indicated on the FWS IPaC generated species list?

Des. No. 2001151 Appendix C, Page 42 of 44

Yes

2. Have you made a May Affect determination for *any* other species on the FWS IPaC generated species list?

N/A

Avoidance And Minimization Measures (AMMs)

This determination key result includes the committment to implement the following Avoidance and Minimization Measures (AMMs):

GENERAL AMM 1

Ensure all operators, employees, and contractors working in areas of known or presumed bat habitat are aware of all FHWA/FRA/FTA (Transportation Agencies) environmental commitments, including all applicable AMMs.

LIGHTING AMM 1

Direct temporary lighting away from suitable habitat during the active season.

Des. No. 2001151 Appendix C, Page 43 of 44

Determination Key Description: FHWA, FRA, FTA Programmatic Consultation For Transportation Projects Affecting NLEB Or Indiana Bat

This key was last updated in IPaC on December 02, 2019. Keys are subject to periodic revision.

This decision key is intended for projects/activities funded or authorized by the Federal Highway Administration (FHWA), Federal Railroad Administration (FRA), and/or Federal Transit Administration (FTA), which may require consultation with the U.S. Fish and Wildlife Service (Service) under Section 7 of the Endangered Species Act (ESA) for the endangered **Indiana bat** (*Myotis sodalis*) and the threatened **Northern long-eared bat** (NLEB) (*Myotis septentrionalis*).

This decision key should <u>only</u> be used to verify project applicability with the Service's <u>February 5, 2018, FHWA, FRA, FTA Programmatic Biological Opinion for Transportation Projects</u>. The programmatic biological opinion covers limited transportation activities that may affect either bat species, and addresses situations that are both likely and not likely to adversely affect either bat species. This decision key will assist in identifying the effect of a specific project/activity and applicability of the programmatic consultation. The programmatic biological opinion is <u>not</u> intended to cover all types of transportation actions. Activities outside the scope of the programmatic biological opinion, or that may affect ESA-listed species other than the Indiana bat or NLEB, or any designated critical habitat, may require additional ESA Section 7 consultation.

APPENDIX D: SECTION 106 OF NHPA

From: Kumar. Anuradha
To: Susan Harrinotan
Cc: Christine Meador; Monn. Kyanna; Jennifer Goins; Bales. Ronald; Miller. Shaun.(INDOT); Branioin. Su
Date: Nonday, February 24, 2020 4:19:41 PM
mase001.cno
mase002.cno
mase005.cno
mase005.cno

Susan/Christine:

INDOT CRO has reviewed the information provided to us by HNTB on all of the Advanced MOT projects, which are located within existing public right-of-way. Based upon review of the available scope of work information for all of the projects, we've determined that the following Categories of Minor Projects PA apply to each of the projects below.

1. Pennsylvania Street From 10th Street to St. Clair Street

The proposed project is located in downtown Indianapolis within Center Township in Marion County, Indiana. It extends along Pennsylvania Street between St. Clair Street and 10th Street. The project proposes the removal of 2' left buffer from bike lane and restriping to two 10' lanes and one 11' parking/driving lane, which would allow through traffic during morning peak hours (6 am. To 9 am). This project is adjacent to notable structures and a historic district. The proposed changes would likely be permanent.

A -4: Roadway work associated with surface replacement, reconstruction, rehabilitation, or resurfacing projects, including overlays, shoulder treatments, pavement repair, seal coating, pavement grinding, and pavement marking within previously disturbed soils where replacement, repair, or installation of curbs, curb ramps or sidewalks will not be required) and;

A-5: Repair, in-kind replacement or upgrade of existing lighting, signals, signage, and other traffic control devices in previously disturbed soils.

Please note that due to removal of parking during peak morning hours, this project will likely require public involvement. Coordinate with INDOT Environmental Policy Office.

2. Pennsylvania Street southbound approach to Ohio Street

The proposed project is located in downtown Indianapolis within Center Township in Marion County, Indiana. It extends along Pennsylvania Street between Ohio Street and New York Street. The project proposes the restriping the street to one 10' southbound left lane, three 10' southbound through lanes, a 2' buffer, one 5' green bike lane, a 2' buffer and turning the dedicated bus lane to one 11' shared bus/Southbound right turn lane. The proposed changes would likely be permanent.

A -4: Roadway work associated with surface replacement, reconstruction, rehabilitation, or resurfacing projects, including overlays, shoulder treatments, pavement repair, seal coating, pavement grinding, and pavement marking within previously disturbed soils where replacement, repair, or installation of curbs, curb ramps or sidewalks will not be required) and;
A-5: Repair, in-kind replacement or upgrade of existing lighting, signals, signage, and other traffic control devices in previously disturbed soils.

3. Washington Street at Southeastern Avenue

The proposed project is located in downtown Indianapolis within Center Township in Marion County, Indiana and involves restrictions to turn movements at the intersection of Washington Street and Southeastern Avenue to allow Washington Street to operate unconstrained with restriping and traffic signal head modifications. The eastbound left-turn-lane from Washington Street to Cruse Street and the northbound left-turn-lane from Southeastern Avenue to Washington Street will be permanently removed. Traffic on Southeastern will be diverted approximately 2 blocks to the east State Street in order to be able to travel westbound on Washington Street. The proposed changes would likely be permanent.

A -4: Roadway work associated with surface replacement, reconstruction, rehabilitation, or resurfacing projects, including overlays, shoulder treatments, pavement repair, seal coating, pavement grinding, and pavement marking within previously disturbed soils where replacement, repair, or installation of curbs, curb ramps or sidewalks will not be required) and;

A-5: Repair, in-kind replacement or upgrade of existing lighting, signals, signage, and other traffic control devices in previously disturbed soils.

Please note that due to permanent changes to traffic patterns, this project will likely require public involvement. Coordinate with INDOT Environmental Policy Office.

4. Washington Street at New Jersey Street / East Street

The proposed project is located in downtown Indianapolis within Center Township in Marion County, Indiana. It proposes to restrict turn movements from northbound East Street to westbound Washington Street using signing and signal head modifications; two parking spaces will be removed along Washington Street for a turn lane from westbound Washington Street to northbound New Jersey Street and a mill and overlay of Pearl Street will be required. The proposed changes would likely be permanent.

A -4: Roadway work associated with surface replacement, reconstruction, rehabilitation, or resurfacing projects, including overlays, shoulder treatments, pavement repair, seal coating, pavement grinding, and pavement marking within previously disturbed soils where replacement, repair, or installation of curbs, curb ramps or sidewalks will not be required; and

A-5: Repair, in-kind replacement or upgrade of existing lighting, signals, signage, and other traffic control devices in previously disturbed soils

Please note that due to permanent changes to traffic patterns and loss of a couple of parking spots, this project will likely require public involvement. Coordinate with INDOT Environmental Policy

5. Fall Creek Parkway Corridor

The proposed project is located in downtown Indianapolis within Center Township in Marion County, Indiana. The project proposes to restore the reversible center through lane on East Fall Creek Parkway North Drive between Central (or College) and 30th Street, which had been converted to a left turn lane during prior construction. Restoration of this lane may require upgrading of signage and signal modification.

A -4: Roadway work associated with surface replacement, reconstruction, rehabilitation, or resurfacing projects, including overlays, shoulder treatments, pavement repair, seal coating, pavement grinding, and pavement marking within previously disturbed soils where replacement, repair, or installation of curbs, curb ramps or sidewalks will not be required; and

A-5: Repair, in-kind replacement or upgrade of existing lighting, signals, signage, and other traffic control devices in previously disturbed soils.

6. Raymond Street at Kentucky Avenue

The proposed project is located in Indianapolis within Wayne Township in Marion County, Indiana. The project proposes to install new traffic signal indications and signage at the intersection of Raymond Street and Kentucky Avenue; restripe eastbound right-turn-lane such that the bike lane crosses over to be between the eastbound through lane & eastbound right-turn-lane at the intersection. Paint striped green in crossover and solid green when between Thru/Right turn lanes.

A -4: Roadway work associated with surface replacement, reconstruction, rehabilitation, or resurfacing projects, including overlays, shoulder treatments, pavement repair, seal coating, pavement grinding and pavement marking within previously disturbed soils where replacement, repair, or installation of curbs, curb ramps or sidewalks will not be required; and

A-5: Repair, in-kind replacement or upgrade of existing lighting, signals, signage, and other traffic control devices in previously disturbed soils.

A-5: Repair, in-kind replacement or upgrade of existing lighting, signals, signage, and other traffic control devices in previously disturbed soils); and

7. Raymond Street at Southeastern Avenue

The Indiana Department of Transportation (INDOT) and the Federal Highway Administration (FHWA) intend to proceed with a project involving Raymond Street at Southeastern Avenue in Marion County, Indiana. More specifically, the project is located in Sections 15 and 22, Township 15 North, Range 4 East in Warren Township, Indianapolis, Indiana. The project proposes restriping and signal modification at the intersection, as well as the removal of a portion of the raised center median on Southeastern Avenue, immediately south of the intersection. Changes to street signage may be required. Also, the bump out in the raised median taper for northwest-bound left-turn-lane will be modified slightly to enable left turning vehicle queue to use two-way left-turn-lane.

A-2 All work within interchanges and within medians of divided highways in previously disturbed soils

A-2 an work within interchanges and within meutans of divided ingressions of the work associated with surface replacement, reconstruction, rehabilitation, or resurfacing projects, including overlays, shoulder treatments, pavement repair, seal coating, pavement grinding, and pavement marking within previously disturbed soils where replacement, repair, or installation of curbs, curb ramps or sidewalks will not be required; and

8. I-70 at Harding Street

The Indiana Department of Transportation (INDOT) and the Federal Highway Administration (FHWA) intend to proceed with a project involving Harding Street at 1-70 in Marion County, Indiana. More specifically, the project is located in Section 10, Township 15 North, Range 3 East in Center Township, Indianapolis, Indiana. The project proposes to create dual northbound left turn lanes from Harding Street to the eastbound and westbound 1-70 entrance ramps and lengthen the southbound right turn lane from Harding Street to the westbound 1-70 entrance ramp. The project will include median modification, minor widening within the existing right of way, pavement marking modifications, and signal modifications.

A -2 - All work within interchanges and within medians of divided highways in previously disturbed soils.

A-5: Repair, in-kind replacement or upgrade of existing lighting, signals, signage, and other traffic control devices in previously disturbed soils) apply, thus concluding the Section 106 process for this project.

9. Southport Road at Bluff Road

The Indiana Department of Transportation (INDOT) and the Federal Highway Administration (FHWA) intend to proceed with a project involving the Indiana Rail Road crossing at Southport Road near the intersection of Southport and Bluff Road in Marion County, Indiana. More specifically, the project is located in Sections 10 and 15, Township 14 North, Range 3 in Perry Township, Indiana, Dore project proposes to install an interconnection to allow trains approaching the railroad crossing to preempt the traffic signal at the intersection of Southport Road and Bluff Road. Pavement markings, advanced signage, and railroad signal hardware will be updated as well.

A-8 - Installation of new or modification of existing traffic control devices and systems, including signs, signals, markings, illumination, other warning devices and their supports, to improve safety at railway crossings in previously disturbed soils.

11. I-65 & Keystone NB Ramp Terminal

The Indiana Department of Transportation (INDOT) and the Federal Highway Administration (FHWA) intend to proceed with a project at the I-65 interchange with Keystone Street in Marion County. More specifically, the project is located in Sections 29 and 30, Township 15 North, Range 4 East in the Center Township, Indianapolis, Indiana. The project proposes to add a second westbound left turn lane from the northbound I-65 exit ramp to southbound Keystone Avenue. No trees suitable for the Indiana bat or the northerion Inge-eared bat are present within the project study area; however,

multiple large street trees suitable for roosting by both the Indiana bat and the northern long-eared bat exist in the neighborhood to the north of the project.

A -2 - All work within interchanges and within medians of divided highways in previously disturbed soils.

12. County Line Road at Railroad/Peterman Road

The Indiana Department of Transportation (INDOT) and the Federal Highway Administration (FHWA) intend to proceed with a project involving County Line Road at Railroad/Peterman Road in Marion County and Johnson County. More specifically, the project is located in Sections 22, 23, 26 and 27 in Township 14 North, Range 3 East in Perry Township, Indianapolis, Indiana and White River Township, Greenwood, Indiana. The project proposes to install a new traffic signal at the intersection of County Line Road with Railroad/Peterman Road and a railroad interconnection with the adjacent Indiana Rail Road crossing of County Line Road.

A -8: Installation of new or modification of existing traffic control devices and systems, including signs, signals, markings, illumination, other warning devices and their supports, to improve safety at railway crossinas in previously disturbed soils.

This review concludes the Section 106 process for these projects. Please note that CRO does not complete MPPA determinations for Category A projects, but you may include this email in the PCE and/or CE to document correspondence with our office.

As always, please let us know if the proposed scope of work changes for any of these projects so we can ensure that clearance of the project under Category A of the Minor Projects PA is still appropriate.

Anuradha V. Kumar

Manager, Cultural Resources Office Environmental Services Indiana Department of Transportation Indianapolis, IN 46204 Desk: 317-234-5168

Cell: 317-703-9996

f y NextLevel

**Updated Historic Property Report (HPR) guidelines can be found here

From: Susan Harrington [mailto:sharrington@HNTB.com]

Sent: Tuesday, February 11, 2020 6:48 PM

To: Kumar, Anuradha <akumar@indot.IN.gov>

Cc: Christine Meador < CMeador @HNTB.com>; Moon, Kyanna < KMoon1@indot.IN.gov>; Jennifer Goins < JGoins@HNTB.com>; Bales, Ronald < rbales@indot.IN.gov>

Subject: RE: MPPA Determinations - Advanced MOT Spot Projects - Lead Des No 1902693

**** This is an EXTERNAL email. Exercise caution. DO NOT open attachments or click links from unknown senders or unexpected email. ****

Here are graphics for the remaining projects.

Susan Harrington

Scientist III
Tel (317) 917-5233 Cell (317) 902-0672 Email sharrington@hr

HNTB CORPORATION

114 Manument Circle, Suite 1200 | Indianapolis, IN 46204 | hntb.com

■ 100+ YEARS OF INFRASTRUCTURE SOLUTIONS



From: Susan Harrington

Sent: Tuesday, February 11, 2020 6:45 PM

To: 'akumar@indot.IN.gov' akumar@indot.IN.gov

Cc: Christine Meador < CMeador@HNTB.com>; Moon, Kyanna' < KMoon1@indot.IN.gov>; Jennifer Goins < IGoins@HNTB.com>; Bales, Ronald < rbales@indot.IN.gov> Subject: FW: MPPA Determinations - Advanced MOT Spot Projects - Lead Des No 1902693

Per our phone call last week, we are submitting specific project information to you for eleven MPPA determinations. I've attached graphics for projects 1-6 to this email and will send graphics for the rest of the projects separately. We are still waiting on individual Des. Numbers for each project; however, the lead Des. Number is 1902693. As you may know, these projects are on a tight schedule, with some of the projects being targeted for environmental document submittal by the end of February. Please let us know if you need any additional information to help accelerate your review

1. Pennsylvania Street From 10th Street to St. Clair Street

The Indiana Department of Transportation (INDOT) and the Federal Highway Administration (FHWA) intend to proceed with a project involving Pennsylvania Street from 10th Street to Saint Clair Street in downtown Indianapolis, Marion County. More specifically, the project is located in Section 1, Township 15 North, Range 3 East and in Section 36, Township 16 North, Range 3 East in Center Township, Indianapolis, Indiana. The project proposes to restripe and remove 30 parking spaces during the AM peak travel time (6 am to 9am each weekday). The parking spaces on the eastern side of Pennsylvania Street will be signed for no parking from 6:00 am to 9:00 am and restriped to allow through traffic turning the morning peak hours. This project is adjacent to notable structures and a historic district. This project appears to qualify for the MPPA categories A-4 and A-5. However, it may require full section 106 due to loss of parking.

$2. \ \ Pennsylvania\ Street\ southbound\ approach\ to\ Ohio\ Street$

The Indiana Department of Transportation (INDOT) and the Federal Highway Administration (FHWA) intend to proceed with a project involving the Pennsylvania Street southbound approach to Ohio Street in Marion County, Indiana. More specifically, the project is located in Section 1, Township 15 North, Range 3 East in the city of Indianapolis. The project proposes to remove the dedicated bus lane and restripe the lane to a right turn lane. This project is adjacent to a historic district. It appears to qualify for the MPPA categories A-4 and A-5.

3. Washington Street at Southeastern Avenue

The Indiana Department of Transportation (INDOT) and the Federal Highway Administration (FHWA) intend to proceed with a project involving Washington Street at Southeastern Avenue in Marion County. More specifically, the project is located in Section 1, Township 15 North, Range 3 East in Center Township, Indianapolis, Indiana. The project proposes to restrict turn movements at the intersection of Washington Street and Southeastern Avenue with restriping and traffic signal head modifications. Traffic will be diverted approximately 2 blocks to the east. This project is adjacent to a historic district. It appears to meet MPPA categories A-4 and A-5

4. Washington Street at New Jersey Street / East Streets

The Indiana Department of Transportation (INDOT) and the Federal Highway Administration (FHWA) intend to proceed with a project involving Washington Street at New Jersey Street and East Street in Marion County. More specifically, the project is located in Section 1, Township 15 North, Range 3 East and in Section 7, Township 15 North Range 4 East in Center Township, Indianapolis, Indiana. The project proposes to restrict turn movements from northbound East Street to westbound Washington Street using signing and signal head modifications; two parking spaces will be removed along Washington Street for a turn lane from westbound Washington Street to northbound New Jersey Street and a mill and overlay of Pearl Street will be required. This project is adjacent to a notable structure. This project appears to qualify for the MPPA categories A-4 and A-5. However, it may require full section 106 due to loss of parking.

5. Fall Creek Parkway Corridor

The Indiana Department of Transportation (INDOT) and the Federal Highway Administration (FHWA) intend to proceed with a project involving East Fall Creek Parkway North Drive between Central Avenue and East 30th Street in Marion County. More specifically, the project is located in Sections 24 and 25, Township 16 North, Range 3 East in Center Township, Indianapolis, Indiana. The project proposes to restore the reversible center through lane on East Fall Creek Parkway North Drive, which had been converted to a left turn lane during prior construction. Restoration of this lane may require upgrading of signage and signal modification. This project is within a historic district but may qualify for MPPA category A-4 and A-5.

6. Raymond Street at Kentucky Avenue

The Indiana Department of Transportation (INDOT) and the Federal Highway Administration (FHWA) intend to proceed with a project involving Raymond Street at Kentucky Avenue in Marion County. More specifically, the project is located in Section 21, Township 15 North, Range 3 East in Wayne Township, Indianapolis, Indiana, The project proposes to install new traffic signal indications and signage. There are several contributing structures in the area and there may be changes to street signage. This project appears to qualify for MPPA category A-4 or B-1.

7. Raymond Street at Southeastern Avenue

The Indiana Department of Transportation (INDOT) and the Federal Highway Administration (FHWA) intend to proceed with a project involving Raymond Street at Southeastern Avenue in Marion County, Indiana. More specifically, the project is located in Sections 15 and 22, Township 15 North, Range 4 East in Warren Township, Indianapolis, Indiana. The project proposes restriping and signal modification at the intersection, as well as the removal of a portion of the raised center median on Southeastern Avenue, immediately south of the intersection. There are several contributing structures in the area and there is a potential historic district to the northeast of this intersection. Changes to street signage may be required. This project appears to qualify for MPPA category A-4 or B-1.

8. I-70 at Harding Street

The Indiana Department of Transportation (INDOT) and the Federal Highway Administration (FHWA) intend to proceed with a project involving Harding Street at 1-70 in Marion County, Indiana. More specifically, the project is located in Section 10, Township 15 North, Range 3 East in Center Township, Indianapolis, Indiana. The project proposes to create dual northbound left turn lanes from Harding Street to the eastbound and

westbound I-70 entrance ramps and lengthen the southbound right turn lane from Harding Street to the westbound I-70 entrance ramp. The project will include median modification, minor widening within the existing right of way, pavement marking modifications, and signal modifications. This project appears to qualify for MPPA category A-2.

9. Southport Road at Bluff Road

The Indiana Department of Transportation (INDOT) and the Federal Highway Administration (FHWA) intend to proceed with a project involving the Indiana Rail Road crossing at Southport Road near the intersection of Southport and Bluff Road in Marion County, Indiana. More specifically, the project is located in Sections 10 and 15, Township 14 North, Range 3 in Perry Township, Indianapolis, Indiana. The project proposes to install an interconnection to allow trains approaching the railroad crossing to preempt the traffic signal at the intersection of Southport Road and Bluff Road. Pavement markings, advanced signage, and railroad signal hardware will be updated as well. This project appears to qualify for MPPA category A-8.

$11. \ \ \text{I-65 \& Keystone NB Ramp Terminal}$

The Indiana Department of Transportation (INDOT) and the Federal Highway Administration (FHWA) intend to proceed with a project at the I-65 interchange with Keystone Street in Marion County. More specifically, the project is located in Sections 29 and 30, Township 15 North, Range 4 East in the Center Township, Indiana, The project proposes to add a second westbound left turn lane from the northbound I-65 exit ramp to southbound Keystone Avenue. No trees suitable for the Indiana bat on Ing-eared bat he project Study area; however, multiple large street trees suitable for roosting by both the Indiana bat and the northern long-eared bat exist in the neighborhood to the north of the project. This project appears to qualify for MPPA category A-2.

12. County Line Road at Railroad/Peterman Road

The Indiana Department of Transportation (INDOT) and the Federal Highway Administration (FHWA) intend to proceed with a project involving County Line Road at Railroad/Peterman Road in Marion County and Johnson County. More specifically, the project is located in Sections 22, 23, 26 and 27 in Township 14 North, Range 3 East in Perry Township, Indianapolis, Indiana and White River Township, Greenwood, Indiana. The project proposes to install a new traffic signal at the intersection of County Line Road with Railroad/Peterman Road and an interconnection with the adjacent Indiana Rail Road crossing of County Line Road. This project appears to qualify for MPPA category A-8.

Thank you! Susan

Susan Harrington Scientist III Tel (317) 917-5233 Cell (317) 902-0672 Email sharrington@hntlb.com

HNTB CORPORATION

444 Monument Circle, Suite 1200 | Indianapolis, IN 46204 | hntb.com

■ 100+ YEARS OF INFRASTRUCTURE SOLUTIONS



This e-mail and any files transmitted with it are confidential and are intended solely for the use of the individual or entity to whom they are addressed. If you are NOT the intended recipient and receive this communication, please delete this message and any attachments. Thank you.

APPENDIX E: ENDANGERED AND THREATENED SPECIES LIST

Des. No. 2001151

unranked

Appendix E, Page 1 of 3

Indiana County Endangered, Threatened and Rare Species List

County: Marion

Species Name		Common Name	FED	STATE	GRANK	SRANK
Mollusk: Bivalvia (Mussels)						
Cyprogenia stegaria		Eastern Fanshell Pearlymussel	LE	SE	G1Q	S1
Epioblasma obliquata perobliqua	White catspaw	LE	SE	G1T1	SX	
pioblasma rangiana		Northern Riffleshell	LE	SE	G2	S1
pioblasma triquetra		Snuffbox	LE	SE	G3	S1
usconaia subrotunda		Longsolid	C	SX	G3	SX
ampsilis fasciola		Wavyrayed Lampmussel		SSC	G5	S3
bovaria subrotunda		Round Hickorynut	C	SE	G4	S1
lethobasus cicatricosus		White Wartyback	LE	SX	G1	SX
lethobasus cooperianus		Orangefoot Pimpleback	LE	SX	G1	SX
lethobasus cyphyus		Sheepnose	LE	SE	G3	S1
leurobema clava		Clubshell	LE	SE	G1G2	S1
leurobema plenum		Rough Pigtoe	LE	SE	G1	S1
leurobema rubrum		Pyramid Pigtoe		SX	G2G3	SX
tychobranchus fasciolaris		Kidneyshell		SSC	G4G5	S2
luadrula cylindrica cylindrica		Rabbitsfoot	LT	SE	G3G4T3	S1
oxolasma lividus		Purple Lilliput	C	SSC	G3Q	S2
enustaconcha ellipsiformis		Ellipse		SSC	G4	S2
illosa lienosa		Little Spectaclecase		SSC	G5	S3
sect: Hymenoptera ombus affinis		Rusty-patched Bumble Bee	LE	SE	G1	S1
sect: Lepidoptera (Butterflies & Moths) yperaeschra georgica		A Prominent Moth			G5	S2
isect: Neuroptera i <mark>syra sp. 1</mark>		Indiana Spongilla Fly		ST	GNR	S2
ish ercina evides		Gilt Darter		SE	G4	S1
mphibian ecturus maculosus		Common mudpuppy		SSC	G5	S2
teptile						
l <mark>emmys guttata</mark>		Spotted Turtle	C	SE	G5	S2
lonophis kirtlandii		Kirtland's Snake		SE	G2	S2
mydoidea blandingii		Blanding's Turtle	C	SE	G4	S2
hamnophis butleri		Butler's Garter Snake		SE	G4	S1
ird						
imophila aestivalis		Bachman's Sparrow			G3	SXB
rdea alba		Great Egret		SSC	G5	S1B
<mark>artramia longicauda</mark>		Upland Sandpiper		SE	G5	S3B
otaurus lentiginosus		American Bittern		SE	G5	S2B
ndiana Natural Heritage Data Center Division of Nature Preserves Indiana Department of Natural Resources This data is not the result of comprehensive county urveys.	Fed: State: GRANK: SRANK:	LE = Endangered; LT = Threatened; C = candi SE = state endangered; ST = state threatened; S SX = state extirpated; SG = state significant; W Global Heritage Rank: G1 = critically imperile globally; G4 = widespread and abundant globa globally; G? = unranked; GX = extinct; Q = un State Heritage Rank: S1 = critically imperiled in	SR = state rare; SS/ VL = watch list d globally; G2 = in lly but with long to neertain rank; T = i	C = state specie mperiled globall erm concerns; G taxonomic subu	s of special concer y; G3 = rare or un 5 = widespread ar nit rank	common nd abundant
Des No. 2001151		G4 = widespread and abundant in state but with state; SX = state extirpated; B = breeding statusuranked	h long term concer	n; SG = state si	gnificant; SH = his	storical in ding status

Indiana County Endangered, Threatened and Rare Species List

County: Marion

Species Name		Common Name	FED	STATE	GRANK	SRANK	
Buteo platypterus		Broad-winged Hawk		SSC	G5	S3B	
Certhia americana		Brown Creeper			G5	S2B	
Chordeiles minor		Common Nighthawk		SSC	G5	S4B	
Falco peregrinus		Peregrine Falcon		SSC	G4	S2B	
Haliaeetus leucocephalus		Bald Eagle		SSC	G5	S2	
Helmitheros vermivorus		Worm-eating Warbler		SSC	G5	S3B	
Ixobrychus exilis		Least Bittern		SE	G5	S3B	
Lanius Iudovicianus		Loggerhead Shrike		SE	G4	S3B	
Mniotilta varia		Black-and-white Warbler		SSC	G5	S1S2B	
Nycticorax nycticorax		Black-crowned Night-heron		SE	G5	S1B	
Pandion haliaetus		Osprey		SSC	G5	S1B	
Rallus elegans		King Rail		SE	G4	S1B	
Setophaga cerulea		Cerulean Warbler		SE	G4	S3B	
Setophaga citrina		Hooded Warbler		SSC	G5	S3B	
Sitta canadensis				SSC	G5	S1B	
		Red-breasted Nuthatch			G5	316	
Mammal Lasiurus borealis		Eastern Red Bat		SSC	G3G4	S4	
Myotis lucifugus			C	SE	G3	S2	
Myotis septentrionalis		Little Brown Bat	LT	SE	G1G2	S2S3	
Myotis sodalis		Northern Long Eared Bat Indiana Bat	LE	SE	G2	S1	
Taxidea taxus			LE	SSC	G2 G5	S2	
		American Badger		SSC	G5	32	
Vascular Plant Chelone obliqua var. speciosa		Rose Turtlehead		WL	G4T3	S3	
Deschampsia cespitosa	Tufted Hairgrass	SR	G5	S3			
Hydrastis canadensis		Golden Seal		WL	G3G4	S3	
Juglans cinerea		Butternut		ST	G4	S2	
Melanthium virginicum				SE	G5	S1	
		Virginia Bunchflower		WL	G3G4	S3	
Panax quinquefolius Poa wolfii		American Ginseng			G4	S3	
		Wolf Bluegrass		SR		S2	
Rubus odoratus Trife livro da la rife rusa		Purple Flowering Raspberry	ST	G5 G3	S1		
Trifolium stoloniferum		Running Buffalo Clover	LE	SE	U3	51	
High Quality Natural Community Forest - flatwoods central till plain		Central Till Plain Flatwoods		SG	G3	S2	
Forest - floodplain mesic		Mesic Floodplain Forest		SG	G3?	S1	
Forest - floodplain wet		·		SG	G3?	S3	
Forest - floodplain wet-mesic		Wet Floodplain Forest		SG	G3?	S3	
Forest - upland dry-mesic Central Till Plain		Wet-mesic Floodplain Forest		SG	GNR	S2	
Tolest - upland dry-mesic Central Till Flam	ı	Central Till Plain Dry-mesic Upland Forest		30	GNK	32	
Forest - upland mesic Central Till Plain		Central Till Plain Mesic Upland Forest		SG	GNR	S3	
Indiana Natural Heritage Data Center Division of Nature Preserves Indiana Department of Natural Resources This data is not the result of comprehensive county surveys.	LE = Endangered; LT = Threatened; C = candidate; PDL = proposed for delisting SE = state endangered; ST = state threatened; SR = state rare; SSC = state species of special concern; SX = state extirpated; SG = state significant; WL = watch list Global Heritage Rank: G1 = critically imperiled globally; G2 = imperiled globally; G3 = rare or uncommon globally; G4 = widespread and abundant globally but with long term concerns; G5 = widespread and abundant globally; G? = unranked; GX = extinct; Q = uncertain rank; T = taxonomic subunit rank State Heritage Rank: S1 = critically imperiled in state; S2 = imperiled in state; S3 = rare or uncommon in state;						
	SRANK:	G4 = widespread and abundant in state but with state: SX = state extirpated: B = breeding status:	long term concert	n; SG = state sig	gnificant; SH = h	istorical in	

state; SX = state extirpated; B = breeding status; S? = unranked; SNR = unranked; SNA = nonbreeding status

Des. No. 2001151

Appendix E, Page 2 of 3

Page 3 of 3 05/09/2019

Indiana County Endangered, Threatened and Rare Species List

County: Marion

Species Name	Common Name	FED	STATE	GRANK	SRANK	
Wetland - fen	Fen		SG	G3	S3	
Wetland - marsh	Marsh		SG	GU	S4	

Indiana Natural Heritage Data Center
Division of Nature Preserves
Indiana Department of Natural Resources
This data is not the result of comprehensive county
surveys.

LE = Endangered; LT = Threatened; C = candidate; PDL = proposed for delisting Fed: State: SE = state endangered; ST = state threatened; SR = state rare; SSC = state species of special concern;

 $SX = state \ extirpated$; $SG = state \ significant$; $WL = watch \ list$

Global Heritage Rank: G1 = critically imperiled globally; G2 = imperiled globally; G3 = rare or uncommon globally; G4 = widespread and abundant globally but with long term concerns; G5 = widespread and abundant

globally; G? = unranked; GX = extinct; Q = uncertain rank; T = taxonomic subunit rank

SRANK: State Heritage Rank: S1 = critically imperiled in state; S2 = imperiled in state; S3 = rare or uncommon in state; G4 = widespread and abundant in state but with long term concern; SG = state significant; SH = historical in

state; SX = state extirpated; B = breeding status; S? = unranked; SNR = unranked; SNA = nonbreeding status

unranked Des. No. 2001151 Appendix E, Page 3 of 3

GRANK:

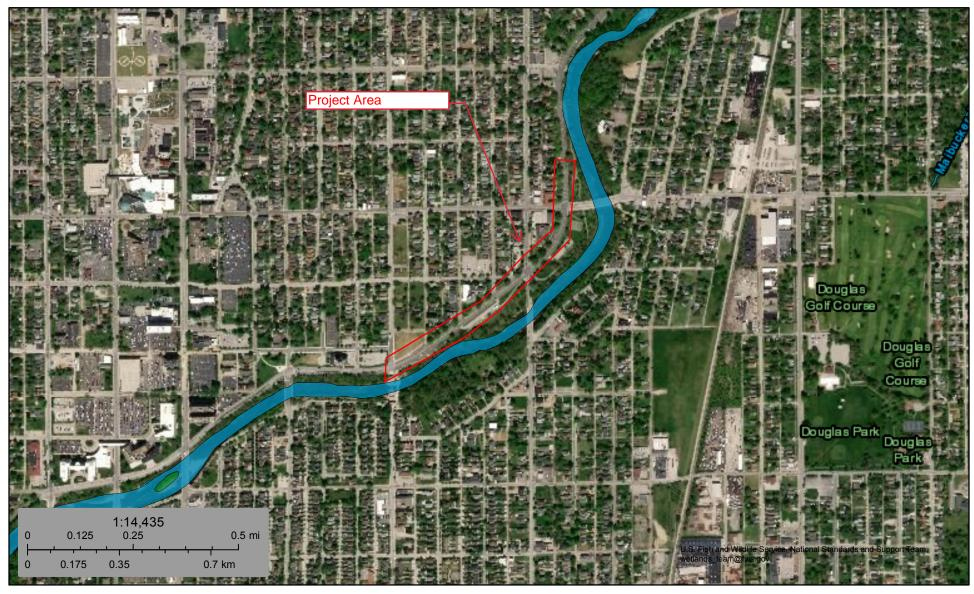
APPENDIX F: WATER RESOURCE MAPPING

PISH A WHOLIPE SERVICE

U.S. Fish and Wildlife Service

National Wetlands Inventory

Des. No. 2001151



March 19, 2020

Wetlands

Estuarine and Marine Deepwater

Estuarine and Marine Wetland Des. No. 2001151 Freshwater Emergent Wetland

Freshwater Forested/Shrub Wetland

Freshwater Pond

Lake

Other

Riverine

This map is for general reference only. The US Fish and Wildlife Service is not responsible for the accuracy or currentness of the base data shown on this map. All wetlands related data should be used in accordance with the layer metadata found on the Wetlands Mapper web site.



Indiana Floodplain Information Portal Report

Point of Interest

Approximate Address: 3010 North NEW JERSEY ST INDIANAPOLIS, IN 46205

Effective Flood Zone:

Χ

Preliminary Flood Zone:

N/A

Best Available Flood Zone:

Approximate Flood Elevation:

710.1ft NAVD88

Source:

Zone AE Profile Conversion

Nearest Stream:

FALL CREEK

Map Legend

Point of Interest



Nearest Point on Stream

Best Available Flood Zone

FEMA Zone AE Floodway

DNR Detailed Floodway

DNR Approximate Floodway

FEMA Zone A

FEMA Zone AE

DNR Detailed Fringe

DNR Approximate Fringe

🔃 Additional Floodplain Area

FEMA Protected by Levee

FEMA Floodplain - Ponding (Depth)

FEMA Floodplain - Sheet Flow (Depth)

Site Map with Best Available Flood Zone



Approximate scale 1:9,600

APPENDIX G: PUBLIC INVOLVEMENT

Information to be added after Public Involvement

APPENDIX H: AIR QUALITY

Indiana Department of Transportation (INDOT)

SPONSOR	CONTR ACT # / LEAD DES	STIP NAME	ROUTE	WORK TYPE	LOCATION	DISTRICT	MILES	FEDERAL CATEGORY	Estimated Cost left to Complete Project*	PROGRAM	PHASE	FEDERAL	MATCH	2020	2021	2022	2023	2024
arious County					-													
diana Department f Transportation	1902012	A 18	VA VARI	Guardrail Attenuators, New Or Modernize	Various Locations Throughout the Fort Wayne District.	Fort Wayne	0	STBG	\$2,338,384.00	Safety ROW	RW	\$200,000.00	\$50,000.00				\$250,000.00	
										Safety Consulting	PE	\$800,000.00	\$200,000.00	\$500,000.00	\$500,000.00			
										Safety Construction	CN	\$870,707.20	\$217,676.80					\$1,088,384.0
omments:NO MPO	for DES 190	2012. Add	ding PE for	\$500,000 to FY 2020 and	\$500,000 to FY 2021, RW for \$250	000 to FY 2023, and C	N for \$1,088	,384 Phase is illustrati	ve of FY 2024.									
diana Department Transportation	1902897	A 18	VA VARI	Guardrail Attenuators, New Or Modernize	FY 2023, Various Locations within the Fort Wayne District.	Fort Wayne	0	STBG	\$1,200,000.00	Safety Consulting	PE	\$160,000.00	\$40,000.00	\$30,000.00	\$170,000.00			
							ı			Safety Construction	CN	\$800,000.00	\$200,000.00				\$1,000,000.00	
omments:NO MPO.	DES 19028	97 add PE	to FY 202	20 for \$30,000 and FY 202	21 for \$170,000, CN to FY 2023 for \$	1,000,000.					<u>'</u>	L L						
diana Department Transportation	41252 / 1801399	A 18	VA VARI	Traffic Signal Visibility Improvements	Various Locations Within the Vincennes District	Vincennes	0	STBG	\$260,486.00	Safety Construction	CN	\$208,388.80	\$52,097.20		\$260,486.00			
omments:Adding FY	(21 CN fund	ing of \$26	0.486.00 F	EMPO resolution #20-24 T	TIP-08 approved 3/12/2020, AQC Ex	empt 3/5/2020.					1		L				1	
diana Department Transportation	41269 / 1801411			Lighting Installation / Maintenance	Lighting at I69 and US41 Interchange	Vincennes	0	STBG	\$1,489,159.00	Safety Consulting	PE	\$68,305.60	\$17,076.40	\$85,382.00				
							ı		1	Safety Construction	CN	-\$120,000.00	-\$30,000.00		(\$150,000.00)			
omments:Adding PE	funds for F	Y20 for \$8	35,382.00.	Subtracting CN funds for	FY21 for \$150,000.00. EMPO TIP R	esolution letter for CN d	leduction dat	ed 1/10/2020. EMPO	TIP Resolution lette	er for PE dated 3/5/20	020. AQC Ex	cempt 01/09/2020.	L		<u> </u>			
diana Department Transportation	42676 / 2000015	A 18	VA VARI	Patch And Rehab Pavement	IDIQ Various Locations Throughout the LaPorte District	LaPorte	0	Multiple	\$1,000,000.00	Road Construction	CN	\$800,000.00	\$200,000.00		\$1,000,000.00			
omments:MACOG a	approved Re	solution 0	8-20 on 3/1	11/20, FY21 CN \$1,000,00	00. AQC Exempt 1/29/20.	1			1	1	-	l l						
diana Department	42751 / 1900459	A 18	VA VARI	Repair Or Replace Lighting	Various Highway LED Lighting Locations Within the Fort Wayne District	Fort Wayne	0	STBG	\$2,582,687.00	Safety Construction	CN	\$2,066,149.60	\$516,537.40		\$2,582,687.00			
Transportation		59 Adding	CN to FY	2021 for \$2,582,687.	-		•		-	•	-		<u>_</u>		-			
·	DES 19004			O. T. D. 105	Advance design work	Greenfield	0	Multiple	\$3,793,515.00	Road Consulting	PE	\$1,307,708.00	\$326,927.00	\$1,634,635.00	\$0.00			
Transportation comments:NO MPO. Idiana Department Transportation	DES 19004 42856 / 1902693		MS MIS	Other Type Project (Mi scellaneous)	locations 2, 6, 7, 9, 12			·										

Des. No. 2001151 is included under Lead Des. No. 1902693

2021: \$6,522,053.00

2022:

Page 45 of 52 Report Created:3/18/2020 3:06:14PM

Match: \$2,222,090.80

Federal: \$8,888,363.20

2020: \$2,250,017.00

Des. No. 2001151 Appendix H, Page 1 of 1

2023: \$1,250,000.00

2024: \$1,088,384.00

^{*}Estimated Costs left to Complete Project column is for costs that may extend beyond the four years of a STIP. This column is not fiscally constrained and is for information purposes.

APPENDIX I: ADDITIONAL STUDIES

Land and Water Conservation Fund (LWCF) County Property List for Indiana (Last Updated December 2019)

ProjectNumber	SubProjectCode	County	Property
1800048	1800048	Marion	Eagle Creek Park, Nature
			Preserve, and Peace Learn
1800072	1800072	Marion	Martin Luther King Park Eagle Creek Park, Nature
1800088	1800088	Marion	Preserve, and Peace Learn
1800114	1800114	Marion	Eagle Creek Golf Course
1800167	1800167	Marion	Eagle Creek Park, Nature
1800185	1800185	Marion	Preserve, and Peace Learn German Church & 30th St Park
1800222	1800222	Marion	Southwestway Park
1800245	1800245	Marion	Lawrence Community Park
1800247	1800247	Marion	Ft. Harrison S.P. Dog Park (old Fall Creek Park)
1800307	1800307	Marion	Washington Park
1800307.1	1800307.1	Marion	16TH AND FRANKLIN PARK (GREENE PARK)
1800330	1800330	Marion	Riverside Park, Aquatic Center
1800369	1800369M	Marion	Ft. Harrison S.P. Dog Park (old Fall Creek Park)
1800384	1800384	Marion	Sarah T. Bolton Park
1800401	1800401A	Marion	Eagle Creek Firing Range
1800401	1800401B	Marion	Eagle Crest
1800401.1	1800401	Marion	Cancer Park
1800401.2	1800401.2A	Marion	Starling Nature Sanctuary at Eagle Creek
1800401.2	1800401.2B	Marion	Wish Park
1800401.3	1800401.3	Marion	Cancer Park
1800401.4	1800401.4	Marion	Krannert Park
1800404	1800404	Marion	Major Taylor Velodrome & Lake Sullivan
1800459	1800459	Marion	Fall Creek Parkway, Fall Creek Corridor Ph.III
1800467	1800467	Marion	Hartman Park/Beech Grove Little League
1800478	1800478	Marion	Oaklandon Play Park
1800505	1800505	Marion	Fall Creek Parkway, Fall Creek Corridor Ph.III
1800541	1800541	Marion	Southwestway Park
1800600	1800600	Marion	Southport Park
1800617	1800617	Marion	Fort Benjamin Harrison Civic Plaza
1800635	1800635	Marion	Leonard Park
1800328	1800328	Various*	Heritage program
1800594	1800594	Various*	Brown County State Park and Versailles State Park
1800611	1800611	Various*	Whitewater Memorial State Park/Salamonie Reservoir
1800626	1800626	Various*	Brown County S.P., Indiana Dunes S.P. and Cataract Falls SRA

Please note, some of the property names are cut off on the ends due to character limits

Also, park names may have changed and is not reflected on the list.

*Various - this may include multiple sites in multiple counties and should always be included in your searches by county.

Des. No. 2001151 Appendix I, Page 1 of 1