Public Information Meeting

US 31 Limited Access Project

SR 38 Hamilton County to SR 931 Tipton County

Meeting No. 1
Tuesday, September 1st, 2020





Agenda

- PROJECT TEAM
- WELCOME/ OPENING REMARKS
- PUBLIC INFORMATION MEETING
- ENVIRONMENTAL PROCESS
- PROJECT OVERVIEW
 - Project Limits
 - Existing Corridor
 - Project Need and Purpose
 - Preliminary Plan
- PROJECT SCHEDULE
- NEXT STEPS
- FEEBACK





PROJECT TEAM OVERVIEW US 31 Limited Access

SR 38- SR 931



Jennifer Beck

INDOT Project Manager, Greenfield District jbeck@indot.in.gov
317-525-4995



Andrea Langille
Project Manager & Road Design
Butler, Fairman and Seufert, Inc
alangille@bfsengr.com
317-713-4615





Ben Butz

Bridge Design

Butler, Fairman and Seufert, Inc

bbutz@bfsengr.com

317-713-4615



PROJECT TEAM OVERVIEW US 31 Segments -Design Lead

- US 31 and 236th Street Interchange
- US 31 and 276th Street Interchange



 US 31 and Norfolk Southern RR Grade Separation



 US 31 Limited Access Upgrade from SR 38 to 236th Street







Welcome

Thank you for taking time out of your day to partner with INDOT on the US 31 Limited Access Upgrade. Your feedback is <u>valuable and critical</u> to the success of this project!





US 31 Limited Access Public Information Meeting

- Purpose of Meeting
 - Share information about the project
 - Provide feedback
 - Ask Questions





US 31 Limited Access Feedback

Ways to provide feedback



• Fill out a comment form



• Email team member



Call a team member



Visit INDOT website

Please Submit comments by Sept 30, 2020





US 31 Limited Access Environmental Document

NEPA - National Environmental Policy Act of 1970

- Required for all federally funded highway improvements
- Level of review based on location and scope

Levels:

Categorical Exclusion < Environmental Assessment* < Environmental Impact Statement

*This project will be processed as an Environmental Assessment (EA)





US 31 Limited Access

Environmental Document

GENERAL PROCESS

Verify Purpose and Need (P&N) of Project

Consider Alternatives to meet P&N

(including "Do Nothing")

Assess resources present

• Social, economic, cultural and natural resources





US 31 Limited Access

Environmental Document

GENERAL PROCESS

Coordinate with local/state/federal resource agencies

Form Community Advisory Committees & hold meetings

Schedule public information meetings & get feedback

Select Preferred Alternative





US 31 Limited Access

Environmental Document

GENERAL PROCESS

- Design to avoid / minimize / mitigate for project impacts
- Hold Public Hearing for Preferred Alternative
- Finalize plans based on public hearing input
- Obtain Environmental Assessment (EA) approval from FHWA / "FONSI" - Finding of No Significant Impact



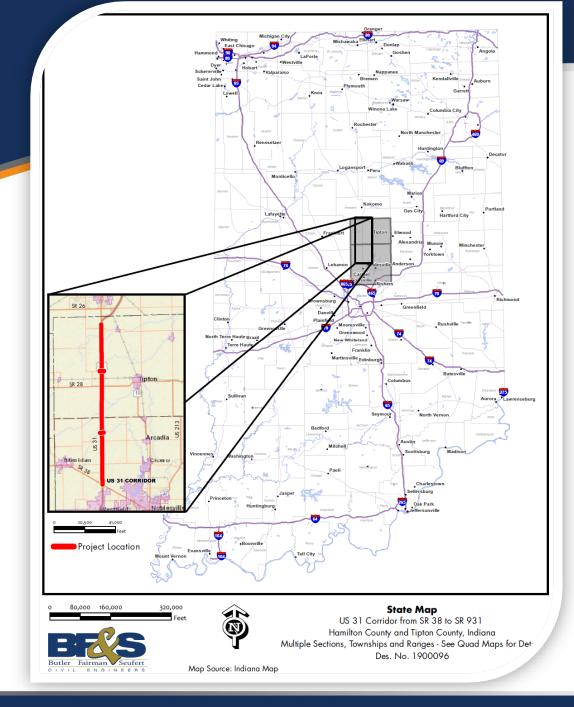


Project Location

US 31 LIMITED ACCESS

SR 38 - Hamilton County to SR 931-Tipton County

Approximately 20 miles







Existing Condition US 31 SR 38- SR 931

- Four Lane Principal Arterial
- Grass median
- Design Speed 60 mph
- AADT 25,000 32,000 VPD
- 27 intersecting roadways
 - AADT 200-3000 VPD







Existing Condition Hamilton County

- US 31 Limited access from I-465 to SR 38
- Proposed project limits US 31 from SR 38 to 296th Street
 - approximately 8.5 miles
 - 1 signalized intersection (236th Street)
 - 10 unsignalized intersections
 - 27 residential drives
 - 7 business accesses



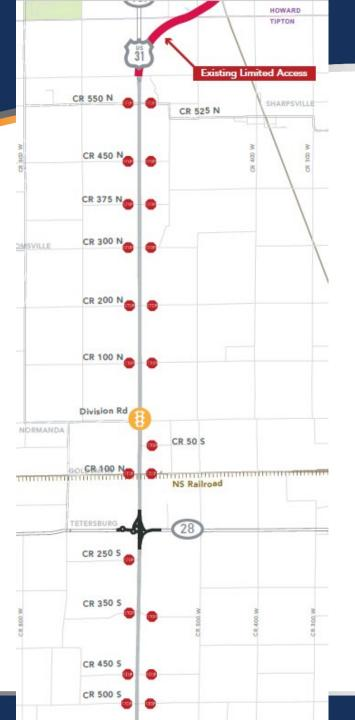




Existing Condition Tipton County

- Limited access from SR 931 in Tipton County to CR 450 N in Howard County
- Proposed project limits US 31 from CR 600 S to SR 931
 - approximately 11.5 miles
 - 1 interchange (SR 28)
 - 1 signalized intersection
 - Division Road
 - 12 unsignalized intersection
 - 1 at-grade railroad crossing
 - 60 residential drives
 - 3 business accesses







Project Need



- The **need** for the project derives from the high rate of accidents occurring along the corridor.
 - Accident data collected between 2014-2016 concluded:
 - Hamilton County averages 5.96 accidents per mile per year
 - 152 crashes involving 244 cars and 21 trucks
 - Resulting in 53 injuries
 - Tipton County averages 6.83 accidents per mile per year
 - 244 crashes involving 266 cars and 29 trucks
 - Resulting in 72 injuries and 5 fatalities
 - 86 % of these crashes occurred within 1000 feet of an intersection

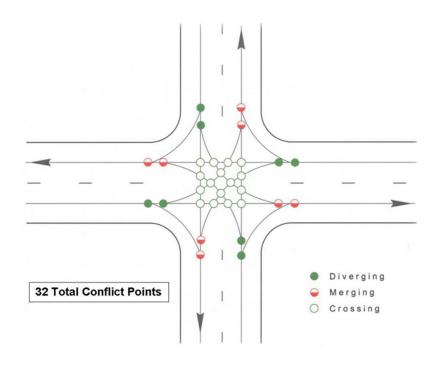




Project Need

 Intersections are planned points of conflict in roadway systems.

 The Federal Highway Administration's (FHWA) studies indicate 25% of traffic fatalities and roughly 50% of traffic injuries are attributed to intersections.







Project Purpose

The **purpose** of the project is to <u>improve safety and reduce traffic</u> <u>accident</u> along the corridor by converting US 31 to a Limited Access Corridor and implementing other crash modification measures:

- Removing at-grade intersections along US 31
- Removing residential and commercial drives along US 31
- Providing access to US 31 at interchanges
- Constructing overpasses to maintain cross community connectivity
- Closing unnecessary median opens
- Installing median cable barrier





Safety Benefits

- Aligns with current treatments to north and south
 - Providing more consistent driver expectations
- Limits the number of conflict points at intersections
 - Reducing the frequency and severity of crashes
 - Improving the overall operation and mobility of US 31
- Eliminates the need for school buses to be on US 31





Other Impacts

- New traffic patterns to access US 31
 - Additional travel to access US 31
 - Additional traffic on local roads
- Potential increase in emergency vehicle response times
- Loss of access to residences and business along US 31





Preliminary Proposed Condition Hamilton County

- 3 proposed interchanges
- 3 proposed overpasses
- 6 proposed cul-de-sacs

Intersecting Roadway	Intersection Treatment	Approx. Miles from previous intersection
SR 38	Existing Interchange	
216th Street	Proposed Cul-de-sac	0.5
226th Street	Proposed Overpass	1
236th Street	Proposed Interchange	1
241st Street	Proposed Cul-de-sac	0.5
246th Street	Proposed Cul-de-sac	0.5
256th Street	Proposed Cul-de-sac	1
266th Street	Proposed Overpass	1
276th Street	Proposed Interchange	1
281st Street	Proposed Cul-de-sac	0.5
286th Street	Proposed Cul-de-sac	0.5
296th Street	Proposed Overpass	1





Hamilton County







Preliminary Proposed Condition Tipton County

- 1 proposed interchange
- 1 grade separated railroad crossing
- 5 proposed overpasses
- 8 proposed cul-de-sacs

Intersecting Roadway	Intersection Treatment	Approx. Miles from previous intersection
W. 500 S.	Proposed Overpass	1
W. 450 S.	Proposed Cul-de-sac	0.5
W. 350 S.	Proposed Cul-de-sac	1
W. 250 S.	Proposed Cul-de-sac	1
SR 28	Existing Interchange	0.5
W. 100 S.	Grade Separated RR	1
W. 50 S.	Proposed Cul-de-sac	0.5
Division Road	Proposed Overpass or RI/RO	0.5
W. 100 N.	Proposed Cul-de-sac	1
W. 200 N.	Proposed Cul-de-sac	1
W. 300 N.	Proposed Overpass	1
W. 375 N.	Proposed Cul-de-sac	0.75
W. 450 N.	Proposed Overpass	0.75
W. 550 N.	Proposed Cul-de-sac	1
W. 600 N.	Existing overpass	0.5



Tipton County







Typical Overpass Conceptual







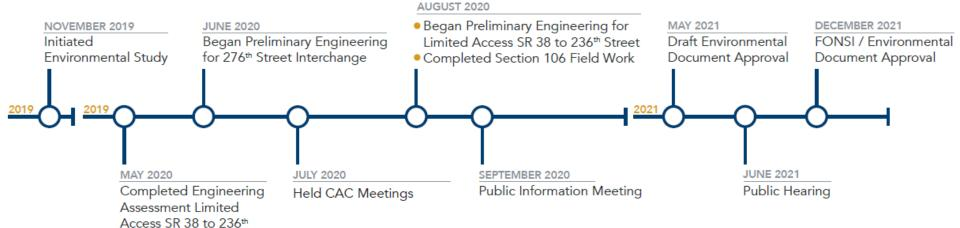
Typical Cul-de-Sac Conceptual



Project Schedule

US 31 ANTICIPATED TIMELINE

Street







Construction Schedule

CONSTRUCTION SCHEDULE







NEXT STEPS

- Review comments and feedback
- Continue with reviewing alternatives
- Continue with Environmental Study and Documentation
- Continue with plan development
- Plan for second round of public meetings





US 31 Limited Access Feedback

Ways to provide feedback



• Fill out a comment form



• Email team member



• Call a team member



• Visit INDOT website





THANK YOU

Additional Questions and Comments??

JENNIFER BECK, GREENFIELD DISTRICT jbeck@indot.in.gov
317-525-4995

ANDREA LANGILLE, BFS alangille@bfsengr.com 317-713-4615

BEN BUTZ, BFS bbutz@bfsengr.com 317-713-4615

RYAN SCOTT, BFS rscott@bfsengr.com 317-713-4615

Or visit INDOT Project Website:

https://www.in.gov/indot/4051.htm



