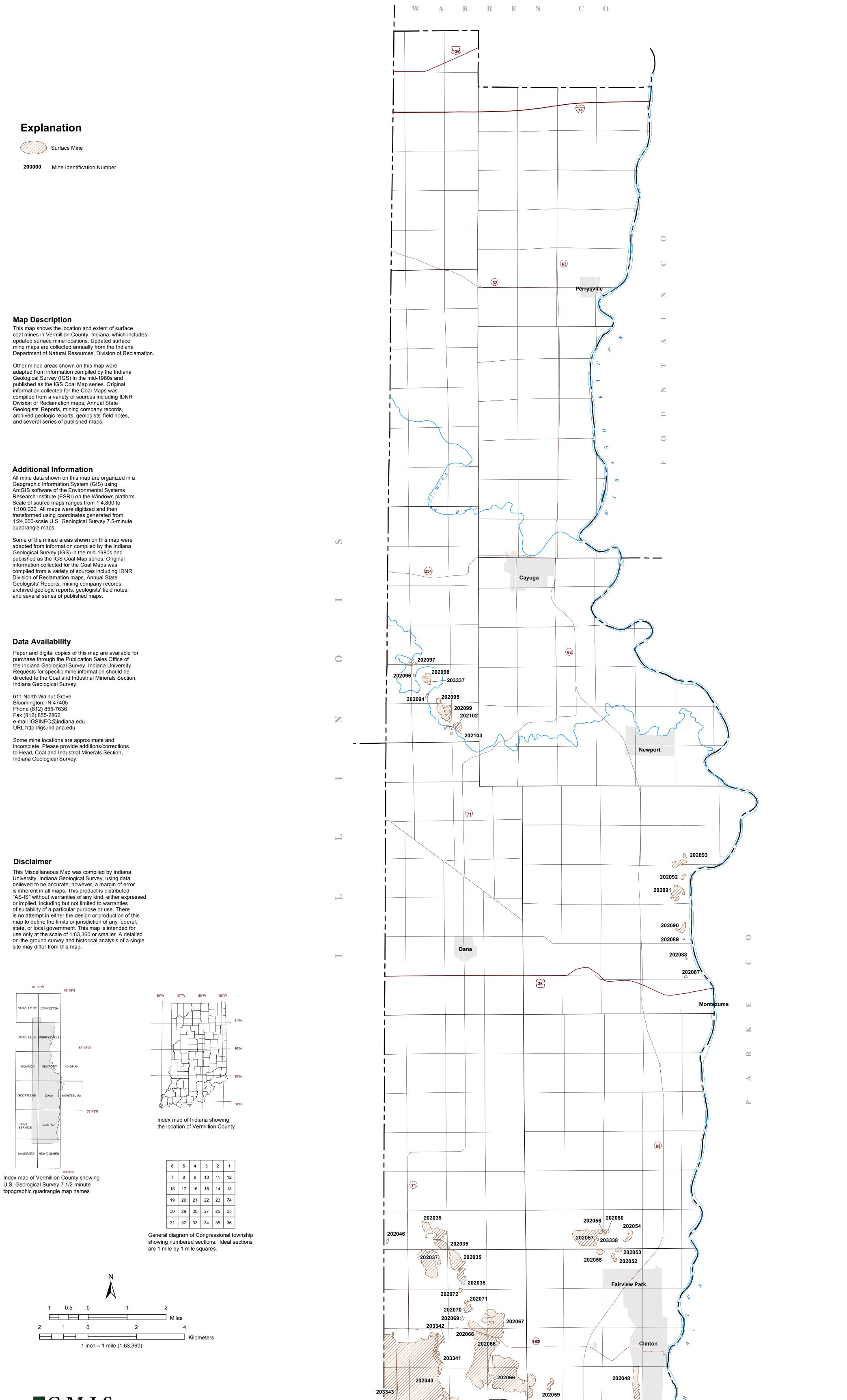
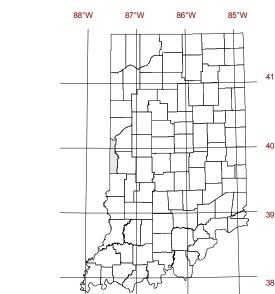
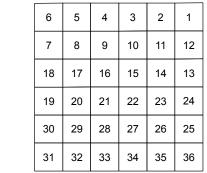
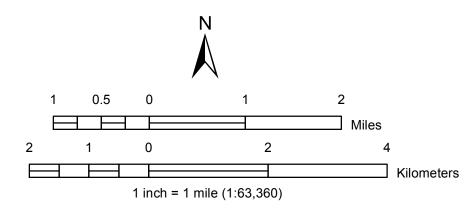
Map Showing Surface Coal Mines in Vermillion County, Indiana

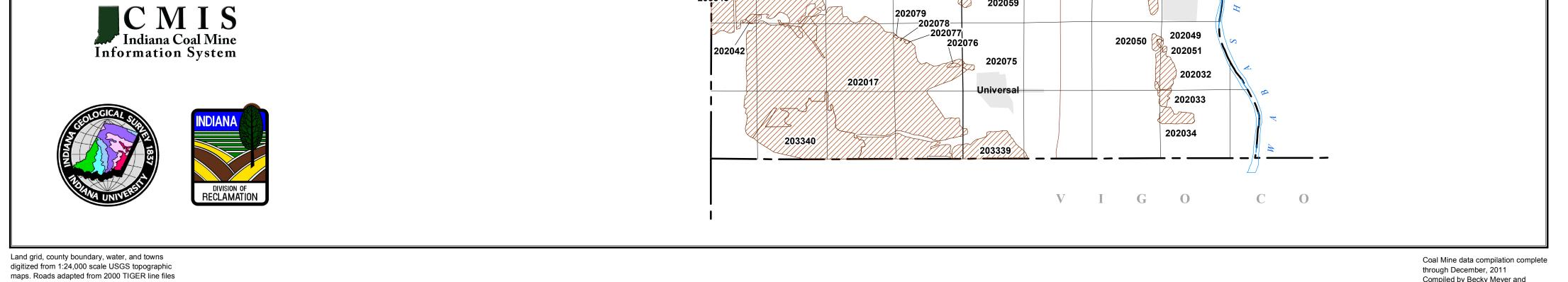












(intended scale 1:100,000). Map projection is

Universal Transverse Mercator, Zone 16.

Horizontal map datum is North American Datum 1983.

Compiled by Becky Meyer and Licia Weber, December, 2011