

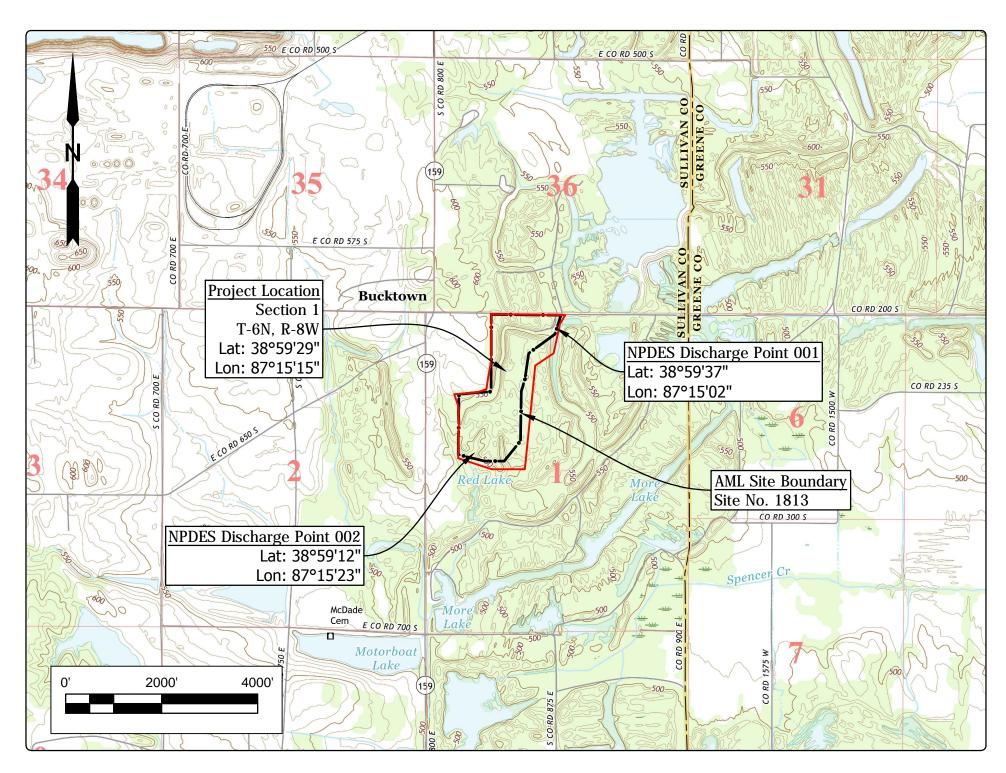
STATE OF INDIANA INDIANA DEPARTMENT OF NATURAL RESOURCES DIVISION OF RECLAMATION




ABANDONED COAL MINE RESTORATION

COUGAR HIGHWALL SITE 1813 CONTRACT DEL1915208422/E008-283 SULLIVAN COUNTY

Clear and grub, backfill highwall and vertical opening, construct wetlands, improve and revegetate site to enhance wildlife habitat and recreation opportunities



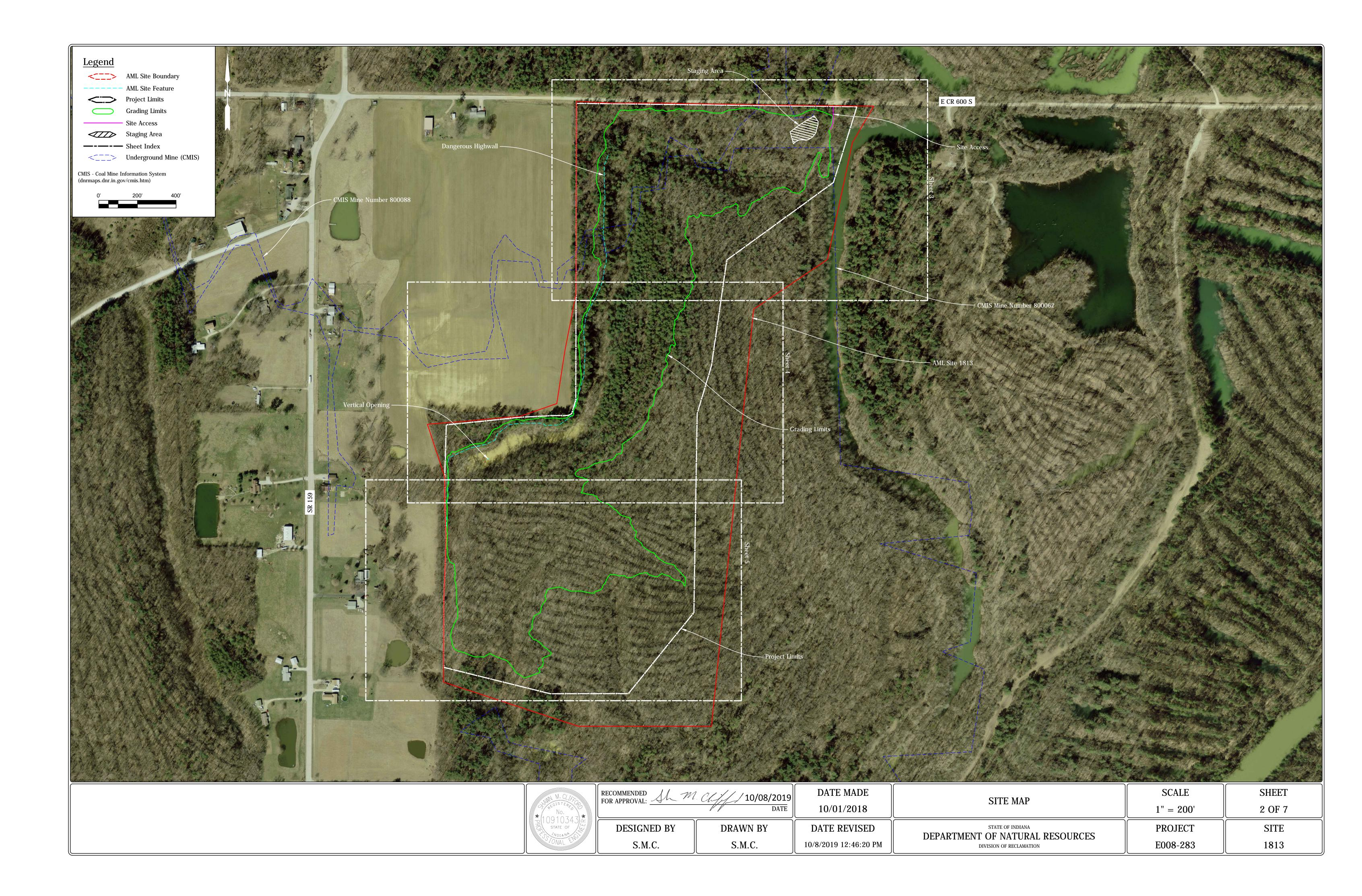
<u>Project Location Map</u> BUCKTOWN & SANDBORN US TOPOs (USGS, 2016)

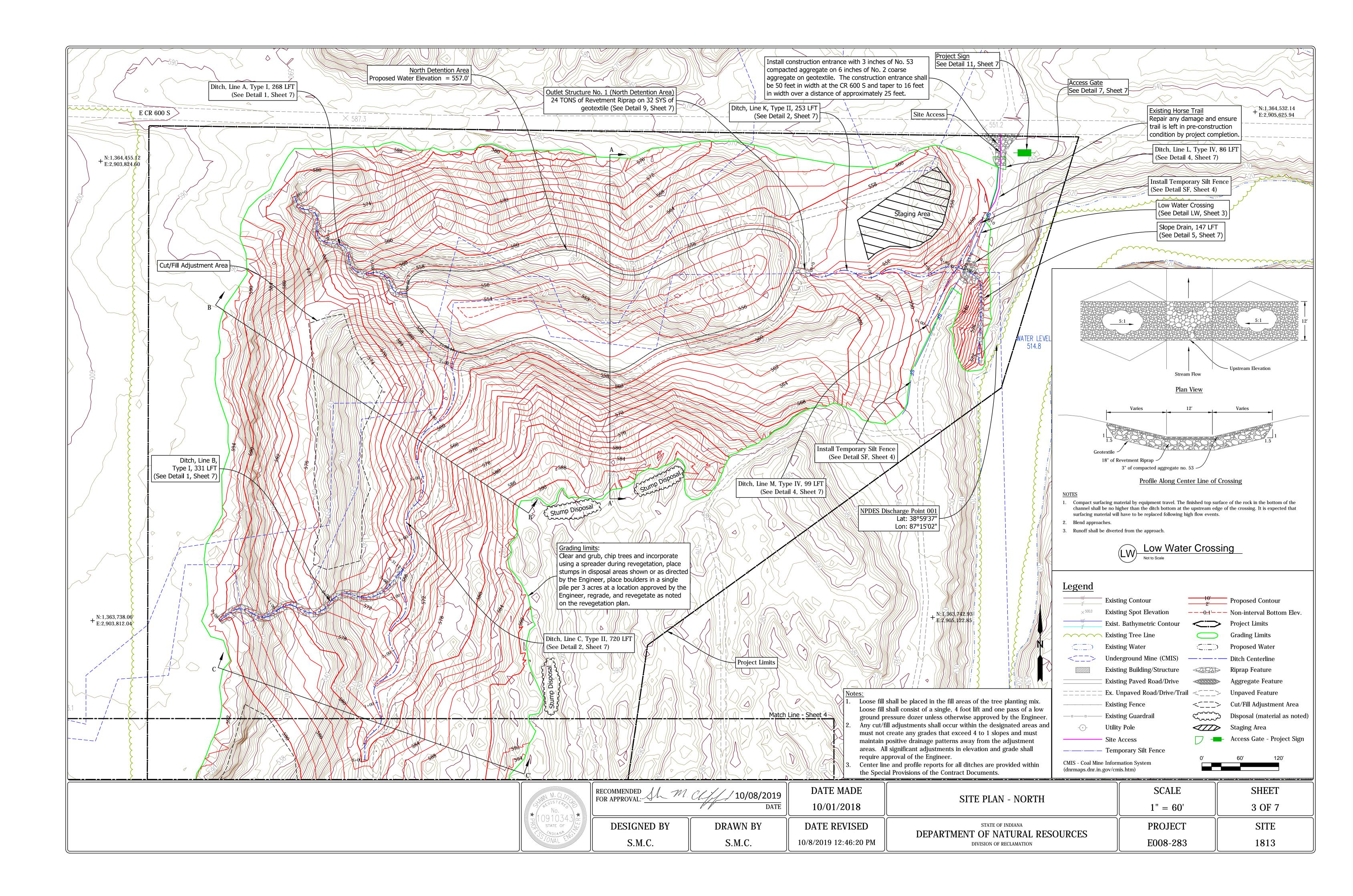


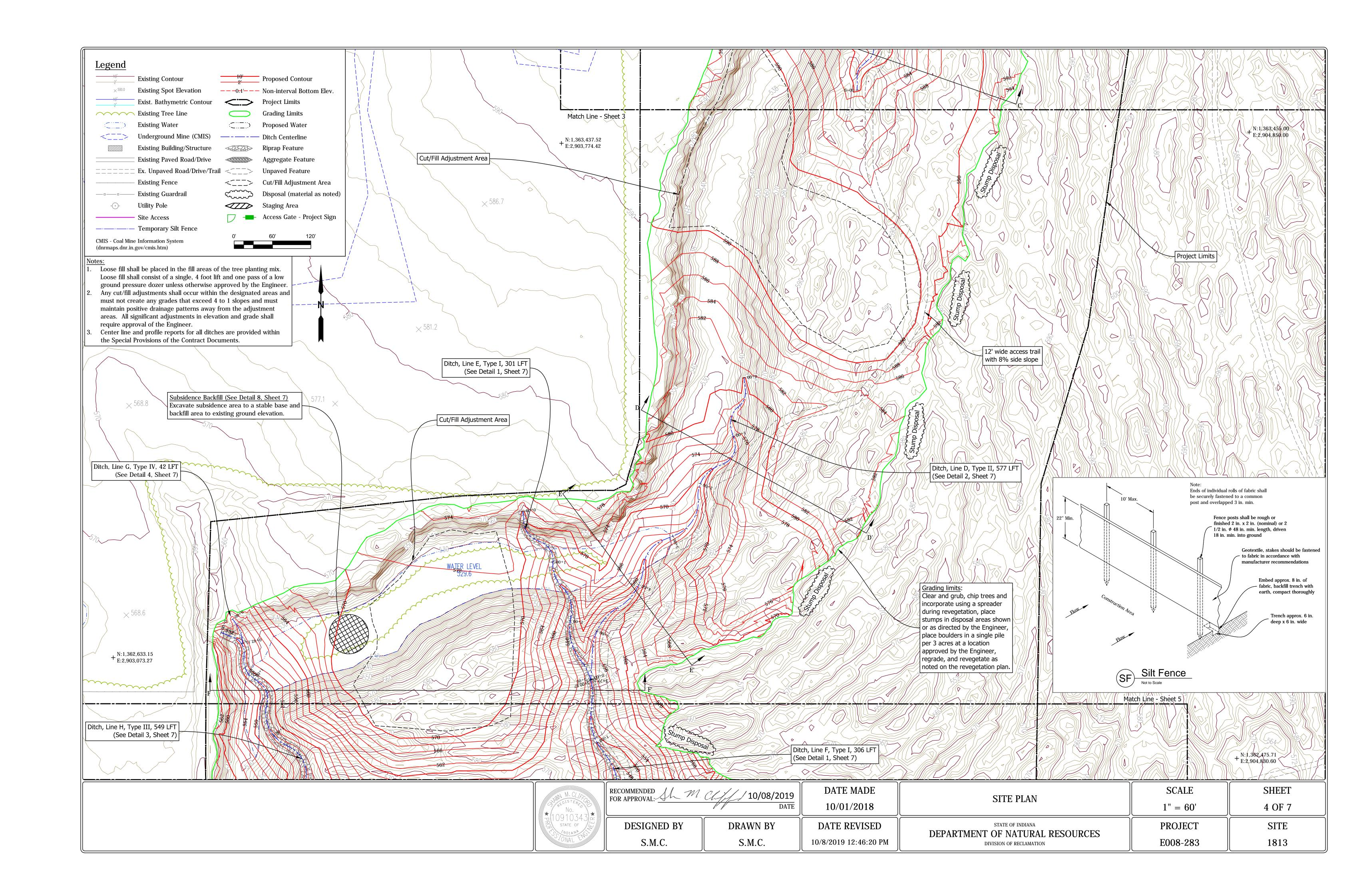
	2010 AML Standard Specifications to be used with these plans.					
	An NPDES discharge permit is required for this project.					
	11	Plans developed from an aerial topographic mapping survey by Williams Aerial & Mapping, Inc. in NAD 83, Indiana State Plane West, Feet				
	INDEX					
	SHEET NO.	SHEET TITLE				
	1	TITLE, INDEX, & LOCATION MAP				
	2	SITE MAP				
	3-5	SITE PLANS				
	6	SECTIONS				
	7	REVEGETATION PI	AN & DETAILS			
	UTILITIES					
	The facilities of the following utilities exist near the project site but are not expected to be affected by the proposed construction If questions arise, the utility may be contacted using the information below.					
drainage,	ELECTRIC: Duke Energy 390 N. Main Street Martinsville, IN 46151 (765) 349-4012 <u>TELECOM:</u> Smithville Telephone Co., Inc. 1600 W. Temperance Street Celestial, IN 47429 (812) 876-9103		WATER/SANITARY: Pleasantville Water Co. Inc. 6416 East CR 750 S. Carlisle, IN 47838 (812) 659-2060 Linton Municipal Utilities 86 South Main Street Linton, IN 47441 (812) 847-4971			
		-	nderground Plant Protection 4 or 811 from your mobile phone.			

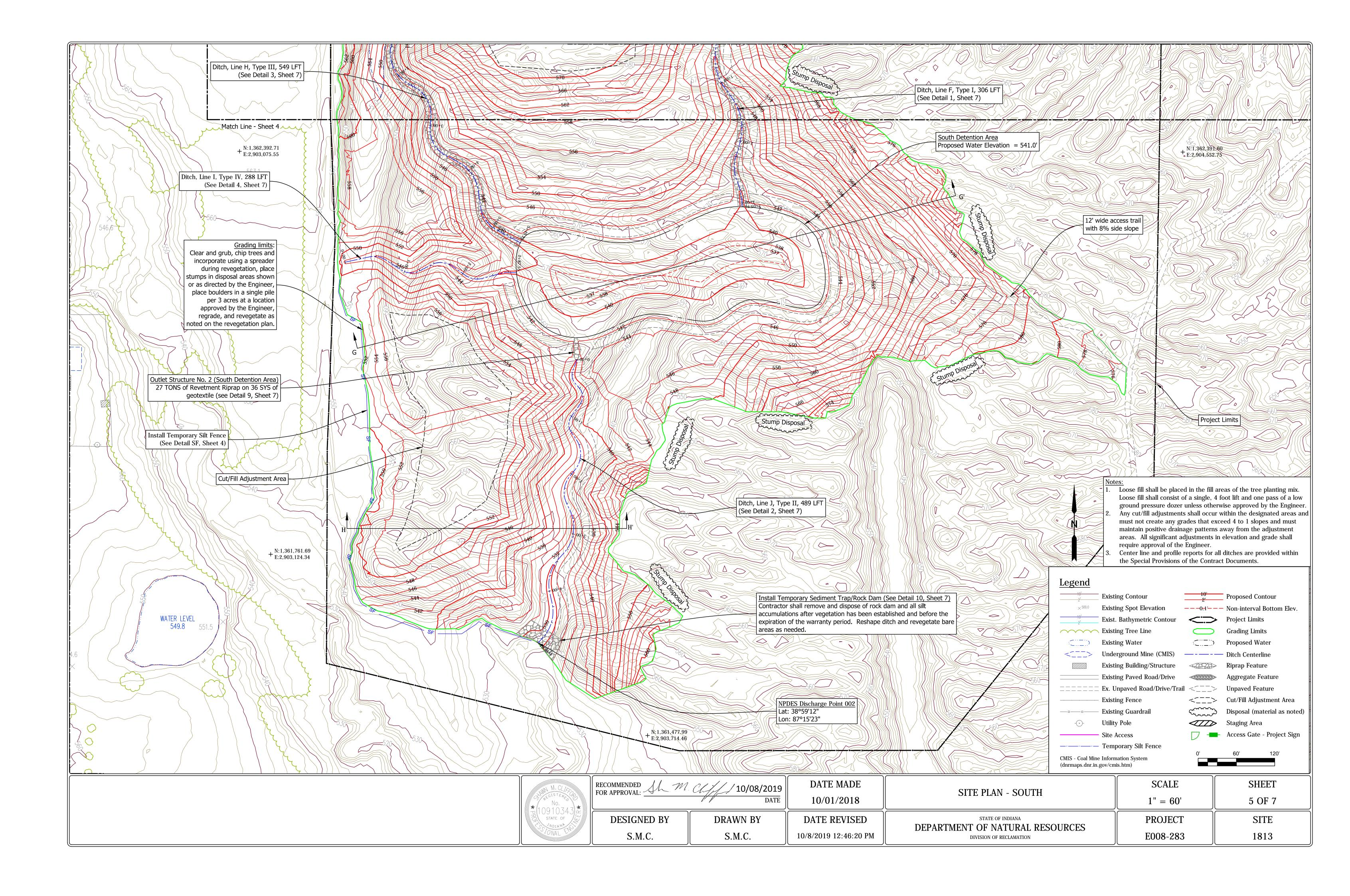
GENERAL NOTES

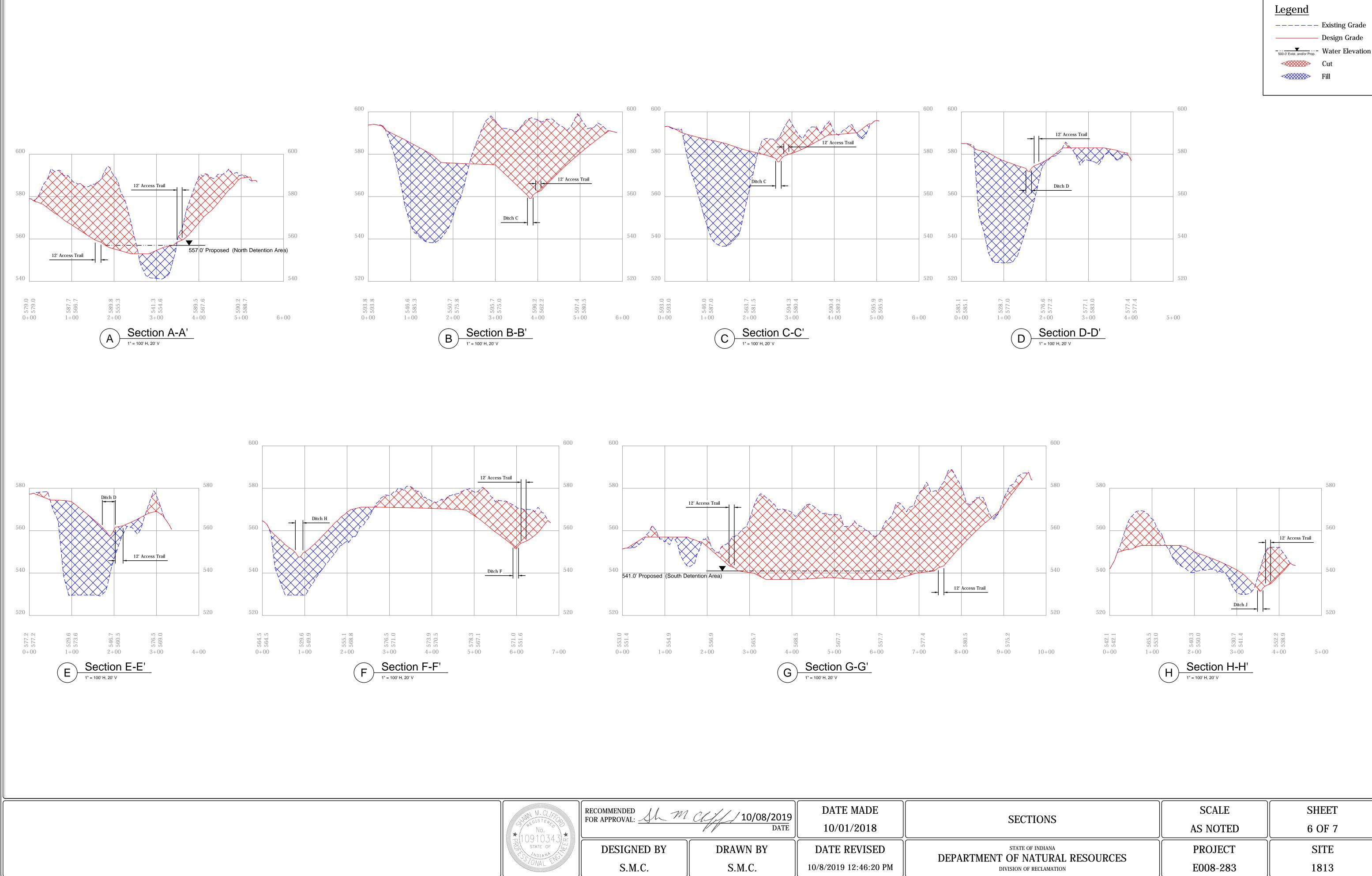
PLANS PREPARED BY:	INDIANA DEPARTMENT OF NATURAL RESOURCES DIVISION OF RECLAMATION (812) 665-2207	SCALE	SHEET
CERTIFIED BY:	Sher Child 10/08/2019	AS NOTED	1 OF 7
APPROVED	DATE DATE	PROJECT	SITE
FOR LETTING:	DIVISION OF RECLAMATION DATE	E008-283	1813











M. CL //- B. EGISTERCO No. No.	RECOMMENDED FOR APPROVAL: M. Chill 10/08/2019 DATE		DATE MADE 10/01/2018	SECTIONS	SCALE AS NOTED	SHEET 6 OF 7
PIUSTUSTUSTUSTUSTUSTUSTUSTUSTUSTUSTUSTUSTU	DESIGNED BY	DRAWN BY	DATE REVISED	STATE OF INDIANA DEPARTMENT OF NATURAL RESOURCES	PROJECT	SITE
S ZONAL ERE	S.M.C.	S.M.C.	10/8/2019 12:46:20 PM	DEFARTIVIEINT OF INATORAL RESOURCES DIVISION OF RECLAMATION	E008-283	1813

