nty _1	Tipton	Route US 3	31 @ SR 28	Des. No.	1382317
CA	ATEGORICAL EX	CLUSION / ENV	vironmental Document VIRONMENTAL JECT INFORMATION		ENT FORM
Road	No./County:	US 31 @ SR 28 in	n Tipton County		in an
Desigr	nation Numbers:	1382317			
Projec	t Description/Termini:	will replace the sig	rol interchange at US 3 Inalized intersection fo ndix B for location ma	ur miles west o	f the City of
	completing this form, I conclu- n/approve if Level 4 CE):	de that this project qualific	es for the following type of	Categorical Exclu	sion (FHWA must
	Categorical Exclusion Level 2 - table 1, CE Le	, Level 2 – The propositivel Thresholds. Requir	ed action meets the crite ed Signatories: ESM (E	eria for Categorio nvironmental Sco	cal Exclusion Manus oping Manager)
x			ed action meets the crite red Signatories: ESM, E		
T	Categorical Exclusion Level 4 - table 1, CE Le	, Level 4 – The proposition of t	ed action meets the crite ed Signatories: ESM, ES	ria for Categoric , FHWA	al Exclusion Manua
Appr	to release for public involvement oval	or sign for approval.	ES Signature	Bh	<u>4-8-15</u> Date
T2014	i Signature	Dato	in Digniture		Duit
		FHWA Signature	Date		
Relea	se for Public Involvement	ŧ	Q10	1.01	0015
FSM	Initials	Date	PAC ES-Initials	1/21/ Date	
	3 – 9 –/5 fication of Public Involve	Alila	Clark_	<u>3-9</u> -	-/5
Note:	Do not approve until after Sec	tion 106 public involveme	ent and all other environme	ntal requirements l	nave been satisfied.
	r ES/District Env. ver Signature:	4 E. 62	Ling Date:	4-8-15	
Namea	and Organization of CE/EA Prepa	rer:Ted Stone, Corradino,	,LLC	-* **	
nis is pag	ge 1 of 27 Project name:	US 31 @ SR 28 Nev	w Interchange	Da	te: January 20, 201
	·.		rsion: June 2013 achment 2		

Indiana I	Department of	Transportation
-----------	---------------	----------------

County	Tipton
County	ripton

Route US 31 @ SR 28

Preparer:

# Part I - PUBLIC INVOLVEMENT

Every Federal action requires some level of public involvement, providing for early and continuous opportunities throughout the project development process. The level of public involvement should be commensurate with the proposed action.

Does the project have a historic bridge processed under the Historic Bridges PA\*? If No. then:

**Opportunity for a Public Hearing Required?** 

Yes	No
	Х
Х	

\*A public hearing is required for all historic bridges processed under the Historic Bridges Programmatic Agreement between INDOT, FHWA, SHPO, and the ACHP.

Discuss what public involvement activities (legal notices, letters to affected property owners and residents (i.e. notice of entry), meetings, special purpose meetings, newspaper articles, etc.) have occurred for this project.

Remarks:

An initial Local Coordination Meeting was held with officials October 22, 2013, at the Tipton County Community Foundation Building. It was attended by INDOT, the URS Corporation (the project engineer - now AECOM), the Tipton County Economic Development Office, the city of Tipton Planning, and the Chrysler Corporation. A meeting was held with Chrysler officials October 22, 2013, at the INDOT Greenfield District Office. A follow-up Local Coordination Meeting was held with the same local officials on October 29, 2013, again at the Tipton County Community Foundation Building, plus representative from CrossRoad Engineers, Development Concepts, First Farmer Bank & Trust, two Tipton County commissioners, the Mayor of Tipton and the city of Tipton Redevelopment. (Meeting notes for these meetings is in Appendix C.) The purpose of these meetings was to discuss the project with local stakeholders.

Notices were sent by URS Corporation to all property owners along the US 31 and SR 28 within the project limits stating that field surveys would be undertaken and that project relocations would be necessary (Appendix C). Subsequently, URS staff contacted all the property owners and met face-to-face with them at "Kitchen Table" meetings (April 2014). These meetings informed property owners of project timetables, including the acquisition process, and explained when INDOT and/or consultant staff would be on their property and why. Information was obtained from property owners with respect to drainage, wells, other structures, any knowledge of property contamination, and other related information. Additional meetings have been held with owners of properties subject to early acquisition.

A CE 1 was prepared in December 2013, for advance acquisition of six affected properties. That document was amended to add five more properties, with the amended early acquisition request approved by the Federal Highway Administration (FHWA) October 15, 2014.

Identification of above-ground and archaeological resources was undertaken in consultation with the Indiana State Historic Preservation Office (SHPO) and individuals and organizations invited to be consulting parties via the web-based Indiana Section 106 Consultation and Portal Enterprise (IN-SCOPE) on September 22, 2014, and through an Early Coordination Letter (ECL). Appendix D of this CE 3 contains Section 106 materials with the agency and public outreach materials in the appendices of that documentation. Availability of the Section 106 materials was posted in the *Tipton County Tribune* on Wednesday, November 26, 2014, with the comment period ending Monday, December 29, 2014. Two comments were received. The Tipton County Historical Society (12/23/14) requested that historic signage from Sherrill's Restaurant and any other articles of

This is page 2 of 29 Project name:

US 31 @ SR 28 New Interchange

Date: March 19, 2015

biotoxic significance he provided to them. They also wanted to be informed of any changes of
historic significance be provided to them. They also wanted to be informed of any changes at Tucker Cemetery. The Indiana SHPO (12/18/14) concurred with the FHWA finding of "Adverse Effect" and approved the draft Memorandum of Agreement (MOA).
Based on INDOT's FHWA-approved public involvement guidelines, a public hearing was advertised January 27 and February 23, 2015, in the <i>Tipton County Tribune</i> , and a the hearing was held February 11, 2015, at the Tipton County Foundation (see Legal Notice and hearing materials in Appendix C). The hearing was held due to the significant amount of new right-of-way acquisition (40+ acres) and permanent traffic pattern changes brought by the intersection to interchange conversion. The most notable issues raised by speakers at the hearing and in written comments received at and after the hearing follow. A matrix of comments and responses is included in Appendix C, as is the Hearing Certification.
<ul> <li>Some property owners are not being treated fairly, including iconic businesses.</li> <li>There is concern about how farm equipment and fire trucks will get through the roundabouts.</li> <li>Why have roundabouts when a more conventional interchange was built at SR 32?</li> <li>How will access be maintained to the 10-acre property north of Chrysler? A landlocked parcel is in violation of subdivision provisions.</li> <li>Landscaping needs to be added to the project.</li> </ul>
<ul> <li>Why do we have to have roundabouts? What is the basis in terms of safety and traffic?</li> <li>The County will lose \$1.4 million in NAV; the state should help.</li> <li>The state should pay for the utility conduit under US 31.</li> <li>Detoured traffic will go over local roads not built to withstand such loads.</li> <li>Light pollution should be controlled.</li> <li>What will be the resolution of comments? When?</li> </ul>

#### Public Controversy on Environmental Grounds

Will the project involve substantial controversy concerning community and/or natural resource impacts?

Yes No

Remarks: Public reaction has been generally positive, and this project is not expected to involve substantial controversy concerning community and/or natural resource impacts.

Indiana D	Department of	Transportation
-----------	---------------	----------------

County	Tipton	Route	US

te US 31 @ SR 28

Des. No. 1382317

# Part II - General Project Identification, Description, and Design Information

Sponsor of the Project:	INDOT	INDOT District:	Greenfield
Local Name of the Facility:	US 31 @ SR 28 new interchange		
Funding Source (mark all that apply	y): Federal X State X Local Other*	k	
If other is selected, please identify t	the funding source:		

## PURPOSE AND NEED:

Describe the transportation problem that the project will address. The solution to the traffic problem should NOT be discussed in this section. (Refer to the CE Manual, Section IV.B.2. Purpose and Need)

The project is part of a broader INDOT effort to upgrade US 31 to freeway status. The purpose is to improve the safety and mobility on US 31 as a high-speed commerce corridor between Indianapolis and South Bend. The need of the project is to reduce the number and severity of crashes and to reduce travel times at the intersection with SR 28 from anticipated traffic growth caused by the opening of the new Chrysler Transmission Plant in the northeast quadrant with its approximately 1,000 employees. During the three year period, 2010-2012, 41 crashes occurred at the existing signalized intersection with 15 being personal injury. The existing signalized intersection is operating at LOS D during the AM peak hours with an average delay of 35 seconds per vehicle.

PROJECT DESCR	RIPTION (PREFERRED ALTERNATIVE):
County: <u>Tipton</u>	Municipality: Tipton (4 miles east of the project)
Limits of Proposed Work:	Improvements as measured from the existing intersection extend approximately 2500' north, 1500' south (not across Dixon Creek), 1700' east and 1200' west (not across Dixon Creek). See Appendix B for maps and graphics.
Total Work Length:	1.3 Mile(s) Total Work Area: 50 Acre(s)
If yes, when did the F <sup>1</sup> If an IMS or IJS is requ	odification Study / Interchange Justification Study (IMS/IJS) required?       Yes <sup>1</sup> No         FHWA grant a conditional approval for this project?       Z       Date:         uired; a copy of the approved CE/EA document must be submitted to the FHWA with a request for final
approval of the IMS/IJS	
In the remarks box belo	ow, describe existing conditions, provide in detail the scope of work for the project, including the

In the remarks box below, describe existing conditions, provide in detail the scope of work for the project, including the preferred alternative. Include a discussion of logical termini. Discuss any major issues for the project and how the project will improve safety or roadway deficiencies if these are issues.

This is page 4 of 29 Project name:

US 31 @ SR 28 New Interchange

Date: March 19, 2015

County	Tipton	Route	US 31 @ SR 28	Des. No.	1382317

US 31 is functionally classified as a Principal Arterial and is part of the National Highway System. SR 28 was added to the National Highway System as a Principal Arterial east of US 31. It is a Minor Arterial west of US 31. The existing condition is that a two-lane SR 28 meets the four-lane divided US 31 at a signalized, atgrade intersection. SR 28 has auxiliary turn lanes. Commercial and private access is allowed off both roads in the vicinity of the project.

The scope of work is to upgrade the at-grade intersection to allow for free flow traffic movements along US 31. This scope will Improve safety by eliminating vehicular conflicts between through and turning movements on SR 28 with US 31 through movements. Conflicts will also be reduced by providing additional control of access in the vicinity of the intersection.

The Preferred Alternative will bridge SR 28 over US 31 on an alignment just to the south of SR 28's present alignment to allow for maintenance of traffic during bridge construction. The interchange design is a variation of a diamond with the eastbound to southbound and westbound to southbound movements via a loop ramp in the northwest quadrant, due to the presence of Tucker Cemetery in the southwest quadrant. The interchange limits will have full access control. Ramp ends (terminals) with SR 28 will be served by roundabouts, which will have curb and gutter drainage. Chrysler's Transmission Plant in the northeast quadrant will have direct access and egress from its facility to the east roundabout.

Features of the Preferred Alternative include:

- 1. Support for the local economic vision for the interchange as endorsed by the local public agencies.
- 2. Meeting current and forecast travel demand.
- 3. Allowing for a future southeast loop ramp, if economic development occurs.
- 4. Providing the most efficient means of travel along SR 28 by eliminating traffic signals and allowing direct egress from the Chrysler Transmission Plant to the east ramp terminal roundabout.
- 5. Providing a high level of safety with the installation of roundabouts at the at-grade ramp terminal intersections.
- 6. Minimizing impacts to Tucker Cemetery in the southwest quadrant.
- 7. Providing the most efficient and cost-effective means of maintaining traffic during construction.

The logical project termini are defined by the ramp system. Improvements as measured from the existing intersection extend approximately 2500' north, 1500' south (not across Dixon Creek), 1700' east and 1200' west (not across Dixon Creek). See Appendix B for maps and graphics.

**OTHER ALTERNATIVES CONSIDERED:** 

Describe all discarded alternatives, including the Do-Nothing Alternative and an explanation of why each discarded alternative was not selected.

The Engineers Assessment examined the Do-Nothing alternative and five build alternatives covering the following layouts plus one variation.

- 1. Modified Diamond with SE Loop
- Tight Diamond with roundabout terminals 2
- 3. Modified Diamond with NW Loop
- 4. Two Quadrant Diamond with roundabout ramp terminals and direct Chrysler Transmission Plant connection
- 5. Modified Diamond with roundabout terminals and direct Chrysler Transmission Plant connection
- 6. Do-Nothing Alternative

Alternative 5 was identified as the Preferred Alternative using the scoring process shown below: Alternative 5 scored equal to or better than all other alternatives in all categories with the exception that Alternative 1 and 4 scored higher in right-of-way costs. The other alternatives were discarded as they had lower scores in the categories as shown. The Do Nothing Alternative was considered to be not feasible, prudent or practicable, as it does not fulfill the purpose and need of the project.

Performance / Evaluation Measure	Alternative #1 Modified Diamond with SE Loop	Alternative #2 Tight Diamond with Roundabouts	Alternative #2A Tight Diamond with Signalized Intersections	Alternative #3 Modified Diamond with Nw Loop	Alternative #4 Two Quadrant Diamond with Roundabouts, Chrysler Drive	Alternative #5 Modified Diamond with NW Loop, Roundabouts, Chrysler Drive
Design Year Operations / Corridor Effeciency	1	3	3	1	3	5
Supports Local Economic Vision	1	3	1	1	5	5
Interchange Expandability	1	1	1	1	3	5
SR 28 Access Control	1	1	1	1	5	5
Traffic Maintenance	1	1	1	1	5	5
Tucker Cemetery Impacts	1	1	1	3	3	3
Environmental Impacts	1	1	1	3	3	3
Utility Impacts	1	1	1	1	3	3
Long Term Operational Costs	1	1	1	1	3	3
Right-of-way Costs	5	3	3	1	5	3
Construction Cost	3	1	1	5	5	5
Total	17	17	15	19	43	45

The Do Nothing Alternative is not feasible, prudent or practicable because (Mark all that apply):

It would not correct existing capacity deficiencies;

It would not correct existing safety hazards;

It would not correct the existing roadway geometric deficiencies;

It would not correct existing deteriorated conditions and maintenance problems; or

It would result in serious impacts to the motoring public and general welfare of the economy.

Other - It does not fulfill the purpose and need of the project to develop a freeway link between Indianapolis and South Bend and support economic development, such as the Chrysler Transmission Х

Plant.

US 31 @ SR 28 New Interchange

Date: March 19, 2015

County

Des. No. 1382317

ROADWAY CHARACTER	₹:			
Functional Classification:	US 31 - Principa	Il Arterial a	nd part of the National H	ighway System.
Current ADT (2013):	20,470		Design Year ADT (20	31): 21,411
Design Hour Volume (DHV)			Truck Percentage (%)	11.5
Designed Speed (mph):	60		Legal Speed (mph):	60
	Existing		Proposed	
Number of Lanes:	4		Same	
Гуре of Lanes:	Thru		Same	
Pavement Width:	4x12 ft.		Same	ft.
Shoulder Width:	10 ft.		Same	ft.
Median Width:	40 ft.		Same	ft.
Sidewalk Width:	NA ft.		NA	ft.
	Urban	Suburb	an X Rural	
Setting: Topography:	X Level	Rolling	Hilly	
Functional Classification: Current ADT (2013):	<b>SR 28</b> – Minor Art 5,046	terial west	of US 31 and Principal A	
Design Hour Volume (DHV):	644		Design Year ADT (203 Truck Percentage (%)	13.9 55, but 45 in
Design Hour Volume (DHV):				13.9
Design Hour Volume (DHV): Designed Speed (mph):	644		Truck Percentage (%)	13.9 55, but 45 in
Design Hour Volume (DHV): Designed Speed (mph): Jumber of Lanes: Type of Lanes:	644 60 2 Through w/LT		Truck Percentage (%) Legal Speed (mph): Same Same	13.9 55, but 45 in interchange
Design Hour Volume (DHV): Designed Speed (mph): lumber of Lanes: Type of Lanes: Pavement Width:	644 60 2 Through w/LT 2x11+12-14 turn	ft.	Truck Percentage (%) Legal Speed (mph): Same	13.9 55, but 45 in interchange
Design Hour Volume (DHV): Designed Speed (mph): Number of Lanes: Ype of Lanes: Pavement Width: Shoulder Width:	644 60 2 Through w/LT 2x11+12-14 turn 3 west, 10 east	ft.	Truck Percentage (%) Legal Speed (mph): Same Same 2x12+12-14 turn Same	13.9 55, but 45 in interchange ft. ft.
Design Hour Volume (DHV): Designed Speed (mph): Number of Lanes: Type of Lanes: Pavement Width: Shoulder Width: Median Width:	644 60 2 Through w/LT 2x11+12-14 turn 3 west, 10 east NA	ft. ft.	Truck Percentage (%) Legal Speed (mph): Same 2x12+12-14 turn Same NA	13.9 55, but 45 in interchange
Design Hour Volume (DHV): Designed Speed (mph): Number of Lanes: Type of Lanes: Pavement Width: Shoulder Width: Median Width: Sidewalk Width:	644 60 2 Through w/LT 2x11+12-14 turn 3 west, 10 east NA NA	ft. ft. ft.	Truck Percentage (%) Legal Speed (mph): Same 2x12+12-14 turn Same NA NA NA ft.	13.9 55, but 45 in interchange ft. ft. ft. ft.
Design Hour Volume (DHV): Designed Speed (mph): Number of Lanes: Type of Lanes: Pavement Width: Shoulder Width: Median Width: Sidewalk Width: he proposed action has multip ESIGN CRITERIA FOR B	644 60 2 Through w/LT 2x11+12-14 turn 3 west, 10 east NA NA NA	ft. ft. ft. ction shou	Truck Percentage (%) Legal Speed (mph): Same 2x12+12-14 turn Same NA NA MA ft.	13.9       55, but 45 in       interchange   ft. ft. ft. ft. oadway.

		India	na Depa	rtment of Trans	portation	
County Tipton			Route	US 31 @ SR 28	Des. No.	1382317
	Exist	ing		Proposed		
Bridge Type:	NA		MSE wal superstru concrete spans wi structure be 44'-4" shoulder are still u	I abutments protected acture type will either beam superstructur Il consist of two span length will be 149'-3 and will carry two 1 s. It should be noted	two-span structure wit ed by concrete barrier. r consist of a pre-stres e or a steel plate girde ns at 82'-3" and 65'-6". 3". The out to out bridg 2' lanes of traffic with 8 d that the steel bridge nd there is a potential	The sed r. The The total ge width will 3'-8" geometrics
Number of Spans:	NA		2			
Weight Restrictions:	NA	ton	20	ton		
Height Restrictions:	NA	ft.	none	ft.		
Curb to Curb Width:	NA	ft.	41.33	ft.		
Outside to Outside Width:	NA	ft.	44.33	ft.		
Shoulder Width:	NA	ft.	8.67	ft.		
Length of Channel Work:	NA	]	n/a	ft.		
Describe bridges and str Remarks: No bridges Will the structure be rehabilita If the proposed action has multi	or small	structur placed	res are invol	ved except the new SI e project?	R 28 bridge over US 31. Yes	No N/A Cture.
MAINTENANCE OF TRA	FFIC (M	OT) DI	JRING CO	NSTRUCTION:		
L						Yes No
Is a temporary bridge propos Is a temporary roadway prop Will the project involve the us Provisions will be made fo Provisions will be made fo Provisions will be made to Will the proposed MOT subst Is there substantial controver	osed? se of a de or access or through o accomm tantially c	by loca n-traffic o nodate a hange t	l traffic and dependent b any local spe he environn	so posted. ousinesses. ecial events or festivals nental consequences o	s. of the action?	X       X

Remarks: SR 28 and its bridge over US 31 will be constructed alongside and south of the existing road, allowing continuing use by travelers during construction. Existing commercial developments will be relocated, leaving no remaining access points to maintain during construction, except the Chrysler Transmission Plant. There will be an approximate 120-day detour when the ramp connections are built across the existing SR 28 roadway. Chrysler Transmission Plant traffic will use local roads (CR 560 West and Division Road). This could lead to a total detour length of 42 miles, with an additional 18 miles more than existing routes.

INDOT has a protocol to notify local emergency services, schools and the Chrysler Transmission Plant in advance of the closure.

County	Tipton	Route	US 31 @ SR 28	Des. No.	1382317		
ESTIMAT	ED PROJECT CO	OST AND SCHEDULE:					
Engineerin		tes are for INDOT Fiscal (2014) Right-of-Way (2015) struction: 2016		5) Construction:	\$ <u>8,400,000 (2016)</u> \$		
Date projec into STIP	Date project incorporated into STIPIt was listed May 16, 2013 in Amendment # 14-1, as transmitted by INDOT to FHWA in a letter dated via email August 5, 2013 and revised August 12, 2013. It has since been subject to administrative modifications (Appendix E).						
Is the proje	ect in an MPO Area	Yes         No           ?         X					
lf yes, Name of MPO							
Location of TIP	of Project in						
Date of in STIP	corporation by refe	rence into the					

#### **RIGHT OF WAY:**

	Amount (	acres)
Land Use Impacts	Permanent	Temporary
Residential	4.09	0.00
Commercial	8.34	0.00
Agricultural	17.04	0.00
Forest	0.00	0.00
Wetlands	0.39	0.00
Industrial	10.26	9.27
TOTAL	40.12	9.27

Describe both Permanent and Temporary right-of-way and describe their current use. Typical and Maximum right-of-way widths (existing and proposed) should also be discussed. Any advance acquisition or reacquisition, either known or suspected, and there impacts on the environmental analysis should be discussed.

Remarks:

Permanent right-of-way will total over 40 acres with farmland predominating (17.39 acres), followed by industrial land (10.26 acres), commercial land (8.34 acres), residential land (4.09 acres), and wetland (0.39 acre). Temporary right-of-way is related to construction of the access road to the Chrysler Transmission Plant and is in industrial use.

The typical right-of-way of US 31 is and will remain 174 feet outside of the project limits. The typical right-of-way of US 31 will expand to as much as 1000 feet, (620 feet west, 380 feet east of

This is page 9 of 29 Project name:

US 31 @ SR 28 New Interchange

Date: March 19, 2015

County	Tipton	Route US 31 @ SR 28	Des. No.	1382317		
	and 110 feet east of	of existing SR 28. The typical right-of- US 31. New right-of-way is for the rar rights-of-way are set by the interchang ).	mps and alignment shift	of SR 28. The		
	A CE 1 was prepared in December 2013, for advance acquisition of six affected properties (8.48 acres), including a motel, vacant commercial land, a commercial site, two gas stations and one residential parcel. That document was amended to add five more properties (18.27 acres), with three being agricultural land and two being residential properties. The amended early acquisition request was approved by FHWA October 15, 2014.					
		tion for the balance of property require al of this environmental document.	ed, approximately 13.4 a	acres, will be		

Route US 31 @ SR 28

Des. No. 1382317

# Part III – Identification and Evaluation of Impacts of the Proposed Action

## SECTION A – ECOLOGICAL RESOURCES

	Presence	Impa	acts
		Yes	No
Streams, Rivers, Watercourses & Jurisdictional Ditches	X		Х
Federal Wild and Scenic Rivers			
State Natural, Scenic or Recreational Rivers			
Nationwide Rivers Inventory (NRI) listed			
Outstanding Rivers List for Indiana			
Navigable Waterways			

#### Remarks:

The Red Flag Survey which initially noted water resources is in Appendix F.

Dixon Creek is bridged by SR 28 west of the project and by US 31 south of the project, but these crossings of Dixon Creek are unaffected and existing bridges will remain without change. There are roadside ditches along both US 31 and SR 28, as well as three natural wetlands, Wetlands E, F, and I, which are jurisdictional Waters of the U.S. Four of the roadside ditches, Wetlands A, C, G, and H, are non-jurisdictional isolated wetlands. Wetlands A, C, E, and G will be impacted for a total of 0.3927 acre. Wetlands C and E will be mitigated onsite within the new proposed roadside ditch at a rate of 1:1.5 while Wetlands A and G are exempt from mitigation under 327 IAC 17-1-3-7.

	Presence	Impacts	
Other Surface Waters		Yes No	
Reservoirs			
Lakes			
Farm Ponds			
Detention Basins	Х	X	
Storm Water Management Facilities	Х	X	
Other:			

Remarks: The Chrysler Transmission Plant has two stormwater detention basins in the northeast quadrant near the alignment of the proposed Chrysler Transmission Plant driveway connection to the east roundabout. The project has been designed to avoid impacts to these basins. There are no other surface waters. At this time, no mitigation is anticipated.

			Presence	<u>)</u>	<u>_lı</u>	mpacts	
Wetlands			X		Yes X	No	
Total wetland area:	1.062	acre(s)	Total wetland area impacted:		0.3927	acre(s)	

(If a determination has not been made for non-isolated/isolated wetlands, fill in the total wetland area impacted above.)

Route

US 31 @ SR 28

Des. No.

1382317

Wetland No.	Classification	Total Size (Acres)	Impacted Acres	Mitigation Acres	Comments
A	Palustrine Emergent	0.2532	0.2532	0.0000	Non-jurisdictional Class 1 Isolated Wetland, but no mitigation required under 327 IAC 17-1-3-7, 0.5 acre rule.
С	Palustrine Emergent	0.0329	0.0329	0.0494	Non-jurisdictional Class 1 Isolated Wetland, 1:1.5 ratio mitigation.
Е	Palustrine Emergent	0.0113	0.0113	0.0170	Jurisdictional wetland, 1:1.5 ratio mitigation.
F	Palustrine Emergent	0.0549	0.0000	0.0000	Jurisdictional wetland. Avoided.
G	Palustrine Emergent	0.0953	0.0953	0.0000	Non-jurisdictional Class 1 Isolated Wetland, but no mitigation required under 327 IAC 17-1-3-7, incidental feature rule.
Н	Palustrine Emergent	0.3133	0.0000	0.0000	Non-jurisdictional Class 1 Isolated Wetland. Avoided.
I	Palustrine Emergent	0.3011	0.0000	0.0000	Jurisdictional wetland. Avoided.
Totals		1.062	0.3927	0.0664	

Wetlands (Mark all that apply)	<b>Documentation</b>	ES Approval Dates
Wetland Determination	x	Included in the Waters of the U.S. Determination Form, INDOT October 6, 2014
Wetland Delineation	x	Included in the Waters of the U.S. Determination Form, INDOT October 6, 2014
USACE Isolated Waters Determination Mitigation Plan		

# Improvements that will not result in any wetland impacts are not practicable because such avoidance would result in (Mark all that apply and explain):

Substantial adverse impacts to adjacent homes, business or other improved properties; Substantially increased project costs; Unique engineering, traffic, maintenance, or safety problems;

Substantial adverse social, economic, or environmental impacts, or

The project not meeting the identified needs.

County

Tipton

Measures to avoid, minimize, and mitigate wetland impacts need to be discussed in the remarks box.

Remarks: A "Waters of the U.S. Determination Form" was completed by INDOT, October 18, 2013, and revised October 6, 2014, (Appendix G). As shown in the table above, seven Palustrine Emergent wetlands were identified in the project area, with four impacted, and two requiring mitigation, Wetlands C and E.

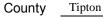
Wetland C is a non-jurisdictional Isolated Class I Wetland in the northeast quadrant of US 31 and SR 28. It would be impacted and requires mitigation. Wetland E is a jurisdictional wetland in the northwest quadrant of US 31 and SR 28. It would be impacted and would require mitigation. No mitigation is required for the other wetlands as noted in the table.

This is page 12 of 29 Project name: US 31 @ SR 28 New Interchange

Х

Х

Х



Route US 31 @ SR 28

Des. No. 1382317

Because the total wetland impact is less than 1 acre, and the US Fish & Wildlife Service and the Indiana Department of Natural Resources (IDNR) have not expressed significant concern about the impacts, the project is in compliance with the Programmatic Agreement (Appendix G-1 of INDOT's *CE Manual*) between INDOT and the FHWA. Because jurisdictional wetland impacts are less than 0.1 acre a 404 Regional General Permit application is not required by the USACE. A 401 Water Quality Certification is required by the Indiana Department of Environmental Management (IDEM) for the disturbance of jurisdictional Wetland E, and non-jurisdictional Class I Isolated Wetlands A, C, and G.



Use the remarks box to identify each type of habitat and the acres impacted (i.e. forested, grassland, farmland, lawn, etc).

Remarks: Land use at the existing intersection is commercial, and all commercial uses will be relocated. The surrounding land is active farmland in the northwest, southwest, and southeast, except for Tucker Cemetery in the southwest quadrant. There are yards of residences in the northwest, southwest, and southeast quadrants and maintained lawn in the northeast quadrant surrounding the Chrysler Transmission Plant. When the17 acres of farmland is converted to right-of-way, it will no longer be farmed. There is no terrestrial habitat other than one yard with trees at the westernmost home on the south side of SR 28 just east of Dixon Creek. Approximately 0.2 acre will be acquired from this yard, amounting to a very minor impact. The two stormwater detention basins at the Chrysler Transmission Plant will remain.

If there are high incidences of animal movements observed in the project area, or if bridges and other areas appear to be the sole corridor for animal movement, consideration of utilizing wildlife crossings should be taken.

#### Karst

Is the proposed project located within or adjacent to the potential Karst Area of Indiana? Are karst features located within or adjacent to the footprint of the proposed project?

s	No
	Х
	Х

If yes, will the project impact any of these karst features?

Use the remarks box to identify any karst features within the project area. (Karst investigation must comply with the Karst MOU, dated October 13, 1993)

#### Remarks:

This project is located outside of the designated karst area of the state as identified in the October 13, 1993 Memorandum of Understanding (MOU). No karst features are known to exist within or adjacent to the project area.

	Presence	Impa	icts
Threatened or Endangered Species Within the known range of any federal species Any critical habitat identified within project area Federal species found in project area (based upon informal consultation) State species found in project area (based upon consultation with IDNR)	X	Yes	No X
Yes	No		

This is page 13 of 29Project name:US 31 @ SR 28 New InterchangeDate:March 19, 2015

County _	Tipton	Route _	US 31 @ SR 28	Des. No.	1382317
Is Sectio	n 7 formal consultation required for	this action?		X	
Remarks:	The US Fish & Wildlife Service 18, 2014, Appendix H). This p under Section 7 of the Endang and Wildlife finds no plant or a rare have been reported to occ project is within the known ran (Myotis sodalis) and the northe	recludes the gered Speci inimal speci cur in the pr ige of the fo	e need for further consu es Act. The Dept. of Nat ies listed as state or fed roject vicinity (letter June Illowing federal Endange	Itation on this proj tural Resources D erally threatened, e 18, 2014, Apper ered species: the	ject as required Division of Fish endangered, or ndix H). This Indiana bat

#### SECTION B – OTHER RESOURCES

	Presence	Impa	cts
Drinking Water Resources		Yes	No
Wellhead Protection Area	X		X
Public Water System(s)	Х		X
Residential Well(s)	X		X
Source Water Protection Area(s)			
Sole Source Aquifer (SSA)			
If a SSA is present, answer the following: Is the Project in the St. Joseph Aquifer System? Is the FHWA/EPA SSA MOU Applicable? Initial Groundwater Assessment Required? Detailed Groundwater Assessment Required?	Yes	No	

Remarks: In a letter dated June 16, 2014, the Indiana Department of Environmental Management, Ground Water Section stated the project is located within a Wellhead Protection Area (WHPA) (Appendix H). Phone contact was made with the Tipton Utility Service B on July 10, 2014, and information about the project was provided to them. Their wellhead system (IN5280004) is located north of the Chrysler Transmission Plant in the northeast quadrant of the new interchange. The email response of the responsible hydrologist (Appendix H) on July 17, 2014, indicates "no concerns . . ." but "INDOT should be aware that any pre-existing soil/groundwater contamination encountered during construction (i.e. gas stations at the intersection of [US] 31 and [SR] 28) will need to be addressed promptly" and "contractors . . . must be diligent to reduce the potential for chemical and fuel spills. Secondary containment for fuel/chemical storage and training of construction personnel regarding best management practices for spill containment and cleanup, and spill reporting in the WHPA should be a requirement."

The Tipton Utility Service B is capable of providing public water to customers in the project area, but today only the Chrysler Transmission Plant has uses this water. Other users depend on private wells.

INDOT performed two Phase II Site Assessments during December 2013, Tipton East and Tipton West, reflecting investigations to the east and west of US 31.

County					
County	Tipton	Route US 3	1 @ SR 28	Des. No.	1382317
	<ul> <li>Conclusions on the east at</li> <li>The site represents a horizontal extent of s scope of work perform petroleum contamination is histo processes.</li> <li>Low levels of ground with construction of tt</li> <li>Proper Personal Prot potentially contamination federal, state, and low</li> </ul>	Recognized Envir oil and groundwate ned, it can be dete tion are present ov orical and has degr water contaminatio ne new intersection ection Equipment ( ted soil or groundw	onmental Condition r contamination can rmined that low leve er most of the site. I aded to current cond n will be encountere at SR 28 and US 3 PPE) should be use	(REC). While the not be delineate els of soil and gro t is likely that gro centrations as a ed during excava 1. ed by constructio	e vertical and d within the bundwater result of natural tion associated n personnel; any
	Conclusions on the west at manufactured home model	office, and before	that a gas station ar	e the same.	
	water at the intersection for capped as the project adva	commercial sites t			
Transve Project I	n <b>s</b> Jinal Encroachment rse Encroachment ocated within a regulated floodp located in floodplain within 1000		project Presence	Yes	No No X X
cuss impac Remarks:	Cts according to classification systems Page 11 of the "Waters of the "Waters of the "Waters of the "Waters of the the systems of the systems	he U.S. Determina ws the Floodway Z encroach upon the ural Resources (IDI	tion Form" complete one A/AE to follow I floodway zone. The NR) the floodplain is	ed by INDOT, Oc Dixon Creek. Th prefore, for purpo not regulated, b	tober 6, 2014 le project lses of the
	Tipton County has a floodp floodplain will be balanced				

\*If 160 or greater, see CE Manual for guidance.

See CE Manual for guidance to determine which NRCS form is appropriate for your project.

County	Tipton	Route	US 31 @ SR 28	Des. No.	1382317
Remarks:					
			on Policy Act, coordination		
			-106 on June 12, 201		
			160 points, this project		
			other than those alrea		
			e project's potential in		
	9	•	d. As noted elsewher	e, about 17 acres of	farmland,
	primarily in row crops	s will be acquired by	y the project.		

#### SECTION C – CULTURAL RESOURCES N/A Category **INDOT Approval Dates** Type Minor Projects PA Clearance Х Eligible and/or Listed **Resource Present Results of Research** Archaeology X NRHP Buildings/Site(s) NRHP District(s) NRHP Bridge(s) **Project Effect** No Historic Properties Affected No Adverse Effect Adverse Effect Х **Documentation Prepared\* Documentation** (mark all that apply) **ES/FHWA** SHPO Approval Date(s) Approval Date(s) Historic Properties Short Report September 9, 2014 October 21, 2014 Historic Property Report Х Archaeological Records Check/ Review Х November 5, 2014 November 12, 2014 Archaeological Phase Ia Survey Report Χ November 5, 2014 November 12, 2014 Archaeological Phase Ic Survey Report Archaeological Phase II Investigation Report Archaeological Phase III Data Recovery APE, Eligibility and Effect Determination Х November 21, 2014 November 12, 2014 800.11 Documentation Х November 21, 2014 December 18, 2014 \*See Appendix D: Section 106 800.11(f) Documentation MOA Signature Dates (List all signatories) Memorandum of Agreement (MOA) Х INDOT - January 6, 2015 FHWA - January 7, 2015 SHPO - January 9, 2015

This is page 16 of 29 Project name:

Indiana Department of Transportation							
County	Tipton	Route	US 31 @ SR 28	Des. No.	1382317		
categories out in local newsp	efforts to document cultura tlined in the remarks box. apers. Please indicate the p cction 106 work which must	The completion of a publication date, na	the Section 106 process me of paper(s) and the co	requires that a Legal comment period deadlii	Notice be published ne. Likewise include		
Remarks:	The Section 106 docur pages therein refer to t				ndices below and		
	Area of Potential Effect (A The adopted archaeolo archaeological APE ma miles in all directions fr maps in Appendix A: p	ogical APE includ ap in Appendix B: rom the intersection	p. 6). The adopted A	PE extended appro	ximately 0.85		
	Coordination with Consul On September 19, 201 Appendix E: 1-3), and historic properties: Ind and Tipton County Cor consulting parties. Con	4, the following p invited to be Sect iana Landmarks nmissioners. Note	ion 106 consulting par (Central Regional Offic e that the Indiana SHP	ties and to aid in the ce), Tipton County F 20 and FHWA are a	e identification of listorical Society, lutomatic		
	Archaeology: An Archaeological Rec 11/5/2014) was prepar November 5, 2014 (see and assessed two prev for the National Registe November 12, 2014, th reconnaissance report SHPO letter in Append	ed and submitted e Appendix F: pp. riously recorded s er of Historic Plac le Indiana SHPO , requiring avoida	to the Indiana SHPO 4-5). Reconnaissance ites. Only one site was es (NRHP). It is eligible concurred with the cor	for review and appr e identified eight arc s determined to be le under Criterion D nclusions of the arc	oval on chaeological sites) potentially eligible . In a letter dated haeological		
	Historic Properties: Architectural historians identified and evaluate Section 106 of the Nati Part 800 (Revised Jan December 12, 2000, a Properties Report (HPI	d above-ground r onal Historic Presuary 2001), the F nd incorporating a	esources within the pr servation Act (NHPA) of nal Rule of Revision of amendments effective	oject's APE in acco of 1966, as amende of Current Regulatio August 5, 2004. Th	rdance with ed, and 36 CFR ns, dated ne Historic		
	<b>Documentation, Findings:</b> Efforts to identify cultur Reconnaissance Repo	al resources are		0	eck and		
	INDOT assumed the p site and developed a M remaining on this site ( before construction in 2 pp. 9-11). The MOA was section above.	Nemorandum of A expected to be P 2015 (see INDOT	greement (MOA) to st hase II testing up to PI to FHWA/SHPO ema	ipulate archaeologic hase III data recove il dated 10/20/2014	cal work rry [mitigation]) in Appendix E:		
	After reconnaissance wacres was determined stipulation requiring the added as part of the M email dated 10/20/2014	necessary, due to e completion of a OA (see archaeo	o elimination of its acco Phase la survey of thi logical survey map in <i>l</i>	ess to US 31. As a is parcel prior to con	result, a struction was		

This is page 17 of 29 Project name: US 31 @ SR 28 New Interchange

Date: March 19, 2015

County Tipton

Route US 31 @ SR 28

Des. No. 1382317

Date:

March 19, 2015

In a letter dated October 21, 2014, the SHPO concurred with the conclusions of the Historic Properties Report that: "there are no above ground properties within the APE that are likely to be eligible for inclusion in the National Register of Historic Places" (see HPR - SHPO letter in Appendix E: pp. 4-5). However, a request was made concerning two signs associated with the "commercial establishment in the southeast quadrant of US 31 and SR 28 intersection." These signs were not considered eligible for the NRHP. One of the two signs (Sherrill's) has since been destroyed (hit by a truck), and the other is believed to be wanted by its owner.

In accordance with the National Historic Preservation Act, the views of the public were sought regarding the effect of the proposed project on the historic elements as per 36 CFR 800.2(d), 800.3(e) and 800.6(a)(4). The HPR, Early Coordination letter, the Finding of adverse effect, and 800.11 documentation (including a summary of the archaeological documentation) can be found at the IN-SCOPE website by searching the Des. No. 1382317: http://netservices.indot.in.gov/Section106Documents11g

A public notice was published in the *Tipton County Tribune* on Wednesday, November 26, 2014, with the end of the comment period Monday, December 29, 2014. Two comments were received. The Tipton County Historical Society (12/23/14) requested that historic signage from Sherrill's Restaurant and any other articles of historic significance be provided to them. They also wanted to be informed of any changes at Tucker Cemetery. The Indiana SHPO (12/18/14) concurred with the FHWA finding of "Adverse Effect" and approved the draft Memorandum of Agreement (MOA).

#### **Cemetery Development Plan**

This is page 18 of 29 Project name:

A Cemetery Development Plan (end of Appendix D) was developed by INDOT for the Tucker Cemetery in the southwest quadrant of the interchange because the project will disturb ground within 100 feet of it. Its access from US 31 will be eliminated, so an access road will be constructed south from SR 28. The Plan was approved by the Indiana Division of Preservation and Archaeology December 8, 2014. The Cemetery Development Plan limited construction disturbance to 45' from the roadway centerline. The necessity to do utility work made that limit impractical and the limit was expanded to 60' from the centerline through email approval by the Indiana SHPO February 4, 2015 (see last page of Appendix D).

## SECTION D – SECTION 4(f) RESOURCES/ SECTION 6(f) RESOURCES

Section 4(f) Involvement (mark all that apply) Presence Use Parks & Other Recreational Land Yes No Publicly owned park Publicly owned recreation area Other (school, state/national forest, bikeway, etc.) **Evaluations** Prepared FHWA Programmatic Section 4(f)\* Approval date "De minimis" Impact\* Individual Section 4(f)

US 31 @ SR 28 New Interchange

Form Version: June 2013 Attachment 2

County Tipton	Route	US 31 @ SR 28	Des. No. 1382317
Wildlife & Waterfowl Refuges National Wildlife Refuge National Natural Landmark State Wildlife Area State Nature Preserve		Presence	Yes No
Programmatic Section 4(f)* "De minimis" Impact* Individual Section 4(f)		Evaluations Prepared	FHWA Approval date
Historic Properties Sites eligible and/or listed on the NRHP		Presence X	Yes No
Programmatic Section 4(f)* "De minimis" Impact* Individual Section 4(f)		Evaluations Prepared	<u>FHWA</u> <u>Approval date</u>

\*FHWA approval of the environmental document also serves as approval of any Section 4f Programmatic and/or De minimis evaluation(s) discussed below.

Discuss Programmatic Section 4(f) and "de minimis" Section 4(f) impacts in the remarks box below. Individual Section 4(f) documentation must be separate Draft and Final documents. For further discussions on Programmatic, "de minimis" and Individual Section 4(f) evaluations please refer to the "Procedural Manual for the Preparation of Environmental Studies". Discuss proposed alternatives that satisfy the requirements of Section 4(f).

Remarks: The potentially NRHP-eligible archaeology site does not require preservation in place. Therefore, the FHWA determined on November 21, 2014, that the site is not a Section 4(f) resource. There are no other Section 4(f) resources.

Section 6(f) Involvement	Presence	Use	
		Yes	No
Section 6(f) Property			

Discuss proposed alternatives that satisfy the requirements of Section 6(f). Discuss any Section 6(f) involvement.

Remarks: No Section 6(f) resources are affected, as determined by property ownership records obtained through the Tipton County Geographic Information System (GIS) and a review of the National Park Service Land and Water Conservation Fund web site. No reference page is provided from that web site as there are no listings for Tipton County. The only public land is Tucker Cemetery. The project will not involve any properties acquired by or improved with the Land and Water Conservation Fund.

This is page 19 of 29 Project name: US 31 @ SR 28 New Interchange

County	Tipton		Route	US	31 @ SR	28	Des. No.	1382317
SECTION	E – AIR QUALITY							
Air G	Quality							
ls th If Y	nformity Status of the Proje ne project in an air quality nor ES, then: Is the project in the most curr Is the project exempt from cc If the project is NOT exempt Is the project in the Trans Is a hot spot analysis req	n-attaini rent MP onformit from co sportatio	O TIP? y? onformity on Plan	y, then: (TP)?	nance a	rea?	Yes         No           X         X	
Lev	el of MSAT Analysis required	?						
Lev	el 1a X Level 1b	Level	2	Level 3	3	Level 4	Level 5	
Remarks:	The project is located in pollutants and this project CFR Part 93 do not apply	t is no						
SECTION	F - NOISE							
<b>Noise</b> Is a noise ar	nalysis required in accordanc	e with F <b>No</b>	<sup>-</sup> HWA re <b>Yes/ [</b>	-	ns and I	NDOT's traffic	_	Yes No X
	of Noise Analysis			nber 19			<u> </u>	
Remarks:	The Noise Report and the This project is a Type I p <i>Policy</i> , a noise analysis v intersection of US 31 with "S" is the south leg, also 28.	roject. vas coi n SR 2	In acc nducted 8. "N" r	ordanc d. The means	e with 2 following the nor	23 CFR 772 ang table show th leg of the i	and the INDOT's vs the four legs o ntersection repre	<i>Traffic Noise</i> f the senting US 31,
	Interchange Leg	Ν	S	Е	W			
	# Receptors	0 <sup>1</sup>	2 <sup>2</sup>	0 <sup>3</sup>	2			
	Noise Abatement Criteria	F	B,F	F	B,F			
	Existing Noise	56	74	61	70			
	Future Noise	NA	66	NA	59			
	# Impacted	0	1	0	0			

This is page 20 of 29 Project name:

		Indiana Depai	rtment of Transp	ortation	
County	Tipton	_ Route	US 31 @ SR 28	Des. No.	1382317
	project will be ac <sup>2</sup> The cemetery is <sup>3</sup> Homes to the ea	quired by the project. considered to represent ast are more than 500' from	1 equivalent dwelling un om the east project limit.	omes at the north end of th it, plus one home $= 2$ .	
	home on the south le mitigation is feasible wall can be built the	eg is on the west sid as the driveway to re. On the east leg h	le of US 31. It is the the home is directly b	only impacted receive between US 31 and th 00 feet from the project	er, but not ne home, so no
	where noise abatem design criteria. Noise US 31's west side so cannot be effective. final design it has be feasible and reasona	ent is likely. Noise a e abatement has no buth of SR 28 has a A reevaluation of th een determined that able, the abatement batement measure(s	abatement is based ut t been found to be fe driveway opening di e noise analysis will conditions have char measures might be will be made upon	iana has not identified pon preliminary designasible because the si rectly onto US 31, so occur during final des nged such that noise provided. The final de the completion of the	n costs and ngle home on a noise wall ign. If during abatement is ccision on the

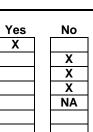
diana Danartmant of Trananartati

## SECTION G – COMMUNITY IMPACTS

#### Regional, Community & Neighborhood Factors

Will the proposed action comply with the local/regional development patterns for the area? Will the proposed action result in substantial impacts to community cohesion? Will the proposed action result in substantial impacts to local tax base or property values? Will construction activities impact community events (festivals, fairs, etc.)? Does the community have an approved ADA transition plan? If No, are steps being made to advance the community's transition plan?

Does the project comply with the transition plan? (explain in the remarks box)



Remarks:

Remarks:

The project is outside of a community, so there is no applicable ADA transition plan.

Current zoning shows commercial use on the northwest, southwest, and southeast corners and industrial use on the northeast corner. The Tipton County Land Use Plan (adopted July 12, 2013) shows a similar pattern, but less commercial land, especially on the southeast corner, where all land is shown as agricultural. The access control brought by the project extends to the limits of the identified commercial use in the Land Use Plan.

#### Indirect and Cumulative Impacts

Will the proposed action result in substantial indirect or cumulative impacts?

The project will improve access for the Chrysler Transmission Plant. It will continue the conversion of US 31 to a limited access facility between Indianapolis and South Bend, supporting regional and state economic development. The presence of the Tipton Service Utility B (drinking water supplier)

This is page 21 of 29 Project name: US 31 @ SR 28 New Interchange

Date: March 19, 2015

No

Х

Yes

US 31 @ SR 28 New Interchange

## Indiana Department of Transportation

US 31 @ SR 28

means that the project interchange has the infrastructure to develop. However, the Land Use Plan shows the land around the interchange as agricultural. Indirect and cumulative impacts can only occur if the County changes the local zoning.

#### **Public Facilities & Services**

Tipton

County

Will the proposed action result in substantial impacts on health and educational facilities, public and private utilities, emergency services, religious institutions, airports, public transportation or pedestrian and bicycle facilities? *Discuss how the maintenance of traffic will affect public facilities and services.* 

Route

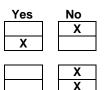
Remarks: The project will not negatively impact health and educational facilities, public or private utilities, emergency services, religious institutions, airports, or public transportation. Pedestrians and bicyclists will continue to use the highway shoulders. INDOT has a protocol to notify local emergency services, schools and the Chrysler Transmission Plant in advance of the closure to advise them of road closures and detours during construction. The defined detour route over state highways is 42 miles.

**Environmental Justice (EJ)** (Presidential EO 12898) During the development of the project were EJ issues identified? Does the project require an EJ analysis? If YES, then:

Are any EJ populations located within the project area? Will the project result in adversely high or disproportionate impacts to EJ populations?

Minority Comparison		COC*	AC**
	Indiana	Tipton County	Census Tract 203
Total Population	6,485,530	15,917	3,112
White	5,284,553	15,322	3,054
Minority	1,200,977	595	58
Percent Minority	18.5%	3.7%	1.9%
125% of COC		4.7%	AC<125% COC
		No Percent Minor	ity EJ Impact
Poverty Comparison		COC*	AC**
	Indiana	Tipton County	Census Tract 203
Total Population	6,287,582	15,551	3,111
Poverty	927,123	1,118	66
Percent in poverty	14.7%	7.2%	2.1%
125% of COC		9.0%	AC<125% COC
		No Percent Low In	come EJ Impact
COC* = Community of	Comparison = 1	Tipton County	
AC** = Affected Comm	nunity = Census	Tract 203, Tipton 0	County

This is page 22 of 29 Project name:



Des. No.

1382317

Yes

No

Х



		-		-		
County	Tipton	Route	US 31 @ SR 28	De	s. No.	1382317
Remarks:	The project will decrease trav The project meets the thresho acquisition acreage exceedin the project, based on intervie above. The data available fro the percent minority and perc Community (Census Tract 20 comparison, which is Tipton 0 There will therefore be no dis populations of EJ concern as	old for EJ a g one half ws with all om the 2012 cent low inc 03) and less County.	analysis due to rele acre. No minority the property owne 2 American Comm come are below 50 s than 125% of the ately high adverse	ocations exceeding or low income p ers and the analy- nunity Survey 5-Y 0% of the total po e percentages for e environmental o	ng two a bersons sis show 'ear Est pulation the cor r health	and the are affected by wn in the table imates show both in the Affected mmunity of impacts to
Will the pro Is a Busines Is a Concep Has utility re	of People, Businesses or Farms posed action result in the relocatio ss Information Survey (BIS) require otual Stage Relocation Study (CSR elocation coordination been initiate	n of people, ed? S) required ed for this pr	? oject?			Yes No X X X X X X
	relocations: Residences:		sinesses: 5	Farms: 0	Other	
Remarks:	A CE-1 was prepared in Deca amended September 29, 201 purchase have been made by acquisition efforts account for	4, to add a y INDOT fo	another five proper or each of these pr	ties for early acq operties. Togeth	uisition. Ier these	Offers for
	Kitchen Table meetings have is not required. Three busine community. The ratio of 5 to study.	sses will be	e relocated compa	red to over 100 i	n Tiptor	n, the nearest
	The acquisition and relocation Uniform Relocation Assistant Relocation resources are avain No person displaced by this p comparable replacement hou	ce and Rea ailable to al project will	al Property Acquisi I residential and b be required to mo	tion Policies Act usiness relocated ve from a displac	of 1970 es witho	, as amended. out discrimination.
	Coordination of with utilities h permanent easements have l side of US 31 that will have to and SR 28 in the SE quadran serve the area west of US 31 lines serving the Chrysler Tra however, future expansion ac allow future water and sanital quadrants.	been initiat b be reloca It that will h will have t ansmission ccommoda	ed. ATT has two ted. TDS Telecor have to be relocate to be relocated. T Plant. The projections under US 31	in-ground fiber op n has communica ed. Duke Energy he City of Tipton ct has no impact t and SR 28 will b	otic line ation lin distribu has wa to these be part c	s along the west es along US 31 ition lines that ter and sanitary facilities, of the project to

## SECTION H – HAZARDOUS MATERIALS & REGULATED SUBSTANCES

This is page 23 of 29 Project name:

County Tipton	Route	US 31 @ SR 28	Des. No.	1382317
Hazardaus Matariala & Dagulated S	ubstances (Mark a	ll that apply)	<b>Documentation</b>	
Hazardous Materials & Regulated So Red Flag Investigation	ubstances (ivialit a	iii that apply)	X	
Phase I Environmental Site Assessme	nt (Phase I ESA)			
Phase II Environmental Site Assessme	· · · · ·		X	
Design/Specifications for Remediation	required?		X	
	No Yes/ Da	ate		
ES Review of Investigations	Decemb	per 16, 2013		
clude a summary of findings for each in	vestigation.			

Remarks: The Red Flag Investigation completed on June 18, 2013 by INDOT used a coverage area <sup>1</sup>/<sub>2</sub> mile bevond the limits of the intersection leas. The investigation found: 1 brownfield site: 1 confined feeding operation; 2 leaking underground storage tanks, 1 active underground storage tank, and 2 institutional control sites. All of these sites will be affected, except the confined feeding operation. The Red Flag Investigation found a Phase I Environmental Site Assessment was performed in 2007 by Schneider Engineer for a property on the northeast corner of the intersection. The Red Flag Investigation specifically recommended a Phase II Site Assessment at the southwest corner of the intersection. INDOT performed two Phase II Site Assessments during December 2013. Tipton East and Tipton West, reflecting investigations to the east and west of US 31, respectively (report summaries are in Appendix F). Conclusions on the east are: • On the northeast corner of US 31 and SR 28, a petroleum release was reported by Day's Marathon on October 1, 2007. Several investigations were performed and 1,387 tons of petroleum contaminated soil were removed for disposal in 2009. Low levels of groundwater and soil contamination remain on this site. According to IDEM records. Sherrill's Gas Station, which is located on the east side of US 31 on the third parcel south of SR 28 is not an active gas station; however, it has been an active LUST site since 2007. Petroleum and lead contamination of soil and groundwater are of concern at this site. August Mack Environmental is currently performing additional site investigation to further delineate the extent of contamination. The site south of Sherrill's Gas Station represents a REC. While the vertical and horizontal extent of soil and groundwater contamination cannot be delineated within the scope of work performed, it can be determined that low levels of soil and groundwater petroleum contamination are present over most of the site as a result of the past operation of a gas station using USTs. It is likely that the soil and groundwater contamination are historical and have degraded to current concentrations as a result of natural processes. Additional soil or groundwater sampling and testing are not recommended. Low levels of soil and groundwater contamination will be encountered during excavation associated with construction of the new intersection at SR 28 and US 31. Proper PPE should be used by construction personnel; any potentially contaminated soil or groundwater encountered should be handled according to federal, state, and local regulations. Exploratory excavation is recommended to confirm the location of the USTs. Subsequently, those USTs should be properly closed by removal from the ground.

ounty	Tipton	Route	US 31 @ SR 28	Des. No.	1382317
	<ul> <li>The water sat at 13.8 parts receipt of the</li> </ul>	mple from the hydrau per billion (ppb). Add analytical results, the	with respect to contami ulic lift indicated a low l ditional sampling of the e sludge will be charac ording to federal, state,	level of PCBs, name e sludge will be conc cterized under RCR	Jucted. Upon A, the contents

#### **SECTION I – PERMITS CHECKLIST**

Permits (mark all that apply)	Likely Required
Army Corps of Engineers (404/Section10 Permit) Individual Permit (IP) Nationwide Permit (NWP) Regional General Permit (RGP) Pre-Construction Notification (PCN) Other Wetland Mitigation required	X X
Stream Mitigation required IDEM Section 401 WQC Isolated Wetlands determination Rule 5 Other Wetland Mitigation required Stream Mitigation required	X X X
Construction in a Floodway Navigable Waterway Permit Lake Preservation Permit Other Mitigation Required US Coast Guard Section 9 Bridge Permit Others (Please discuss in the remarks box below)	

Remarks:

The project will require a USACE 404 Nationwide permit and IDEM 401 Water Quality Certification. It will also require a Rule 5 permit because more than an acre of property will be disturbed.

#### SECTION J- ENVIRONMENTAL COMMITMENTS

The following information should be provided below: List all commitments, name of agency/organization requesting the commitment(s), and indicating which are firm and which are for further consideration. The commitments should be numbered.

Remarks:

Firm:

1. Four sites, all former gas stations, are located at this intersection. One site is an active remediation site with soil and groundwater contamination. The other three sites have been

This is page 25 of 29 Project name: US 31 @ 3

County	Tipton	Route         US 31 @ SR 28         Des. No.         1382317
		documented to have low levels of petroleum contaminated soil and groundwater. A
	2.	consultant/contractor experienced in the area of remediation should be consulted. (INDOT) Proper PPE should be used by construction personnel; any potentially contaminated soil or groundwater encountered should be handled according to federal, state, and local regulations. (INDOT)
	3.	PCBs were detected in what is thought to be the former hydraulic lift on the west side of US 31. A contractor/consultant should be consulted for remediation of this area. (INDOT)
	4.	If any potential hazardous materials are discovered during construction the IDEM Spill Line should be notified with details of the discovery within 24 hours. (INDOT)
	5.	contacted immediately. (INDOT)
	6.	The mitigation commitments contained in the MOA for the adversely affected archeological site are:
		A. The Phase Ia archaeological reconnaissance identified one site, 12-Ti-254, recommended as potentially eligible for inclusion on the National Register. Before construction in 2015, Phase II testing shall be performed at the site to determine eligibility. If the site is determined eligible for inclusion on the National Register, Phase
		III data recovery shall be conducted to mitigate for project impacts to the site. B. No less than 10% of the site as defined by the Phase Ia survey shall be tested during Phase II investigations; Phase III data recovery, if required, shall excavate an additional 35% in addition to the Phase II 10% of the site area as mitigation.
		C. Prior to fieldwork, an archaeological work plan outlining the methodologies to be followed during Phase II and Phase III investigations shall be submitted to the Indiana Department of Natural Resources, Division of Historic Preservation and Archaeology for approval under IC-14-21-1-25.
		D. A report of investigations detailing all archaeological investigations shall be provided to SHPO for their approval within six (6) months after fieldwork ends. All cultural material shall be curated at Applied Anthropology Laboratories, Ball State University, Muncie, Indiana.
		E. Prior to construction in 2015, a Phase Ia field reconnaissance will be conducted for an approximate 10 acre parcel subject to acquisition that was added after the 2014 Phase Ia reconnaissance was complete (see Appendix A:6 in the 800.11 documentation for specific location).
		F. All archaeological investigations shall be conducted according to the Secretary of the Interior's Standards and Guidelines for Archaeology, Indiana Code 14-21-1, 312 IAC 21, 312 IAC 22, and the most current Guidebook for Indiana Historic Sites and
		Structures Inventory – Archaeological Sites. G. If any human remains are encountered during the project, work shall cease in the immediate area and the human remains left undisturbed. The FHWA will contact the county coroner and law enforcement officials immediately, and the discovery must be
		reported to the Indiana SHPO within two (2) business days. The discovery must be treated in accordance with IC 14-21-1 and 312 IAC 22. If the remains are determined to be Native American, the FHWA will notify the appropriate Federally recognized Indian
		Tribes, and the Indiana SHPO will provide notice to the Native American Affairs Commission as per IC 14-21-1-25.5. Work at this site shall not resume until a plan for the treatment of the human remains is developed and approved in consultation with the Indiana SHPO, the INDOT Cultural Resources Office, and any appropriate consulting
		Indiana SHPO, the INDOT Cultural Resources Office, and any appropriate consulting parties. The plan will comply with IC 14-21-1, 312 IAC 22, the most current Guidebook for Indiana Historic Sites and Structures Inventory – Archaeological Sites, and all other appropriate Federal and State guidelines, statutes, rules, and regulations.
		H. In ensuring that any human remains and grave goods identified are treated in a sensitive, respectful, and careful manner, FHWA shall be guided by the Council's "Policy Statement Regarding Treatment of Human Remains and Grave Goods"
	L	roncy statement regarding rreatment of ruman remains and Stave Soous

County	Tipton	Route	US 31 @ SR 28	Des. No.	1382317
	<ul> <li>(February 23, 2007), the Native American Graves Protections and Repatriation Act ("NAGPRA") regulations set forth in 43 CFR 10, and other guidelines as appropriate.</li> <li>7. With respect to Tucker Cemetery and its Cemetery Development Plan: all road rehabilitation activities and equipment use will take place outside the boundary of the cemetery including staging, stockpiling, and temporary land use activities. Any proposed changes to the Cemetery Development Plan for maintenance purposes within 100 feet of the cemetery shall be submitted to the Division of Historic Preservation and Archaeology in writing (email is acceptable) for review and comment prior to implementation. The approved Cemetery Development Plan is not transferable. (IDNR - DHPA)</li> </ul>				
		<ul> <li>Further Consideration:</li> <li>1. The hydrologist for the Tipton Utility Service B (wellhead) in an email of July 17, 2014, indicates "no concerns" but "INDOT should be aware that any pre-existing soil/groundwater contamination encountered during construction (i.e. gas stations at the intersection of [US] 31 and [SR] 28) will need to be addressed promptly" and "contractors must be diligent to reduce the potential for chemical and fuel spills. Secondary containment for fuel/chemical storage and training of construction personnel regarding best management practices for spill containment and cleanup, and spill reporting in the WHPA should be a requirement."</li> </ul>			

### SECTION K- EARLY COORDINATION

Please list the date coordination was sent and all agencies that were contacted as a part of the development of this Environmental Study. Also, include the date of their response or indicate that no response was received. INDOT and FHWA are automatically considered early coordination participants and should only be listed if a response is received.

Remarks:

An Early Coordination Letter with accompanying graphics was sent out May 23, 2014 (Appendix H). A date in the table below means a response was received. A blank cell means no response was received. All responses are included in Appendix H.

Agency	Response Received	Response Location
US Fish and Wildlife Service	6/18/14	Appendix H
US Dept. of Housing and Urban		
Develop.		
National Park Service		
US Army Corps of Engineers,		
Louisville Dist.		
Natural Resources Conservation	6/12/14	Appendix H
Service		
INDOT – Aviation Section		
IDNR – Fish and Wildlife	6/18/14	Appendix H
IDEM - Groundwater	6/16/14	Appendix H
IDEM - (Electronic Response)	12/29/14	Appendix H
Indiana Geological Survey	6/18/14	Appendix H
Tipton County Drain Board		

County	Tipton	Route	US 31 @ SR 28	Des. No.	1382317
			1		
		Tipton County Economic			
		Development Corp.			
		Tipton County Commissioners			
		Tipton County Council			
		Tipton County Surveyor			
		Tipton County Highway Department			
		Tipton County Plan Commission			

County Tipton

Route US 31 @ SR 28

Des. No. 1382317

# **Appendices:**

Appendix A: CE Threshold Table

Appendix B: Maps and Graphics

Appendix C: Public Involvement Materials

Appendix D: Section 106 Materials and Tucker Cemetery Development Plan

Appendix E: State Transportation Improvement Program (STIP)

Appendix F: Red Flag Investigation and Phase II Hazardous Materials

Appendix G: Waters of the U.S. Determination Form

Appendix H: Early Coordination

Appendix I: Noise Study

# Appendix A Categorical Exclusion Level Thresholds

	Level 1	Level 2	Level 3	Level 4
Relocations	None	≤2	<mark>&gt; 2</mark>	> 10
Right-of-Way <sup>1</sup>	< 0.5 acre	< 10 acres	≥ 10 acres	≥ 10 acres
Length of Added	None	None	Any	Any
Through Lane				
Permanent Traffic	None	None	Yes	Yes
Pattern Alteration				
New Alignment	None	None	< 1 mile	≥ 1 mile <sup>2</sup>
Wetlands	< 0.1 acre	< 1 acre	< 1 acre	≥ 1 acre
	≤ 300 linear feet of	> 300 linear feet	N/A	N/A
Stream Impacts*	<mark>stream impacts, no</mark>	impacts, or work		
otream impacts	work beyond 75 feet	beyond 75 feet from		
	from pavement	pavement		
Section 4(f)	<u>None</u>	None	None	Any impacts
Section 6(f)	None	None	Any impacts	Any impacts
	"No Historic Properties	"No Adverse Effect" or	N/A	If ACHP involved
Section 106*	Affected" or falls within	" <mark>Adverse Effect"</mark>		Or
	guidelines of Minor			Historic Bridge
	Projects PA			Involvement <sup>7</sup>
Noise Analysis Required	No	No	Yes <sup>3</sup>	Yes <sup>3</sup>
	"Not likely to	N/A	N/A	"Likely to Adversely
	Adversely Affect", or			Affect" <sup>4</sup>
Threatened/Endangered	Falls within Guidelines			
Species	of USFWS 9/8/93			
	Programmatic			
	Response			
Sole Source Aquifer	Detailed Assessment	Detailed Assessment	Detailed Assessment	Detailed Assessment
Groundwater	Not Required	Not Required	Not Required	Required
Assessment				
Approval Level • ESM <sup>5</sup>	Yes	Yes	Yes	Yes
	res	res	Yes	Yes
				Yes
• FHWA				165

<sup>1</sup>Permanent and/or temporary right-of-way.

<sup>2</sup>If the length of the new alignment is equal to or greater than one mile, contact the FHWA's Air Quality/Environmental Specialist.

<sup>3</sup>In accordance with INDOT's Noise Policy.

<sup>4</sup> If the project is considered Likely to Adversely Affect Threatened and/or Endangered Species, INDOT and the

FHWA should be consulted to determine whether a higher class of document is warranted.

<sup>5</sup>Environmental Scoping Manager

<sup>6</sup>Environmental Services Division

<sup>7</sup> Any involvement with a bridge processed under the Historic Bridge Programmatic Agreement

# Appendix B Location Map and Graphics

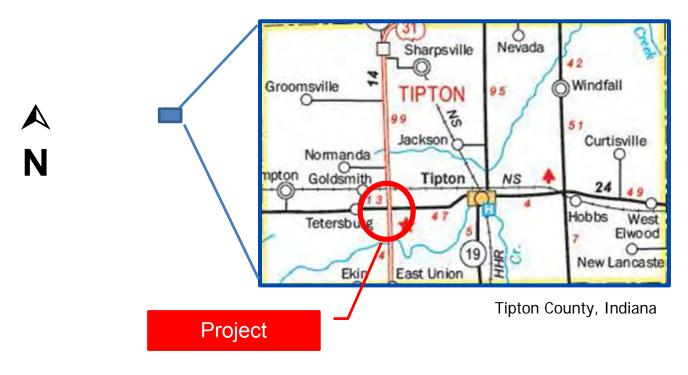


Figure 1 - Project Location

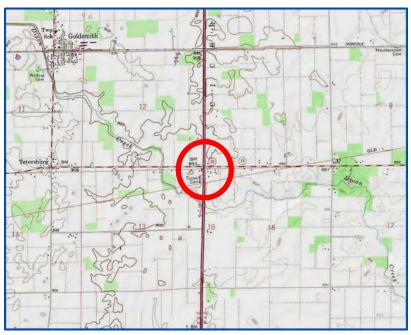


Figure 2 – Topographic Map



Figure 3 – Ground Level Photos

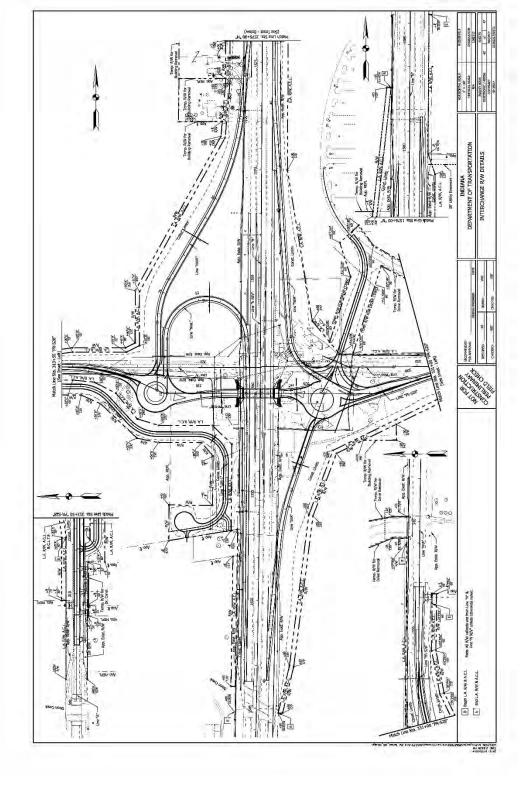


Figure 3 – Preferred Alternative – Plan View Source: URS, September 25, 2014



Figure 4 – Preferred Alternative – Aerial View Source: URS, September 25, 2014



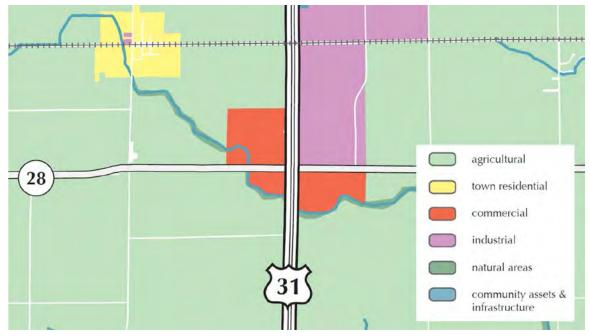
Figure 5 – Alternative 5 Roundabout Details

Source: Engineering Report: Des 1382317



Figure 6 – Current Zoning

Source: Tipton County Comprehensive Plan Adopted July 12, 2013.





## Appendix C Public Involvement

- 1. Public Involvement Plan
- 2. Outreach Meeting Minutes
- 3. Kitchen Table Meeting and Property Owner Notice Examples
- 4. Public Hearing Notice
- 5. Public Hearing Materials
- 6. Summary of Public Comments
- 7. A copy of the Public Hearing Certification

### 1. US 31 at SR 28 Public Involvement Plan Des. # 1382317

This project is very rural in nature. The affected public is largely confined to the node of development around the existing interchange. The commercial entities at the intersection (three active businesses), plus three homes to the north and two to the east will be relocated. Tipton, the nearest community, is a full four miles to the east of the project. The overwhelming set of people affected are the road users.

Chrysler employees, understood to be increasing from 400 today to 1,000 by the end of 2014, will benefit through a direct exit from their plant on the northeast corner of the existing intersection to the roundabout on the east side of the interchange. Discussion with Chrysler indicate most of their workers live to the north of the plant, and this egress point will facilitate their homebound travel.

An initial Local Coordination Meeting was held with officials October 17, 2013 at the Tipton County Community Foundation Building. A meeting was held with Chrysler officials October 22, 2013, at the INDOT Greenfield District Office. A follow-up Local Coordination Meeting was held with local officials on October 29, 2013.

A CE 1 was prepared in December 2013, for advance acquisition of six of the affected properties. That document was amended to add five more properties. The amended early acquisition request was approved by FHWA October 15, 2014.

Notices were sent by URS Corporation to all property owners along the US 31 and SR 28 within the project limits stating that field surveys would be undertaken and that project relocations would be necessary. Subsequently, URS staff contacted all the property owners and met face-to-face with them at "Kitchen Table" meetings (April 2014). These meetings informed property owners of project timetables, including the acquisition process, and explain when INDOT and/or consultant staff would be on their property and why. Information was obtained from property owners with respect to drainage, wells, other structures, any knowledge of property contamination, and the like. Additional meetings have been held with owners of properties subject to early acquisition.

Early Coordination letters were sent May 23, 2014, to the: Tipton County Drain Board, Economic Development Corporation, County Commissioners, Council, Surveyor, Highway Department, and Plan Commission; the Mayor of Tipton; and, First Farmers Bank & Trust.

Based on INDOT's FHWA-approved public involvement guidelines, a public hearing will be held due to the significant amount of new right-of-way acquisition (50 acres) and permanent traffic pattern changes brought by the intersection to interchange conversion. The CE will be updated after the public hearing process and before approval.

INDOT Cultural Resources has prepared a draft Memorandum of Agreement for an archeological site adversely affected by the project. It is anticipated that the Section 106 process will be completed successfully in January 2015 (Appendix C – Section 106 Materials).

## 2. Outreach Meeting Minutes

Minutes for a series of pertinent meetings follow.



- Two 10.5 hr shifts per day (6 am 4:30 pm, 7 pm to 5:30 am).
- © Currently will not utilize the full site. May expand later.
- Facility has 1200 parking slots.
- Plant Site Operations / Future Improvements:
  - Landscaping along US 31 frontage.
  - Potential additional expansion between buildings (eliminate covered breezeway).
  - No gates or security to enter their employee parking lot. Detention on all sides. Emergency response road all the way around the plant. Chrysler would consider having staff to enter and exit off of CR 560 West on an interim basis.
  - Future expansion could be on the north side of the plant.
  - Mixing of employee and truck traffic has not been considered.
- Traffic Impact Study:
  - Currently under development. Nothing submitted to INDOT.
  - 50 trucks in 50 trucks out per day (All from north. Supplies from Kokomo, Product to Toledo)
- Other
  - o Traffic Maintenance could potentially be served by CR 560 West extension to Division Road. Chrysler Corp would consider temporarily allow staff to use the northern fire lane to access CR 560 West if there drive was temporarily closed.
  - o INDOT would incur all expenses to restore any drive or detention pond from project impacts.
  - Fiber optic / data line enters the plant from US 31 on the west side. Clark Dietz will investigate and determine exact location.





Chrysler Corporation Meeting - 10/22/2013

Meeting Minutes

#### **Interchange Alternatives:**

- Interchange alternatives under consideration.
  - #1: INDOT's Modified Diamond with SE Loop
  - o #2: INDOT's Tight Diamond with roundabout terminals
  - #3: INDOT #3: Modified Diamond with NW Loop
  - o #4: Two Quadrant Diamond (with roundabout ramp terminals)
  - #5: Two Quadrant Diamond (with traditional intersection ramp terminals)

A variation to Alternative 4 was briefly discussed. Includes a bypass lane to go north from coming out of the plant. **URS will investigate and develop an alternative.** 

<u>URS will review the traffic forecasts to see if this new information impacts it. Employees are off</u> peak, so likely will have a spreading effect during the AM peak period.

#### **Chrysler Corporation Input**

- Project Expectations
- Communications
- Maintenance of Traffic
- Other

**Open Discussion** 

**Action Items** 





#### Meeting Minutes

Meeting Location / Time: Tipton County Community Foundation Building, 1:30-3:00 PM Meeting notes in blue italics. <u>Action items in bold underline</u>

#### Introductions

#### Attendees

- Tim Muench INDOT
- Gary Mroczka URS Corporation
- Jay Vorisek CrossRoad Engineers
- Katie Wertz Development Concepts
- Jeff Sheridan Tipton County Economic Development Office
- Tom Dolecal First Farmers Bank & Trust
- Ron Warren Tipton County Economic Development Office
- Joe VanBibber Commissioner, Tipton County
- Phil Heron Commissioner, Tipton County
- Don Havens Mayor, City of Tipton
- Monty Henderson City of Tipton Redevelopment

#### Project Activities since 10/17/13 Meeting

- Project Meeting with Chrysler Corporation
- Project Meeting with Greenfield District
- Project Meeting concerning Tucker Cemetery with INDOT Environmental Services
- Field Site Visit
- Interchange Alternative Preliminary Layouts
- Interchange Alternative Operational Analysis

Gary Mroczka provided a brief summary of activities and project developments since the last meeting.

#### Interchange Alternatives:

- Interchange alternatives under consideration.
  - #1: Modified Diamond with SE Loop
  - o #2: Tight Diamond with roundabout terminals
  - #3: Modified Diamond with NW Loop
  - #4: Two Quadrant Diamond (with roundabout ramp terminals)
  - o #5: Modified Diamond with roundabout terminals, direct Chrysler Connection

Gary Mroczka and Jay Vorisek presented each interchange alternative, explaining the geometric details, right-of-way and land use impacts, access control and operational analysis.

A new alternative was developed based on input from Chrysler Corporation and City of Tipton Planning. The new alternative is similar to alternate #4 with the addition of a northeast ramp in-lieu of the southeast loop. The alternative will allow for a right turn bypass of the eastern roundabout for workers





#### Meeting Minutes

exiting the Plant to go north on US 31. This movement is anticipated to be about 400 vph at shift changes due to the fact that majority of the workforce currently resides in Kokomo.

#### **Preliminary Interchange Alternative Analysis Results**

All of the interchange configurations operate at acceptable levels-of-service. Ramp junctions with US 31 all operate at LOS A. Intersections operate at LOS C or better.

#### City of Tipton / Tipton County Input / Feedback

Tipton and Tipton County officials will be meeting on Tuesday, 11/6/13 at 1:30 pm at the Tipton County Community Foundation Building to discuss all of the interchange alternatives.

Open Discussion

Action Items

- Feedback due by COB Tuesday, 11/6/13
  - o Fatal Flaws
  - Access Control / Local Service Roads

#### Next Meeting

• Tipton and Tipton County officials will be meeting on Tuesday, 11/6/13 at 1:30 pm at the Tipton County Community Foundation Building to discuss all of the interchange alternatives.





#### **INDOT Meeting Agenda**

Meeting Location / Time: Tipton County Community Foundation building 10:00-11:30 AM

#### Introductions

#### Attendees:

- Tim Muench INDOT
- Gary Mroczka URS
- Jeff Sheridan Tipton County Economic Development Office
- Ron Warren Tipton County Economic Development Office
- Phil Herron Commissioner, Tipton County
- Mike Cline Commissioner, Tipton County
- Don Havens Mayor, City of Tipton
- Monty Henderson Tipton RDC
- Joe Van Bibber Commissioner, Tipton County

Project Activity Timeline – G. Mroczka

- 12/5/13: Engineering Assessment Approved
- 1/3/14: NEPA CE 1 Approved for Advanced Acquisitions
- 1/15/14: INDOT Announcement of URS as the Designer
- 3/10/14: NTP to URS
- 3/31/14: FHWA MAP-21 Advanced Acquisition Packet Approved
- 4/3/14: Practical Design Workshop
  - INDOT Concurrence 5/2/14
  - o Elements incorporated
    - Request Chrysler to donate R/W
    - Compress interchange
    - Eliminate Dixon Creek Ramp Bridge
    - SR 28 Shoulders Widths: 8' (6' paved)
    - Reduce limits of access control
    - Single lane roundabouts
    - Shorten SR 28 bridge
    - Reduce roundabout lighting
      - Tapered type exits
  - 4/8/14 4/18/14: Kitchen Table Meetings
- 4/22/14: Coordination Meeting with DCI
- 4/24/14: Tipton County Drainage Coordination Meeting
- 5/23/14: NEPA Early Coordination Initiated
- 6/23/14: Appraising Meetings for Advanced Acquisitions
- 6/23/14: Interchange Geometrics / Grade Review Meeting

Gary Mroczka provided an update on project activities since the last meeting in October 2013.



•



Tipton County Update Meeting - 6/25/2014

#### INDOT Meeting Agenda

Commissioner Van Bibber, Mayor Havens and Jeff Sheridan all expressed their concern over the project communication related to the letting date shift back of 6 months to August 2015 and the modest changes to the interchange as part of Practical Design.

Gary Mroczka and Tim Muench describe the program goals and the changes which are being incorporated into the design. The main changes to the interchange design due to Practical Design are: 1) compressing the interchange to reduce right-of-way impacts, reduce limited access limits to minimize local service roads, the elimination of the Dixon Creek bridge, single lane roundabouts to reduce the width of the SR 28 bridge.

The roundabouts are being designed to be convertible to a two lane roundabout at a later date.

The Chrysler drive is still planned to be part of the east roundabout. Operational and geometric details will be further studied.

Tipton County Update - Tipton / Tipton County Reps

*Chrysler plant currently has one transmission line operational and a second later this year. CR 560 E project is underway and is expected to be completed by fall 2014.* 

Gary Mroczka stated that DCI has not reported back with a new plan for the infrastucture to serve the west side of US 31.

If Tipton County desires to pursue the accommodate of future water/sewer facilities to the west side of US 31, Tipton County of the Tipton County utilities will be have cover the expense.

Interchange Geometrics (20% Complete) – G. Mroczka

- SR 28 Horizontal & Vertical Alignment
- Interchange Ramps Horizontal & Vertical Alignment
- Typical Cross Sections
- Preliminary Drainage Plan

Schedule / Future Activities - G. Mroczka

- Preliminary Field Check Early August
- Public Hearing Mid to Late August
- Tipton County Drainage Coordination Late July

Action Items / Follow-up

URS will provide Jeff Sheridan a copy of similar scale to Alternate #5 for the current design in order to compare. Tip ton County will respond within 30 days.



31 28 INTERCHANGE

Chrysler Drive / E. Roundabout Meeting – 9/8/2014

Meeting Location / Time: Tipton County Community Foundation building August 26, 2014, 1:30-3:00 PM

AGENDA

Introductions

Project Update - Gary M

Chrysler Drive Discussion - Gary M

- Update on Operations
- Site Specifics / On-site Drainage, Utilities and Landscaping
- Location / Tie in
- Treatment to existing drive / Traffic Signal

East Roundabout Discussion - Jay V.

- Design Details
- Signing and Pavement Markings Specifics / On-site Drainage and Utilities

Summary / Action Items

Meeting Notes:

#### Attendees:

Tim Muench, Keith Myers, Scott Sipes and Jim Poturalski – INDOT, Gary Mroczka - URS, Jay Vorisek – CrossRoad Engineers, Phil Herron, Joe Van Bibber – Tipton County, Ron Warren & Jeff Sheridan – Tipton County Economic Development Office, Phil Beer – Tipton County Engineer, Don Havens – City of Tipton, John McAdams and Mike Taylor – Chrysler Corporation

**Meeting Purpose:** To coordinate with Chrysler Corporation design specifics of the proposed relocated drive off the northbound ramp roundabout.

Project Update: Gary Mroczka gave a brief project update.

- Interchange is a modified diamond interchange with roundabout ramp terminals.
- Schedule: Project is planned to be let in August 2015.
- Recent Activities: Geotechnical field exploration is complete. Appraisals and some offers are being
  presented to the six advanced acquisition parcels near the intersection.

#### **Chrysler Drive Discussion:**

- Update on Operations:
  - D The Chrysler Tipton Transmission Plant has a current staff of 850 across two daily shifts.
  - The staff works over alternate work schedules. A third shift will start in order to have almost continuous operations.
  - The two ten hour shifts are 6:00 am to 4:20 pm, and 7:00 pm to 5:20 am.



C-9

- Site Specifics / On-site Drainage, Utilities and Landscaping
  - Chrysler is currently designing and will constructing a flag pole with landscaping near the west end of the existing parking lot. Design has been developed to avoid impacts from the interchange.
  - As verified by Chrysler Corporation staff, no utilities should be impacted by the new driveway.
- Location / Tie in:
  - The presented design illustrates a curve tie in rather than a "T". Chrysler representatives concurred with a curve tie in.
  - HMA is acceptable pavement treatment for the new driveway.
  - With the removal of the existing drive, limited access control right-of-way is planned along SR 28 frontage.
- Treatment to existing drive / Traffic Signal
  - Chrysler will have no use for the existing drive and traffic signal and prefers that they are removed and as part of the project.

#### **East Roundabout Details:**

- Jay Vorizek of CrossRoad Engineers presented the methodology regarding the traffic assignment and roundabout analysis.
  - INDOT provided traffic forecasts for the interchange. URS/CrossRoad then added the Chrysler traffic distributed as follows: 50% from the north, 25% from the south, 14% from the east and 11% from the west.
  - URS/CrossRoad analyzed the interchange with this anticipated demand which developed delays of 40 seconds and vehicles queues up to 10 cars during the AM shift change. Non Chrysler traffic demand is off peak during this period.
  - Mr. Beer requested information on when will the east roundabout fail?
  - Mayor Havens asked the question: What happens if more than expected traffic growth occurs?
  - Project team will provide information.

#### **Other Notable Comments:**

 A request to remove the chain link type fence at the proposed limited access right-of-way was made by Tipton County and Chrysler. Since the facility is not an interstate and the fence is used to delineate right-of-way, INDOT has allowed the removal of the fence in Hamilton County. Jim Poturalski concurred to remove the fence from the project. Gary Mroczka will follow-up with Tim Muench with a more tech memorandum for documentation.

#### Action Items:

- Mike Taylor of Chrysler Corporation will provide Gary Mroczka of URS the following site information:
  - Results of recent workforce survey.
  - Existing site and drainage plan.
    - Proposed landscape plan.
- Gary Mroczka will coordinate schedules with Jeff Sheridan for a meeting with Tipton Utilities to discuss
  future expansion accommodations through the interchange.





Chrysler Drive / E. Roundabout Meeting - 9/8/2014

- URS (Gary Mroczka / Jay Vorisek): Mr. Beer requested when will the east roundabout fail? Answer Mayor Havens question, "what happens if more than expected traffic growth occurs?
- URS will gain input from Ron Buell of Greenfield District concerning snowplow operations for the interchange.





PFC - 10/28/2014



#### Meeting Minutes

Meeting Location / Time: INDOT - Tipton Subdistrict, 9:00-12:00 AM

#### Introductions

All the participants introduced themselves and signup sheet was passed around (Please see attached signup sheet) and agenda for the meeting was also distributed (See attached sheet).

#### **Brief Overview:**

Gray Mroczka from URS design team gave an overview of the project. Some of the points are stated below:

- Project is a diamond interchange with two roundabouts
- Approximately 30 Acres of additional R/W will be taken for this project
- SR 28 Bridge over US 31 has an approximate length of 150'
- Access road will be provided for the Tucker Cemetery
- Posted speed on US 31 is 60 mph and is a rural principal arterial
- Posted speed on loop ramp will be 25 mph
- Posted speed on other ramps will be 40 mph
- Posted speed on SR 28 will be 45 mph outside roundabouts and 35 mph with roundabouts and over the bridge.
- All drainage for the interchange will be retained on site and eventually outlet into Dixon Creek
- Environmental Report will be done at or around thanksgiving tentatively
- Public Hearing will be held approx. in a month

#### Schedule / Environmental Document / Detailed Design:

Robin Thompson from the URS design team further and detailed overview of the project:

- Stage 3 Plans are due in February of 2015
- Tracing Plans will be due on May 5th
- Letting date is in August of 2015
- Construction should start no later than September/October 2015
- Environmental archeology field study found some features from 1830 1840's in the northwest quadrant.
- Phase 2 Archeology may be needed
- Cemetery access road will have limited access control along the left side (inside of interchange) and permanent R/W outside.
- Geotechnical Report should also be done in next few weeks
- Shoulders everywhere except around roundabout and between the bridge and roundabout where they curb and getter will be installed for drainage.





#### Meeting Minutes

#### **Utilities Coordination:**

Mr. Thompson opened the floor to Utilities.

#### AT&T:

- Two fiber lines not shown on plans on west? Bridge MSE wall can be designed / moved to miss handhold.
- Only one goes through handhold. One constructed in 1984 does not.
- Geotech 2' of undercut required for MSE Walls.
- \$250,000 to relocate ATT
- Both fibers need to be relocated. Need to survey
- INDOT Geotech needs to know where ATT is.
- Clark Dietz will coordinate action plan with ATT.
- No problem on raising the casting of the handheld.

#### Duke:

- Same as last meeting.
- Burying in front of cemetery.
- Can run from north to serve

#### City of Tipton Utilities:

- 2-16" encasements north of the Duke Transmission easement.
- 2-16" encasements north of Dixon Creek.
- Coordinate to include a 40' easement along the southern edge of the Jones Parcel.
- Duke Energy will look into services area for the northwest quadrant.
- The SR 28 crossing west of the interchange will not be part of the project and will have no problems through the permitting process to be installed later outside of the LA RW.

#### Additional comments by others:

- Utility workplans due in early March.
- INDOT recently chip sealed through the interchange and gapped for the project limits.
- Two lane roundabouts stripped and single lane initially.
- Lighting: Tipton County /Tipton interested in upgrading lighting. Eryn mentioned that caution in non-propriety.
- Landscaping in Roundabout: Discussion on type of landscaping.
- Drainage: two dry detention ponds will be constructed as part of the interchange in NW quadrant. Will satisfy local drainage ordinance.
- Crossovers: Crossover south of Dixon Creek will be eliminated.
- Project team needs to contact Larry Heil in FHWA concerning CE level and Phase II archeology.





#### Meeting Minutes

- The local service road serving the southwest quadrant will be transferred to Tipton County upon project completion.
- Construction access to existing SW access property and phasing of local service road.

#### Maintenance of Traffic Discussion:

- Two "official" detour routes were presented. One is SR 29 to SR 26 to SR 19. The other is US 421 to SR 38 to SR 19. 3-4 months of closure period. Can be further reduced if a phase to incorporate EW SR 28 traffic across the new bridge with no access of US 31.
- Concern with trucks on SR 19 through Tipton. Tipton / Tipton County will brainstorm and come up with a proposal for local traffic. SR 213 may be a good alternate to SR 19.
- Portable changeable message sign at the each end to reinforce detour.

#### Additional Detailed Project Discussion:

- Soil Contamination: Review and investigate Phase I ESA and try to identify the limit of contamination. Specify in the contract documents. Significant risk and could delay construction.
- Chemical modification could be added to the contract for localized areas. Need to create options through specifications for utilization.
- Intermediate construction dates need to be added.
- Potential two month waiting period due to settlement. Report will be to INDOT Office of Geotechnical Engineering (OGE) in about two weeks.
- Maybe beneficial to have an advance demolition contract on the west side of US 31.
- If lime stabilization is used, completion date could be by October 15, 2016.
- MSE Design wall drainage with curb due to erosion. INDOT has recently completed a new detail / standard.
- The project team will need to create a design detail for grading/swale from the top of the MSE wall.
- INDOT Greenfield District Construction requested a Constructability Review at Stage 3 design.

#### INDOT/MISC. items discussed:

- Ramps should be designed with 14' or should have a saw cut at 14's if designed for the 16' width ramp due to cracks on past projects.
- MSE wall decorations that city of Tipton wants is ok with INDOT as long as the City of Tipton / Tipton County pays through an agreement for initial cost above and beyond standard treatment and potentially maintenance for any the decorations / landscaping within the interchange.



PFC - 10/28/2014



Meeting Minutes

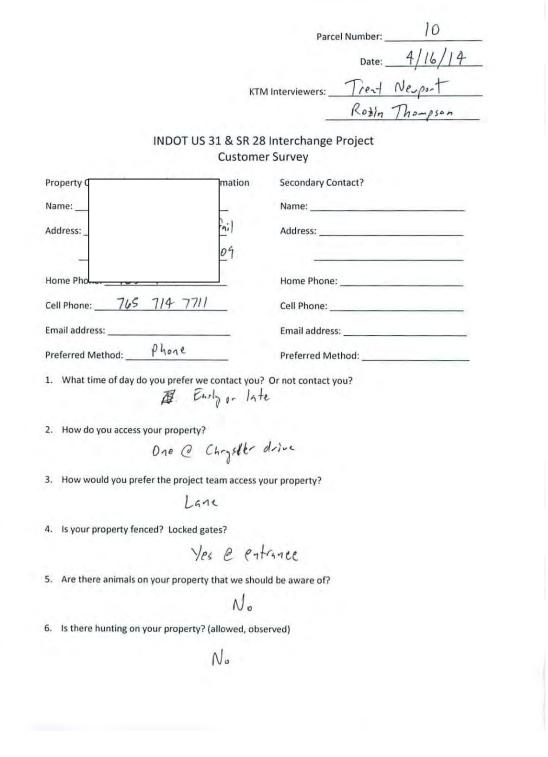
 Concern over finishing up project on time in the 2016 is very important but due to other factors such as contaminated soils, utility relocations, and R/W acquisition might delay the project to spring or summer of 2017.

Field Visit: Field visit was not conducted.



## 3. Kitchen Table Meeting and Property Owner Notice Examples

Kitchen Table Meetings were held with all property owners and renters to inform them of the design and right-of-way acquisition process. An example follows.



Parcel Number: \_\_\_\_\_\_)0 Date: \_\_\_\_\_4/16/14

7. Any special instructions for field employees?

截.

8. Does the aerial exhibit look correct?

9. Are you on city water/sewer? Do you know where the lines run? Additional utilities? (plot on parcel map if known)

10. Do you have a septic system, springs, and/or water wells? If so, where?

Well but no septic

11. Are you aware of any underground storage tanks on the property? Any tanks within the buildings?

No

12. Are there any dump sites on the property? If so, where?

No

13. Are there wooded areas on the property? If so, where?

7 Acre is SW Corner

- 14. (as appropriate) Do you own farm ground w/in the project area? If so,
  - a. Is a field tile map available?
  - b. Do you have livestock or other animals that are fenced?

c.	Does someone e
	Name:Ma
	Address: [0
	Home Phone: 765 947 5103
	Cell Phone:
	Email address:MARKO Kenpton grain. Com

- No field tile maps
   but find and repair
   tiles often. All ses
   to ditch.
  - NW Conner is drained
     W/ tile but do
     Not have maps
     or knowledge of
     locations

Parcel Number: 10 Date: 4/16/14

15. Other than farming, does the property have revenue generating activities? i.e.: billboards, business, utility leases, mineral rights, etc.?
No

16. Are other persons included on the title to the property?

Name: \_\_\_\_\_

No

17. Do you rent the property? If so, to who?

See Former info

Address: \_\_\_\_\_

Cell Phone:

110 tillable acres

Home	Phone:	

Email address:

Lease dates (end of term)?: \_\_\_\_\_

18. Is any of the property under a preservation agreement, such as classified forest, other NRCS

program, etc.?

In CRP program, 60 ft each side of creek

19. Is there any additional information you wish to share about your property?

Signal posts heaving due to water standing Concerned about fonce trees and well (fruit)

· Would like woods to be in classified forest but need 10 acres. · Hoosier Honestead Farm Property Owner Notices were mailed to property owners prior to accessing property for survey work, archeological analysis, geotechnical investigations, and the like. An example is below.



www.kandsengineers.com

July 17, 2014

Chrysler Group LLC 3660 North US Highway 31 Kokomo, IN 46901

#### NOTICE OF SUBSURFACE INVESTIGATION

ksengineers@sbcglobal.net

Dear Property Owner(s):

The Indiana Department of Transportation (INDOT) has subcontracted with URS Corporation and K & S Engineers, Inc. to perform soil test borings for the proposed Interchange at US Highway 31 and State Road 28 in Tipton County. A portion of this work is to be performed on your property in order to provide design engineers information for project design. In order to accomplish this work, it will be necessary for K & S Engineers to access approximately four (4) test boring locations on your property with a test drilling rig and a support truck.

Indiana Code 8-23-7-26 provides for K & S Engineers, as the authorized representative of INDOT, *Right of Entry* to the project site (including private property) upon proper notification. A copy of the relevant code and a Notice of Survey discussion sheet, as found on INDOT's website, are attached to this letter. Pursuant to Indiana Code 8-23-7-27, this letter serves as written notification of our intention to drill test borings and drive on your property within about the next month.

Please be assured of our sincere desire to cause you the least amount of inconvenience and disruption to your property. It is the desire of INDOT and K & S Engineers to perform the test borings within approximately the next month, depending upon weather. Our field personnel will carry identification and you should feel free to ask them for proof of identification. If desirable, we can meet with you on-site to provide further information on our activities and to discuss site access.

Under Indiana Code 8-23-7-28, you have a right to compensation for any damage that occurs to your land or water as a result of the entry or work performed during the entry. K & S Engineers will submit a crop damage report, if applicable, to INDOT on your behalf. To obtain compensation for all other damages, you should contact the INDOT Greenfield District Real Estate Manager. His contact information is below. The District Real Estate Manager can provide you with a form to request compensation for damages. Once you fill out this form, you can return it to the District Real Estate Manager for consideration. If you are not satisfied with the compensation that INDOT determines is owed to you, Indiana Code 8-23-7-28 provides the following:

The amount of damages shall be assessed by the county agricultural extension educator of the county in which the land or water is located and two (2) disinterested residents of the county, one (1) appointed by the aggrieved party and one (1) appointed by the department. A written report of the assessment of damages shall be mailed to the aggrieved party and the

department by first class United States mail. If either the department or the aggrieved party is not satisfied with the assessment of damages, either or both may file a petition, not later than fifteen (15) days after receiving the report, in the circuit or superior court of the county in which the land or water is located.

If you have questions regarding the rights and procedures outlined in this letter, please contact the INDOT District Real Estate Manger. His contact information is as follows:

Michael Rogers Real Estate Manager- Greenfield District 32 South Broadway Greenfield, IN 46140 317-467-3472

If you own but are not the tenant of this property (i.e., rental, sharecrop), please inform us so that we may also contact the actual tenant of the property prior to commencement of our work. If you have any questions or concerns regarding our proposed work or schedule, please call me at 317-781-1940. Thank you in advance for your cooperation in this matter.

Sincerely, K & S Engineers, Inc.

Firooz Zandi, PE Principal Engineer/VP

c.c. Mr. Stephen Rushfeldt, PE; Cardno ATC

#### IC 8-23-7

Chapter 7. Real Property Transactions

#### IC 8-23-7-26 Surveys and investigations; right of entry

Sec. 26. An authorized employee or representative of the department engaged in a survey or investigation authorized by the commissioner or the commissioner's designee, including a survey or investigation for purposes of IC 8-23-5-9, may enter upon, over, or under any land or property within Indiana to conduct the survey or investigation by manual or mechanical means, which include the following:

- (1) Inspecting.
- (2) Measuring.
- (3) Leveling.
- (4) Boring.
- (5) Trenching.
- (6) Sample-taking.
- (7) Archeological digging.
- (8) Investigating soil and foundation.
- (9) Transporting equipment.
- (10) Any other work necessary to carry out the survey or investigation.

As added by P.L.18-1990, SEC.216. Amended by P.L.99-2008, SEC.2.

#### IC 8-23-7-27

#### Surveys and investigations; notification of occupants

Sec. 27. (a) Before an authorized employee or representative of the department enters upon, over, or under any land or water under section 26 of this chapter, the occupant of the land or water shall be notified in writing by first class United States mail of the entry not later than five (5) days before the date of entry. The employee or representative of the department shall present written identification or authorization to the occupant of the land or water before entering the land or water.

(b) At the same time and in the same manner as the notice required under subsection (a), the department shall notify the occupant and the record owner of the land or property of the following:

(1) With respect to damage that occurs to the land or property as a result of entry upon, over, or under the land or property as set forth in section 26 of this chapter:

(A) a description of the aggrieved party's right to compensation for the damage from the department; and

(B) the procedure that the aggrieved party must follow to obtain the compensation. (2) The name, mailing address, and telephone number of an individual or office within the department to which an aggrieved party may direct questions concerning the rights and procedures described in subdivision (1).

As added by P.L.18-1990, SEC.216. Amended by P.L.99-2008, SEC.3

#### IC 8-23-7-28

#### Surveys and investigations; compensation for damages

Sec. 28. If during an entry under section 26 of this chapter damage occurs to the land or water as a result of the entry or work performed during the entry, the department shall compensate the aggrieved party. If the aggrieved party is not satisfied with the compensation determined by the department, the amount of damages shall be assessed by the county agricultural extension educator of the county in which the land or water is located and two (2) disinterested residents of the county, one (1) appointed by the aggrieved party and one (1) appointed by the department. A written report of the assessment of damages shall be mailed to the aggrieved party and the department by first class United States mail. If either the department or the aggrieved party is not satisfied with the assessment of damages, either or both may file a petition, not later than fifteen (15) days after receiving the report, in the circuit or superior court of the county in which the land or water is located. The department shall pay any compensation awarded to an aggrieved party under this section:

(1) not more than sixty (60) days after the date on which the parties agree to the amount of the compensation; or

(2) as ordered by the circuit or superior court.

As added by P.L.18-1990, SEC.216. Amended by P.L.40-1993, SEC.3; P.L.99-2008, SEC.4.

4. Public Hearing Notice

## **INDIANA DEPARTMENT OF TRANSPORTATION**



Driving Indiana's Economic Growth

100 North Senate Avenue Room N642 Indianapolis, Indiana 46204 PHONE: (317) 234-0796 FAX: (317) 233-4929 Michael R. Pence, Governor Karl B. Browning, Commissioner

DES. #: 1382317

#### LEGAL NOTICE OF PUBLIC HEARING

The Indiana Department of Transportation will hold a public hearing on Wednesday, February 11, 2015, at the Tipton County Foundation, 1020 West Jefferson Street, Tipton, Indiana 46072. The evening will begin with an Open House from 5:00 p.m. to 6:00 p.m. followed by the Public Hearing starting at 6:00 p.m. The purpose of the public hearing is to offer all interested persons an opportunity to comment on current design plans for the proposed U.S. 31 at State Road (S.R.) 28 intersection improvement. The project proposes a new grade separated interchange with roundabout ramp terminals. A loop ramp is recommended in the northwest quadrant for traffic entering southbound U.S. 31 from S.R. 28. All other ramps would be direct connections. State Road 28 will be grade separated by a new bridge and embankment over U.S. 31. A new direct access into the Tipton Transmission Plant in the northeast quadrant will also be provided. Project details will be presented and displayed at the public hearing. Construction of the project would require 40.0 acres of new permanent right-of-way. Relocation of residents and businesses is involved with this project. Partial acquisitions have been acquired previously as a result of a separate project under an environmental document prepared in December 2013. The balance of property will be acquired after the approval of the current environmental document.

The environmental document and preliminary design plans along with other materials on the project are available for viewing in the following locations:

- 1. Hearings Examiner, Room N642, Indiana Government Center North, 100 North Senate Avenue, Indianapolis, Indiana 46204-2216, Phone # (317) 234-0796
- 2. Indiana Department of Transportation Greenfield District office, 32 South Broadway, Greenfield, Indiana 46140, Phone # (855) 463-6848
- Tipton County Public Library, 127 East Madison Street, Tipton, IN 46072, Phone # (765) 675-8761

The tentative timetables for right-of-way acquisition and construction will be discussed during the formal presentation. Public statements for the record will be taken as part of the public hearing procedure. All verbal statements recorded during the public hearing and all written comments collected before, during and for a period of two (2) weeks after the hearing date, will be evaluated and addressed in the final environmental document. Written comments may be submitted prior to the public hearing and within the comment period to: INDOT Public Hearings, IGCN Room N642, 100 North Senate Avenue, Indianapolis, IN 46204.

www.in.gov/dot/ An Equal Opportunity Employer



#### WINTER WEATHER NOTICE

If bad weather prevails, please call (317) 232-6601 to find out whether the public hearing will be held or rescheduled. Should the meeting be postponed, it will be <u>rescheduled on</u> Monday, February 16, 2015 at the same location and time listed above.

With advance notice INDOT can make special accommodations for persons with disabilities and/or limited English speaking ability and persons needing auxiliary aids or services of interpreters, signers, readers, or large print. If special accommodations are needed please call the Public Hearings office at (317) 232-6601, or email <u>rclark@indot.in.dot</u>, preferably by Wednesday, February 4, 2015.

This notice is published in compliance with: 1) Code of Federal Regulations, Title 23, Section 771 (CFR 771.111(h)(1) stating, "Each State must have procedures approved by the FHWA to carry out a public involvement/public hearing program."; 2) 23 CFR 450.210(a)(1)(ix) stating, "Provide for the periodic review of the effectiveness of the public involvement process to ensure that the process provides full and open access to all interested parties and revise the process, as appropriate."; and 3) The INDOT *Public Involvement Policies and Procedures* approved by the Federal Highway Administration on August 16, 2012.

INDIANA DEPARTMENT OF TRANSPORTATION Mary Wright Public Hearings Examiner Phone # (317) 234-0796 E-Mail: <u>mwright@indot.IN.gov</u>



www.in.gov/dot/ An Equal Opportunity Employer

#### LEGAL NOTICE

## DES. #: 1382317 LEGAL NOTICE OF PUBLIC HEARING The Indiana Department of Trans-

portation will hold a public hearing on Wednesday. February 11, 2015, at the Tipton County Foundation, 1020 West Jefferson Street, Tipton. Indiana 46072. The evening will begin with an Open House from 5:00 p.m. to 6:00 p.m. followed by the Public Hearing starting at 6:00 p.m. The purpose of the public hear-ing is to offer all interested persons an opportunity to comment on current design plans for the proposed U.S. 31 at State Road (S.R.) 28 intersection improvement. The project proposes a new grade separated interchange with roundabout ramp terminals. A loop ramp is recommended in the northwest quadrant for traffic entering southbound U.S. 31 from S.R. 28. All other ramps would be direct connec-tions. State Road 28 will be grade tions, State Road 28 will be grade separated by a new bridge and embankment over U.S. 31. A new direct access into the Tipton Transmission Plant in the northeast quadrant will also be provided. Project details will be presented and directive of the public hearing. displayed at the public hearing. Construction of the project would require 40.0 acres of new permanent right-of-way. Relocation of residents and businesses is involved with this project. Partial acquisitions have been acquired previously as a result of a separate project under an environ-mental document prepared in December 2013. The balance of property will be acquired after the approval of the current environmental document. The environmental document and preliminary design plans along with other materials on the proj-ect are available for viewing in the fol-

ect are available for viewing in the fol-lowing locations: 1. Hearings Examiner, Room N642, Indiana Government Center North, 100 North Senate Avenue, Indianapolis, Indiana 46204 2216, Phone # (317) 234 0796 2. Indiana Department of Trans-portation Greenfield District office, 32 South Broadway, Greenfield, Indiana 46140, Phone # (855) 463-6848 3. Tipton County Public Library. 127

3. Tipton County Public Library, 127 East Madison Street, Tipton, IN 46072, Phone # (765) 675-8761 The tentative timetables for right of

way acquisition and construction will be discussed during the formal pres-entation. Public statements for the record will be taken as part of the public hearing procedure. All verbal statements recorded during the public hearing and all written comments collected before, during and for a period of two (2) weeks after the hearing date, will be evaluated and addressed In the final environmental document. Written comments may be submitted prior to the public hearing and within the comment period to: INDOT Public Hearings, IGCN Room N642, 100 North Senate Avenue, Indianapolis,

IN 46204. WINTER WEATHER NOTICE

If bad weather prevails, ple call (317) 232-6601 to find whether the public hearing wil held or rescheduled. Should meeting be postponed, it will rescheduled on Monday. Febra 16, 2015 at the same location time listed above.

With advance notice INDOT make special accommodations persons with disabilities and/or lin English speaking ability and person needing auxiliary aids or service needing auxiliary aids or services interpreters, signers, readers, or la print. If special accommodations needed please call the Pu Hearings office at (317) 232-6601 email rclark@indot.in.dot, prefer by Wednesday, February 4, 20 This notice is published in complia with: 1) Code of Federal Regulatic Title 23, Section 771 (C 771.111(h)(1) stating, "Each S must have procedures approved the FHWA to carry out a pu involvement/public hearing progra the FHWA to carry out a pi involvement/public hearing progra 2) 23 CFR 450.210(a)(1)(ix) sta "Provide for the periodic review o effectiveness of the public invo-ment process to ensure that process provides full and c access to all interested parties access to all interested parties revise the process, as appropria and 3) The INDOT Public Involver Policies and Procedures approve the Federal Highway Administra on August 16, 2012. INDOT, M Wright, Public Hearings Exam Phone # (317) 234-0796, E-I mwright@indot.IN.gov PUBLISH: Jan. 27, Feb. 3, 2015 127 127 hspaxlp

FED	) ID;	#1-3	35-0	)29	30	44 -	00
-----	-------	------	------	-----	----	------	----

General Form No. 99P (Rev. 2009)

1	sportation	То	Tiptor	n Co,	Tribu	une	
		10	PO Box	2 2/8		·····	
			Tiptor	n, IN	4607	2	
10	diana					**********	
L	1						
•	PUBLISHE	R'S CLAIM					
1			- 0				
ŗ							
1	10 20 20 20 20	which chall					
f	ual lines, neither of	which shall					
	e type in which the	body of the					
e	equivalent lines						
r L					1.20	-	
y					120	6	
i							
B _	.200202020200						
					1.2.0		
SR eyc							
in a you	100					-	
	120 equivalent lin	es at	351				
i i i i i i i i i i i i i i i i i i i	120 equivalent lin	es at	351			\$ .70.	. 21
			351				. 21
	120 equivalent lin		351				.21
Since your series and	rule or tabular worl	k (50 per cent	351				. 21
Seycille Lendint		k (50 per cent	351				. 21
S.Reyciile Fendinty	rule or tabular worl	k (50 per cent	351			\$ .70.	
in a second state of the s	rule or tabular worl	k (50 per cent	351			\$ .70.	
S J T	rule or tabular worl	k (50 per cent	351			\$ .70.	
SReycitle enditt	rule or tabular worl	k (50 per cent	351			\$ .70.	.21

Pursuant to the provisions and penalties of IC 5-11-10-1, I hereby certify that the foregoing account is just and correct, that the amount claimed is legally due, after allowing all just credits, and that no part of the same has been paid.

I also certify that the printed matter attached hereto is a true copy, of the same column width and type size. which was duly published in said paper .... two..... times. The dates of publication being as follows;

#### January 27, February 3, 2015

......

Robert Nash

Publisher Title.....

February 4, 2015 Date .....

C-26

SENATOR JAMES BUCK 4407 MCKIBBEN DR KOKOMO IN 46902

JERRY HARLOW 8517 W 300 N TIPTON IN 46072

RICHARD NASH 10307 W 500 N SHARPSVILLE IN 46068

DEBORAH NEFF 2045 S US HWY 31 TIPTON IN 46072

RAYMOND & KAREN PELLETIER 1674 S US HWY 31 TIPTON IN 46072

REPRESENTATIVE ERIC TURNER PO BOX 440 CICERO IN 46034

MEETING NOTICE CHESTER TRIBUNE PO BOX 919 193 S CALUMET RD CHESTERTON IN 46304

COURIER & PRESS DATA EDITOR PO BOX 268 EVANSVILLE IN 47702

DON HAVENS MAYOR OF TIPTON 201 SOUTH MAIN TIPTON IN 46072

NEWS EDITOR THE TRUTH PO BOX 487 421 S 2ND ST ELKHART IN 46515 PHILLIP DAVENPORT 6233 W SR 28 TIPTON IN 46072

RICHARD JONES 231 N MAIN ST FORTVILLE IN 46040

LOU NASH 4526 CHISHOLM TRAIL LAFAYETTE IN 47909

DAVID NEUHAUSER 9 BAYSHORE DR CICERO IN 46034

JEFFERY & TIMOTHY RAVENSCROFT 633 S WABASH ST WABASH IN 46992

ORVILLE WILSON FAMILY 8606 ALLISONVILLE RD STE 109 INDIANAPOLIS IN 46250

KEVIN BEMIS CHRYSLER GROUP LLC 3660 N US HWY 31 KOKOMO IN 46091

DAYS MARATHON INC 1983 S US JWY 31 TIPTON IN 46072

STROUP TRUST 3609 W SR 28 TIPTON IN 46072

TIPTON CO COMMISSIONERS 101 E JEFFERSON ST TIPTON IN 46072 RODGER & MARSHA GAMBLIN 6717 W 250 S TIPTON IN 46072

WAYNE & SUE LONG 13127 HAZELWOOD CT CARMEL IN 46033

DEBORAH NEFF 2045 S US HWY 31 TIPTON IN 46072

KISHOR & KAILASH PATEL 4328 CUMMINGS HWY CHATTANOOGA TN 37419

WM & REBECCA SHERRILL PO BOX 178 KEMPTON IN 46049

CAMPBELL FAMILY LLP 1375 N 800 W TIPTON IN 46072

JOE GOOD CHRYSLER GROUP LLC 3660 N US HWY 31 KOKOMO IN 46091

RICK MARQUIS FEDERAL HIGHWAY ADMINISTRATION 575 N PENNSYLVANIA ST RM 254 INDIANAPOLIS IN 46204

D JEFFREY SHERIDAN TCEDO 114 SOUTH MAIN ST PO BOX 176 TIPTON IN 46072

TIPTON CO HIGHWAY 405 MARKET RD TIPTON IN 46072 TIPTON CO SURVEYOR 101 E JEFFERSON ST TIPTON IN 46072 TUCKER CEMETERY 7910 W 300 S TIPTON IN 46072 PHILIP BEER P.E. USI CONSULTANTS 8415 E 56TH ST INDIANAPOLIS IN 46216

## INDIANA DEPARTMENT OF TRANSPORTATION



Driving Indiana's Economic Growth

100 North Senate Avenue Room N642 Indianapolis, Indiana 46204 PHONE: (317) 234-0796 FAX: (317) 233-4929 Michael R. Pence, Governor Karl B. Browning, Commissioner

DES. #: 1382317

#### LEGAL NOTICE OF PUBLIC HEARING

The Indiana Department of Transportation will hold a public hearing on Wednesday, February 11, 2015, at the Tipton County Foundation, 1020 West Jefferson Street, Tipton, Indiana 46072. The evening will begin with an Open House from 5:00 p.m. to 6:00 p.m. followed by the Public Hearing starting at 6:00 p.m. The purpose of the public hearing is to offer all interested persons an opportunity to comment on current design plans for the proposed U.S. 31 at State Road (S.R.) 28 intersection improvement. The project proposes a new grade separated interchange with roundabout ramp terminals. A loop ramp is recommended in the northwest quadrant for traffic entering southbound U.S. 31 from S.R. 28. All other ramps would be direct connections. State Road 28 will be grade separated by a new bridge and embankment over U.S. 31. A new direct access into the Tipton Transmission Plant in the northeast quadrant will also be provided. Project details will be presented and displayed at the public hearing. Construction of the project would require 40.0 acres of new permanent right-of-way. Relocation of residents and businesses is involved with this project. Partial acquisitions have been acquired previously as a result of a separate project under an environmental document prepared in December 2013. The balance of property will be acquired after the approval of the current environmental document.

The environmental document and preliminary design plans along with other materials on the project are available for viewing in the following locations:

- 1. Hearings Examiner, Room N642, Indiana Government Center North, 100 North Senate Avenue, Indianapolis, Indiana 46204-2216, Phone # (317) 234-0796
- 2. Indiana Department of Transportation Greenfield District office, 32 South Broadway, Greenfield, Indiana 46140, Phone # (855) 463-6848
- Tipton County Public Library, 127 East Madison Street, Tipton, IN 46072, Phone # (765) 675-8761

The tentative timetables for right-of-way acquisition and construction will be discussed during the formal presentation. Public statements for the record will be taken as part of the public hearing procedure. All verbal statements recorded during the public hearing and all written comments collected before, during and for a period of two (2) weeks after the hearing date, will be evaluated and addressed in the final environmental document. Written comments may be submitted prior to the public hearing and within the comment period to: INDOT Public Hearings, IGCN Room N642, 100 North Senate Avenue, Indianapolis, IN 46204.

www.in.gov/dot/ An Equal Opportunity Employer



#### WINTER WEATHER NOTICE

If bad weather prevails, please call (317) 232-6601 to find out whether the public hearing will be held or rescheduled. Should the meeting be postponed, it will be <u>rescheduled on</u> <u>Monday, February 16, 2015</u> at the same location and time listed above.

With advance notice INDOT can make special accommodations for persons with disabilities and/or limited English speaking ability and persons needing auxiliary aids or services of interpreters, signers, readers, or large print. If special accommodations are needed please call the Public Hearings office at (317) 232-6601, or email <u>rclark@indot.in.dot</u>, preferably by Wednesday, February 4, 2015.

This notice is published in compliance with: 1) Code of Federal Regulations, Title 23, Section 771 (CFR 771.111(h)(1) stating, "Each State must have procedures approved by the FHWA to carry out a public involvement/public hearing program."; 2) 23 CFR 450.210(a)(1)(ix) stating, "Provide for the periodic review of the effectiveness of the public involvement process to ensure that the process provides full and open access to all interested parties and revise the process, as appropriate."; and 3) The INDOT *Public Involvement Policies and Procedures* approved by the Federal Highway Administration on August 16, 2012.

INDIANA DEPARTMENT OF TRANSPORTATION Mary Wright Public Hearings Examiner Phone # (317) 234-0796 E-Mail: <u>mwright@indot.IN.gov</u>



#### Clark, Rickie

From:	Clark, Rickie
Sent:	Tuesday, January 27, 2015 4:25 PM
То:	'tiptoncoauditor@tds.net'; 'jvcommissioner@tiptoncounty.in.gov'; 'mlclinecommissioner@tiptoncounty.in.gov'; 'geraldshuckcommissioner@gmail.com'; 's.crawford@tiptoncounty.in.gov'; 'infotech@tiptoncounty.in.gov'; 'tipton.surveyor@tds.net'; 'mayorhavens@gmail.com'; 'tipstret@tiptontel.com'; 'tgclark125@gmail.com'; 'djeffreysheridan@gmail.com'
Cc:	Barbknecht, Nick; Muench, Tim; Hendrickson, Brandye
Subject:	INDOT to hold public hearing regarding a proposed new interchange at US 31 and SR 28 in Tipton County



## INDIANA DEPARTMENT OF TRANSPORTATION

The Indiana Department of Transportation will hold a public hearing on <u>Wednesday, February 11, 2015, at the Tipton</u> <u>County Foundation, 1020 West Jefferson Street, Tipton, Indiana 46072. The evening will begin with an Open House</u> <u>from 5:00 p.m. to 6:00 p.m. followed by the Public Hearing starting at 6:00 p.m.</u> The purpose of the public hearing is to offer all interested persons an opportunity to comment on current design plans for the proposed U.S. 31 at State Road (S.R.) 28 intersection improvement.

The project proposes a new grade separated interchange with roundabout ramp terminals. A loop ramp is recommended in the northwest quadrant for traffic entering southbound U.S. 31 from S.R. 28. All other ramps would be direct connections. State Road 28 will be grade separated by a new bridge and embankment over U.S. 31. A new direct access into the Tipton Transmission Plant in the northeast quadrant will also be provided.

Project details will be presented and displayed at the public hearing. Construction of the project would require 40 acres of new permanent right-of-way. The relocation of residential and commercial property will be involved as part of this project. Partial acquisition activities involving some properties have taken place previously as a result of a separate project under an environmental document prepared in December 2013. Additional right-of-way acquisition is proposed upon the approval of the current environmental document.

The environmental document and preliminary design plans along with other materials on the project are available for viewing in the following locations:

- 1. Hearings Examiner, Room N642, Indiana Government Center North, 100 North Senate Avenue, Indianapolis, Indiana 46204-2216, Phone # (317) 234-0796
- 2. Indiana Department of Transportation Greenfield District office, 32 South Broadway, Greenfield, Indiana 46140, Phone # (855) 463-6848
- 3. Tipton County Public Library, 127 East Madison Street, Tipton, IN 46072, Phone # (765) 675-8761

The tentative timetables for right-of-way acquisition and construction will be discussed during the formal presentation. Public statements for the record will be taken as part of the public hearing procedure. All verbal statements recorded during the public hearing and all written comments submitted prior to, during and for a period of two (2) weeks following the hearing date, will be evaluated, considered and addressed in the final environmental documentation for

this project. Written comments may be submitted prior to the public hearing and within the comment period to: INDOT Office of Public Involvement, IGCN Room N642, 100 North Senate Avenue, Indianapolis, IN 46204.

In addition and with advance notice, INDOT can provide special accommodation for persons with disabilities and/or limit English speaking ability and persons requiring auxiliary aids or services such as interpreters, signers, readers, or large prin Should special accommodation be required in regards to attending and participating during the public hearing, please contact the Office of Public Involvement at (317) 232-6601, or email <u>rclark@indot.in.dot</u>, by Wednesday, February 4, 201 (if possible).

2

C-32

Rickie Clark, Indiana Department of Transportation Office of Public Involvement / Central Office Communications Division 100 North Senate Avenue, Room N642 Indianapolis, Indiana 46204 Phone: (317) 232-6601 Email: rclark@indot.in.gov

#### Clark, Rickie

From:Clark, RickieSent:Tuesday, January 27, 2015 4:10 PMTo:House District 32; Senate District 21Cc:Barbknecht, Nick; Alderman, Robert; Hendrickson, BrandyeSubject:INDOT to hold public hearing regarding a proposed new interchange at US 31 and SR 28 in<br/>Tipton County

# THE TRANSPORT

## NDIANA DEPARTMENT OF TRANSPORTATION

The Indiana Department of Transportation will hold a public hearing on <u>Wednesday, February 11, 2015, at the Tipton</u> <u>County Foundation, 1020 West Jefferson Street, Tipton, Indiana 46072. The evening will begin with an Open House</u> <u>from 5:00 p.m. to 6:00 p.m. followed by the Public Hearing starting at 6:00 p.m.</u> The purpose of the public hearing is to offer all interested persons an opportunity to comment on current design plans for the proposed U.S. 31 at State Road (S.R.) 28 intersection improvement.

The project proposes a new grade separated interchange with roundabout ramp terminals. A loop ramp is recommended in the northwest quadrant for traffic entering southbound U.S. 31 from S.R. 28. All other ramps would be direct connections. State Road 28 will be grade separated by a new bridge and embankment over U.S. 31. A new direct access into the Tipton Transmission Plant in the northeast quadrant will also be provided.

Project details will be presented and displayed at the public hearing. Construction of the project would require 40 acres of new permanent right-of-way. The relocation of residential and commercial property will be involved as part of this project. Partial acquisition activities involving some properties have taken place previously as a result of a separate project under an environmental document prepared in December 2013. Additional right-of-way acquisition is proposed upon the approval of the current environmental document.

The environmental document and preliminary design plans along with other materials on the project are available for viewing in the following locations:

- 1. Hearings Examiner, Room N642, Indiana Government Center North, 100 North Senate Avenue, Indianapolis, Indiana 46204-2216, Phone # (317) 234-0796
- 2. Indiana Department of Transportation Greenfield District office, 32 South Broadway, Greenfield, Indiana 46140, Phone # (855) 463-6848
- 3. Tipton County Public Library, 127 East Madison Street, Tipton, IN 46072, Phone # (765) 675-8761

The tentative timetables for right-of-way acquisition and construction will be discussed during the formal presentation. Public statements for the record will be taken as part of the public hearing procedure. All verbal statements recorded during the public hearing and all written comments submitted prior to, during and for a period of two (2) weeks following the hearing date, will be evaluated, considered and addressed in the final environmental documentation for this project. Written comments may be submitted prior to the public hearing and within the comment period to: INDOT Office of Public Involvement, IGCN Room N642, 100 North Senate Avenue, Indianapolis, IN 46204. In addition and with advance notice, INDOT can provide special accommodation for persons with disabilities and/or limit English speaking ability and persons requiring auxiliary aids or services such as interpreters, signers, readers, or large prin Should special accommodation be required in regards to attending and participating during the public hearing, please contact the Office of Public Involvement at (317) 232-6601, or email <u>rclark@indot.in.dot</u>, by Wednesday, February 4, 201 (if possible).

2

C-34

Rickie Clark, Indiana Department of Transportation Office of Public Involvement / Central Office Communications Division 100 North Senate Avenue, Room N642 Indianapolis, Indiana 46204 Phone: (317) 232-6601 Email: rclark@indot.in.gov



#### Clark, Rickie

From:	Clark, Rickie
Sent:	Tuesday, February 03, 2015 11:31 AM
То:	'tiptoncoauditor@tds.net'; 'jvcommissioner@tiptoncounty.in.gov';
	'mlclinecommissioner@tiptoncounty.in.gov'; 'geraldshuckcommissioner@gmail.com';
	's.crawford@tiptoncounty.in.gov'; 'infotech@tiptoncounty.in.gov'; 'tipton.surveyor@tds.net'
	'mayorhavens@gmail.com'; 'tipstret@tiptontel.com'; 'tgclark125@gmail.com';
	'director@tiptonedo.org'
Cc:	Barbknecht, Nick; Muench, Tim; Hendrickson, Brandye
Subject:	INDOT to hold public hearing regarding proposed new interchange at US 31 and SR 28 in
	Tipton County

INDIANA DEPARTMENT OF TRANSPORTATION



The project proposes a new grade separated interchange with roundabout ramp terminals. A loop ramp is recommended in the northwest quadrant for traffic entering southbound U.S. 31 from S.R. 28. All other ramps would be direct connections. State Road 28 will be grade separated by a new bridge and embankment over U.S. 31. A new direct access into the Tipton Transmission Plant in the northeast quadrant will also be provided.

Project details will be presented and displayed at the public hearing. Construction of the project would require 40 acres of new permanent right-of-way. The relocation of residential and commercial property will be involved as part of this project. Partial acquisition activities involving some properties have taken place previously as a result of a separate project under an environmental document prepared in December 2013. Additional right-of-way acquisition is proposed upon the approval of the current environmental document.

The environmental document and preliminary design plans along with other materials on the project are available for viewing in the following locations:

- 1. Hearings Examiner, Room N642, Indiana Government Center North, 100 North Senate Avenue, Indianapolis, Indiana 46204-2216, Phone # (317) 234-0796
- 2. Indiana Department of Transportation Greenfield District office, 32 South Broadway, Greenfield, Indiana 46140, Phone # (855) 463-6848
- 3. Tipton County Public Library, 127 East Madison Street, Tipton, IN 46072, Phone # (765) 675-8761

The tentative timetables for right-of-way acquisition and construction will be discussed during the formal presentation. Public statements for the record will be taken as part of the public hearing procedure. All verbal statements recorded during the public hearing and all written comments submitted prior to, during and for a period of two (2) weeks following the hearing date, will be evaluated, considered and addressed in the final environmental documentation for this project. Written comments may be submitted prior to the public hearing and within the comment period to: INDOT Office of Public Involvement, IGCN Room N642, 100 North Senate Avenue, Indianapolis, IN 46204.

In addition and with advance notice, INDOT can provide special accommodation for persons with disabilities and/or limit English speaking ability and persons requiring auxiliary aids or services such as interpreters, signers, readers, or large prin Should special accommodation be required in regards to attending and participating during the public hearing, please contact the Office of Public Involvement at (317) 232-6601, or email <u>rclark@indot.in.dot</u>, by Wednesday, February 4, 201 (if possible).

2

Rickie Clark, Indiana Department of Transportation Office of Public Involvement / Central Office Communications Division 100 North Senate Avenue, Room N642 Indianapolis, Indiana 46204 Phone: (317) 232-6601 Email: rclark@indot.in.gov

### Clark, Rickie

To:

Cc:

From: Clark, Rickie Sent: Tuesday, February 03, 2015 11:29 AM House District 32; Senate District 21 Barbknecht, Nick; Alderman, Robert; Hendrickson, Brandve INDOT to hold public hearing regarding proposed new interchange at US 31 and SR 28 in Subject: **Tipton County** 

### IA DEPARTMENT OF TRANSPORTAT

The Indiana Department of Transportation will hold a public hearing on Wednesday, February 11, 2015, at the Tipton County Foundation, 1020 West Jefferson Street, Tipton, Indiana 46072. The evening will begin with an Open House from 5:00 p.m. to 6:00 p.m. followed by the Public Hearing starting at 6:00 p.m. The purpose of the public hearing is to offer all interested persons an opportunity to comment on current design plans for the proposed U.S. 31 at State Road (S.R.) 28 intersection improvement.

The project proposes a new grade separated interchange with roundabout ramp terminals. A loop ramp is recommended in the northwest quadrant for traffic entering southbound U.S. 31 from S.R. 28. All other ramps would be direct connections. State Road 28 will be grade separated by a new bridge and embankment over U.S. 31. A new direct access into the Tipton Transmission Plant in the northeast quadrant will also be provided.

Project details will be presented and displayed at the public hearing. Construction of the project would require 40 acres of new permanent right-of-way. The relocation of residential and commercial property will be involved as part of this project. Partial acquisition activities involving some properties have taken place previously as a result of a separate project under an environmental document prepared in December 2013. Additional right-of-way acquisition is proposed upon the approval of the current environmental document.

The environmental document and preliminary design plans along with other materials on the project are available for viewing in the following locations:

- 1. Hearings Examiner, Room N642, Indiana Government Center North, 100 North Senate Avenue, Indianapolis, Indiana 46204-2216, Phone # (317) 234-0796
- 2. Indiana Department of Transportation Greenfield District office, 32 South Broadway, Greenfield, Indiana 46140, Phone # (855) 463-6848
- 3. Tipton County Public Library, 127 East Madison Street, Tipton, IN 46072, Phone # (765) 675-8761

The tentative timetables for right-of-way acquisition and construction will be discussed during the formal presentation. Public statements for the record will be taken as part of the public hearing procedure. All verbal statements recorded during the public hearing and all written comments submitted prior to, during and for a period of two (2) weeks following the hearing date, will be evaluated, considered and addressed in the final environmental documentation for this project. Written comments may be submitted prior to the public hearing and within the comment period to: INDOT Office of Public Involvement, IGCN Room N642, 100 North Senate Avenue, Indianapolis, IN 46204.

In addition and with advance notice, INDOT can provide special accommodation for persons with disabilities and/or limit English speaking ability and persons requiring auxiliary aids or services such as interpreters, signers, readers, or large prin Should special accommodation be required in regards to attending and participating during the public hearing, please contact the Office of Public Involvement at (317) 232-6601, or email <u>rclark@indot.in.dot</u>, by Wednesday, February 4, 201 (if possible).

2

Rickie Clark, Indiana Department of Transportation Office of Public Involvement / Central Office Communications Division 100 North Senate Avenue, Room N642 Indianapolis, Indiana 46204 Phone: (317) 232-6601 Email: rclark@indot.in.gov

### Clark, Rickie

From:Clark, RickieSent:Friday, February 06, 2015 12:45 PMTo:House District 32; Senate District 21Cc:Barbknecht, Nick; Alderman, Robert; Hendrickson, BrandyeSubject:INDOT to hold public hearing regarding proposed new interchange at US 31 and SR 28 in<br/>Tipton County



### NDIANA DEPARTMENT OF TRANSPORTATION

The Indiana Department of Transportation will hold a public hearing on <u>Wednesday, February 11, 2015, at the Tipton</u> <u>County Foundation, 1020 West Jefferson Street, Tipton, Indiana 46072. The evening will begin with an Open House</u> <u>from 5:00 p.m. to 6:00 p.m. followed by the Public Hearing starting at 6:00 p.m.</u> The purpose of the public hearing is to offer all interested persons an opportunity to comment on current design plans for the proposed U.S. 31 at State Road (S.R.) 28 intersection improvement.

The project proposes a new grade separated interchange with roundabout ramp terminals. A loop ramp is recommended in the northwest quadrant for traffic entering southbound U.S. 31 from S.R. 28. All other ramps would be direct connections. State Road 28 will be grade separated by a new bridge and embankment over U.S. 31. A new direct access into the Tipton Transmission Plant in the northeast quadrant will also be provided.

Project details will be presented and displayed at the public hearing. Construction of the project would require 40 acres of new permanent right-of-way. The relocation of residential and commercial property will be involved as part of this project. Partial acquisition activities involving some properties have taken place previously as a result of a separate project under an environmental document prepared in December 2013. Additional right-of-way acquisition is proposed upon the approval of the current environmental document.

The environmental document and preliminary design plans along with other materials on the project are available for viewing in the following locations:

- 1. Hearings Examiner, Room N642, Indiana Government Center North, 100 North Senate Avenue, Indianapolis, Indiana 46204-2216, Phone # (317) 234-0796
- 2. Indiana Department of Transportation Greenfield District office, 32 South Broadway, Greenfield, Indiana 46140, Phone # (855) 463-6848
- 3. Tipton County Public Library, 127 East Madison Street, Tipton, IN 46072, Phone # (765) 675-8761

The tentative timetables for right-of-way acquisition and construction will be discussed during the formal presentation. Public statements for the record will be taken as part of the public hearing procedure. All verbal statements recorded during the public hearing and all written comments submitted prior to, during and for a period of two (2) weeks following the hearing date, will be evaluated, considered and addressed in the final environmental documentation for this project. Written comments may be submitted prior to the public hearing and within the comment period to: INDOT Office of Public Involvement, IGCN Room N642, 100 North Senate Avenue, Indianapolis, IN 46204.

In addition and with advance notice, INDOT can provide special accommodation for persons with disabilities and/or limit English speaking ability and persons requiring auxiliary aids or services such as interpreters, signers, readers, or large prin Should special accommodation be required in regards to attending and participating during the public hearing, please contact the Office of Public Involvement at (317) 232-6601, or email <u>rclark@indot.in.dot</u>, by Wednesday, February 4, 201 (if possible).

2

C-40

Rickie Clark, Indiana Department of Transportation Office of Public Involvement / Central Office Communications Division 100 North Senate Avenue, Room N642 Indianapolis, Indiana 46204 Phone: (317) 232-6601 Email: rclark@indot.in.gov

### Clark, Rickie

From: Sent: To: Subject: Clark, Rickie Friday, February 06, 2015 12:47 PM 'jlg23@chrysler.com'; 'kdb5@chrysler.com' INDOT to hold public hearing regarding proposed new interchange at US 31 and SR 28 in Tipton County



### INDIANA DEPARTMENT OF TRANSPORTATION

The Indiana Department of Transportation will hold a public hearing on <u>Wednesday, February 11, 2015, at the Tipton</u> <u>County Foundation, 1020 West Jefferson Street, Tipton, Indiana 46072. The evening will begin with an Open House</u> <u>from 5:00 p.m. to 6:00 p.m. followed by the Public Hearing starting at 6:00 p.m.</u> The purpose of the public hearing is to offer all interested persons an opportunity to comment on current design plans for the proposed U.S. 31 at State Road (S.R.) 28 intersection improvement.

The project proposes a new grade separated interchange with roundabout ramp terminals. A loop ramp is recommended in the northwest quadrant for traffic entering southbound U.S. 31 from S.R. 28. All other ramps would be direct connections. State Road 28 will be grade separated by a new bridge and embankment over U.S. 31. A new direct access into the Tipton Transmission Plant in the northeast quadrant will also be provided.

Project details will be presented and displayed at the public hearing. Construction of the project would require 40 acres of new permanent right-of-way. The relocation of residential and commercial property will be involved as part of this project. Partial acquisition activities involving some properties have taken place previously as a result of a separate project under an environmental document prepared in December 2013. Additional right-of-way acquisition is proposed upon the approval of the current environmental document.

The environmental document and preliminary design plans along with other materials on the project are available for viewing in the following locations:

- 1. Hearings Examiner, Room N642, Indiana Government Center North, 100 North Senate Avenue, Indianapolis, Indiana 46204-2216, Phone # (317) 234-0796
- 2. Indiana Department of Transportation Greenfield District office, 32 South Broadway, Greenfield, Indiana 46140, Phone # (855) 463-6848
- 3. Tipton County Public Library, 127 East Madison Street, Tipton, IN 46072, Phone # (765) 675-8761

The tentative timetables for right-of-way acquisition and construction will be discussed during the formal presentation. Public statements for the record will be taken as part of the public hearing procedure. All verbal statements recorded during the public hearing and all written comments submitted prior to, during and for a period of two (2) weeks following the hearing date, will be evaluated, considered and addressed in the final environmental documentation for this project. Written comments may be submitted prior to the public hearing and within the comment period to: INDOT Office of Public Involvement, IGCN Room N642, 100 North Senate Avenue, Indianapolis, IN 46204.

In addition and with advance notice, INDOT can provide special accommodation for persons with disabilities and/or limite English speaking ability and persons requiring auxiliary aids or services such as interpreters, signers, readers, or large print Should special accommodation be required in regards to attending and participating during the public hearing, please contact the Office of Public Involvement at (317) 232-6601, or email <u>rclark@indot.in.dot</u>, by Wednesday, February 4, 201 (if possible).

2

Rickie Clark, Indiana Department of Transportation Office of Public Involvement / Central Office Communications Division 100 North Senate Avenue, Room N642 Indianapolis, Indiana 46204 Phone: (317) 232-6601 Email: rclark@indot.in.gov

### Clark, Rickie

From:	Clark, Rickie
Sent:	Friday, February 06, 2015 12:45 PM
To:	'tiptoncoauditor@tds.net'; 'jvcommissioner@tiptoncounty.in.gov';
	'mlclinecommissioner@tiptoncounty.in.gov'; 'geraldshuckcommissioner@gmail.com';
	's.crawford@tiptoncounty.in.gov'; 'infotech@tiptoncounty.in.gov'; 'tipton.surveyor@tds.net';
	'mayorhavens@gmail.com'; 'tipstret@tiptontel.com'; 'tgclark125@gmail.com';
	'director@tiptonedo.org'
Cc:	Barbknecht, Nick; Muench, Tim; Hendrickson, Brandye
Subject:	INDOT to hold public hearing regarding proposed new interchange at US 31 and SR 28 in
	Tipton County



### INDIANA DEPARTMENT OF TRANSPORTATION

The Indiana Department of Transportation will hold a public hearing on <u>Wednesday, February 11, 2015, at the Tipton</u> <u>County Foundation, 1020 West Jefferson Street, Tipton, Indiana 46072. The evening will begin with an Open House</u> <u>from 5:00 p.m. to 6:00 p.m. followed by the Public Hearing starting at 6:00 p.m.</u> The purpose of the public hearing is to offer all interested persons an opportunity to comment on current design plans for the proposed U.S. 31 at State Road (S.R.) 28 intersection improvement.

The project proposes a new grade separated interchange with roundabout ramp terminals. A loop ramp is recommended in the northwest quadrant for traffic entering southbound U.S. 31 from S.R. 28. All other ramps would be direct connections. State Road 28 will be grade separated by a new bridge and embankment over U.S. 31. A new direct access into the Tipton Transmission Plant in the northeast quadrant will also be provided.

Project details will be presented and displayed at the public hearing. Construction of the project would require 40 acres of new permanent right-of-way. The relocation of residential and commercial property will be involved as part of this project. Partial acquisition activities involving some properties have taken place previously as a result of a separate project under an environmental document prepared in December 2013. Additional right-of-way acquisition is proposed upon the approval of the current environmental document.

The environmental document and preliminary design plans along with other materials on the project are available for viewing in the following locations:


- 1. Hearings Examiner, Room N642, Indiana Government Center North, 100 North Senate Avenue, Indianapolis, Indiana 46204-2216, Phone # (317) 234-0796
- Indiana Department of Transportation Greenfield District office, 32 South Broadway, Greenfield, Indiana 46140, Phone # (855) 463-6848
- 3. Tipton County Public Library, 127 East Madison Street, Tipton, IN 46072, Phone # (765) 675-8761

The tentative timetables for right-of-way acquisition and construction will be discussed during the formal presentation. Public statements for the record will be taken as part of the public hearing procedure. All verbal statements recorded during the public hearing and all written comments submitted prior to, during and for a period of two (2) weeks following the hearing date, will be evaluated, considered and addressed in the final environmental documentation for

this project. Written comments may be submitted prior to the public hearing and within the comment period to: INDOT Office of Public Involvement, IGCN Room N642, 100 North Senate Avenue, Indianapolis, IN 46204.

In addition and with advance notice, INDOT can provide special accommodation for persons with disabilities and/or limit English speaking ability and persons requiring auxiliary aids or services such as interpreters, signers, readers, or large prin Should special accommodation be required in regards to attending and participating during the public hearing, please contact the Office of Public Involvement at (317) 232-6601, or email <u>rclark@indot.in.dot</u>, by Wednesday, February 4, 201 (if possible).

Rickie Clark, Indiana Department of Transportation Office of Public Involvement / Central Office Communications Division 100 North Senate Avenue, Room N642 Indianapolis, Indiana 46204 Phone: (317) 232-6601 Email: rclark@indot.in.gov [INDOT] Public hearing regarding a proposed new interchange at US 31 and SR 28 in Ti... Page 1 of 3



### < Back | Agency Home | Submit Events >

Disp	lay F	Forma	at: [S	Selec	t	_		✓ Transportation, Departmen		<u>Submit Events</u>
1 day		ill) veek	mor	l İ ith y	year			Welcome to the IN.gov Calendar. Please use for any assistance while using		help print
•	◀ Su 1	Мо <u>2</u>		uary 2 We <u>4</u>			► Sa <u>7</u>	Entry Details	notify me add to my celen	dar email a friend
Adva From To:	ance n: 2/ 2/ e Ag ect	9 16 23 Month ed Se /1/20 /28/20	<u>10</u> <u>17</u> <u>24</u> n: <u>earcl</u> 15 015	11 18 25 S	12 19 26 elect	13 20 27	14 21	Start Date: 2/11/2015 Start Time: 5:00 PM End Date: 2/11/2015 End Time: 5:00 PM Share Entry Description The Indiana Department of Transportation will hold a public hearing on <u>Wednesday</u> , February 11, 2015, at the Tipton County Foundation, 1020 West Jefferson Street, Tipton, Indiana 48072. The evening will begin with an Open House from 5:00 p.m., to 6:00 p.m., followed by the Public Hearing starting at 6:00 p.m., The purpose	posed new interchange at US 31 and SR 28 in T	Tipton County
Sele Entry Sele	ect y Ca ect ov C ect	itegoi atego					> > >	of the public hearing is to offer all interested persons an opportunity to comment on current design plans for the proposed U.S. 31 at State Road (S.R.) 28 Intersection improvement. The project proposes a new grade separated interchange with roundabout ramp terminals. A loop ramp is recommended in the northwest quadrant for traffic entering southbound U.S. 31 from S.R. 28. All other	Entry Type: Event Entry Category: Announcements IN.gov Category: Government Agency Name Transportation, Indiana Department of	

http://www.in.gov/activecalendar/EventList.aspx?fromdate=2/1/2015&todate=2/28/2015&d... 3/9/2015

C-45

[INDOT] Public hearing regarding a proposed new interchange at US 31 and SR 28 in Ti... Page 2 of 3

Submit

ramps would be direct connections. State Road 28 will be grade separated by a new bridge and embankment over U.S. 31. A new direct access into the Tipton Transmission Plant in the northeast quadrant will also be provided.

Project details will be presented and displayed at the public hearing. Construction of the project would require 40.0 acres of new permanent right-of-way. The relocation of residential and commercial property will be involved as part of this project. Partial acquisitions have been acquired previously as a result of a separate project under an environmental document prepared in December 2013. Additional right-of-way acquisition is proposed upon the approval of the current environmental document.

The environmental document and preliminary design plans along with other materials on the project are available for vlewing in the following locations:

1. Hearings Examiner, Room N642, Indiana Government Center North, 100 North Senate Avenue, Indianapolis, Indiana 46204-2216, Phone # (317) 234-0796

2. Indiana Department of Transportation Greenfield District office, 32 South Broadway, Greenfield, Indiana 46140, Phone # (855) 463-6848

3: Tipton County Public Library, 127 East Madison Street, Tipton, IN 46072, Phone # (765) 675-8761

The tentative timetables for right-of-way acquisition and construction will be discussed during the formal presentation. Public statements for the record will be taken as part of the public hearing procedure. All verbal statements recorded during the public hearing and all written comments collected before, during and for a period of two (2) weeks after the hearing date, will be evaluated and addressed in the final environmental document. Written comments may be submitted prior to the public hearing and within the comment period to: INDOT Public Hearings, IGCN Room N642, 100 North Senate Avenue, Indianapolis, IN 46204.

With advance notice INDOT can make special accommodations for persons with disabilitiles and/or limited English speaking ability and persons needing auxiliary alds or services of interpreters, signers, readers, or large print. If special accommodations are needed please call the Public Hearings office at (317) 232-6601, or email <u>rdark@indot.in.dot</u>, preferably by Wednesday, February 4, 2015.

Like Share 14 people like this.

Calendar Software powered by Active Calendar and Active Data Calendar

- Text Reader
- Text
- Mobile
- Find a Person
- Find an Agency

C-46

http://www.in.gov/activecalendar/EventList.aspx?fromdate=2/1/2015&todate=2/28/2015&d... 3/9/2015

5. Public Hearing Materials



### **INDIANA DEPARTMENT OF TRANSPORTATION**

100 North Senate Avenue Room N642 Indianapolis, Indiana 46204 PHONE: (317) 232-6601 E-mail: rclark@indot.in.gov Michael R. Pence, Governor Karl B. Browning, Commissioner

Wednesday, February 11, 2015

Dear Local Resident, Concerned Citizen, and Elected Public Official:

### Welcome to the Indiana Department of Transportation's (INDOT) Public Hearing regarding a proposed new interchange at U.S. 31 and S.R. 28 in Tipton County.

The purpose of this public hearing is to offer the community the opportunity to comment on preliminary design plans for a proposed U.S. 31 at S.R. 28 intersection improvement project. The project proposes a new grade separated interchange with roundabout ramp terminals. INDOT welcomes the opportunity to meet with the community during this public hearing and looks forward to continued community engagement.

There are several ways your comments may be presented this evening and over the next several weeks. You may submit comments in the following manner:

- 1. Complete a comment form and return it to an INDOT representative attending the public hearing. Comment forms are available at the sign-in table.
- Mail your comments to the Indiana Department of Transportation's Office of Public Involvement / Attn: Hearings Manager at 100 North Senate Avenue, Room N642 Indianapolis, IN 46204-2216; PHONE: (317) 232-6601. <u>INDOT respectfully requests comments be submitted by Friday,</u> <u>February 27, 2015</u>.
- 3. Participate during the Public Comment Session and have your comments recorded for inclusion into the official hearings transcript / public record.
- 4. Comments may be e-mailed to the INDOT Office of Public Involvement at: <u>rclark@indot.in.gov</u>.
- 5. Contact the INDOT Greenfield District Office Customer Service Center at 1-855-463-6848 <u>eastcentralin@indot.in.gov</u> should you have questions regarding this project.

All public comments submitted during the comment session and during the public comment period will be included in the official hearing transcript (public record) and will be reviewed, evaluated and given full consideration by INDOT officials. INDOT sincerely appreciates your attendance this evening.

Rickie Clark INDOT Office of Public Involvement (317) 232-6601 <u>rclark@indot.in.gov</u>

> www.in.gov/dot/ An Equal Opportunity Employer





### Welcome

- Rickie Clark, INDOT Office of Public Involvement
- Purpose/explanation of public hearing
- Public hearing format
- Visit our sign-in table
- Informational handouts
- Submitting public comments for hearings transcript
- Project display area

### Welcome

- Introduction of INDOT project officials
  - Project Management
  - Design
  - Real Estate
  - Public Involvement
- URS
  - Design & Environmental Team
- Recognition of elected and local public officials

1 Indiana

D Indiana

### **Public Hearing**

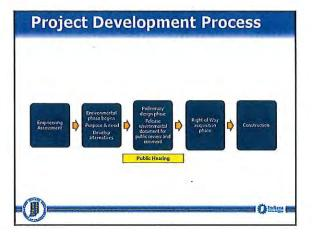
- Sign-in at attendance table to be added to project mailing list.
- A public hearing notice was mailed to known property owners within project area.
- Announcement of this hearing was posted to INDOT website. A media release was also issued.
- Legal notice publishing:
  - Tipton County Tribune

B

- Tuesday, January 27, 2015
- Tuesday, February 3, 2015

### Project Stakeholders

- Indiana Department of Transportation
- Indiana Division Federal Highway Administration
- Tipton County
- City of Tipton
- Local communities
- Elected public officials
- Community residents and citizens
- Commuters
- Chrysler Corporation
- Emergency services



Indiana

O hadana I

### **Environmental Document**

- Requirement of the National **Environmental Policy Act (NEPA)** 
  - Requires INDOT to analyze and evaluate the impacts of a proposed project to the natural and socioeconomic environments
  - Impacts are described in environmental document Categorical Exclusion (CE), Level 3
  - Environmental document was released for public involvement in January 2015

### **Environmental Document**

Purpose and need

findings

1/9/15.

- Develop a number of possible alternatives The "Do Nothing" alternative is a baseline for comparison
- Screen alternatives to identify a preferred alternative Solicit public comment on environmental document
- and preliminary design plan

Environmental Documentation

No impacts to Jurisdictional Streams (Waters of the U.S.)

Memorandum of Agreement with INDOT/FHWA/SHPO dated

Noteworthy Environmental Document

0.044 acre will require mitigation on site.

Adverse impact to one potentially eligible

Archaeological site in NW Quadrant

0.39 acre of Wetland Impacts

No impacts to Tucker Cemetery

 Solicit, address and fully consider public comment as part of decision making process

### **Environmental Documentation Elements of the Environmental**

### Documentation

- Real Estate
- Community Impacts Hazardous Materials
- Air Quality
- Wetlands and Waterways
- Noise
- Floodplains
- Farmland
- Environmental Justice

Endangered Species

- Historic/Archaeological

1 Indiana

- Cultural Resources
- Public Involvement

### **Environmental Documentation**

a Indiana

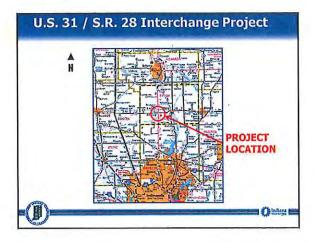
- Noteworthy Environmental Document findings (Cont.)
  - Low levels of soil and groundwater contamination will be encountered during excavation at 4 sites
  - Minimal Impacts to the Floodplain of Dixon Creek
  - 8 Relocations (3 Residential, 5 Businesses)

### Environmental Documentation

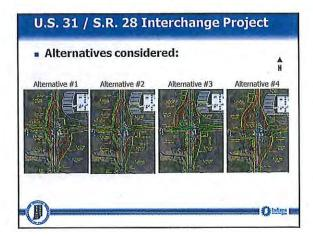
- Categorical Exclusion Level 1 Advanced Acquisitions
  - Allowed by MAP-21, the Moving Ahead for Progress in the 21st Century Act
  - Approved December 2013 for 6 Properties
  - Amended September 2014 for 5 Additional Properties

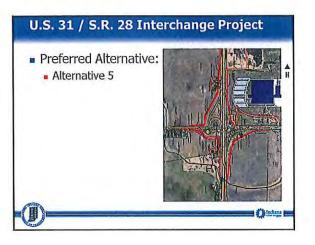
Indiana |

### U.S. 31 / S.R. 28 Interchange Project **Environmental Documentation** INDOT Greenfield District Office Purpose Planning & Programming Department To improve the safety and mobility on US 31 as a 32 South Broadway high-speed commerce corridor between Indianapolis Greenfield, IN 46140 and South Bend. (855) 463-6848; eastcentralin@indot.in.gov INDOT Office of Public Involvement Need Indiana Government Center North, Room N642 100 North Senate Avenue, Indianapolis, IN 46204 Reduce the number and severity of crashes (317) 232-6601; rclark@indot.in.gov Reduce travel times for expected traffic growth Tipton County Public Library 127 East Madison Street Tipton, Indiana 46072 Phone (765) 675-8761 I Indiana



### U.S. 31 / S.R. 28 Interchange Project Alternatives considered: # #1 - Modified Diamond with SE Loop #2 - Tight Diamond with roundabout terminals #3 - Modified Diamond with NW Loop #4 - Two Quadrant Diamond with roundabout ramp terminals and direct Chrysler Transmission Plant connection #5 - Modified Diamond with roundabout terminals and direct Chrysler Transmission Plant connection #6 - Do-Nothing Alternative Indiana





### 3 C-51


- Preferred Alternative: Alternative #5
  - Supports local economic vision for the interchange as endorsed by the local public agencies.
     Meets current and forecast travel demand.
  - Provides the most efficient means of travel along SR 28 & from the Chrysler Plant.
  - Provides a high level of safety with the installation of roundabouts.
  - Minimizes impacts to Tucker Cemetery in the southwest quadrant.
  - Provides the most efficient and cost-effective means of maintaining traffic during construction.

Indiana E

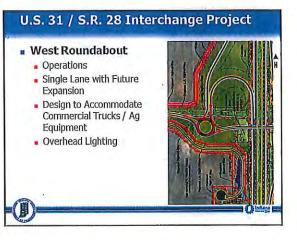
### U.S. 31 / S.R. 28 Interchange Project

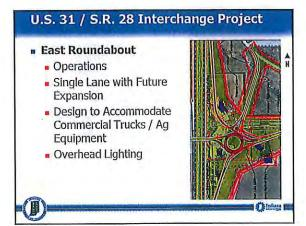
Preferred Alternative:

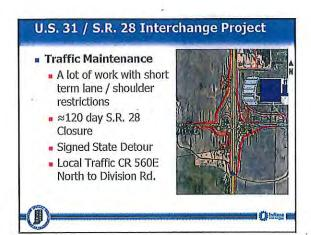
 Alternative 5: Scored equal to or better than all other alternatives in all categories.



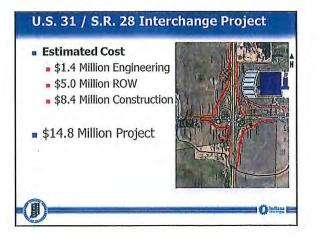









### 2/10/2015





### **Real Estate Acquisition Process**

### "Uniform Act of 1970"

- All federal, state and local governments must comply
- Requires an offer for just compensation
- Acquisition Process
  - Appraisals
  - Review Appraisals
  - Negotiations
- INDOT Real Estate Team to work with impacted property owners

Indiana

### Right-of-way Permanent R/W: 40.1 acres Residential Commercial Agricultural Temporary R/W: 9.3 acres Grading Driveway reconstruction

U.S. 31 / S.R. 28 Interchange Project

8 Relocations

### **Project Schedule**

- Public Hearing: February 2015
- Environmental Document finalized: March 2015
- Real Estate Acquisition activities: 2015 - 2016
  - Appraising
  - Negotiations/Buying
  - Utilities coordination/Relocation
- Construction: 2015-2016

### Feedback

ł

### INDOT would like to hear from you

- Talk with INDOT project team members
- Comment sheet in information packet
- E-mail or mail comments to INDOT
- Sign-in list to be added to project mailing list
- Visit INDOT Greenfield District page at
- http://www.in.gov/indot/2704.htm
  All comments are very much appreciated and will be
- given full consideration by project team

T Indian

O Indiana

i faladiana |

Ü Indiana

### Submit Public Comments

- Submit public comments using the options described in first page of information packet:
  - Public Comment Form
  - Via e-mail
  - Participating during public comment session via microphone
  - Verbal comments recorded and transcribed for inclusion into public hearings transcript
- INDOT respectfully requests comments be submitted by Friday, February 27, 2015.
- All comments submitted will become part of public record, entered into transcript, reviewed, evaluated and given full consideration during decision making process.

1 O Indiana |

### **Next Steps**

- Public and project stakeholder input
- Submit comments via options described on page 1 of Information packet
- INDOT review and evaluation
  - All comments are given full consideration during decision-making process
     Address comments, finalize/approve environmental document,
  - complete project design
- Communicate a decision
  - INDOT will notify persons on mailing list of decision
  - Work through local media outlets and paid legal notice
  - Make project documents accessible via repositories
- **Questions? Contact Public Involvement Team**

### Public Involvement Team Rickie Clark INDOT Office of Public Involvement (317) 232-6601 rclark@indot.in.gov Nathan Riggs INDOT Greenfield District Office (855) 463-6848 eastcentralin@indot.in.gov

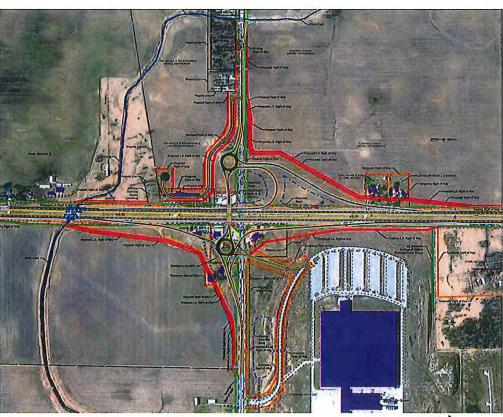
### Thank You

- Please visit with INDOT project officials following the public comment session
- Project Open House
- Project maps, displays, real estate acquisition table, INDOT project officials and informal Q & A



### Project Features

- S.R. 28 over U.S. 31
- New Concrete/Steel Bridge
- Roundabout Intersections
- New Chrysler Access
- Limited Access ROW
- SW Local Access Road
- Utility Relocations
- On-site Detention Storage





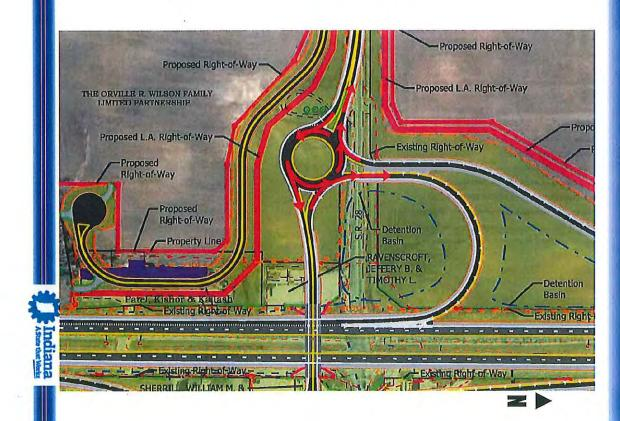
A Indiana

## West Roundabout

- Operations
- Single Lane with Future Expansion
- Design to Accommodate Commercial Trucks / Ag Equipment
   Overhead Lighting

THAN

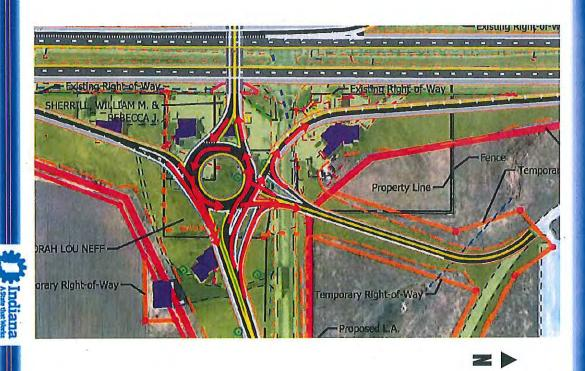
ACC.



### East Roundabout

- Operations
- Single Lane with Future
   Expansion
- Design to Accommodate Commercial Trucks / Ag Equipment
- Overhead Lighting

108%





### **INDIANA DEPARTMENT OF TRANSPORTATION**

100 North Senate Avenue Room N642 Indianapolis, Indiana 46204 PHONE: (317) 232-6601 E-mail: rclark@indot.in.gov Michael R. Pence, Governor Karl B. Browning, Commissioner

.

Thank you for attending this public hearing regarding the proposed U.S. 31 at S.R. 28 new interchange project in Tipton County. Please submit comments by using the space provided below. INDOT appreciates your attendance and participation this evening. INDOT respectfully requests comments be submitted by Friday, February 27, 2015 for inclusion into the official hearings transcript / public record.

TODAY'S DATE: Wednesday, February 11, 2015

COMMENT:

SIGNATURE:



Ronl	9 Lyle Between	8 Lindserg Miletarisan	7 Frank GLAMMANINS	6 Mike Taylor .	5 Maura Cook	4 Gui Ghen	3 Brandy Steen	2 Gregg A. Townsend	1 Nancy Ellen Cline	NAME	
Tipte	10 anot * X mool Monol	117 S 550W TiptoniN 44072	POBOX 412 Tupton 46072	8914W JOON Tipton	Cene 485-13-85 Cene 485-13-85 Center Nes, Mi 48326	41nn Sc. 125 W. There	gale lineoln. Tipton	232 N. WEST St. Typen Colanditor @ tods.net 232 N. WEST St. Typen Color townsendares @ yahoo.com	/1831 W. 500 S.	ADDRESS	SIGN IN SHEET PLEASE PRINT
ronuser en Begrisil com			Typtan 46072 tof@ tiptancf.org	Michael. S. Taylor @ FCA group. On	MAURA, COOKO FC Agroup. Com	Υ ×		typen coauditor@tds.net E townsendaregg@yahoo.com	ncline 0415@ qmail.com	E-MAIL c-59	2-11-15

	tondickey@indy.rr.com	7671 W.900 South, Pendleton, IN 46064	10 TOM Dickey
		5569 W. 350 S. TIPTON	9 LORETTA PLOUGHE
	C. PERRY OTDS. NOT	6569 W. 350 5 T. Ptor 12 46072	8 CLYDE PERRY
	dmillett 30 comcast, net	705 BUTTONWOOD, [1970/ 2	7 Lou ANN MILLETT
er?	you theore Allongo to authoric com	Port Mill of Typon theor	6 Roberton Azin En on L
	basnow @bluemanble.net	6159 W. 100 S. Tipton	5 Brent + Val Snow
		2861 Sr US Huy. 31	4 Austia Louthen
	elunxty @ ynhoo	2861 5.45 Hwy. 31	3 LinoA Loutheal
3	the brownet ptortel.co	764 Mulberry LAwe	2 TANIBrown
	KHENDERSON CTIPTOKOINT. IN. Cul	110 NAUSLE DR. TYDIN IN 46072	1 KOREJ D HENDERSON
C-	E-MAIL	ADDRESS	NAME
00	2-11-15	SIGN IN SHEET PLEASE PRINT	

7 MARILYN & BILL SHERWOOD W Breat Leininger Jerry Bando Candwell Robert W Dean George Kinges Tim + Lori Mauck HAFION ANGE NAME Safer 2613 W STATE ROAD & TIPTON Rappygal 946 Coutles 4211 E 281st Atlante, In -2115 W 325 S 6717 W 2505 Tipton In Bidenpine @ Jehoo, Com 2787W.S. R 28 Tipton 11 750 W Durein Kd JOYLE- JOUS TINTON 8517W -3002 421 Mill St. Tipby 327 GREEN aptin SIGN IN SHEET PLEASE PRINT ADDRESS 15092 popes upply: 14.9 on Brest, Leininger Conantin Merich DADSMADST@ VA HOO. COM birdwell 17@Concast. Not Imauck@tesc.k12.in.us pharlow & act.com C GeorgetK327& yaloo.com E-MAIL 2-11-15 C-61

4

ō 6 Geverly Steen UI ω 4 6 ω 803 Michael A. DAden Josh Sigler MARIK VAUGHN LEFT SHEP OAN and Hug Les EDINGEN NAME 212 . 1465 N WS Huy 31 4177 S. 125 W. 8910 W 400N Shapswille 3609W. SA 28 man man 1704 Sa Zoe W (inton 2225 5. 725 W. 1145-MANN Laleron (vibuc SIGN IN SHEET PLEASE PRINT JOOE ADDRESS Ermoco Ainta TIPTON COUNT Chique hughes insurancy rup . Un diamond etds. net MOUAUS AN@ Bluemanble.net TIPTONCO 1954 @ GMAil, Com DIRETONS TIPONEDO. ONO Josh Sigler @ Walkens tribune win 2-11-15 trout E-MAIL C-62

	Septon, All 46072	o Clar Smulh
	5361W 3509	) ) )
	Lipton In 46072	9 June Weyn
	626 W. Maduson St.	Chilit (1) annex.
	Lipton IN Hoop -	8 Myon Canop Soll
	4739 5 750 ~	
	TIPTUN IN 46072	7 Mil Mosan
	423 W Washington SL.	
	Fipter In 46072	6 Larry & Ewin Carter
	SCPU-FS MICHI	
	Japton, In: 46072	5 Whil DAURNPORT.
	6235W &t RD 28	0 - 10
	4250 W C. R. 500 S. FLANKTOR	4 Bill Yours
		3 Kevin rum
	8771 8 2005 Tanton	J
	49:28 S. SY. Rd213 Atlutate	2 Dennis Henderson
	15094	
	1603 S. MAIN St. 46072	1 Jim ANKrum
E-MAIL	ADDRESS	NAME
C-63	PLEASE PRINT	•
2-11-15		

.

.

0 4 Michael Jan w TI CHAR Arstine Pickerine Larry Mark+ Linda Daird HARY DAMOND On Shad on Horana Billy E Diden Nuso Isia NAME P.OBox 12 12700 IN 400 SOUTH HOLAHOND, TEPION 41966 8910W. Hood. a softs N. Shennold Thepels 3563N 200 Nat, SHARPSVILLE 1159 W 200 N Fotor 10 3002 Box226 Sharps ville 46068 764 Mulberry Lui Tipton he 4607 ILAR W 450 N Tipton IN Shapeville, IN 44668 SIGN IN SHEET PLEASE PRINT ADDRESS 600 46072 extende yours FMAtton HEORA TRALY MICHAELFUG YANDO. COM mayorhavenso & mail, com Chickering (in indot. Homopo a grindit . com RAMON'S Ki PRISKE it/bit 1956 Synail AK bankere amuil. lons Dor. 2-11-15 E-MAIL 1 con Cor ¢-64

ID PLA	e de la	8	7	o Na	UT I M	4	w G	2	-			Ι
RAY HENDERSON	SECT MERRIS	CHAD BOLUNS	Scott Break	Nancy Ripberger	m Hensley	ily Otto Tice	Sorden Stafferl	What Chine	July Makinney	NAME		
			6767E 276 ST Atlanta, IN4603	402 S. Unde St. Tipt	11340 J 4005. Kempton	-5023 S. 900 W. Thoton	10558 w SR28 Kempton, IN 46049	14085 900W Kempton, IN	426 N Us Hunay 31	ADDRESS	SIGN IN SHEET PLEASE PRINT	
·	b.mornis@tiptersfounty.in.gev	CEBRUNGLA SWAIL. CON DEST	Scheck@ beckshy brids com		thensle @TCM-BAT.com	etice 2003 @ Smail: com	Sordanstational & stational furns, net	matt at total seed production.	JMckin 6351@ad.com		Ç-65	2-11-15

R		2-11-15	
÷	SIGN IN SHEET	C-66	÷
NAME	ADDRESS	E-MAIL	
Jeff Hoover	8562 W 200 N	effhoover 3265 @ quail. com	X
<u>.</u>	Tipten IN 46072		
Juion Henderin-	275 w ja-10-35.	Tipting courses tosr	K
	The to- 12- 46072		$\rangle$
Jack's D Cornial	132 N. Conde St	mation 1 participan	
9	lipton IN 46072		1
	St.	hour Cardinal & COWCUST. NOT	×
* ISTRAL CAPRIN	TIDPON, IN 46072		
T ILD Vin	341 W. Jefforsonst		X.
5 Vich Jarne	T, ptcn		
Steve Petersatis	1604 Bethel Ave	spetens/604@comcast,ma	1
Det verting			
7 Just West	4202.2004		8
VI in CI I	38735 500 E		8
8 The R. Edwards	TIPTON IN 46072		
Tanna Henderson	4530 S. ST. Kl. 213	manna 1973 @. hotmail. com	X
9 + 10/1/12/12/12/12/19/1	Atlan Ta, IN 4603/		
JER Long	16445 Oak Manor drive	longjeffkeaol.com	×
	March Lien I. ( 1)		

0 Tipt Sa STANTQUALESKI JIN PLANIS Debb. & NOPP Jarven Statles Manay Howelecki Kichnen Wlison PAIN KELLAM 1/00-1 look Harrison NAME 2640 E 266HST 4526 Chisholm Trl 1625 S. 725 W. Tephn Joys S. Nurl US 31 Tipton, IN 46072 4100401A IN 46030 17 4313 5 - 700 W 3721 WESTFIELD OR ANDERSA 160 & KURTIS LW 11PTOU, 110 46072 128 Hopkins Ct taff hatays Ho, FN 19295 - 500 W 1 1ptury IN 46072 SAME SIGN IN SHEET PLEASE PRINT ADDRESS TUPPON Jupton Property Form JIM. KELAND ZAYO. COM debotant neff @ yahoo. con RDWMKTG 126 SRasw. Acros from X E-MAIL YALeo, Con ¢-67 X × X X X

2-11-15

		2-11-12
	PLEASE PRINT	68
NAME	ADDRESS	E-MAIL
1 Bill Large	tipton 101 Econtra 11, Th	
2 VIL ACKLO	105 Crafwood DR. Typton, I.W. 46092	
3 May Dience	3591W 3005. Justan In46072	
4 J.J. Ower	1604 Kurtis Lana Year	Powell-jim46 0.2
5 PHIL WHELLITEL	6720 W. DIVISION RD TIPTER	
6 Vicky Bogd		tiptontrie net scape, net Vicky, boyd eyehoo, com
7 Deanna Hassey	626 W. Madison St. Tipton t	tooter 626 Eqma: 1. Com
8 PAM MORRIS	426 MILLST TIPTON 46072	protenctiptentel.com
9 Richard Jacker	P	rdd parkene yahoo, com
10 Mary Delph	433 Maple St. Tipton 46072	46072 tondelph @tds.net

X	MARLAFERTHERSTEN SPLAK. Cor	4797 SUTA 900 West Koons	· Moula R. Leatherstne
63×	jane, f. harperphotomail.	281-W 100 N Tip ton 46071	9 Jane Haruper
×	meunnynsham@cchalaw.com	Tipton IN 46072	· Melissa annysham
×		4530 W St Re 28 Turton 46072	7 Garry Geuger
×		1780 N 500 W Typton, IN 46072	o Jake Ryan
×	briedelph @fusc: KIZ. IN. US	1624525 W.	5 Rin Dolph
X	JASSOZ JAKO. rom	6037 W 100 S TIPRO IN 46072	4 CON SARRAT
X		Tipton, IN 46077	3 Judy DAY
K		25795 500 W Tipton, IN 46072	2 Has Allen Baird
×	kite ides.org	1740 1/2 S US Hwy 31 Tipton IN 46072	Kit Gentis
	E-MAIL	ADDRESS	NAME
	C-69	SIGN IN SHEET PLEASE PRINT	
	2-11-2		

2-11-15

10 Alan beeghton	Doug Atchley	8 Mike McKinney	7 Berth Roach	· JCSJ PRICC	5 NANCY CARNEY	4 Michelle Snes	Bob Day	2 June Day	1 With Way	NAME	12
3545 Wi SR28	9251 W. 150 N. Tiptan	424 N US Havy 3). Typtan 46072	the Kenducky Que Typton, In theo12	1740 US South 31 1840 North 71	LOG W JANE DR. SHARSVILLE.	2192 & 500 W Tipton.		2007 W HOODS	823 N. East St	ADDRESS	SIGN IN SHEET PLEASE PRINT
Alboughton Di & Y	atchier douge gimmil- con	MIR. MCK. NNY OCFUNET	Ctuted 237 Oyunos. conc. X	X	dans 3 nans ye comeast. net 4	mgrus 6749 @ yahoo.com		rday@tiptontel.com	mikelay@ to.s. not	E-MAIL c-70	2~11-15

1			
	Jesthandricks @ comcost . hat	1354 S. Cotamora C. Cicero, IN 16034	10 In Alerdricks
	16072 havis 1946 @ Sunsil, Com	[919NI Saw Try L THOTZ	9 Mar Oer
+	+1 moran Dearthlinkinet	6775 W 300 N Sharpsville	8 Tom Moran
		1105 W 300 la Spton	7 Mikaly 1 Make
)	SAN 6542 O JAKOD. Com	2/92 5 500 Tip Ton	B Stan Sonts
		45'S Taft St. Tipton IN	5 Louise Carter
3	ndpls. 46226 rsniblerre vsiconsultant.	:8415 E. 56th St. Indpls. 4624	4 ROSS SNIDER
		LING 100 SOUTH TIPTON, IN 4672	3 STEVE DUNCAN
C	whitehead bb 611@yahoo.co	1535 550 U TIPTON 11	2 JOB WHITEHEAD
1 X	Re Diferman @ Bareth	1475 NAUCO DRIVE CARAYON	1 JAVED HERMAN
	E-MAIL	ADDRESS	NAME
-71		SIGN IN SHEET PLEASE PRINT	
	2-11-15		13

×	Slazoll Dad. Can	1498 5 400 W Tipton 1246072	o Savah Allisan
		CORRADING GROUP 2005. FIRTH ST. SUITE SO3N LOUKY 40202	STO ZE
	scando um@indot in.gov	6838 E 350 S Elwood	B Sandy Landrum
		3485 S 19 - 1700	7 RODET OPP
	2	4962 S 125W Tipton	5 Theresa Ehman
	19912 19722@ 6Mail	3420 No U.S. 31 hy	5 Randy Candwer.
	, why ers e pavement, why	1 N. CAPITOL AVE, SVIPE 4 FO INDIANAPOLIS, IN	MIKE BYERS
		10307 W. 500N.	3 Richard & Mark
	michal@ casterline.com	609 5 28TH 46036	2 MICHAU CASTERLINE
A	MACSTEVEMACONULT	97/w3505 (607.2	1 Steve MClellan
	E-MAIL	ADDRESS	NAME
	C-72	SIGN IN SHEET PLEASE PRINT	
	2-11-12		14

2-11-15

<u>ō</u>	<u>σ</u>	<u>σ</u>	F           .	6 RAYMOND I PELLETIER 1674 S. C.S. HUY	5 LAN DIAMOND 8338 5 400	4 Phile Heron 1285 South ST	3 Shannon Cassons 462 Taft St.	2 MARK MORRIS 426 Mill Sheer Tiptin	1 WARREN BAIRD . 55785 500	NAME AJ	PLEA
				S. C. S. HWY 31 S. C. S. HWY 31	o S Tipton 46072	1285 South State road 213 Tipton In 46072	I St. Tipten I	ier Tipton Heorz	55785 SDOW ATHANK 4602	ADDRESS	PLEASE PRINT
				RJ 121674 e Gerthook, Con	harry 14N. diamond @ gimail.com	heronl@tds.ner	W	m	Guzzaro Compilia Com X	E-MAIL C-73	

6. Summary of Public Comments

#	Commentator	Comment FromTranscript	Response
	Public Hearing Speaker Co		
1	Mayor of Tipton Don Havens	We intend to submit written comments and resolution in support of the project.	Thank you.
2	County Councilman Jim Ashley	Generally many support the project.	Thank you.
3	County Councilman Jim Ashley	Some property owners are not being fairly treated.	The property acquistion process is guided by the Uniform Act (Uniform Act), passed by Congress in 1970. It is standards for federally funded programs and projects th (real estate) or displace persons from their homes, b protections and assistance apply to the acquisition, rehab federal or federally funded projects. INDOT's Real Esta and state implementing regulations. All appraised value value of comparable properties. All appraisals are rev professional analysis.
4	County Councilman Jim Ashley	There is concern about how farm equipment will get through the roundabouts and across the new bridge over US 31.	Road widths and bridge horizonal and vertical clearance policy (AASHTO "A Policy on Geometric Design of Hi anticipated to use this facility. Agricultural equipment me vehicles so they can traverse the roads. The width approximately the same width (40'-4" feet bridge rail to be over Dixon Creek, at the west project limit, so the new be that is not there already. Similarly, SR 28 has only roundabouts have been designed to accomodate large farm
5	County Councilman Jim Ashley	We assume engineering will account for the clearance for overhead wires.	Correct.
6	County Councilman Jim Ashley	There is a property north of Chrysler of 10-12 acres. How will access be maintained to this property? A landlocked parcel is in violation of our ordinance.	lannraised and the property owner will be tairly compensa
7	County Councilman Jim Ashley	Our ordinance requires that when there is a change in use of property there is to be landscaping, but we have seen nothing in the planning. By comparison Chrysler is spending millions on enhancements.	encourages development and implementation of architecti
8	Rick Nadolski	One property that is farmed loses four points of access. What is the remediation?	It is unknown what parcel is being referrenced. Property provided new legal access by other means (relocated legal for the change in value to their land.
9	Roberta Heinzmann	At US 31 and SR 38 there are no roundabouts. Why do we have to have them?	Each interchange location is evaluated independently. Na documented that roundabouts reduce the severity of crash better capacity than typical signalized intersections. Rour because of the lack of signals. Traffic flows peak more at to other interchanges, and that also favors roundabouts at ranked based on several key performance measures, such impacts. The preferred alternative ranked the highest.

orm Relocation and Real Property Acquistion is a federal law that establishes minimum that require the acquisition of real property businesses, or farms. The Uniform Act's abilitation, or demolition of real property for state Divison adheres to this act and federal ues are established based on the fair market eviewed through two levels of independent

inces are based on guidance set in national Highways and Streets") for the vehicle types manufacturers limit the width and height of h of the proposed bridge over US 31 is b bridge rail) as the existing bridge on SR 28 w bridge does not impose a width restriction ly 11' lanes with minimal shoulders. The arm machinery.

is parcel with US 31. The property will be sated for the loss of this legal access and will greement with an adjoining property owner, cess land.

ed with native grass mixes. INDOT ctural, themed and landscape elements ntenance costs provided by the local

ty owners that lose legal access and are not gal access or a public road) are compensated

National research of crash histories have shes by as much as 70% and offer equal to oundabout design is also cost-effective e at SR 28 due to the Chrysler Plan compared at SR 28. All of the alternatives were ch as capacity, safety, cost, environmental

#	Commentator	Comment FromTranscript	Response
10	Stan Jones	I hate roundabouts, why not design it like US 31 and SR 38. What is the difference in traffic and crashes? There is no cost analysis of the differences in design.	
11	Stan Jones	I have driven fire trucks through roundabouts. It's a pain.	The roundabouts have been designed for large tractor trail emergency vehicles are more manuverable than these large. The paved roadway width will be sufficient for emergency off to the far right side. In sections of roadway where curb a given direction will be 20'. This minimum width does no isolated to locations near the roundabouts' exits and entrar directly at the entrances and exits. The condition where the occurs for a distance of 2 to 3 car lengths at any given entr
12	Nancy Carney	The county will immediately lose about \$1.4 million in assessed NAV [Net Assessed Value] and needs help.	Local jurisdictions are not compensible of NAV has been developed through consultation and input from T economic development vision.
13	Nancy Carney	The state should pay for the utility conduit being built under US 31.	INDOT policy is that all betterments (such as the conduit initiatives are to have their costs paid by local government
14	Phil Whelchel	Will I live on Division Road. SR 28 be closed at for 120 days? People won't use the state detour. Division Road can't take it.	prior to the contract letting. Tipton County and INDOT w
15	Marla Featherstone	I am disappointed with the proposed buyouts. People's livelihoods are being ripped away from them.	See Response #3.
16	Rich Parker	I am concerned about light pollution and the additional lighting. I would appreciate shielding on the lighting to minimize the amount of light pollution.	will be used. Measures to reduce light pollution will be re
17	Steve McClellan	I am a rep of Chrysler employees. Day's and Sherrill's have not been treated well. Fast foods will come and replace them.	See Response #3.
18	Michael Casterline	A 40 acres maze to replace one stoplight. You can't tell me you can't design something to avoid the iconic businesses.	The project will impact approximately 40 acres of land empathizes with the impact to the historical and icon interchange alternatives impacted this property similar quadrant and cemetery in the southwest quadrant limited of
19	Marilyn Sherwood	So the comments go into the record. What will be the resolution? When?	Rickie Clark responded that responses will be prepared an will be sent to all those who signed up. There will be lega Exclusion (the required environmental document) can be freceived and the responses thereto.
20	Dick Boyd	When will that be?	Likely the end of March.
	Written Comments Rece	eived	
21	Jason Henderson, Tipton Coun Surveyor	Consider using free fill from Tipton County's Big Cicero Creek Ditch flood control project. US 31 contractor would excavate and truck to US 31 SR 28 project.	

ailers to negotiate the interchange. Since rge trucks, they are likewise accommodated. ney vehicles to pass other vehicles that pullurbing is used, the minumum paved width in not occur for long stretches, but rather is cances. The roadway widths become larger there is curb on both sides of the roadway intrance or exit.

V resulting from state projects. The project n Tipton County officials to support

it under US 31) which support local ents.

length of the closure will be established will evaluate the impacts to local routes

the each roundabout. No high mast lighting reviewed by the project team.

nd for new right-of-way. The project team conic Sherril's restaurant. All of the build larly. The Chrysler plant in the northeast d desgin option.

and copies of the disposition of comments gal ads saying where the final Categorical e found. It will include the comments

ble options to use this free fill source.

#	Commentator	Comment FromTranscript	Response
22	City of Tipton	Through a Joint Resolution, the Commissioners of Tipton County, Common Council of the City of Tipton, and Mayor of Tipton support the US 31 and SR 28 interchange project.	Thank you.
23	Jordan Staffor, Stafford Farms	I want to make sure the bridge and roundabouts are sized for the future and large agricultural machinery.	See Response #4.
24	Theresa Vaughn	Will the state or EPA be testing nearby wells and groundwater for possible contamination when they remove old fuel tanks?	A series of Environmental Commitments related to con Categorical Exclusion for the project. Testing will occur.
25	Theresa Vaughn	When SR 28 is closed for 120 days, would it be possible to install temporary speed bumps on roads that will be used in lieu of the actual detour routes?	on public roads are typically used on residential, low volu
26	Theresa Vaughn	Alternative #5 is not the best plan. We don't need a roundabout, let alone two.	See Response #4.
27	Theresa Vaughn	Who specifically from my area - major, commissioners, etc., had final say on which alternative was chosen?	Local officials (County Commissioners, Mayor of Tipto and this information is considered with engineering, tra constraints to lead to a decision that is made by INDOT cemetery in the southwest quadrant and Dixon Creek lin service to the Chrysler plant guided some decisions.
28	James Leffler	Has the state ever built a roundabout on two intersecting highways?	Yes at multiple locations. INDOT has constructed simila 69 and Union Chapel Road in Fort Wayne and at SR 49 ar
29	James Leffler	Has anyone checked with the Sheriff's Department on crashes?	Crash data records were gathered and investigated at this s was 41 observed crashes including, 16 serious crashes at performance of roundabouts compared to diamond interch
30	James Leffler	People would like to continue for the intersection to have stop lights.	See Response #4.
31	Alan Boughton	I think the east roundabout should not serve Chrysler. Chrysler should connect to CR 560 West.	direct connection to the east roundabout, which remove from SP 28 leading to travel time savings and fewer value
32	Alan Boughton	What plans are being made to improve SR 28 and CR 560 West? Improvements should be added to the project cost, but not a stop light.	No improvements are currently planned.
33	Alan Boughton	What plans are being made to improve CR 560 West north across the NFS railroad tracks?	No improvements are currently planned.
34	Alan Boughton	What plans are being made to improve SR 28 east to and through Tipton?	State Road 28 will be patched and paved with an inch-an city limits during the summer of 2015.
35	Alan Boughton	Please consider moving the Chrysler access to CR 560 West to accommodate growth if the factory doubles or triples.	shifts can be offset to smooth travel peaks. And, nothing addition to the SR 28 roundabout
36	Elsa Smith	A lot of people would have made comments if you had a meeting at the time the layouts were given to the Mayor and Commissioners.	
37	Kit Gentis	We live above the garage at the first house north of SR 28 on the west side. Will we definitely have to relocate? Does relocation process and aid begin only after the landlord's business is concluded? We want to find a place as a family, closer to Noblesville, if possible.	<b>I</b> present at the public hearing to answer such questions $\Delta$

ontamination are listed in Section J of the r.

pically finds alternate routes. Speed bumps lume or slower speed roadways.

ton) and other stakeholders were consulted traffic and safety data, and environmental DT (with FHWA approval). In this case the limited some options and provision of good

ilar interchanges with two roundabouts at Iand CR 400 North near Valparaiso.

is site. For the recent three year period, there at the intersection. The overall good safety change design was also considered.

rect access and egress allowed by Chrysler's wes much of the Chrysler employee traffic hicular conflicts.

and-a-half asphalt surface within the Tipton

growth of plant traffic for the scenario of all in a 20 minute period. The design team has to traffic created by the plant. Meanwhile, ng precludes access to/from CR 560 West in

t of this project. INDOT Right-of-Way was A member of the project team and INDOT

#	Commentator	Comment FromTranscript	Response
38	Susan Kirby RN, OCN		See Responses #4 and #9.
39	Susan Kirby RN, OCN	Is this a two-lane roundabout and won't extra long trucks (wind turbines) get into the other lane?	See Responses #9 and #11.
40	Jim Purvis	Projects of this sort should have a landscape plan; 0.75 to 1.00 percent of the proposed budget.	See Response #7.
41	Jim Purvis	90 /	The project team will coordnate with the local school distr
42	Jim Purvis	The value of the land at the interchange is the highest in the county and must be considered when providing a fair and equitable amount to business owners.	The value of land is carefully established under the Acquistion Act.
43	Jim Purvis	When will the results of the archaeological studies be available?	Publicly available information was provided to Mr. Purvis
44	Dan Straub	Trucks will not use the roundabout connection to get into Chrysler; they will go around the back way.	INDOT can not control the route of commercial vehi accommodate tractor trailer combinations.
45	Dan Straub	The overpass is too narrow and should be three lanes wide to accommodate large equipment.	See Response #9.
46	Dan Straub	The interchanges at SR 38 or SR 26 and US 31 offer a better design.	See Response #9.
47	Dan Straub	Simple and uncomplicated roads are usually safer and easier for the general public and less costly.	Comment acknowledged. Research and history of oper roundabouts reduce the severity of crashes as compared to
48	Stan Jones	Residents are not interested in having roundabouts.	Comment acknowledged.
49	Stan Jones	As a volunteer firefighter at Kempton Fire Department, we do not support roundabouts, which will slow response times.	See Response #11.
50	Stan Jones	What studies led to the conclusion to use roundabouts?	See Response #9.
51	Denise Schinella, Chrysler Real Estate	Are electrical wires either underground or far removed from the turnarounds?	Yes.
52	Denise Schinella, Chrysler Real Estate	Is there adequate and effective drainage on the turnarounds to eliminate icy buildup in winter?	roadside ditches.
53	Denise Schinella, Chrysler Real Estate	How will snow removal be facilitated so that plowed snow will not block sight lines?	INDOT maintenance operations have experience plowin paved surface areas. Operating speeds are reduced to an improves safety and sight distance.
54	Denise Schinella, Chrysler Real Estate	What is the maximum size of tractor-trailers that the turnarounds are designed to accommodate?	
55	Denise Schinella, Chrysler Real Estate	What is the curb height of the turnarounds? We advise against curbs to prevent damage to wide turning tractor-trailer rims/tires.	Curbing is nessessary at roundabouts in order to provide influence vehicular speed reduction. The amount of curbin over-sized agricultural equipement, emergency vehicles, a roundabout entrances and exits will be vertical and 6 inch each roundabout will be sloping and 4 inches tall. The d vehicle to negotiate all turns without impacting the curbing

strict to minimize impacts to bus operations.

e Uniform Relocation and Real Property

vis by email.

ehicles. The roundabouts are designed to

perations has thoroughly documented that to traditional intersections.

and drain into inlets which discharge into

ving and storing snow off roundabout / all around 15 mph near the roundabout which

ractor trailers (WB-65/67) to negotiate the

de visability of the chanelized lanes and to bing has been minimized in consideration of a, and maintenance costs. The curbing at the ches tall. The curbing at the central island of design provides for the large tractor trailer ing.

#	Commentator	Comment FromTranscript	Response
56	Denise Schinella, Chrysler Real Estate	What portion of SR 28 will be closed? Is the 120 day period accurate? Please provide a marked drawing of the closed portion.	SR 28 and its bridge over US 31 will be constructed a allowing continuing use by travelers during construction be relocated, leaving no remaining access points to r Chrysler Transmission Plant. There will be an appro- connections are built across the existing SR 28 roadway use local roads (CR 560 West and Division Road). This miles, with an additional 18 miles more than existing rou emergency services, schools and the Chrysler Transmission
57	Denise Schinella, Chrysler Real Estate	There is concern about surface water drainage and the [Chrysler] plant's retention basin.	An extensive hydraulic analsyis was conducted to ensure
58	Denise Schinella, Chrysler Real Estate	Please provide a copy of the environmental analysis when available.	The commentor will be notifified when the final CE is ava
59	Jane Harper	I believe the design could cause instances where vehicles could have to follow slow moving vehicles the entire length of the 28' bridge.	See Response #4.
60	Jane Harper	The interchange will likely impede economic growth.	The interchange has been coordinated with Tipton County consistent with the County's Comprehensive Plan. There the northwest and southwest quadrants.
61	Jane Harper	The local leaders do not represent the pulse of the community.	Comment acknowledged.
62	Jane Harper	After the SR 28 interchange is built, will the lone remaining stoplight on US 31 in Tipton County at Division Road be fixed?	INDOT is planning to eliminate this signal in the future converted to limited access freeway.
63	Larry Bills	Why does SR 28 have roundabouts, when SR 22, 26, and 38 do not?	See Response #9.
64	Larry Bills	Why is there a dedicated entrance to Chrysler to the east rounabout when there is already an existing entrance with a light?	A major benefit of the Preferred Alternaative is the direct to the east roundabout, which removes much of the Chry to travel time savings and fewer vehicular conflicts.
65	Kristina Cline	The 36' width of the bridge poses a safety concern when large farm mackinery is being driven and/or transporated across the county.	See Response #4.
66	Kristina Cline	US 31 at Division Road should be changed to a yellow flashing light for US 31 and flashing red for Division.	converted to limited access freeway
67	Kurt Fettig	Why can't the interchange be built like I-65 and SR 28? I am concerned about wide farm equipment and long semis.	
68	Scott Campbell, Total Seed Production	I don't believe traffic circles should be used in high speed rural areas. There will be problems with large vehicles and more land and cost.	See Response #9.
69	Ryan Campbell, Total Seed Production	I have equipment 26 feet wide and understand the SR 28 bridge will be only 36' wide. A biger concern is that once a piece of farm equipment enters the first roundabout and emergency vehicle would have to wait for it to clear before it could pass.	sized agricultural equipement, emergency vehicles, ar
70	Matt Cline, Total Seed Production	I have equipment 26 feet wide and understand the SR 28 bridge will be only 36' wide. A 26-foot piece of equipment and a 9' 6" fire truck would have to dodge each other. There is a need for a berm before the overpass to allow	See responses #4, #9, and #11. The amount of curbing has sized agricultural equipement, emergency vehicles, ar

d alongside and south of the existing road, on. Existing commercial developments will o maintain during construction, except the proximate 120-day detour when the ramp ay. Chrysler Transmission Plant traffic will his could lead to a total detour length of 42 routes. INDOT has a protocol to notify local sion Plant in advance of the closure.

re proper flow and storage of stormwater.

vailable.

nty's Economic Development Director and is ere are preliminary plans for development in

re as the full length of the US 31 corridor is

ect access and eggress allowed by connection hrysler employee traffic from SR 28, leading

re as the full length of the US 31 corridor is

has been minimized in consideration of overand maintenance costs. The posisiton of ion of large equipement being negotiated to

has been minimized in consideration of overand maintenance costs. The posisiton of ion of large equipement being negotiated to

#	Commentator	Comment FromTranscript	Response
71	Matt Cline, Total Seed Production	There is a need for a fire hyrant on the west side of US 31 as we now have to fill behind Chrysler on the east side.	The construction of a utility conduit under US 31 and S
72	Lisa Henderson, Henderson Farm Service	We need engineers to plan for the size of farm equipment.	See Response #4.
73	Jaron Staffor, Stafford Farms	Our equpment is 20 feet wide and I understand the bridge over US 31 will be only 36 feet wide. I believe the bridge should be 60 feet wide.	See Response #4.
74	Kala Nicholson-Cline, USDA Farm service agency	I have equipment 26 feet wide and understand the SR 28 bridge will be only 36' wide. A 26-foot piece of equipment and a 9' 6" fire truck would have to dodge each other. There is a need for a berm before the overpass to allow farm machinery to pull over.	sized agricultural equipement, emergency vehicles, ar
75	La Vella Bills	The interchange at SR 38 works well, why not do that design?	See Response #9.
76	La Vella Bills	The entrance at Chrysler works well, why change?	A major benefit of the Preferred Alternaative is the direct to the east roundabout, which removes much of the Chry to travel time savings and fewer vehicular conflicts. Tij roundabouts. Traffic signals very close to roundabouts ca
77	Thomas Dickey JD, on behalf of Orville R. Wilson Family Limited Partnership	The design is burdensome and takes too much land and severly limits the potential for the land in the southwest quadrant.	Each interchange configuation considered had right- regardless of intersection choice. The proposed interchan value. The presence of the cemetery in the southwest qua design there.
78	Thomas Dickey JD, on behalf of Orville R. Wilson Family Limited Partnership	The cul-de-sac into the Wilson property creats a notch of land not suitable for commercial development.	The project team has developed the location of the acc quadrant to minimize impact and severing the parcel im- parcel for economic development.
79	Thomas Dickey JD, on behalf of Orville R. Wilson Family Limited Partnership	the wilson property	With the interchange configuration comprised of a direct the current plan minimizes confusion to drivers going to also provides more capacity and efficiency of such travele
80	Sandra Hickey, Total Seed Production	I have equipment 26 feet wide and understand the SR 28 bridge will be only 36' wide. A 26-foot piece of equipment and a 9' 6" fire truck would have to dodge each other. There is a need for a berm before the overpass to allow farm machinery to pull over.	sized agricultural equipement, emergency vehicles, an
81	Sandra Hickey, Total Seed Production	Please keep Division Road open across US 31.	INDOT is planning to eliminate this signal in the future converted to limited access freeway.
82	Aaron Conaway, Toal Seed Production	I have equipment 26 feet wide and understand the SR 28 bridge will be only 36' wide. A 26-foot piece of equipment and a 9' 6" fire truck would have to dodge each other. There is a need for a berm before the overpass to allow farm machinery to pull over.	
83	Charee Condict, DDS, MSD	I have equipment 26 feet wide and understand the SR 28 bridge will be only 36' wide. A 26-foot piece of equipment and a 9' 6" fire truck would have to dodge each other. There is a need for a berm before the overpass to allow farm machinery to pull over.	Saa Paspansa #80

I SR 28, a project that is being coordinated rchange project, will allow the Tipton Water to the west side of US 31. The utility will

has been minimized in consideration of overand maintenance costs. The posisiton of tion of large equipement being negotiated to

ect access and eggress allowed by connection rrysler employee traffic from SR 28, leading Tipton County officials endorsed the use of can impact the operations.

ht-of-way requirements that were similar ange was selected to provide the best overall quadrant and maintaining access to it guided

access road and cul-de-sac in the southwest into two small sections to allow the largest

ect and loop ramp in the northwest quadrant, to and from US 31 off SR 28. This option elers.

has been minimized in consideration of overand maintenance costs. The posisiton of tion of large equipement being negotiated to

re as the full length of the US 31 corridor is

7. Public Hearing Certification

manana bopartmont of transportation	Indiana	Department	of Trans	portation
-------------------------------------	---------	------------	----------	-----------

County Tipton

Route US 31 @ SR 28

Des. No. 1382317

#### FHWA-Indiana Environmental Document CATEGORICAL EXCLUSION / ENVIRONMENTAL ASSESSMENT FORM GENERAL PROJECT INFORMATION

Road No./County:	US 31 @ SR 28 in Tipton County
<b>Designation Numbers:</b>	1382317
Project Description/Termini:	A full access-control interchange at US 31 and SR 28 in Tipton County will replace the signalized intersection four miles west of the City of Tipton. See Appendix B for location map and other descriptive graphics.

After completing this form, I conclude that this project qualifies for the following type of Categorical Exclusion (FHWA must review/approve if Level 4 CE):

	<b>Categorical Exclusion, Level 2</b> – The proposed action meets the criteria for Categorical Exclusion Manual Level 2 - table 1, CE Level Thresholds. Required Signatories: ESM (Environmental Scoping Manager)
x	Categorical Exclusion, Level 3 – The proposed action meets the criteria for Categorical Exclusion Manual Level 3 - table 1, CE Level Thresholds. Required Signatories: ESM, ES (Environmental Services Division (Appendix A)
1	Categorical Exclusion, Level 4 – The proposed action meets the criteria for Categorical Exclusion Manual Level 4 - table 1, CE Level Thresholds. Required Signatories: ESM, ES, FHWA
	Environmental Assessment (EA) – EAs require a separate FONSI. Additional research and documentation is necessary to determine the effects on the environment. Required Signatories: ES, FHWA

Note: For documents prepared by or for Environmental Services Division, it is not necessary for the ESM of the district in which the project is located to release for public involvement or sign for approval.

#### Approval

-	ESM Signature	Date	ES Signature	Date	
		FHWA Signature	Date	-	
	Release for Public Involvemer	it			
			PAC	1/21/2015	
	ESM Initials	Date	ES Initials	Date	
RC	3-9-15 Certification of Public Involve	ementOffice of Public In	Volvement Date	3-9-15	
	Note: Do not approve until after Se				i.
	INDOT ES/District Env. Reviewer Signature:		Date:		
	Name and Organization of CE/EA Prep	arer:Ted Stone, Corradino, LL	c		
Th	nis is page 1 of 27 Project name:	_US 31 @ SR 28 New I	nterchange	Date: January 20	, 2015

Form Version: June 2013 Attachment 2

# Appendix D Section 106 Materials and Tucker Cemetery Development Plan

Part 800.11 Documentation, inclusive of

- FHWA Area of Potential Effect, Eligibility Determination, Effect Findings
- A. Project Maps
- B. Design Plans
- C. Photographs
- D. Individuals/Agencies/Organizations Invited to be Section 106 Consulting Parties
- E. Correspondence from Consulting Parties
  - i. October 21, 2014, Letter from Indiana Department of Natural Resources, Division of Historic Preservation & Archaeology concurring with APE and HPR
  - ii. November 12, 2014, Letter from Indiana Department of Natural Resources, Division of Historic Preservation & Archaeology concurring with conclusions of the Archaeological Records Check and Phase Ia Field Reconnaissance Report
  - iii. October 16, 2014 letter from Indiana Landmarks
  - iv. Emails related to preservation of local signs
  - v. December 1, 2014 emails related to Adverse Effect finding
  - vi. December 23, 2014 letter from Advisory Council on Historic Preservation
  - vii. Publishers Affidavit
- F. Historic Properties Report and Archaeological Report Relevant Pages
- G. Final MOA

Tucker Cemetery Development Plan SHPO Tucker Cemetery Development Plan Acceptance

#### FEDERAL HIGHWAY ADMINISTRATION'S SECTION 4(F) COMPLIANCE REQUIREMENTS (for historic properties) AND SECTION 106 FINDINGS AND DETERMINATIONS AREA OF POTENTIAL EFFECT ELIGIBILITY DETERMINATIONS EFFECT FINDING New US 31 Interchange at SR 28, Tipton County, Indiana DES. NO.: 1382317

#### AREA OF POTENTIAL EFFECT (Pursuant to 36 CFR Section 800.4(a)(1))

The scope of the project is such that the potential for visual impacts is somewhat significant. As project design is at a preliminary stage, a relatively wide APE has been drawn for this project, extending approximately 0.85 miles in all directions from the intersection, in order to properly take into account any potential design changes that may occur in the future (see APE maps in Appendix A: 4-5). The archaeological APE includes 64 ac (25.9 ha) in order to accommodate any future changes in project design (see archaeological APE map in Appendix B: 6).

#### ELIGIBILITY DETERMINATIONS (Pursuant to 36 CFR 800.4(c)(2))

There are no historic properties listed in the National Register of Historic Places (NRHP) within the project area. The project area contains archaeological site 12-Ti-254 which is recommended potentially eligible for the NRHP under Criterion D.

#### 12-Ti-254

Based upon the well-defined temporal parameters of the recovered materials and the artifact types and quantity, site 12Ti254 appears to represent a short-term domestic occupation at the time the Big Miami Reserve was opened for settlement in the mid-nineteenth century and abandoned by the 1870s. While still unclear, this occupation (be it landowner, squatter or tenant) may represent one of the first homesteads, in one of the last areas of Indiana opened for non-tribal settlement. While integrity is a concern due to previous agricultural disturbance, the potential for sub-plow features associated with this short-term residence may still remain, thus offering the possibility for important regional information (under Criterion D of the NRHP) related with the period of Miami removal and subsequent American settlement.

#### **EFFECT FINDING**

Archaeological site 12-Ti-254: Adverse Effect

FHWA has determined an "Adverse Effect" finding is appropriate for this undertaking. FHWA respectfully requests the Indiana State Historic Preservation Officer provide written concurrence with the Section 106 determination of effect.

### SECTION 4(F) COMPLIANCE REQUIREMENTS (for historic properties)

Mitigation for impacts on archaeological site 12-Ti-254 does not require preservation-in-place, therefore it is not a Section 4(f) resource. This undertaking will not convert a section 4(f) resource to a transportation use the FHWA has determined the appropriate Section 106 finding is "Adverse Effect" FHWA respectfully requests the Indiana State Historic Preservation Officer provide written concurrence with the determination that the archaeological site does not warrant preservation-in-place.

Richard Marquis

Division Administrator FHWA-IN Division

ovember 21, 2014

Approved Date

#### FEDERAL HIGHWAY ADMINISTRATION DOCUMENTATION OF SECTION 106 FINDING OF ADVERSE EFFECT SUBMITTED TO THE STATE HISTORIC PRESERVATION OFFICER PURSUANT TO 36 CFR Section 800.6(a)(3) New US 31 Interchange at SR 28 Jefferson and Cicero Townships, Tipton County, Indiana DES. NO.:1382317

#### **1. DESCRIPTION OF THE UNDERTAKING**

The Indiana Department of Transportation (INDOT) plans to undertake the above referenced interchange construction project located on US 31 at SR 28, in Jefferson and Cicero Townships of Tipton County, Indiana (see project location maps in Appendix A: 1-2). The purpose of the project is to accommodate the anticipated increase in commuter and truck traffic along the US 31 corridor, especially with the establishment of the future Chrysler Tipton Transmission Plant in the former Getrag facility at the northeast corner of US 31 and SR 28 intersection, while advancing ongoing efforts to remove stoplights on the highway between Indianapolis and South Bend. Specifically, the proposed project will include a bridge to carry SR 28 over US 31, on- and off-ramps, road widening, turn lanes, added travel lanes on SR 28 and an access road/parking area to Tucker Cemetery (see project design plans in Appendix B: 1-2). The proposed project includes approximately 48.6ac (19.6 ha) of new-permanent, temporary and existing right-of-way (r/w). Due to the size and scope of the proposed project, a number of commercial and residential re-locations are also planned as part of this project. The land use in the vicinity of the project consists primarily of rural agricultural fields with a number of commercial, light industrial and residential properties (see photographs in Appendix C: 1-30). The federal involvement in the project is funding received from the Federal Highway Administration (FHWA).

The section of US 31 within the project area has a functional classification as a Principal Arterial and is part of the National Highway System. SR 28 has a functional classification as a Principal Arterial to the east of US 31 and a Minor Arterial to the west of US 31. SR 28 has recently been added to the National Highway System as MAP-21 Principal Arterial. The existing intersection of US 31 and SR 28 is signalized. Posted speed limits are 60 mph along US 31 and 55 mph along SR 28.

In the vicinity of the project area US 31 is a four-lane divided highway with 12' wide travel lanes and 4' and 10' wide paved shoulders separated by a 50' grass depressed median. Side slopes along US 31 are 2:1 or flatter. US 31 vertical alignment is generally level with independent profiles between northbound and southbound lanes. Partial access control right-of-way exists along both sides of US 31.

SR 28 west of US 31 is a two-lane highway with 11' wide travel lanes and 4' paved shoulders. SR 28 east of US 31 is a three-lane highway, narrowing to a two-lane highway east of CR 560 east, approximately 0.5 mile east of US 31. The three-lane section of SR 28 consists of two 12' wide travel lanes, a 14' wide left turn lane, and 8' wide paved shoulders. The two-lane section consists of 11' wide travel lanes and 4' paved shoulders.

A pair of mainline bridge structures carry US 31 over Dixon Creek, approximately 0.25 miles south of SR 28. The northbound Bridge #031-80-03569ANBL (NBI #9710) and southbound Bridge #031-80-03569JASB (NBI #9720) were built under separate contracts in 1951 and 1959 respectively. Both structures were rehabilitated with a deck overlay in 1993. They were both determined ineligible for inclusion in the NRHP during the survey undertaken for

the Indiana Historic Bridge Inventory (2009). The Bridge #028-80-06751 (NBI #7690) carrying SR 28 over Dixon Creek was constructed in 1984 and is not included Indiana Historic Bridge Inventory (2009).

The Chrysler Corporation Transmission Plant, located in the northeast quadrant of the intersection, is a significant economic development project in central Indiana. The plant, which is scheduled to go into full production by the end of 2014, is in the process of hiring around 1000 employees. It is expected to increase truck traffic along US 31 and SR 28 because production supplies manufactured in Kokomo will be trucked to the plant and all finished product will be trucked from the plant to Toledo, Ohio.

The primary need for this project is demonstrated in how a signalized, at grade intersection negatively affects the safety and mobility of US 31 as a high-speed commerce corridor between Indianapolis and South Bend. The general purpose of the project is to accommodate the anticipated increase in commuter and truck traffic along the corridor while advancing ongoing efforts to remove stoplights on the highway between Indianapolis and South Bend. More specifically, the main purpose of this project is to remove the traffic signal at the intersection of US 31 and SR 28 and replace it with grade-separated interchange to improve safety, reduce travel times, and promote economic development around the interchange area. The project will involve acquisition of r/w including several potential re-locations (see project design plans in Appendix B: 1)

Currently, the Tucker Cemetery in the southwest quadrant of the interchange has access to US 31via an easement through the commercial property (Flamingo Motel) to the north. The project will impact this access by acquiring limited access right-of-way and the taking of the easement. To mitigate the access, a local service road with a cul-de-sac and drive will be constructed along the north side of the cemetery. The local service road will also serve the property west and north of the cemetery and will access SR 28 near the west end of the project. In order to provide an acceleration lane for the northwest loop along southbound US 31in front of the cemetery, the existing side ditch will be enclosed with a 36" pipe, backfilled with earth and re-graded. An existing AT&T fiber optic line exists within the US 31 r/w and is planned to remain in place. No permanent or temporary r/w is planned to be taken from the cemetery (see project location maps in Appendix A: 3).

#### 2. EFFORTS TO IDENTIFY HISTORIC PROPERTIES

The Area of Potential Effect (APE) is defined as the "geographic area or areas within which an undertaking may directly or indirectly cause alterations in the character or use of historic properties. The APE is influenced by the scale and nature of an undertaking..." (36 CFR 800.9 (a). The scope of the project is such that the potential for visual impacts is somewhat significant. As project design is at a preliminary stage, a relatively wide APE has been drawn for this project, extending approximately 0.85 miles in all directions from the intersection, in order to properly take into account any potential design changes that may occur in the future (see APE maps in Appendix A: 4-5). The archaeological APE includes 64 ac (25.9 ha) in order to accommodate any future changes in project design (see archaeological APE map in Appendix B: 6).

Identification of both above-ground and archaeological resources was undertaken as part of the Section 106 review for this project in consultation with the Indiana SHPO and other individuals and organizations invited to be consulting parties and participate in the development of this project via the web-based Indiana Section 106 Consultation and Portal Enterprise (IN-SCOPE) on September 22, 2014 and Early Coordination Letter (ECL) (see consulting parties list in Appendix D: 1-2 and correspondence from consulting parties in Appendix E:1-3 ).

#### **Above-Ground Resources**

A professional historian from INDOT, meeting the Secretary of the Interior's Professional Qualifications in Architectural History, was engaged to identify and evaluate all above-ground resources within the APE of the proposed project to see if they were of a minimum age, i.e., at least 50 years, and retained sufficient integrity to warrant a rating "Contributing" or higher in the Indiana Historic Sites and Structures Inventory (IHSSI) system.

All properties located within the APE of the project were individually evaluated to determine whether they were or would be of a minimum age, i.e., at least fifty years at the time of project letting in 2015, and retained sufficient integrity to be eligible for listing in the National Register of Historic Places (NRHP). A Historic Property Report (HPR) (Kumar 09/09/2014) documenting the identification and evaluation efforts for properties included in the APE for the project was prepared (see relevant pages of the HPR in Appendix F: 1-3).

The HPR concluded that the APE of the proposed project does not include any properties currently listed in the National Register of Historic Places (NRHP) or the Indiana Register of Historic Sites and Structures (IRHSS). It, however, contained 4 properties in Jefferson Township and 2 properties in Cicero Township that were surveyed for the Indiana Historic Sites and Structures Inventory (IHSSI). This survey in Tipton County was completed by Indiana Landmarks in 2008 and the results were published in the *Tipton County Interim Report: Indiana Historic Sites and Structures Inventory* (2010). Five surveyed properties (IHSSI #159-309-15038; IHSSI #159-309-15039; IHSSI #159-309-15040; IHSSI #159-630-20045; IHSSI #159-630-20046) were rated as "Contributing" and one property (IHSSI #159-309-15037) was rated as "Notable" per the IHSSI system. All of these properties were evaluated for NRHP eligibility, but none of them were recommended eligible for inclusion in the NRHP in the HPR (Kumar 09/09/2014).

Also, fieldwork undertaken for this project resulted in the identification of several additional properties within the project's APE that are already/or will be 50 years old at the time of the proposed project letting in 2015. These properties were all photographically documented, but none of them were found to retain sufficient integrity to warrant at least a "Contributing" rating in the IHSSI rating system. They were, therefore, not evaluated further in the HPR (see photographs in Appendix C: 13-30).

In other words, there were no NRHP listed or eligible above-ground resources located within the APE of this proposed project (see conclusions of the HPR in Appendix F: 3). In a letter dated October 21, 2014, the Indiana State Historic Preservation Office (SHPO) concurred with the conclusions of the HPR stating that: "based on the information and analysis contained in the historic properties report, we agree that there are no above ground properties within the APE that are likely to be eligible for inclusion in the National Register of Historic Places" (see HPR - SHPO letter in Appendix E: 4-5). However, a request was made concerning two signs associated with the "commercial establishment in the southeast quadrant of US 31 and SR 28 intersection" (Sherrill"s Restaurant), stating:

Even though it may not be possible for the signs to qualify for inclusion in the National Register, we think they still have noteworthy cultural significance in Indiana. We would ask, therefore, that if the owners do not intend to remove and preserve the signs, INDOT make a good faith effort to find an organization or institution that would accept and display them (see HPR – SHPO letter in Appendix E: 4).

INDOT has contacted the owners of the two signs by telephone to determine their intentions with regard to possession and future use of the signage. Ms. Asher stated that she did not expect to retain either sign and expressed an interest in possibly donating the signage to a non-profit group or institution, if one could be found

(see email in Appendix E: 6). INDOT has not received a response from Ms. Neff, but will continue to try and make contact concerning this issue. If it is found that Ms. Neff is amenable to donating the signs, INDOT will attempt to find a non-profit organization or institution willing to accept the signage with the aim of continued public access to for these local landmarks.

#### Archaeological Resources

An Archaeological Records Check and Phase Ia Field Reconnaissance Report (Laswell et al. 11/5/2014) was prepared for this project and was submitted to the Indiana SHPO for review and approval on November 5, 2014 (see relevant pages of the archaeological report in Appendix F: 4-5). The archaeological reconnaissance identified the presence of eight archaeological sites (12Ti249-256) and assessed two previously recorded sites (12Ti163 and 12Ti164) within or adjacent to the proposed project limits. Based upon historic documentation and the results of the Phase Ia field reconnaissance, site 12Ti254 was determined to be potentially eligible under Criterion D of the National Register of Historic Places (NRHP). If site 12Ti254 cannot be avoided by the proposed project, then Phase Il testing is recommended in order to assess the significance and integrity of the archaeological deposits. All remaining archaeological sites were found to be ineligible for the NRHP and no further work is recommended (see relevant pages of the archaeological report in Appendix D: 4-5). In a letter dated November 12, 2014, the Indiana SHPO concurred with the conclusions of the archaeological reconnaissance report, requiring avoidance or additional work on the site (see archaeological SHPO letter in Appendix E: 7-8). Due to the tight project schedule, INDOT plans on assuming that the project will have an "adverse effect" on the potentially eligible site of 12Ti254 and proposes to write a Memorandum of Agreement (MOA) that will stipulate that archaeological work remaining to be done on this site. This will allow INDOT to move forward with Section 106 with Categorical Exclusion (CE) commitments and MOA stipulations to conduct all necessary archaeological work (Phase II testing up to Phase III data recovery [mitigation]) before construction in 2015 (see INDOT to FHWA/SHPO email dated 10/20/2014 in Appendix E: 9-11). In addition, due to the elimination of access along US 31, a total-take of an approximate 10 acre parcel was determined necessary after the current reconnaissance was complete. As a result, a stipulation requiring the competition of a Phase Ia survey of this parcel prior to construction will be added as part of the MOA (see archaeological survey map in Appendix A: 6; and INDOT to FHWA email dated 10/20/2014 in Appendix E: 9-11).

#### **3. DESCRIBE AFFECTED HISTORIC PROPERTIES**

Site 12Ti254 consists of a historic scatter, possibly associated with a mid-nineteenth century house and an unidentified prehistoric lithic scatter, situated in a planted agricultural field and residential lawn. The site was identified through pedestrian survey of a well-weathered cornfield offering 95 percent visibility and systematic shovel testing at 5 m (16 ft) intervals. A total of 37 positive shovel probes were excavated across the front lawn of an extant house. Generally, a plowzone was sporadically encountered, but was difficult to discern at times. A typical profile consisted of a very dark grayish brown silt loam plowzone, over a yellowish brown clay loam subsoil. This profile was fairly consistent across the site. Structural materials including brick, window glass and square cut nails, as well as a variety of ceramics were recovered during the course of the survey. However, all of these materials were limited in quantity and highly fragmented. The site is situated on a level rise, sloping to the north (cornfield). Surface material was recovered approximately 25 m north from the edge of the yard into the field. Disturbance from the house was noted in areas directly around the house and in the backyard. The property was bought sometime in the 1960s or 1970s as part of a larger 3 acre lot. Since that time, the property was subdivided into three 1 acre parcels in the 1990s when the house adjacent to the site was built. Prior to the purchase of the property, this area was most likely cultivated. The total number of artifacts recovered were limited (n= 145), but

were temporally well defined with a ceramic mean date of 1855. Ceramics included redware, salt-glazed stoneware, transfer-prints and hand-painted whiteware. Comparatively, little container glass was encountered, besides one bottle and four small curved fragments, which may or may not represent containers.

Based upon the well-defined temporal parameters of the recovered materials and the artifact types and quantity, site 12Ti254 appears to represent a short-term domestic occupation at the time the Big Miami Reserve was opened for settlement in the mid-nineteenth century and abandoned by the 1870s. While still unclear, this occupation (be it landowner, squatter or tenant) may represent one of the first homesteads, in one of the last areas of Indiana opened for non-tribal settlement. While integrity is a concern due to previous agricultural disturbance, the potential for sub-plow features associated with this short-term residence may still remain, thus offering the possibility for important regional information (under Criterion D of the NRHP) related with the period of Miami removal and subsequent American settlement.

#### 4. DESCRIBE THE UNDERTAKING'S EFFECTS ON HISTORIC PROPERTIES

The proposed construction activities have the potential to impact sub-plowzone deposits (if present) within portions of the currently defined 12Ti254 site boundary. The project limits include nearly the entire 12Ti254 site boundary, which will be utilized for the construction of an off-ramp/exist lane for US 31. In addition, the 3 acre residential parcel of which this site is a part will be acquired as a total-take due to the removal of property access. Based upon the Phase la survey, the site measures approximately 1,740 m<sup>2</sup> (18,730 ft<sup>2</sup>), 1,315 m<sup>2</sup> (14,154 ft<sup>2</sup>) of which is within the proposed construction limits. The remaining 425 m<sup>2</sup> (4,575 ft<sup>2</sup>) of the site is outside the project limits but remains part of the property acquisition. Since portions of the site both within the proposed project limits and property acquisition cannot be avoided, Phase II testing is recommended to determine if the site is eligible for the NRHP. Therefore, all portions of the site (both within the property acquisition area and the construction limits) identified during the Phase la field reconnaissance will be subject to Phase II testing and Phase III data recovery (if required) will be stipulated in a MOA and coordinated with SHPO. SHPO has concurred with this eligibility determination through the MOA process. If Phase II testing determines the site is eligible to the NRHP, Phase III data recovery will immediately commence to mitigate project impacts as stipulated by the MOA (see Draft MOA in Appendix G).

# 5. EXPLAIN APPLICATION OF CRITERIA OF ADVERSE EFFECT -- INCLUDE CONDITIONS OR FUTURE ACTIONS TO AVOID, MINIMIZE OR MITIGATE ADVERSE EFFECTS

As described in 36 CFR 800.5(1), the criteria of adverse effect has been applied to this undertaking. An adverse effect is found when an undertaking may alter, directly or indirectly, any of the characteristics of a historic property that qualify that property for inclusion in the NRHP in a manner that would diminish the integrity of the property's location, design, setting, materials, workmanship, feeling, or association. Upon considering the criteria of adverse effect, INDOT, on behalf of the FHWA and in consultation with DHPA, has concluded that this undertaking will result in an Adverse Effect.

The following specific examples of adverse effects as listed in 800.5(a)(2) have been applied to this undertaking: • Physical destruction of or damage to all or part of the property;

• Alteration of a property, including restoration, rehabilitation, repair, maintenance, stabilization, hazardous material remediation, and provision of handicapped access, that is not consistent with the Secretary's standards for the treatment of historic properties (36 CFR Part 68) and applicable guidelines;

Removal of the property from its historic location;

• Change of the character of the property's use or of physical features within the property's setting that contribute to its historic significance; and

• Transfer, lease, or sale of a property out of Federal ownership or control without adequate and legally enforceable restrictions or conditions to ensure long-term preservation of the property's historic significance.

Site 12Ti254 is considered potentially eligible for listing on the NRHP under Criterion D. The portion of the site within the project's right-of-way cannot be avoided and will be destroyed by the undertaking. In addition, the portion of the site outside the project limits will be acquired as a property acquisition, which will eventually be sold and transferred from the State of Indiana ownership. As a result, the entire site is subject to Phase II testing in order to determine eligibility for inclusion in the NRHP. Additional investigations will be stipulated in a MOA and coordinated with SHPO.

Therefore, due to the impacts to the possibly NRHP-eligible archaeological site 12Ti254, the finding for this undertaking is Adverse Effect. As the site does not require preservation in place, the mitigation for impacts to the site will be Phase III data recovery, if warranted.

#### 6. SUMMARY OF CONSULTING PARTIES AND PUBLIC VIEWS

On September 19, 2014, the following parties were sent an ECL (see ECL in Appendix E: 1-3) and invited to be Section 106 consulting parties and to aid in the identification of historic properties (see list of consulting parties in Appendix D: 1):

- •Indiana SHPO
- •Indiana Landmarks (Central Regional Office)
- •Tipton County Historical Society
- •Tipton County Commissioners

As previously noted, in a letter dated October 21, 2014, the SHPO approved of the HPR prepared by Kumar (9/9/2014) stating: *"we agree that there are no aboveground properties within the APE that are likely to be eligible for inclusion in the National Register of Historic Places."* In addition, SHPO suggested no additional consulting parities beyond those already invited. With regard to the signage of Sherrill's Restaurant and SHPO's request for retention of the signs by an interested organization/institution, every effort will be made by INDOT to secure such accommodations with a non-profit organization/institution in the event that both current owners no longer wish to retain the signage (see HPR – SHPO Letter in Appendix E: 4-5; and email in Appendix E: 6).

In a letter dated November 12, 2014 SHPO approved of the results of the Phase Ia reconnaissance (Laswell et al. 11/5/2014) offering, "we agree with the recommendations of the archaeologist that archaeological site 12-Ti-254 is potentially eligible for inclusion in the National Register of Historic Places and should be avoided by all project activities or subjected to archaeological testing" (see archaeological SHPO Letter in Appendix E: 7-8).

In a letter dated December 18, 2014 SHPO concurred with the Finding of Adverse Effect and the Draft MOA (see SHPO Letter in Appendix E: 24-25). The letter also reiterated that if neither owner of the two signs for Sherrill's Restaurant wish to retain the signs that INDOT will attempt to find a willing organization or institution to accept and display the signage on a permanent basis.

The Tipton County Historical Society responded to the ECL inquiring about potential impacts to Tucker Cemetery and the Flamingo Motel in an email to Regan-Dinius Jeannie of the Indiana Division of Historic Preservation and Archaeology. The email was forwarded to INDOT, CRO who then responded to Ms. Gae Matchette on October 1, 2014 stating:

With regards to your specific question regarding impacts, it is true that the adjacent Flamingo Motel will be acquired in order to construct the interchange. However, it is our understanding that as currently planned, the project will completely avoid the Tucker Cemetery property. In other words, although the newly designed interchange will be located immediately adjacent to the cemetery, construction activities undertaken for the project will not have any direct physical impacts to this property (see correspondence from consulting parties in Appendix E: 12-13).

Ms. Matchette responded on October 7, 2014 stating that the Tipton County Historical Society was "satisfied that the Tucker Cemetery will remain untouched by this project" (see correspondence from consulting parties in Appendix E: 12).

A second response was also received on December 24, 2014 from the Tipton County Historical Society expressing interest in the possible donation of the signage from Sherrill's restaurant for preservation and display in the Tipton County Heritage Center. However, it appears that one of the two signs (along SR 28) was recently struck by a semi-truck and is now destroyed. No response from Ms. Neff regarding the second sign (along US 31) has been received, but INDOT-CRO will continue to try and make contact and determine if she wishes to retain the sign (see correspondence from consulting parties in Appendix E: 17-21). In the same letter, the Historical Society also requested that anything of historical significance recovered from site 12Ti254 be donated and displayed at the Tipton County Heritage Center, once fieldwork is complete. INDOT-CRO responded in an email on December 29, 2014 stating that the donation or loan of artifacts will need to be arranged through Ball State University once fieldwork, analysis and curation of the materials is complete (see correspondence from consulting parties in Appendix E: 22-23).

Indiana Landmarks Central Regional Office responded with a number of questions and comments in a letter dated October 16, 2014 (see correspondence from consulting parties in Appendix E: 14). These questions/comments included:

• Is the Flamingo Motel only being re-located to construct a new access road for the Tucker Cemetery and how do the proposed plans minimize effects on these properties?

• The proposed grade-separated interchange could potentially significantly visually impact Tucker Cemetery. As such, how will the proposed construction minimize non-physical impacts to the cemetery?

•With regard to overall visual impacts to the area, generally, what is the height of the proposed grade-separation throughout the proposed project corridor?

INDOT responded via email on November 20, 2014 (see correspondence from consulting parties in Appendix E: 15-16) stating:

This portion of US 31 is proposed to become a limited access highway, which removes all current access drives along US 31 for both residential and commercial properties. In addition, a significant portion of the Flamingo Motel property would be utilized for the construction of an acceleration lane for the northwest loop of the interchange. As a result, the motel property would be acquired regardless of the proposed construction activies associated with access drives to Tucker Cemetery. With respect to visual impacts to the surrounding area as a result of the overall grade change, given the scope of the proposed project, substantial visual impacts cannot be avoided. However, in the absence of above-ground historic properties identified within the APE (with the potential exception of archaeological site 12Ti254 where visually effects are not an issue), the opportunity for addressing this concern may best be sought through the Public Hearing process.

Due to a Finding of Adverse Effect, FHWA forwarded a copy of the Draft MOA and the 800.11 documentation to the Advisory Council on Historic Preservation (ACHP) on December 1, 2014, requesting a 15 day review of the

materials and an invitation to become a consulting party. In a letter dated December 23, 2014 ACHP declined to be included and did not believe that their participation in the consultation to resolve adverse effects was needed (see correspondence from consulting parties in Appendix E: 26-28).

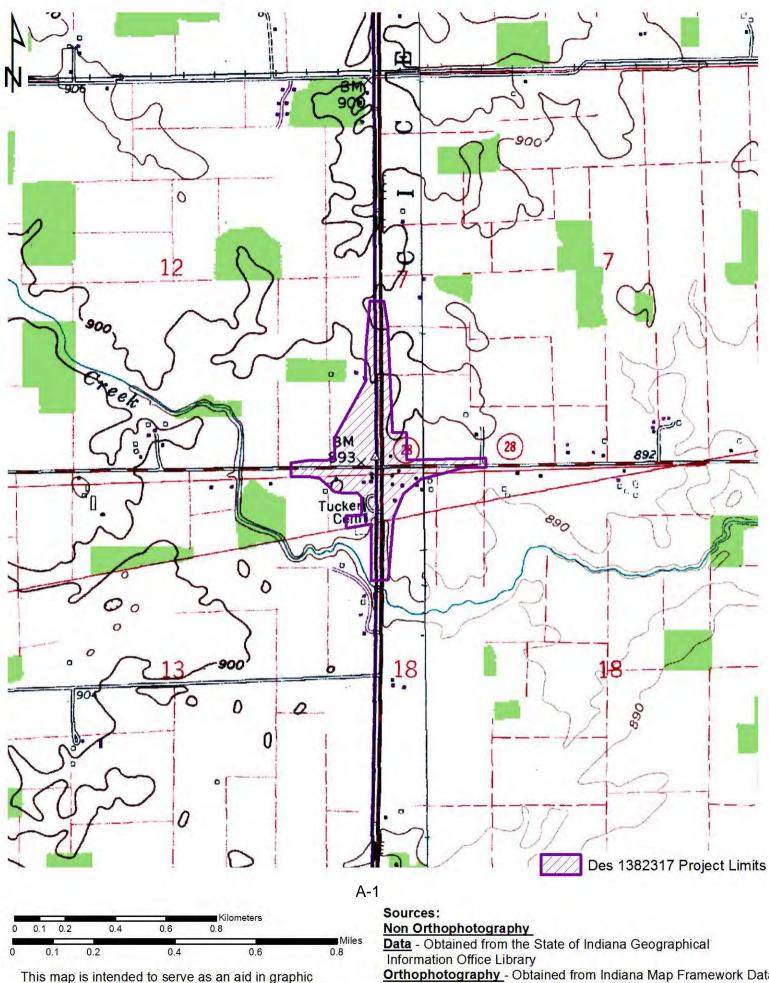
No other consulting parties offered responses or comments. A public notice regarding the APE and Adverse Effect finding was issued for this project in the Tipton Tribune on November 26, 2014 (see correspondence from consulting parties in Appendix E: 29). The issuance of these findings was concurrently sent to the consulting parties at this time and a 30-day comment period was given that ended on December 29, 2014. This document was revised after the public notice in order to reflect the comments received.

#### APPENDIX

- A. Project Maps
- B. Design Plans
- C. Photographs
- D. List of Individuals/Agencies/Organizations Invited to be Section 106 Consulting Parties
- E. Correspondence from Consulting Parties
- F. Historic Property Report and the Archaeological Report Relevant Pages
- G. Final MOA

# **APPENDIX A**

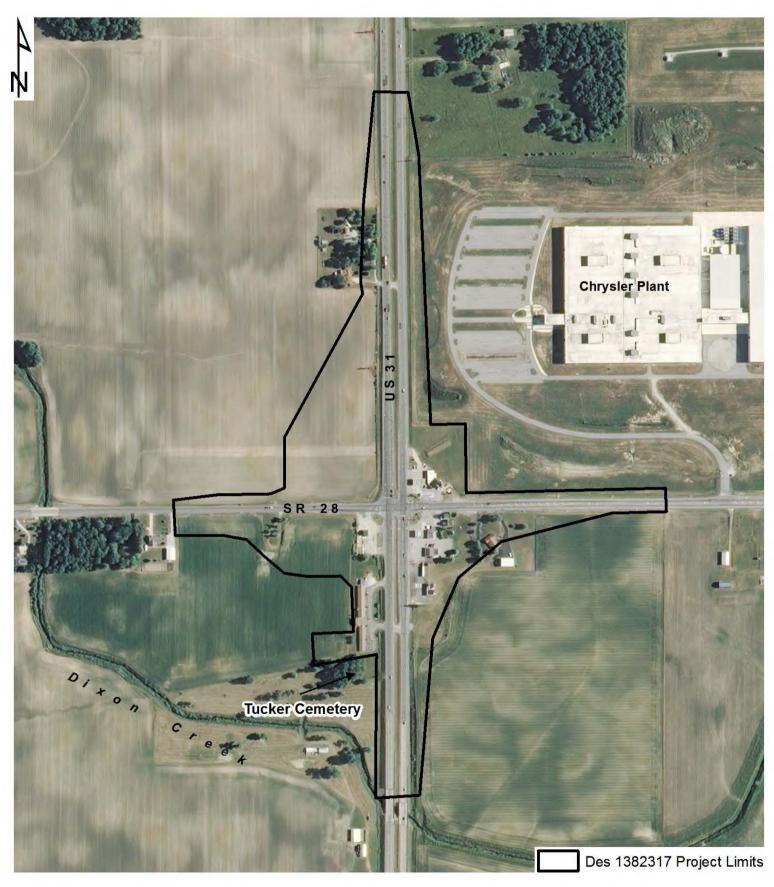
**PROJECT MAPS** 

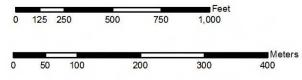


representation only. This information is not warranted for accuracy or other purposes.

Orthophotography - Obtained from Indiana Map Framework Data (www.indianamap.org)

Map Projection: UTM Zone 16 N Map Datum. NAD83



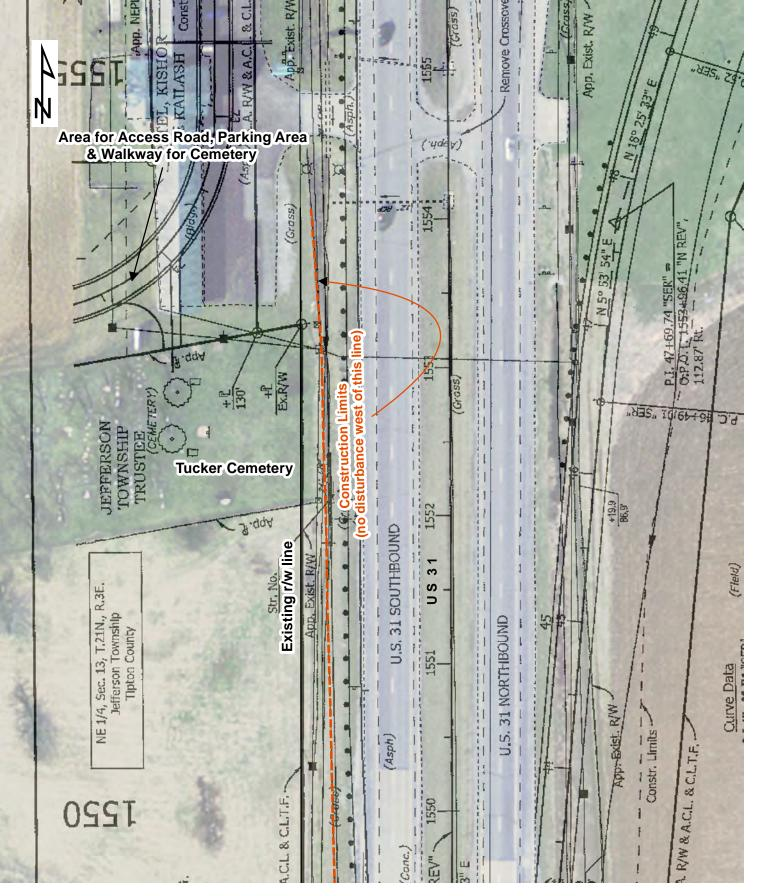


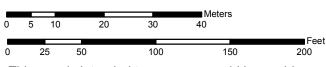
This map is intended to serve as an aid in graphic representation only. This information is not warranted for accuracy or other purposes.

#### A-2

#### Sources: <u>Non Orthophotography</u> <u>Data</u> - Obtained from the State of Indiana Geographical Information Office Library <u>Orthophotography</u> - Obtained from Indiana Map Framework Data (www.indianamap.org)

Map Projection: UTM Zone 16 N Map Datum. NAD83



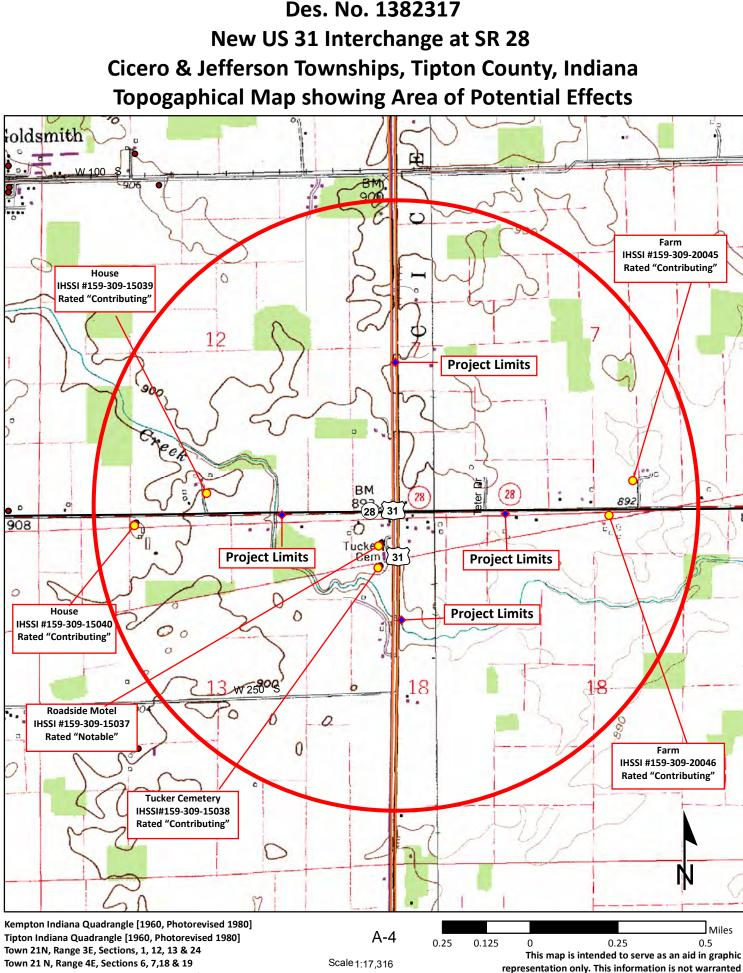


This map is intended to serve as an aid in graphic representation only. This information is not warranted for accuracy or other purposes.

#### A-3

#### Sources: Non Orthophotography

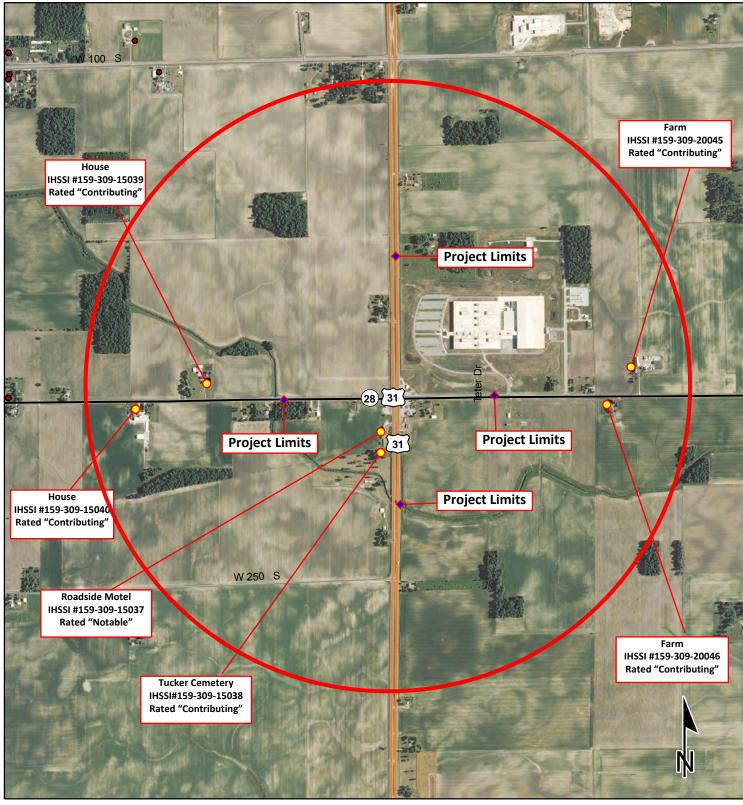
Data - Obtained from the State of Indiana Geographical Information Office Library Orthophotography - Obtained from Indiana Map Framework Data (www.indianamap.org) Map Projection: UTM Zone 16 N Map Datum: NAD83



Source: 7.5 Minute Series U.S.G.S. Topographic Map

for accuracy **D**-**5th**er purposes.

### Des. No. 1382317 New US 31 Interchange at SR 28 Cicero & Jefferson Townships, Tipton County, Indiana Aerial Map showing Area of Potential Effects



Aerial Photograph 2012 Town 21N, Range 3E, Sections, 1, 12, 13 & 24 Town 21 N, Range 4E, Sections 6, 7,18 & 19 Source: 2012 Indiana Orthophotography (IndianaMap Framework Data www.indianamap.org

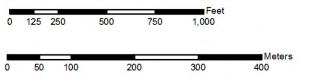
Scale 1:17,316

A-5

0.25

0.125 0 0.25 0.5 This map is intended to serve as an aid in graphic representation only. This information is not warranted for accuracy **D**-**0**ther purposes.





This map is intended to serve as an aid in graphic representation only. This information is not warranted for accuracy or other purposes.

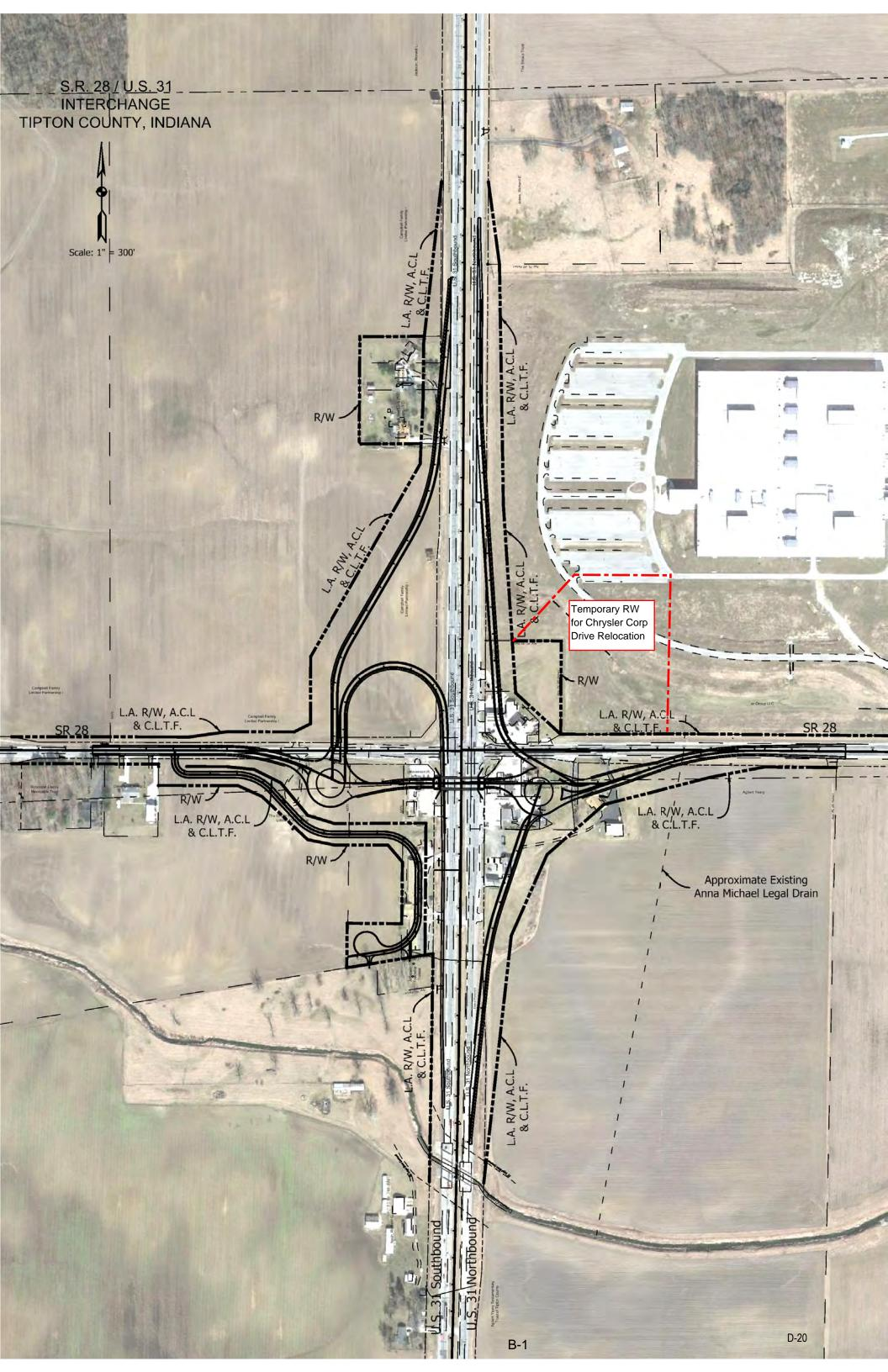
#### A-6

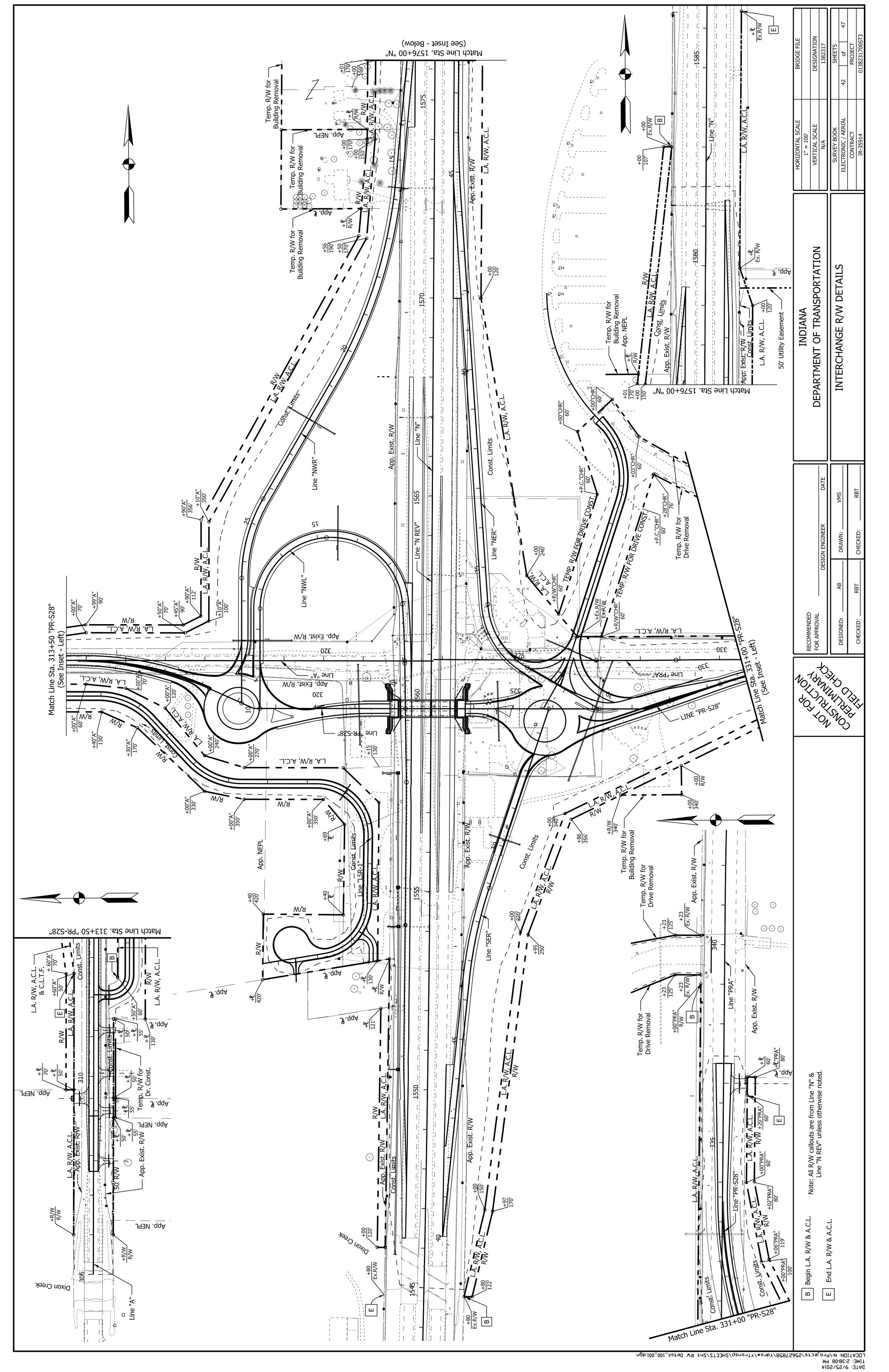
Sources: Non Orthophotography

Data- Obtained from the State of Indiana GeographicalInformation Office LibraryOrthophotography- Obtained from Indiana Map Framework Data(www.indianamap.org)Map Projection:UTM Zone 16 NMap Datum:NAD83

# **APPENDIX B**

**DESIGN PLANS** 

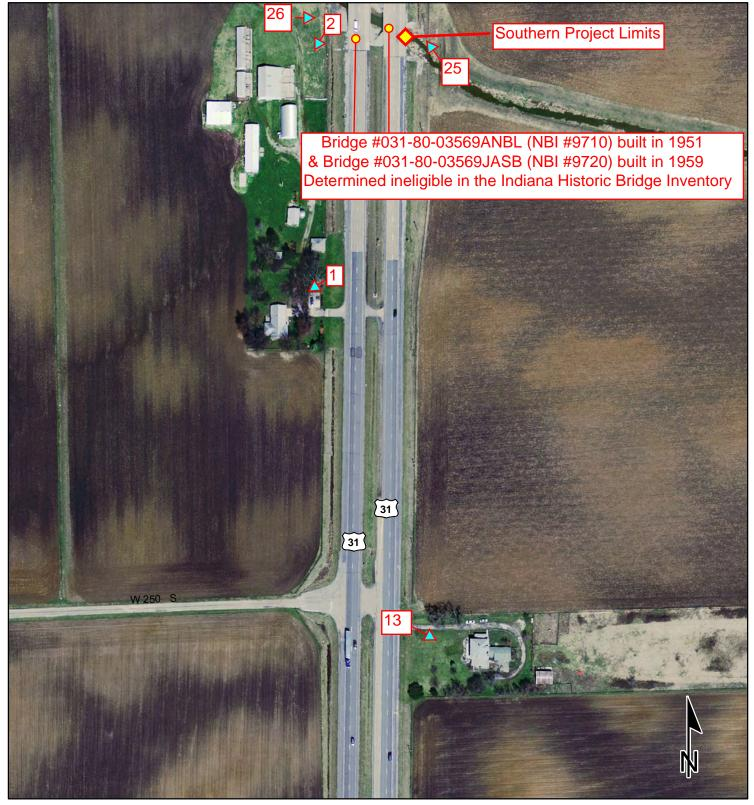




# **APPENDIX C**

**PHOTOGRAPHS** 

### Des. No. 1382317 New US 31 Interchange at SR 28 Cicero & Jefferson Townships, Tipton County, Indiana Aerial Map 1 showing Photo Key



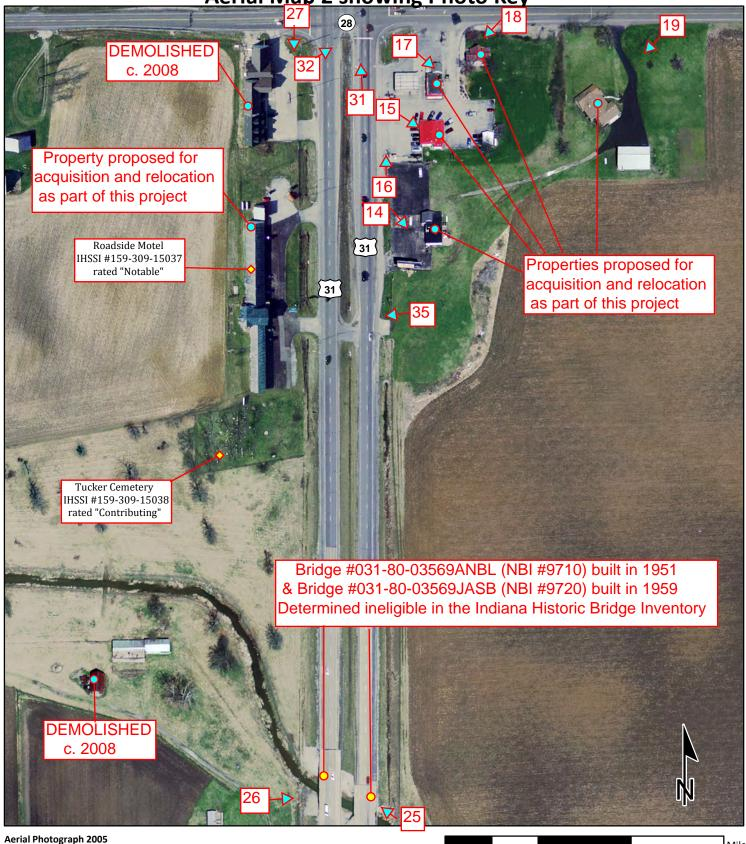
Aerial Photograph 2005 Town 21N, Range 3E, Section 13 Town 21 N, Range 4E, Section 18 Source: 2005 Indiana Orthophotography (IndianaMap Framework Data www.indianamap.org

**C-1** Scale 1:2,291

0.035

Miles 0.0175 0 0.035 0.07 This map is intended to serve as an aid in graphic representation only. This information is not warranted for accuracy D-2ther purposes.

### Des. No. 1382317 New US 31 Interchange at SR 28 Cicero & Jefferson Townships, Tipton County, Indiana Aerial Map 2 showing Photo Key



Aerial Photograph 2005 Town 21N, Range 3E, Section 13 Town 21 N, Range 4E, Section 18 Source: 2005 Indiana Orthophotography (IndianaMap Framework Data www.indianamap.org

C-2 Scale 1:2,291

0.035

Miles 0.0175 0 0.035 0.07 This map is intended to serve as an aid in graphic representation only. This information is not warranted for accuracy D-2ther purposes.

### Des. No. 1382317 New US 31 Interchange at SR 28 Cicero & Jefferson Townships, Tipton County, Indiana Aerial Map 3 showing Photo Key



Aerial Photograph 2005 Town 21N, Range 3E, Section 13 Town 21 N, Range 4E, Section 7 Source: 2005 Indiana Orthophotography (IndianaMap Framework Data www.indianamap.org

C-3 Scale 1:2,291

0.035

Miles 0.0175 0 0.035 0.07 This map is intended to serve as an aid in graphic representation only. This information is not warranted for accuracy D-2ther purposes. Des. No. 1382317 New US 31 Interchange at SR 28 Cicero & Jefferson Townships, Tipton County, Indiana Aerial Map 4 showing Photo Key




Aerial Photograph 2012 Town 21N, Range 3E, Section 13 Town 21 N, Range 4E, Section 7 Source: 2012 Indiana Orthophotography (IndianaMap Framework Data www.indianamap.org

C-4 Scale 1:2,291

0.035

Miles 0.0175 0 0.035 0.07 This map is intended to serve as an aid in graphic representation only. This information is not warranted for accuracy D-20ther purposes. Des. No. 1382317 New US 31 Interchange at SR 28 Cicero & Jefferson Townships, Tipton County, Indiana <u>Aerial Map 5 showing Photo Key</u>



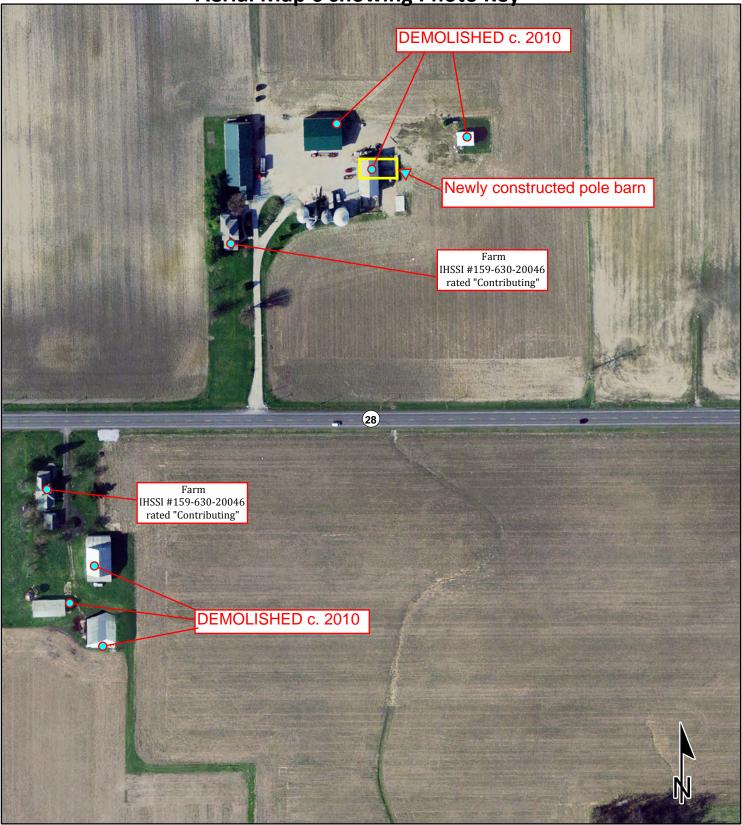
Aerial Photograph 2005 Town 21N, Range 3E, Section 13 Town 21 N, Range 4E, Section 7 Source: 2005 Indiana Orthophotography (IndianaMap Framework Data www.indianamap.org

C-5 Scale 1:2,291

0.035

Miles 0.0175 0 0.035 0.07 This map is intended to serve as an aid in graphic representation only. This information is not warranted for accuracy D-2ther purposes.

## Des. No. 1382317 New US 31 Interchange at SR 28 Cicero & Jefferson Townships, Tipton County, Indiana Aerial Map 6 showing Photo Key



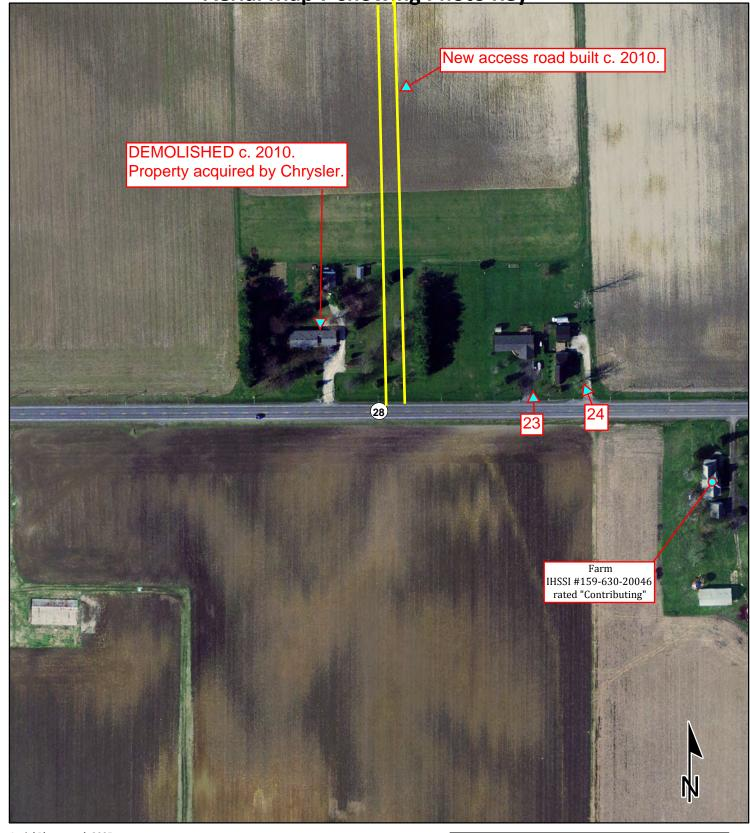
Aerial Photograph 2005 Town 21N, Range 4E, Sections 7 & 18 Source: 2005 Indiana Orthophotography (IndianaMap Framework Data www.indianamap.org

**C-6** Scale 1:2,291

0.035

Miles 0.0175 0 0.035 0.07 This map is intended to serve as an aid in graphic representation only. This information is not warranted for accuracy D-2ther purposes.

## Des. No. 1382317 New US 31 Interchange at SR 28 Cicero & Jefferson Townships, Tipton County, Indiana <u>Aerial Map 7 showing Photo Key</u>

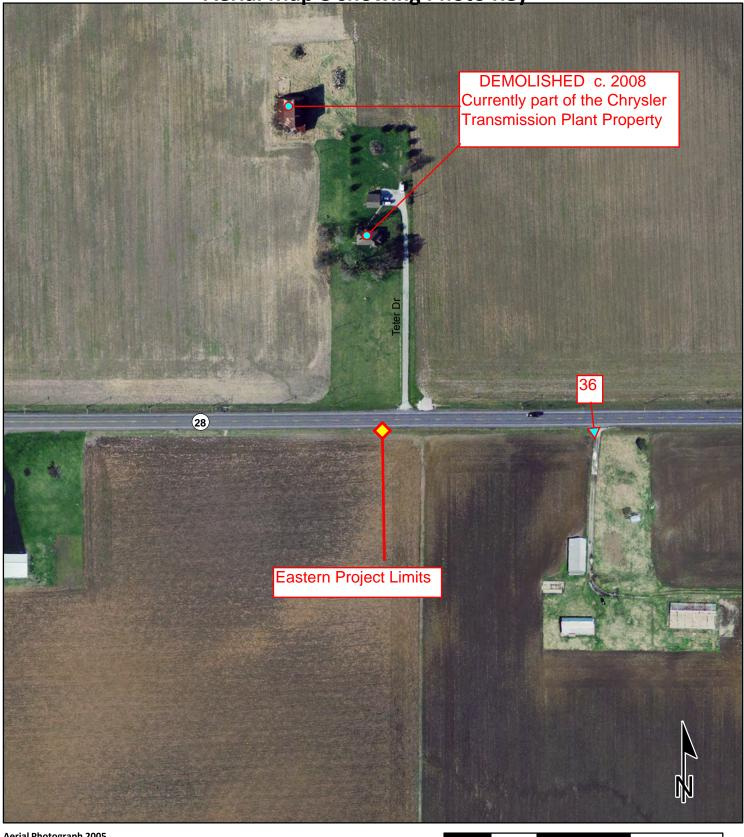


Aerial Photograph 2005 Town 21N, Range 4E, Sections 7 & 18 Source: 2005 Indiana Orthophotography (IndianaMap Framework Data www.indianamap.org

**C-7** Scale <u>1:2,291</u>

0.035

Miles 0.0175 0 0.035 0.07 This map is intended to serve as an aid in graphic representation only. This information is not warranted for accuracy D-20her purposes. Des. No. 1382317 New US 31 Interchange at SR 28 Cicero & Jefferson Townships, Tipton County, Indiana Aerial Map 8 showing Photo Key



Aerial Photograph 2005 Town 21N, Range 4E, Sections 7 & 18 Source: 2005 Indiana Orthophotography (IndianaMap Framework Data www.indianamap.org

C-8 Scale 1:2,291

0.035

Miles 0.0175 0 0.035 0.07 This map is intended to serve as an aid in graphic representation only. This information is not warranted for accuracy Dr-30her purposes. Des. No. 1382317 New US 31 Interchange at SR 28 Cicero & Jefferson Townships, Tipton County, Indiana Aerial Map 9 showing Photo Key




Aerial Photograph 2005 Town 21N, Range 3E, Sections 12 & 13 Source: 2005 Indiana Orthophotography (IndianaMap Framework Data www.indianamap.org

C-9 Scale 1:2,291

0.035

Miles 0.0175 0 0.035 0.07 This map is intended to serve as an aid in graphic representation only. This information is not warranted for accuracy Dr-Other purposes. Des. No. 1382317 New US 31 Interchange at SR 28 Cicero & Jefferson Townships, Tipton County, Indiana Aerial Map 10 showing Photo Key



Aerial Photograph 2005 Town 21N, Range 3E, Sections 12 & 13 Source: 2005 Indiana Orthophotography (IndianaMap Framework Data www.indianamap.org

C-10 Scale1:2,291

0.035

Miles 0.0175 0 0.035 0.07 This map is intended to serve as an aid in graphic representation only. This information is not warranted for accuracy D-Other purposes. Des. No. 1382317 New US 31 Interchange at SR 28 Cicero & Jefferson Townships, Tipton County, Indiana Aerial Map 11 showing Photo Key



Aerial Photograph 2005 Town 21N, Range 3E, Sections 12 & 13 Source: 2005 Indiana Orthophotography (IndianaMap Framework Data www.indianamap.org

C-11 Scale 1:2,291

0.035

Miles 0.0175 0 0.035 0.07 This map is intended to serve as an aid in graphic representation only. This information is not warranted for accuracy Drother purposes. Des. No. 1382317 New US 31 Interchange at SR 28 Cicero & Jefferson Townships, Tipton County, Indiana Aerial Map 12 showing Photo Key



Aerial Photograph 2005 Town 21N, Range 3E, Sections 12 & 13 Source: 2005 Indiana Orthophotography (IndianaMap Framework Data www.indianamap.org

C-12 Scale 1:2,291

0.035

Miles 0.0175 0 0.035 0.07 This map is intended to serve as an aid in graphic representation only. This information is not warranted for accuracy Dr-Other purposes.



Photo 1: 2408 S US 31 - A ranch house built c. 1955 on the west side of US 31.



Photo 2: 2408 S US 31 – Outbuildings associated with the property with the c. 155 Ranch house include: a c. 1960 Quonset, a c. 1940 corn crib, c. 1940 shed/barn, a c. 1960 hog house, a c. 1971 brick detached garage, 1940 a c. 1940 poultry house



Photo 3: TO BE ACQUIRED OR RELOCATED AS PART OF THIS PROJECT 1740 S US 31 – A significantly altered ranch house built c. 1976 on the west side of US 31 north of the SR 28 intersection.



Photo 4: TO BE ACQUIRED OR RELOCATED AS PART OF THIS PROJECT 1700 S US 31 – A mobile home built c. 1974 on the west side of US 31 north of the SR 28 intersection.



Photo 5: TO BE ACQUIRED OR RELOCATED AS PART OF THIS PROJECT 1674 S US 31 – A manufactured home built c. 1997 on the west side of US 31 north of the SR 28 intersection.



Photo 6: 1114 S US 31 – A ranch house built c. 1971. Third house located west of US 31 on the south side of the railroad tracks



Photo 7: 1048 S US 31 – A significantly altered house built c. 1908 with a c. 1970 detached garage. Second house located west of US 31 on the south side of the railroad tracks



Photo 8: 6233 W SR 28 – A ranch house built c. 1998, located on the south side of SR 28. The property also has a c. 1998 pole barn for equipment storage.



Photo 9: 6263 W SR 28 – A ranch house built c. 1955, located on the south side of SR 28 on a wooded parcel to the east of Dixon Creek. Property also has three utility sheds built between the 1960s and 1990s.



Photo 10: 6371 W SR 28 – A ranch house built c. 1970. The property has a c. 1989 shed and a c. 1973 pool as well.



Photo 11: 6530 W SR 28 – A c. 1890 house with several additions including an attached garage made in the 1960s and 1970s. Property also has a pole barn and utility shed.



Photo 12: 6451 W SR 28 – A c. 1997 prefabricated ranch house.



Photo 13: 2351 S US 31 – Looking southeast at a c. 1923 house on the east side of US 31 (south of SR 28 intersection) with several additions including a two-car attached garage to the rear constructed in the 1960s.



Photo 14: US 31 – TO BE ACQUIRED OR RELOCATED AS PART OF THIS PROJECT US 31: Looking southeast at a vacant c. 1963 commercial property located on the east side of US 31 south of the SR 28 intersection.



Photo 15: US 31 – TO BE ACQUIRED OR RELOCATED AS PART OF THIS PROJECT US 31: Looking southeast at a c. 1956 commercial property/restaurant located on the east side of US 31 south of the SR 28 intersection. A c. 1970 detached garage to the rear will also be acquired



Photo 16: US 31 – TO BE ACQUIRED OR RELOCATED AS PART OF THIS PROJECT Looking north at the road sign for the c. 1956 commercial property/restaurant located on the east side of US 31 south of the SR 28 intersection.



Photo 17: US 31 – TO BE ACQUIRED OR RELOCATED AS PART OF THIS PROJECT 2025 S. US 31: Looking southeast at a c. 1953 commercial property associated with a gas station located on the east side of US 31, immediately south of the SR 28 intersection.



Photo 18: US 31 – TO BE ACQUIRED OR RELOCATED AS PART OF THIS PROJECT 5985 SR 28: Looking southwest at a significantly altered c. 1900 house located on the south side of SR 28, to the east of the US 31 intersection.



Photo 19: US 31 – TO BE ACQUIRED OR RELOCATED AS PART OF THIS PROJECT 5963 SR 28: Looking southwest at a c. 1989 house and pole barn located on the south side of SR 28, to the east of the US 31 intersection.



Photo 20: US 31 – TO BE ACQUIRED OR RELOCATED AS PART OF THIS PROJECT 1983 S. US 31: Looking northeast at a c. 1960 service building associated with the gas station on the north side of SR 28, immediately to the east of the US 31 intersection. The new Chrysler building can been seen in the background.



Photo 21: 1345 S. US 31 – Looking east at a c. 1978 ranch house located south of the railroad tracks on the east side of US 31, north of SR 28. Property also has a c. 2000 detached garage and utility shed and a c. 1890 barn.



Photo 22: 1345 S. US 31 – Looking east at the c. 1890 barn on the property.



Photo 23: 5524 W SR 28 – Looking north at a c. 1974 ranch house located east of the Chrysler manufacturing facility, on the north side of SR 28. Property also has a c. 1980 utility shed.



Photo 24: 5500 W SR 28 – Looking northwest at a c. 1890 house located east US 31 on the north side of SR 28. Property also has a c. 1980 detached garage.




Photo 26: Bridge #031-80-03569JASB (NBI #9720) carrying US 31 over Dixon Creek near the southern project limits



Photo 27: Looking south from the US 31 & SR 28 intersection along the west side of US 31. Note house at the southwest corner of the intersection has been demolished and only some foundations remain.



Photo 28: Looking north from the US 31 & SR 28 intersection along the west side of US 31.



Photo 29: Looking south from the gas station at the northeast corner of US 31 & SR 28 intersection along the east side of US 31. Gas station and service building TO BE ACQUIRED OR RELOCATED AS PART OF THIS PROJECT



Photo 30: Looking north from the gas station at the northeast corner of US 31 & SR 28 intersection along the west side of US 31.



Photo 31: Looking north from the gas station at the southeast corner of US 31 & SR 28 intersection along the west side of US 31.



Photo 32: Looking northwest at the US 31 & SR 28 intersection.



Photo 33: Looking west along SR 28 at the US 31 & SR 28 intersection from near the eastern project limits.



Photo 34: Looking east along SR 28 at the US 31 & SR 28 intersection from near the western project limits.



Photo 35: Looking west towards US 31, the Roadside Motel (IHSSI #159-309-15037) and Tucker Cemetery (IHSSI #159-309-15038). The Flamingo Motel is TO BE ACQUIRED OR RELOCATED AS PART OF THIS PROJECT

## **APPENDIX D**

LIST OF INDIVIDUALS / ANGENCIES / ORGANIZATIONS INVITED TO BE SECTION 106 CONSULTING PARTIES

#### Consulting Parties for Des# 1382317 New Interchange at US 31 and SR 28 Jefferson & Cicero Townships, Tipton County, Indiana

Consulting parties that responded to the early coordination letters dated 09/19/14 are shaded.

Title 1	First _Name	Last Name	Title	Company_Name	Address_Line_1	Address_Line_2	City	State	ZIP_Code	Address_L ine_3
Mr.	Mitch	Zoll	Deputy State Historic Preservation Officer	Indiana Department of Natural Resources	Division of Historic Preservation and Archaeology	Indiana Government Center South, Rm. W274	Indianapolis	IN	46204	
Mr.	Mark	Dollase	Director	Central Regional Office	Indiana Landmarks	1201 Central Avenue	Indianapolis	IN	46202	mdollase @indianal andmarks. org
Mr.	Gary	Trimble	President	Tipton County Historical Society	323 W. South Street		Tipton	IN	46072	tchs@tipt onhistoric al.com
			Tipton County Commissioners		101 E. Jefferson Street		Tipton	IN	46072	jvcmission er@tipton county.in. gov mlclineco mmisione r@tiptonc ounty.in.g ov greyheron @tds.net

From:	Kumar, Anuradha
To:	Slider, Chad (DNR); Mark Dollase; jvcommissioner@tiptoncounty.in.gov;
	mlclinecommissioner@tiptoncounty.in.gov; greyheron@tds.net; b.morris@tiptoncounty.in.gov;
	tchs@tiptonhistorical.com
Cc:	Kennedy, Mary; Carpenter, Patrick A; Muench, Tim; Laswell, Jeffrey
Subject:	Des. No. 1382317
Date:	Monday, September 22, 2014 2:55:23 PM
Attachments:	image001.png
	image002.png
	image003.png
	image004.png
	image005.png
	image006.png

RE:	Route No.:	US 31			
	Location:	Jefferson & Cicero Township, Tipton County, Indiana			
	Des No.:	1382317			
	Project Name:	New Interchange at US 31 & SR 28			

The Indiana Department of Transportation (INDOT) plans to proceed with the above referenced new interchange project in Jefferson & Cicero Township of Tipton County, Indiana. As this project is receiving funding from the Federal Highway Administration (FHWA), it is subject to a Section 106 review.

Efforts to identify historic properties are detailed in a Historic Property Report (HPR) (Kumar, 09/9/14). Section 106 of the National Historic Preservation Act requires Federal agencies to take into account the effects of their undertakings on historic properties. The following agencies/individuals are being invited to be consulting parties: Indiana State Historic Preservation Office (SHPO); Indiana Landmarks-Central Regional Office; Tipton County Historical Society and; Tipton County Commissioners. A hard copy of the early coordination letter was mailed to all identified consulting parties on September 19, 2014. Besides, the Indiana SHPO has also been provided with a hard copy of the HPR for review and comments.

The HPR and Early Coordination letter dated September 19, 2014, have also been posted on September 22, 2014 at the IN-SCOPE website located at the following link.

#### http://netservices.indot.in.gov/Section106Documents/Default.aspx

The Des No. is the most efficient search term, once in IN-SCOPE.

Please review the documents located in IN-SCOPE and respond with your comments on any historic resource impacts incurred as a result of this project so that an environmental report can be completed. We also welcome your related opinions and other input to be considered in the preparation of the environmental document.

As specified in 36 CFR 800.5(c), consulting parties have 30 days from receipt of this documentation to review and comment on the finding. If we do not receive your response within thirty (30) days, it will then be assumed that your agency or organization feels that there will be no significant effects as a result of this project or that you wish to offer no opinions concerning this project and, therefore, you will not receive any further information on the project unless the scope of work changes. If you prefer to receive paper copies of these documents please call or email Ms. Anuradha Kumar at <a href="mailto:akumar@indot.in.gov">akumar@indot.in.gov</a> or (317) 234-5168.

Thank you in advance for your input.

Anuradha Kumar Architectural Historian Indiana Department of Transportation Cultural Resources Office

# **APPENDIX E**

**CORRESPONDENCE FROM CONSULTING PARTIES** 

September 19, 2014

«Title1» «First\_Name» «Last\_Name» «Title» «Company\_Name» «Address\_Line\_1» «Address\_Line\_2» «City», «State» «ZIP\_Code»

RE:	Route No.:	US 31 & SR 28
	Location:	Jefferson & Cicero Townships, Tipton County, Indiana
	Des No.:	1382317
	Description:	New Interchange

Dear «Title1» «Last\_Name»

The Indiana Department of Transportation (INDOT) plans to proceed with the above referenced US 31 and SR 28 New Interchange project in Jefferson and Cicero Townships of Tipton County, Indiana. The land use in the immediate vicinity of the project area comprises of agricultural fields, light industrial facility, commercial enterprises and rural residential properties.

As this project is receiving funding from the Federal Highway Administration (FHWA), it is subject to Section 106 review. This letter is part of the early coordination phase of the environmental review process. We are requesting comments from your area of expertise regarding any possible effects associated with this project. Please use the above designation number and description in your reply. We will incorporate your comments into a study of the projects' environmental impacts.

The section of US 31 within the project area has a functional classification as a Principal Arterial and is part of the National Highway System. SR 28 has a functional classification as a Principal Arterial to the east of US 31 and a Minor Arterial to the west of US 31. SR 28 has recently been added to the National Highway System as MAP-21 Principal Arterial. The existing intersection of US 31 and SR 28 is signalized. Posted speed limits are 60 mph along US 31 and 55 mph along SR 28.

In the vicinity of the project area US 31 is a four-lane divided highway with 12' wide travel lanes and 4' and 10' wide paved shoulders separated by a 50' grass depressed median. Side slopes along US 31 are 2:1 or flatter. US 31 vertical alignment is generally level with independent profiles between northbound and southbound lanes. Partial access control right-of-way exists along both sides of US 31.

SR 28 west of US 31 is a two-lane highway with 11' wide travel lanes and 4' paved shoulders. SR 28 east of US 31 is a three-lane highway, narrowing to a two-lane highway east of CR 560 east, approximately 0.5 mile east of US 31. The three-lane section of SR 28 consists of two 12' wide travel lanes, a 14' wide left turn lane, and 8' wide paved shoulders. The two-lane section consists of 11' wide travel lanes and 4' paved shoulders.

A pair of mainline bridge structures carry US 31 over Dixon Creek, approximately 0.25 miles south of SR 28. The northbound Bridge #031-80-03569ANBL (NBI #9710) and southbound Bridge #031-80-03569JASB (NBI #9720) were built under separate contracts in 1951 and 1959 respectively. Both structures were rehabilitated with a deck overlay in 1993. They were both determined ineligible for inclusion in the NRHP during the survey undertaken for the Indiana Historic Bridge Inventory (2009). The Bridge #028-80-06751 (NBI #7690) carrying SR 28 over Dixon Creek was constructed in 1984 and is not included Indiana Historic Bridge Inventory (2009).

The Chrysler Corporation Transmission Plant, located in the northeast quadrant of the intersection, is a significant economic development project in central Indiana. The plant, which is scheduled to go into full production by the end of 2014, is in the process of hiring around 1000 employees. It is expected to increase truck traffic along US 31 and SR 28 because production supplies manufactured in Kokomo will be trucked to the plant and all finished product will be trucked from the plant to Toledo, Ohio.

The primary need for this project is demonstrated in how a signalized, at grade intersection negatively affects the safety and mobility of US 31 as a high-speed commerce corridor between Indianapolis and South Bend. The general purpose of the project is to accommodate the anticipated increase in commuter and truck traffic along the corridor while advancing ongoing efforts to remove stoplights on the highway between Indianapolis and South Bend. More specifically, the main purpose of this project is to remove the traffic signal at the intersection of US 31 and SR 28 and replace it with grade-separated interchange to improve safety, reduce travel times, and promote economic development around the interchange area. The project will involve acquisition of right-of-way (R/W) including several potential re-locations *(see attached preliminary plan)*.

The Area of Potential Effect (APE) is defined as the "geographic area or areas within which an undertaking may directly or indirectly cause alterations in the character or use of historic properties. The APE is influenced by the scale and nature of an undertaking..." (36 CFR 800.9 (a). The scope of the project is such that the potential for visual impacts is somewhat significant. As project design is at a preliminary stage, a relatively wide APE has been drawn for this project, extending approximately 0.85 miles in all directions from the intersection, in order to properly take into account any potential design changes that may occur in the future *(see APE maps in Appendix A of the enclosed HPR)*.

All properties located within the APE of the project were individually evaluated to determine whether they were or would be of a minimum age, i.e., at least fifty years at the time of project letting in 2015, and retained sufficient integrity to be eligible for listing in the National Register of Historic Places (NRHP). A Historic Property Report (HPR) (Kumar 09/09/2014) documenting the identification and evaluation efforts for properties included in the APE for the project was prepared.

The HPR concluded that the APE of the proposed project does not include any properties currently listed in the National Register of Historic Places (NRHP) or the Indiana Register of Historic Sites and Structures (IRHSS). It, however, contained 4 properties in Jefferson Township and 2 properties in Cicero Township that were surveyed for the Indiana Historic Sites and Structures Inventory (IHSSI). This survey in Tipton County was completed by Indiana Landmarks in 2008 and the results were published in the *Tipton County Interim Report: Indiana Historic Sites and Structures Inventory* (2010). Five surveyed properties (IHSSI #159-309-15038; IHSSI #159-309-15039; IHSSI #159-309-15040; IHSSI #159-630-20045; IHSSI #159-630-20046) were rated as "Contributing" and one property (IHSSI #159-309-15037) was rated as "Notable" per the IHSSI system. All of these properties were evaluated for NRHP eligibility, but none of them were recommended eligible for inclusion in the NRHP in the HPR (Kumar 09/09/2014).

Also, fieldwork undertaken for this project resulted in the identification of several additional properties within the project's APE that are already/or will be 50 years old at the time of the proposed project letting in 2015. These properties were all photographically documented, but none of them were found to retain sufficient integrity to warrant at least a "Contributing" rating in the IHSSI rating system. They were, therefore, not evaluated further in the HPR (see photographs in Appendix B of the enclosed HPR).

In other words, there were no NRHP listed or eligible above-ground resources located within the APE of this proposed project (*see conclusions of the enclosed HPR*).

With regards to archaeological resources within the project area, field reconnaissance is currently underway and an Archaeological Report is being prepared by an archaeologist with the INDOT Cultural Resource Office (CRO), which will be submitted to the Indiana SHPO for review and approval upon completion.

A hard copy the HPR is being submitted to the Indiana State Historic Preservation Officer (SHPO). This early coordination letter and the HPR can be viewed electronically by accessing INDOT's new Section 106 document posting website IN SCOPE at <a href="http://netservices.indot.in.gov/Section106Documents/Default.aspx">http://netservices.indot.in.gov/Section106Documents/Default.aspx</a>. Please use the project identification detail provided in the subject heading to search for the documents. INDOT will provide a hard copy of the HPR to any invited consulting party who makes such a request within seven (7) days of receipt of this notification.

Section 106 of the National Historic Preservation Act requires Federal agencies to take into account the effects of their undertakings on historic properties. In accordance with 36CFR800.2(c), the following agencies/individuals are being invited to be consulting parties: Indiana SHPO; Indiana Landmarks—Central Regional Office; Tipton County Historical Society and; Tipton County Commissioners. The position of the Tipton County Historian is currently vacant and, therefore, they have not been included in the invited consulting party list. Per 36CFR800.3(f), we hereby request that the SHPO notify this Office of any other parties that may be entitled to be consulting parties for the subject project within thirty (30) days by separate letter if necessary.

For more information on Section 106 of the NHPA and the Section 106 review process, we recommend reviewing the Advisory Council on Historic Preservation's publication titled *Protecting Historic Properties: A Citizen's Guide to Section 106 Review.* It can be downloaded at the following website: <a href="http://www.achp.gov/docs/CitizenGuide.pdf">http://www.achp.gov/docs/CitizenGuide.pdf</a>.

Please respond with your comments on any potential historic resource impacts incurred as a result of this project so that an environmental report can be prepared. We also welcome your related opinions and other input to be considered in the preparation of the environmental document.

As specified in 36 CFR 800.5(c), consulting parties have 30 days from receipt of this documentation to review and comment on the finding. If we do not receive your response within thirty (30) days, it will then be assumed that your agency or organization feels that there will be no significant effects as a result of this project or that you wish to offer no opinions concerning this project and, therefore, you will not receive any further information on the project unless the scope of work changes. If you prefer to receive future notifications via email, please provide INDOT CRO with your/your organization's preferred email address. Please feel free to contact Ms. Anuradha Kumar of this section at <u>akumar@indot.in.gov</u> or (317) 234-5168, if you have any questions regarding historic structures. Thank you in advance for your input.

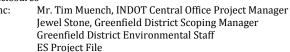
Sincerely,

Fatich Carpenter

Patrick Carpenter, Manager Cultural Resources Office Environmental Services

PAC/AVK/avk

Enclosures emc:



Michael R. Pence, Governor Cameron F. Clark, Director

# DNR Indiana Department of Natural Resources

Division of Historic Preservation & Archaeology•402 W. Washington Street, W274 · Indianapolis, IN 46204-2739 Phone 317-232-1646•Fax 317-232-0693 · dhpa@dnr.IN.gov



October 21, 2014

Patrick Carpenter Manager, Cultural Resources Office Environmental Services Indiana Department of Transportation 100 North Senate Avenue, Room N642 Indianapolis, Indiana 46204

> Federal Agency: Indiana Department of Transportation ("INDOT"), on behalf of Federal Highway Administration

Re: Project description and Historic Property Report: Des. No. 1382317, New US 31 Interchange at SR 28, Jefferson and Cicero Townships, Tipton County, Indiana (Kumar, 9/9/2014) (DHPA No.16743)

Dear Mr. Carpenter:

Pursuant to Section 106 of the National Historic Preservation Act of 1966, as amended (16 U.S.C. § 470f), 36 C.F.R. Part 800, and the "Programmatic Agreement Among the Federal Highway Administration, the Indiana Department of Transportation, the Advisory Council on Historic Preservation and the Indiana State Historic Preservation Officer Regarding the Implementation of the Federal Aid Highway Program In the State of Indiana," the staff of the Indiana State Historic Preservation Officer has considered the report submitted under your cover letter dated September 19, 2014, and received on September 23, for the aforementioned project in Tipton County, Indiana.

We are not aware of any other parties who should be invited to participate in the Section 106 consultation on this undertaking beyond those whom you already have invited.

The area of potential effects ("APE") is probably of adequate size to encompass all direct and indirect effects of this project, at least so long as neither US 31 nor SR 28 would be closed completely for an extended period of time during construction, necessitating an official or unofficial detour that might force heavy traffic onto another road passing by or through a potentially significant property.

Based on the information and analysis contained in the historic properties report ("HPR), we agree that there are no aboveground properties within the APE that are likely to be eligible for inclusion in the National Register of Historic Places.

We do have a request, however, about preservation of signage from the commercial establishment in the southeast quadrant of the US 31 and SR 28 intersection. The sign along the south side of SR 28 (on the cover of the HPR) and the sign along the east side of US 31 (Photo 16 in the HPR) both bear a variation on the eye-catching message "Sherrill's Eat Here and Get Gas." The sign along SR 28 might be older than (or, at least, not as recently rehabilitated as) the sign along US 31, although the latter sign features depictions of two human figures next to the sign post, embellishments that are lacking on the former. The ages of the signs are not documented, so it is unclear whether they date from the construction of either the ca. 1953, former service station or the ca. 1956 diner. In any event, it seems unlikely to us that the signs would be eligible for the National Register independently of either of the two buildings of the business establishment they were installed to advertise, both of which have integrity deficiencies. Even so, my staff would venture a guess that these signs, if not also the business establishment, are considered to be landmarks by tens of thousands—or even hundreds of thousands—of Hoosiers who have driven past them over the years. Even though it may not be possible for the signs to qualify for inclusion in the National Register, we think they still have noteworthy cultural significance in Indiana. We would ask, therefore, that if the owners do not intend to remove and preserve the signs, INDOT make a good faith effort to find an organization or institution that would accept and display them.

E-4

Patrick Carpenter October 21, 2014 Page 2

We will comment on archaeological resources once we have received the report that you indicated is being prepared by your office.

If you have questions regarding our comments on buildings and structures, please contact John Carr at (317) 233-1949 or jcarr@dnr.IN.gov. Questions about archaeological matters should be directed to Mitch Zoll at (317) 232-3492 or mzoll@dnr.in.gov.

In all future correspondence regarding the new US 31 interchange at SR 28, please refer to DHPA 16743.

Very truly yours

Mitchell K. Zoll Deputy State Historic Preservation Officer

MKZ:JLC:jlc

emc: Lawrence Heil, P.E., Federal Highway Administration, Indiana Division Patrick Carpenter, Indiana Department of Transportation Mary Kennedy, Indiana Department of Transportation Anuradha Kumar, Indiana Department of Transportation Shaun Miller, Indiana Department of Transportation Shirley Clark, Indiana Department of Transportation Board of Commissioners of Tipton County, c/o Amanda Inman, Tipton County Auditor Tipton County Historical Society Indiana Landmarks, Central Regional Office

From:	Laswell, Jeffrey
To:	Laswell, Jeffrey
Subject:	FW: US 31 / SR 28 Interchange: Sherril"s Rest Sign
Date:	Thursday, November 20, 2014 2:29:51 PM

From: Carpenter, Patrick A
Sent: Wednesday, November 19, 2014 4:35 PM
To: Trent Newport; Muench, Tim; 'Mroczka, Gary'
Cc: Laswell, Jeffrey; Kumar, Anuradha; Kennedy, Mary
Subject: RE: US 31 / SR 28 Interchange: Sherril's Rest Sign

I talked to Ms. Asher this afternoon. They do not believe they have anywhere to put the sign, so they don't expect to request it. They are ok if we market the sign, although they do not want anyone to profit from it.

I explained that we would likely send out feelers via email/letter to historic groups/organizations in the state. She was comfortable with that, but wants to be kept in the loop in what happens to the sign.

I left a voicemail for Ms. Neff.

Keep you posted.

Patrick Carpenter Manager, Cultural Resources Office Environmental Services Indiana Department of Transportation 100 N Senate Ave., IGCN-Rm. N-642 Indianapolis, IN 46204-2216 317-233-2061

Michael R. Pence, Governor Cameron F. Clark, Director



#### Indiana Department of Natural Resources

Division of Historic Preservation & Archaeology•402 W. Washington Street, W274 · Indianapolis, IN 46204-2739 Phone 317-232-1646 • Fax 317-232-0693 · dhpa@dnr.IN.gov



November 12, 2014

Patrick Carpenter Cultural Resources Manager Environmental Services Indiana Department of Transportation 100 North Senate Avenue, Room N642 Indianapolis, Indiana 46204

Federal Agency: Federal Highway Administration

Re: Archaeological Records Check and Phase Ia Field Reconnaissance Report (Laswell 11/05/2014) for the Construction of a New Interchange on US 31 at SR 28, in Tipton County, Indiana. (Designation #1382317; DHPA #16743)

Dear Mr. Carpenter:

Pursuant to Section 106 of the National Historic Preservation Act (16 U.S.C. § 470f), 36 C.F.R. Part 800, and the "Programmatic Agreement among the Federal Highway Administration, the Indiana Department of Transportation, the Advisory Council on Historic Preservation, the Indiana State Historic Preservation Officer regarding the implementation of the Federal Aid Highway Program in the State of Indiana," the staff of the Indiana State Historic Preservation Officer has conducted an analysis of the materials dated October 9, 2014 and received on October 14, 2014, for the above indicated project in Clay County, Indiana.

In regard to archaeological survey report, based upon the submitted information and the documentation available to the staff of the Indiana SHPO, we agree with the recommendations of the archaeologist that archaeological site 12-Ti-254 is potentially eligible for inclusion in the National Register of Historic Places and should be avoided by all project activities or subjected to archaeological testing. We also agree that archaeological sites 12-Ti-163, 164, 249, 250, 251, 252, 253, 255 and 256 are not potentially eligible for the National or State Registers of Historic Places and no additional archaeological reconnaissance will be required.

The Historic Properties Report (Kumar: 9/19/2014, DHPA # 16743) was reviewed by this office and a letter was issued on October 21, 2014 which included the following request.

We do have a request, however, about preservation of signage from the commercial establishment in the southeast quadrant of the US 31 and SR 28 intersection. The sign along the south side of SR 28 (on the cover of the HPR) and the sign along the east side of US 31 (Photo 16 in the HPR) both bear a variation on the eye-catching message "Sherrill's Eat Here and Get Gas." The sign along SR 28 might be older than (or, at least, not as recently rehabilitated as) the sign along US 31, although the latter sign features depictions of two human figures next to the sign post, embellishments that are lacking on the former. The ages of the signs are not documented, so it is unclear whether they date from the construction of either the ca. 1953, former service station or the ca. 1956 diner. In any event, it seems unlikely to us that the signs would be eligible for the National Register independently of either of the two buildings of the business establishment they were installed to advertise, both of which have integrity deficiencies. Even so, my staff would venture a guess that these signs, if not also the business establishment, are considered to be landmarks by tens of thousands—or even hundreds of thousands—of Hoosiers who have driven past them over the years. Even though it may not be possible for the signs to qualify for inclusion in the National Register, we think they still have noteworthy cultural significance in Indiana. We would ask, therefore, that if the owners do not intend to remove and preserve the signs, INDOT make a good faith effort to find an organization or institution that would Name Date Page 2

accept and display them.

If any archaeological artifacts or human remains are uncovered during construction, demolition, or earthmoving activities, state law (Indiana Code 14-21-1-27 and 29) requires that the discovery must be reported to the Department of Natural Resources within two (2) business days. In that event, please call (317) 232-1646. Be advised that adherence to Indiana Code 14-21-1-27 and 29 does not obviate the need to adhere to applicable federal statutes and regulations.

A copy of the revised 36 C.F.R. Part 800 that went into effect on August 5, 2004 may be found on the Internet at www.achp.gov for your reference. If you have questions about archaeological issues please contact Mitch Zoll at (317) 232-3492 or mzoll@dnr.IN.gov. If you have questions about buildings or structures please contact John Carr at (317) 233-1949 or jcarr@dnr.IN.gov. Additionally, in all future correspondence regarding the above indicated project, please refer to DHPA #16743.

Very truly yours,

Mitchell K. Zoll Deputy State Historic Preservation Officer

MKZ:mkz

emc: Patrick Carpenter, INDOT Mary Kennedy, INDOT Shaun Miller, INDOT Jeff Laswell, INDOT Lawrence Heil, Federal Highway Administration Jeff,

Your proposal sounds reasonable. The MOA will assure the archeology is completed, and it should be clear that no use or transfer of ownership of the property will take place until the requirements of the MOA have been completed.

Larry Heil FHWA Indiana Division

From: Laswell, Jeffrey [mailto:JLaswell@indot.IN.gov]
Sent: Friday, October 17, 2014 7:58 AM
To: Heil, Larry (FHWA)
Cc: Carpenter, Patrick A; Miller, Shaun (INDOT); Muench, Tim
Subject: US 31 and SR 28 Interchange Project Tipton County Des 1382317

Larry,

We have one more question concerning this project. We were informed last week that there will be a 10 acre total take at the northeast terminus of the project area due to eliminating access of the property to US 31, where there is now a driveway. The western edge of this property is included as part of the current project footprint and was surveyed (an approximate 10 m wide strip); however, since the current access point will be removed and there is no other location on the property for the placement of an access easement to a public road, INDOT will need to purchase the entire 10 acre property. This added area will not be utilized as part of the project and is outside all construction activities. Given our time constraints, can a commitment be added the MOA that requires a Phase Ia survey of this area as well? If a an eligible site is subsequently identified during the Phase Ia, it would be avoided since the property is outside all construction activities.

Again, thank you for any guidance.

Jeff

From: Zoll, Mitchell K Sent: Wednesday, October 15, 2014 3:00 PM To: Laswell, Jeffrey Subject: RE: US 31 and SR 28 Interchange Project Tipton County Des 1382317

Jeff, We are good with that plan also. Mitch From: Laswell, Jeffrey
Sent: Wednesday, October 15, 2014 10:29 AM
To: Zoll, Mitchell K
Subject: FW: US 31 and SR 28 Interchange Project Tipton County Des 1382317

Hi Mitch,

Before we move forward, I want to make sure that DHPA agrees with Larry's response below. Please let us know if there are any issues on your end.

Thanks!

Jeff

From: LHEIL@dot.gov [mailto:LHEIL@dot.gov]
Sent: Thursday, October 09, 2014 4:19 PM
To: Laswell, Jeffrey; Zoll, Mitchell K
Cc: Slider, Chad (DNR); Miller, Shaun (INDOT); Carpenter, Patrick A; Muench, Tim
Subject: RE: US 31 and SR 28 Interchange Project Tipton County Des 1382317

Jeff,

Given the site is eligible under Criterion D, FHWA is agreeable to moving forward with the adverse effect and developing an MOA to complete the necessary recovery of information. Please consult with Mary Kennedy to make sure the finding is worded properly. Thanks!

Larry Heil FHWA Indiana Division

From: Laswell, Jeffrey [mailto:JLaswell@indot.IN.gov]
Sent: Thursday, October 09, 2014 9:22 AM
To: Zoll, Mitchell K; Heil, Larry (FHWA)
Cc: Slider, Chad (DNR); Miller, Shaun (INDOT); Carpenter, Patrick A; Muench, Tim
Subject: US 31 and SR 28 Interchange Project Tipton County Des 1382317

Larry and Mitch,

We would like to request some feedback concerning a large interchange construction project on US 31 at SR 28 in Tipton County (Des No 1382317). The proposed project consists of the construction of a new bridge to carry SR 28 over US 31, on- and off-ramps, road widening, turn lanes, added travel lanes on SR 28 and an access road/parking area to an adjacent cemetery – all of which covers approximately 50 acres. Due to the size and scope of the proposed project, a number of commercial and residential re-locations are also proposed.

During the Phase Ia archaeological field investigation, a potentially eligible archaeological site was identified (under Criterion D only) within the proposed project area and we are recommended further testing. The site consists of a single occupation, mid-nineteenth century (1840-1870) home-site, situated on the southern edge of the former Miami Reservation that may represent one

of the first settlers in the region or a squatter occupation prior to opening the lands for public sale through the Government Land Office in 1848. According to the project manager, the design for this project has been finalized (after going through various alternatives) and the site cannot be avoided. Due to funding issues, the project is on an extremely tight schedule and Phase II testing could delay completion of the environmental document for 3-4 months. Since avoidance is not really an option at this point, and the site would not warrant preservation in place, we would like to proceed with an Adverse Effect Finding. INDOT CRO would draft an MOA that would include commitments to complete Phase II testing and Phase III mitigation (if warranted) for the site, allowing completion of Section 106 by the end of the year. As an added measure, if the site is determined eligible after Phase II testing, some type of publication detailing the findings of the investigation could be distributed to the public, since this information of this sort for the region is lacking, particularly outside that of grey literature.

Would DHPA and FHWA be opposed to proceeding in this manner? Any input would be much appreciated.

Thank you!

Jeff

Jeffrey Laswell Archaeologist INDOT Environmental Services Cultural Resources Office 100 N. Senate Ave. IGCN - Room N642 Indianapolis, Indiana 46204-2216 (317) 233-2093 From:Kumar, AnuradhaTo:Laswell, JeffreySubject:FW: US 31 & SR 28 Intersection - Des. 1382317Date:Thursday, November 13, 2014 10:54:17 AMAttachments:image001.png<br/>image002.png<br/>image003.png<br/>image005.png<br/>image006.png

FYI

Anuradha Kumar Architectural Historian Indiana Department of Transportation Cultural Resources Office Environmental Services 100 N. Senate Ave., Room N642 Indianapolis, IN 46201 Office: (317) 234-5168 Email: <u>akumar@indot.in.gov</u>



From: Gae Matchette [mailto:happyta2@hotmail.com] Sent: Tuesday, October 07, 2014 7:36 PM To: Kumar, Anuradha Subject: RE: US 31 & SR 28 Intersection - Des. 1382317

Thank you for your reply! We (The Historical Society of Tipton County) are satisfied that the Tucker Cemetery will remain untouched by this project. If anything changes that would endanger it, please let us know! We appreciate your help with this!

Sincerely, Gae Matchette Tipton County Historical Society, Secretary

From: <a href="mailto:akumar@indot.IN.gov">akumar@indot.IN.gov</a>

To: <u>happyta2@hotmail.com</u>

CC: PACarpenter@indot.IN.gov; TMUENCH@indot.IN.gov; JRDinius@dnr.IN.gov;

MKENNEDY@indot.IN.gov; JLaswell@indot.IN.gov

Date: Wed, 1 Oct 2014 12:22:37 -0400

Subject: US 31 & SR 28 Intersection - Des. 1382317

Your email to Regan-Dinius Jeannie regarding INDOT's US 31 & SR 28 Interchange project was forwarded to me as I am the one completing the Section 106 for the project.

Section 106 of the National Historic Preservation Act requires Federal agencies to take into account the effects of their undertakings on historic properties. For this project, efforts to identify historic properties are detailed in a Historic Property Report (HPR) (Kumar, 09/9/14). The following agencies/individuals were invited to be consulting parties: Indiana State Historic Preservation Office (SHPO); Indiana Landmarks-Central Regional Office; Tipton County Historical Society and; Tipton County Commissioners. It is my understanding that you are on the board of the Tipton County Historical Society, so you may have already had a chance to review the information on the project, which was sent out to all identified consulting parties along with the early coordination letter on September 19, 2014. However, in case you have not had a chance to do so, please note that the HPR and Early Coordination letter were posted on September 22, 2014 at the IN-SCOPE website located at the following link: http://netservices.indot.in.gov/Section106Documents/Default.aspx</u>. The Des No. is the most efficient search term, once in IN-SCOPE.

With regards to you specific question regarding impacts, it is true that the adjacent Flamingo Motel will be acquired in order to construct the interchange. However, it is our understanding that as currently planned, the project will completely avoid the Tucker Cemetery property. In other words, although the newly designed interchange will be located immediately adjacent to the cemetery, construction activities undertaken for the project will not have any direct physical impacts to this property.

No new right-of-way (r/w) will be taken from Tucker Cemetery for this project. However, if the existing r/w along the east side of the cemetery is not already set as limited access (meaning if the property owner wanted, they could provide an entrance to the cemetery from US 31 at this location), then we would need to buy those rights (from the Jefferson Township Trustee) to ensure access to US 31 is not developed at a future date. Otherwise, the proposed construction limits are within disturbed existing r/w east and north the cemetery property boundaries (see enclosed maps). An access road (from SR 28 running south to the cemetery), parking area and walkway will be constructed in order to access the cemetery once the project is complete - access from the motel (and potentially US 31 if need be), will be cut-off.

Also, as required per state law (IC 14-21-1-26.5), a Cemetery Development Plan will be submitted to the Division of Historic Preservation and Archaeology for approval detailing the proposed project and ensuring that no impacts will occur during construction.

I hope I have been able to adequately address some of your concerns. Please do not hesitate to contact me know if you have any further questions or need clarifications. You may also contact the INDOT archaeologist working on this project, Jeff Laswell at (317) 233-2093 or <u>jlaswell@indot.in.gov</u>.

Thank you

# Anuradha Kumar

Architectural Historian Indiana Department of Transportation Cultural Resources Office Environmental Services 100 N. Senate Ave., Room N642 Indianapolis, IN 46201 Office: (317) 234-5168 Email: akumar@indot.in.gov





Central Regional Office 1201 Central Avenue, Indianapolis, IN 46202 317 639 4534/800 450 4534/www.indianalandmarks.org

October 16, 2014

Ms. Anuradha Kumar Indiana Department of Transportation 100 North Senate Avenue Room N642 Indianapolis, IN 46204

RE: Des. No. 1382317 New Interchange at US 31 and SR 28, Jefferson and Cicero Townships, Tipton County, Indiana

Dear Ms. Kumar:

Indiana Landmarks appreciates the opportunity to comment on the above-referenced project. Although we concur that none of the properties identified in the Historic Property Report (Kumar 9/2014) are individually eligible for the National Register of Historic Places, it would appear by the proposed plans that some Notable and Contributing rated properties will be relocated as part of this project. Specifically, is the Roadside Motel (IHSSI #159-309-15037) only being relocated to construct a new access road for the Tucker Cemetery? How do the proposed plans minimize effects on these properties?

We support the Tipton County Historical Society, who requested that the Tucker Cemetery (IHSSI #159-309-15038) be undisturbed by this project. According to the documentation, the cemetery will not be directly, physically impacted by this project. However, we would like to comment that the proposed grade-separated interchange could potentially significantly visually impact the cemetery. Although we acknowledge the cemetery is not presently National Register eligible, how will the proposed construction minimize nonphysical impacts to the cemetery?

We note in the Early Coordination Letter dated September 19, 2014, the Indiana Department of Transportation acknowledges "[t]he scope of the project is such that the potential for visual impacts is somewhat significant." Based on the single, preliminary plan provided in the Early Coordination Letter, it is difficult to fully understand the visual impacts to this area without knowing the height of the proposed grade-separation. A significant grade-separation could significantly alter the rural, agricultural landscape that defines Tipton County.

We appreciate to comment on the proposed project and look forward to receiving additional information as this project develops.

Sincerely,

Raina Regan Community Preservation Specialist, Indiana Landmarks

From:	Kumar, Anuradha
To:	rregan@indianalandmarks.org
Cc:	Carpenter, Patrick A; Kennedy, Mary; Laswell, Jeffrey
Subject:	FW: US 31/SR 28 Interchange: Cemetery Development Plan Info
Date:	Thursday, November 20, 2014 1:38:40 PM
Attachments:	image001.png
	image002.png
	image003.png
	image004.png
	image005.png
	image006.png
	<u>201410211518.pdf</u>

#### Ms. Regan:

Thank you for your letter dated October 16, 2014, responding to our early coordination letter regarding the above referenced project. In your response you had asked the following questions:

- 1) Is the Roadside Motel (IHSSI #159-309-15037) only being relocated to construct a new access road for the Tucker Cemetery?
- 2) How do the proposed plans minimize effects on these properties?
- 3) Although we acknowledge the cemetery is not presently National Register eligible, how will the proposed construction minimize non-physical impacts to the cemetery?

We have received information from the project designers and will try to answer these questions to the best of our ability.

- The relocation of the motel is based on the proximity of the property to the intersection, not due to the access road. A significant portion of the motel property will be utilized for the construction of an acceleration lane for the northwest loop of the interchange.
- 2) It is not possible to avoid impacts to the motel property. The property has been determined ineligible for the National Register and, therefore, in terms of Section 106, FHWA/INDOT is not obligated to undertake any mitigation for the impacts to this resource. INDOT will compensate the property owner appropriately for the acquisition of this and other properties that fall within the project construction limits.
- 3) The proposed US 31 / SR 28 interchange construction in the vicinity of the Tucker Cemetery will include the construction of a southbound ramp acceleration lane adjacent to and at the existing grade of US 31 southbound lanes. Visual impacts are inevitable, particularly because the adjacent roadside motel will be acquired as a result of this project. However, by limiting work at this location to existing grade level, visual impacts will be minimized to the extent possible. The existing side ditch will be enclosed with an 18" pipe to transmit storm water to Dixon Creek to the south. The proposed edge of shoulder will be approximately 12' closer to the cemetery's east boundary and will have a 4:1 grass slope between the edge of shoulder to the existing ground. No guardrail will be installed near the cemetery. Therefore, the view of the roadway from the cemetery will be somewhat similar to what is there now. Public utilities will be relocated and buried within the existing US 31 right-of-way in front of the cemetery. Currently access to the cemetery is from the parking lot of the motel. Along the north side of the cemetery, a local service road and drive to provide access to the property will be constructed approximately 40' north of the northern boundary line at or near the existing ground elevation. The local service road will also serve the property west and north of the cemetery and will access SR 28 near the west end of the project.

I hope the information provided above addresses some of your concerns and answers your questions. Please note that we are currently preparing the 800.11 documentation for the proposed project, which should be posted to our Section 106 INSCOPE website in the very near future. While there are no eligible above-ground resources within the project's APE, there was a potentially eligible archaeological site identified within the project area to the north of the intersection. We will make sure to forward you information upon completion of the documentation so you have an opportunity to review and comment on the finding as well.

Anuradha Kumar Architectural Historian Indiana Department of Transportation Cultural Resources Office Environmental Services 100 N. Senate Ave., Room N642 Indianapolis, IN 46201 Office: (317) 234-5168 Email: akumar@indot.in.gov



From: Gae Matchette [mailto:happyta2@hotmail.com]
Sent: Tuesday, December 23, 2014 8:51 PM
To: Carpenter, Patrick A
Subject: Re: US 31 Interchange at SR28, Tipton Co., IN

Mr. Carpenter,

Regarding the US 31 Interchange at SR 28, in Tipton, Co., IN.

We, The Tipton Co. Historical Society, would ask the following:

1. That we would be interested in the Historical signage from Sherrill's Restaurant. To preserve and display it at our Heritage Center.

2. That anything of Historical significance found at the affected historic properties be donated to us to preserve and display at our Heritage Center.

3. That the Jefferson Township Trustee be informed of any changes at Tucker Cemetery. And our biggest hope is that Tucker Cemetery be treated with the utmost respect while work is going on around it.

We appreciate your assistance in this matter!

Sincerely, Gae Matchette Tipton Co. Historical Society, Secretary Trent and all,

Here is the sign owned by Mike Sherrill that was hit by a semi. The Tipton County Historical Society has expressed interest in the other sign, if it is not reused at the restaurants new location. I haven't spoken with Ms. Neff yet to confirm her plans for the sign yet, but will try again.

Thanks,

Patrick Carpenter Manager, Cultural Resources Office Environmental Services Indiana Department of Transportation 100 N Senate Ave., IGCN-Rm. N-642 Indianapolis, IN 46204-2216 317-233-2061





From: Trent Newport [mailto:tnewport@crossroadengineers.com]
Sent: Wednesday, December 17, 2014 4:43 PM
To: Carpenter, Patrick A; Muench, Tim; 'Mroczka, Gary'
Cc: Leitnerassoc@aol.com; Laswell, Jeffrey; Kumar, Anuradha
Subject: RE: US 31 / SR 28 Interchange: Sherril's Rest Sign

The one that Mike Sherril owns at the southeast corner of 31 and 28. The one that Ms. Neff owns is still standing. However, I think she plans to relocate and has mentioned retaining the sign for the new location.

Trent E. Newport, P.E., L.S. CrossRoad Engineers, P.C. 3417 Sherman Drive Beech Grove, Indiana 46107 (317) 780-1555 Ext. 114 (317) 780-6525 Fax tnewport@crossroadengineers.com

From: Carpenter, Patrick A [mailto:PACarpenter@indot.IN.gov]
Sent: Wednesday, December 17, 2014 4:44 PM
To: Trent Newport; Muench, Tim; 'Mroczka, Gary'
Cc: Leitnerassoc@aol.com; Laswell, Jeffrey; Kumar, Anuradha
Subject: RE: US 31 / SR 28 Interchange: Sherril's Rest Sign

I received confirmation from Ms. Asher (representing Mike Sherril) that they do not have anywhere to put the sign (at the old gas station). She is ok if we market the sign, although they want it going to a non-profit group/facility.

I have reached out to Ms. Neff (restaurant sign). I have left several voicemails explaining our interest in the signs, she has not given me a call back. I was going to give her a bit of time before proceeding with marketing the sign(s), but it looks like she may not be responsive.

Which sign was hit?

Patrick Carpenter Manager, Cultural Resources Office Environmental Services Indiana Department of Transportation 100 N Senate Ave., IGCN-Rm. N-642 Indianapolis, IN 46204-2216 317-233-2061

From: Trent Newport [mailto:tnewport@crossroadengineers.com]
Sent: Wednesday, December 17, 2014 12:40 PM
To: Carpenter, Patrick A; Muench, Tim; 'Mroczka, Gary'
Cc: Leitnerassoc@aol.com
Subject: RE: US 31 / SR 28 Interchange: Sherril's Rest Sign

Patrick,

Just wanted to check in on status of your talks with the owner about this sign. I understand that a semi hit the sign recently and it is now on the ground and damaged but not sure to what extent.

Thanks,

Trent E. Newport, P.E., L.S. CrossRoad Engineers, P.C. 3417 Sherman Drive Beech Grove, Indiana 46107 (317) 780-1555 Ext. 114 (317) 780-6525 Fax tnewport@crossroadengineers.com

From: Carpenter, Patrick A [mailto:PACarpenter@indot.IN.gov]
Sent: Wednesday, November 19, 2014 10:30 AM
To: Muench, Tim; 'Trent Newport'; 'Mroczka, Gary'
Subject: RE: US 31 / SR 28 Interchange: Sherril's Rest Sign

I plan on reaching out to the owners, but haven't done so yet. I will put this on my to-do list for today so I don't let it slip further.

Trent-can you please send me the contact info for Mr. Sherrill, I have the info for Ms. Neff.

Thank you,

Patrick Carpenter Manager, Cultural Resources Office Environmental Services Indiana Department of Transportation 100 N Senate Ave., IGCN-Rm. N-642 Indianapolis, IN 46204-2216 317-233-2061

From: Muench, Tim
Sent: Wednesday, November 19, 2014 10:21 AM
To: 'Trent Newport'; 'Mroczka, Gary'; Carpenter, Patrick A
Subject: RE: US 31 / SR 28 Interchange: Sherril's Rest Sign

Have the owners decided if they are going to keep the 2 signs? Our environmental people want to know.

Thanks,

#### **Tim Muench**

Project Manager 100 N Senate Ave. IGCN Rm. 642 Indianapolis, Indiana 46143 Office: (317) 232-5245 Cell: (317) 937-8431 Email: tmuench@indot.in.gov

From: Trent Newport [mailto:tnewport@crossroadengineers.com] Sent: Monday, October 27, 2014 1:53 PM To: 'Mroczka, Gary'; Carpenter, Patrick A Cc: Muench, Tim Subject: RE: US 31 / SR 28 Interchange: Sherril's Rest Sign

Just fyi there are 2 of these signs but the one at the old gas station corner belongs to Mike Sherrill who owns the gas station. If you would like his contact info I can provide it. They have both talked about keeping the signs.

Thanks,

Trent E. Newport, P.E., L.S. CrossRoad Engineers, P.C. 3417 Sherman Drive Beech Grove, Indiana 46107 (317) 780-1555 Ext. 114 (317) 780-6525 Fax Shaun Miller Archaeological Team Lead INDOT, Cultural Resources Office smiller@indot.in.gov (317) 233-6795

From: Miller, Shaun (INDOT) Sent: Monday, December 29, 2014 1:36 PM To: 'Jane Harper' Cc: Muench, Tim Subject: RE: US31 SR28 Artifacts

#### Dear Ms. Harper,

Tim Muench informed me of the Tipton County Historical Society's interest in obtaining artifacts recovered during archaeological fieldwork for the proposed US 31 and SR 28 interchange project. INDOT is obligated to curate the artifacts at a qualified curation facility within the state. Currently, we curate artifacts with Applied Anthropological Laboratories (AAL) at Ball State University in Muncie. Once the artifacts have been logged in and catalogued at AAL the historic society may request artifacts be loaned to the society for a period of time. This loan is to be worked out between the historic society and AAL; INDOT will not take part in the decision. We are still conducting some archaeological fieldwork for the project so the artifacts probably won't be turned over to AAL until later in 2015. If you wish, I can let you know when the artifacts have been transferred to AAL and provide you with the name of the person to contact in order to request artifacts from the US 31/SR 28 project.

Thank you,

Shaun Miller Archaeological Team Lead INDOT, Cultural Resources Office <u>smiller@indot.in.gov</u> (317) 233-6795

From: Muench, Tim Sent: Tuesday, December 23, 2014 8:24 AM To: Miller, Shaun (INDOT) Cc: 'Jane Harper' Subject: US31 SR28 Artifacts

Shawn,

Please respond to Jane Harper about the process of handling the artifacts found on the US31 SR28 Interchange project.

Thank you,

#### **Tim Muench**

Project Manager 100 N Senate Ave. IGCN Rm. 642 Indianapolis, Indiana 46143 Office: (317) 232-5245 Cell: (317) 937-8431 Email: tmuench@indot.in.gov

From: Jane Harper [mailto:jane.f.harper@hotmail.com] Sent: Monday, December 22, 2014 6:56 PM To: Muench, Tim Subject: Re: Public Hearing

Tim....thx for the response. Mike Kelley is on the Historical Society and that board is interested in the "artifacts" .do they just need to submit a letter by the 29th? Was anything else found other than the pottery?

Sent from my Verizon Wireless 4G LTE DROID

Michael R. Pence, Governor Cameron F. Clark, Director



Division of Historic Preservation & Archaeology•402 W. Washington Street, W274 · Indianapolis, IN 46204-2739 Phone 317-232-1646•Fax 317-232-0693 · dhpa@dnr.IN.gov



December 18, 2014

Richard Marquis Administrator, Indiana Division Federal Highway Administration 575 North Pennsylvania Street, Room 254 Indianapolis, Indiana 46204

Federal Agency: Federal Highway Administration ("FHWA")

Re: Finding of Adverse Effect, with supporting documentation, and November 21, 2014, draft memorandum of agreement for the New US 31 Interchange at SR 28, Jefferson and Cicero Townships, Tipton County, Indiana (Des. No. 1382317; DHPA No. 16743)

Dear Mr. Marquis:

Pursuant to Section 106 of the National Historic Preservation Act (16 U.S.C. § 470f) and 36 C.F.R. Part 800, the staff of the Indiana State Historic Preservation Officer has reviewed the enclosures with INDOT's letter dated November 24, 2014, and received the same day, for the above indicated project in Tipton County, Indiana.

We appreciate INDOT's willingness to try to find an organization or institution that would be willing to accept and display the two signs (one along US 31 and the other along SR 28) advertising Sherrill's Restaurant, if neither owner of the signs wishes to retain them and is willing to donate them.

Because Site 12Ti254 is potentially eligible for inclusion in the National Register of Historic Places under Criterion D although its eligibility has not been finally determined—and because Site 12Ti254 lies almost entirely within the project boundaries, we concur with your November 21, 2014, finding of Adverse Effect for this Federal undertaking.

Thank you for providing the November 21, 2014, draft of a memorandum of agreement ("MOA") for this project. We are satisfied with the mitigation proposed in the draft MOA.

For the benefit of other consulting parties and the public, the 36 C.F.R. Part 800 regulations governing the Section 106 process can be found on the Internet at www.achp.gov.

If you have questions about archaeological issues, please contact Mitch Zoll at (317) 232-3492 or mzoll@dnr.IN.gov. Questions about above-ground properties, such as buildings or structures, should be directed to John Carr at (317) 233-1949 or jcarr@dnr.IN.gov.

In all future correspondence regarding the New US 31 Interchange at SR 28 in Tipton County, please continue to refer to DHPA 16743.

Very truly yours,

At X. Jull

Mitchell K. Zolf Deputy State Historic Preservation Officer

E-24

Richard Marquis December DATE, 2014 Page 2

MKZ:JLC:mkz

cc: Patrick Carpenter, Indiana Department of Transportation

erne: Lawrence Heil, P.E., Federal Highway Administration, Indiana Division Patrick Carpenter, Indiana Department of Transportation Mary Kennedy, Indiana Department of Transportation Anuradha Kumar, Indiana Department of Transportation Shaun Miller, Indiana Department of Transportation Shirley Clark, Indiana Department of Transportation Board of Commissioners of Tipton County, c/o Amanda Inman, Tipton County Auditor Tipton County Historical Society Indiana Landmarks, Central Regional Office

D-81

From:	LHEIL@dot.gov
To:	ngabriel@achp.gov
Cc:	Laswell, Jeffrey; michelle.allen@dot.gov; Joyce.Newland@dot.gov
Subject:	FW: INDOT SR 28 & US 31 Interchange Construction Project Tipton County, Indiana Des. No. 1382317
Date:	Monday, December 01, 2014 2:56:58 PM

Najah,

Following is the Adverse Effect finding that was issued for the subject interchange to all consulting parties. There is no controversy associated with the project as it is upgrading an existing at-grade intersection to an interchange. The MOA will commit to securing the information from the archeological site as needed to address SHPO desires. The associated documents can be downloaded by going to the site referenced below and entering the Des. No. 1382317 to bring up the associated documents. We are transitioning to doing 106 consultation online. Please get back to me within 15 days should ACHP elect to join consultation. Otherwise, I will forward the MOA to you once it is executed.

Thanks!!

Larry Heil FHWA Indiana Division

From: Laswell, Jeffrey [mailto:JLaswell@indot.IN.gov]
Sent: Monday, December 01, 2014 2:23 PM
To: Heil, Larry (FHWA)
Subject: INDOT SR 28 & US 31 Interchange Construction Project Tipton County, Indiana Des. No. 1382317

RE:	Route No.:	US 31 & SR 28
	Location:	Jefferson and Cicero Townships, Tipton County, Indiana
	Des No.:	1382317
	Project Name:	New Interchange Construction

The Indiana Department of Transportation (INDOT) intends to proceed with a project near Tetersburg, to construct a new interchange at the intersection of SR 28 and US 31 within Jefferson and Cicero Townships, Tipton County Indiana. As this project is receiving funding from the Federal Highway Administration (FHWA), it is subject to a Section 106 review.

Efforts to identify historic properties are detailed in the Historic Property Report (HPR) (Kumar, 09/09/14) and an Archaeological Records Check and Reconnaissance Report (Laswell, 11/05/2014).

Section 106 of the National Historic Preservation Act requires Federal agencies to take into account the effects of their undertakings on historic properties. The following agencies/individuals are being invited to be consulting parties: Indiana SHPO; Indiana Landmarks—Central Regional Office; Tipton County Historical Society; and the Tipton County Commissioners. A hard copy of the attached early coordination letter was mailed to all identified consulting parties on September 19, 2014. Besides, the Indiana SHPO has also been provided with a hard copy of the HPR, Finding of adverse effect, 800.11 documentation and the Archaeology Report for review and comments.

A public notice will be published in the Tipton County Tribune on Wednesday, November 26, 2014 with the end of the comment period Monday, December 29, 2014.

INDOT, acting on FHWA's behalf has determined that a Finding of adverse effect is appropriate for this undertaking because one historic property, an archeological site potentially eligible for listing in the National Register of Historic Places, is present within the area of potential effects and would be adversely impacted by the project. In accordance with the National Historic Preservation Act, the views of the public are being sought regarding the effect of the proposed project on the historic elements as per 36 CFR 800.2(d), 800.3(e) and 800.6(a)(4). The HPR, Early Coordination letter, the Finding of adverse effect, and 800.11 documentation (including a summary of the archaeological documentation) can be found at the IN-SCOPE website located at the following link <a href="http://netservices.indot.in.gov/Section106Documents11g">http://netservices.indot.in.gov/Section106Documents11g</a>

The Des No. is the most efficient search term, once in IN-SCOPE.

Please review the documents located in IN-SCOPE and respond with your comments on any historic resource impacts incurred as a result of this project so that an environmental report can be completed. We also welcome your related opinions and other input to be considered in the preparation of the environmental document.

As specified in 36 CFR 800.5(c), consulting parties have 30 days from receipt of this documentation to review and comment on the finding. If we do not receive your response within thirty (30) days, it will then be assumed that your agency or organization feels that there will be no significant effects as a result of this project or that you wish to offer no opinions concerning this project and, therefore, you will not receive any further information on the project unless the scope of work changes. If you prefer to receive paper copies of these documents please call or email Mr. Jeff Laswell of this office at <u>jlaswell@indot.in.gov</u> or (317) 233-2093.

Feel free to contact Ms. Anuradha Kumar at <u>akumar@indot.in.gov</u> or (317) 234-5168 if you have any questions regarding above-ground buildings or structures.

Thank you in advance for your input.

Jeffrey Laswell Archaeologist INDOT Environmental Services Cultural Resources Office 100 N. Senate Ave. IGCN - Room N642 Indianapolis, Indiana 46204-2216 (317) 233-2093



December 23, 2014

Mr. Larry Heil Air Quality/Environmental Specialist Federal Highway Administration Indiana Division 575 North Pennsylvania Street, Room 254 Indianapolis, IN 46204

Ref: Proposed SR 28 & US 31 Interchange Construction Project Tipton County, Indiana Des. No. 1382317

Dear Mr. Heil:

The Advisory Council on Historic Preservation (ACHP) has received your notification and supporting documentation regarding the adverse effects of the referenced undertaking on a property or properties listed or eligible for listing in the National Register of Historic Places. Based upon the information provided, we have concluded that Appendix A, *Criteria for Council Involvement in Reviewing Individual Section 106 Cases*, of our regulations, "Protection of Historic Properties" (36 CFR Part 800), does not apply to this undertaking. Accordingly, we do not believe that our participation in the consultation to resolve adverse effects is needed. However, if we receive a request for participation from the State Historic Preservation Officer (SHPO), Tribal Historic Preservation Officer (THPO), affected Indian tribe, a consulting party, or other party, we may reconsider this decision. Additionally, should circumstances change, and it is determined that our participation is needed to conclude the consultation process, please notify us.

Pursuant to 36 CFR §800.6(b)(1)(iv), you will need to file the final Memorandum of Agreement (MOA), developed in consultation with the Indiana State Historic Preservation Office (SHPO), and any other consulting parties, and related documentation with the ACHP at the conclusion of the consultation process. The filing of the MOA, and supporting documentation with the ACHP is required in order to complete the requirements of Section 106 of the National Historic Preservation Act.

Thank you for providing us with the notification of adverse effect. If you have any questions or require further assistance, please contact Mr. Chris Wilson at 202-517-0229 or via e-mail at cwilson@achp.gov.

Sincerely,

a Shavio Johnson

LaShavio Johnson Historic Preservation Technician Office of Federal Agency Programs

E-28

ADVISORY COUNCIL ON HISTORIC PRESERVATION

401 F Street NW, Suite 308 • Washington, DC 20001-2637 Phone: 202-517-0200 • Fax: 202-517-6381 • achp@achp.gov • www.achp.gov

# L344

# LEGAL NOTIO

PUBLIC NOTICE 1282317 New US 31 Interchange **Construction at SR 28** Jefferson and Cicero Townsh Tipton County, Indiana The Indiana Department Transportation (INDOT) intend

Transportation (INDOT) intend proceed with a new interchange struction project located on US 3 SR 28, in Jefferson and Ci Townships of Tipton County, Indi The federal involvement in the pr is funding received from the Fee Highway Administration (FHWA).

The purpose of the project accommodate the anticipated accommodate the anticipated crease in commuter and truck t along the US 31 corridor, espe-with the establishment of the fi Chrysler Tipton Transmission Pla the former Getrag facility at the n east corner of US 31 and SR 26 east corner of US 31 and SR 28 is section, while advancing ong efforts to remove stoplights on highway between Indianapolis South Bend. Specifically, the posed project will include a bridg carry SR 28 over US 31, on- and ramps, road widening, turn la added travel lanes on SR 28 and access road/parking area to Tu Cernetery. The proposed pro-includes approximately 48.6 acr new-permanent, temporary and e new-permanent, temporary and e ing right-of-way. Due to the size scope of the proposed project, a ber of commercial and residentia locations are also planned as pa

locations are also planned as pa this project. INDOT, acting on FHWA's be has determined that an "Adv Effect" finding is appropriate for undertaking because one his property, an archeological site pc tially eligible for listing in the Nati Register of Historic Places, is pre-within the area of outential effects within the area of potential effects would be adversely impacted by project. In accordance with National Historic Preservation Ac views of the public are being so regarding the effect of the prop project on the historic elements a a CFR 800.2(d), 800.3(e) 800.6(a)(4). Pursuant to 36 800.6(a)(4). Hursuant to 36 800.6(a)(4), the documentation si fied in 36 CFR 800.11(e) is avaii for inspection at INDOT Environr tal Services, in Indianapolis of accessing INDOT's Section 106 do accessing indor's section for a ment posting website IN-SCOP http://netservices.indot.in.gov/Ser 106Documents/Default.aspx. documentation serves as the basi the "Adverse Effect" finding. views of the public on this finding are being sought.

penter@indot.in.gov. PUBLISH: November 26, 2014 L344

hspaxlp

		FED ID#1-35-	0293044-00	D
			1	
a la		1		
		20		
ard of Accounts . Transportation,		Tipton Co. PO Box 248	Tribune	orm No. 99P (Rev. 200 : Dr.
(Governmental Unit)		Tipton, IN	46072	
iptonCounty, Indian	PUBLISHER'S			
r (Must not exceed two actua e than four solid lines of the t ment is set) – number of equ	ype in which the body	of the		
er of lines er of lines of lines mber of lines in notice			77	0
er of lines er of lines of lines mber of lines in notice F CHARGES 1 columns wide equals 7. r line rges for notices containing ru	7 equivalent lines at le or tabular work (50			\$2936
er of lines er of lines of lines mber of lines in notice F CHARGES 1 columns wide equals 7. r line rges for notices containing ru	7 equivalent lines at le or tabular work (50			
er of lines er of lines of lines mber of lines in notice F CHARGES 1 columns wide equals 7. r line rges for notices containing ru amount) tra proofs of publication (\$1.0	7 equivalent lines at le or tabular work (50 0 for each proof in exc			\$2936

Please reply to the following address no later than Monday, December 29, 2014 to Patrick Carpenter, INDOT Environmental Services, 100 N. Senate Avenue, IGCN 642, Indianapolis, IN 46204, Phone: 317-233-2061, Email: pacar-penter@indot in gov

November 27, 2014 Date .....  Robert Nash .....

Publisher Title

D-85

-

# **APPENDIX F**

HISTORIC PROPERTIES REPORT & ARCHAEOLOGICAL REPORT

**RELEVANT PAGES** 

# **HISTORIC PROPERTY REPORT**

# Des. No. 1382317 New US 31 Interchange at SR 28 Jefferson and Cicero Townships, Tipton County, Indiana



Looking northwest at US 31 & SR 28 Intersection.

**Prepared by:** 

Anuradha V. Kumar Cultural Resources Section Environmental Services Indiana Department of Transportation 100 N. Senate Ave. IGCN, Room N642 Indianapolis, IN 46204 akumar@indot.in.gov

September 9, 2014

# **Executive Summary**

This Historic Property Report (HPR) documents the identification and evaluation efforts for properties included in the Area of Potential Effects (APE) for a project proposed by the Indiana Department of Transportation (INDOT) involving the construction of a new US 31 interchange at SR 28 near the Chrysler Tipton Transmission Plant in Cicero Township of Tipton County, Indiana.

Architectural historians, meeting or exceeding the Secretary of Interior's standards for Section 106 work, identified and evaluated above-ground resources within the project's APE in accordance with Section 106 of the National Historic Preservation Act (NHPA) of 1966, as amended, and 36 CFR Part 800 (Revised January 2001), the Final Rule of Revision of Current Regulations, dated December 12, 2000, and incorporating amendments effective August 5, 2004.

As a result of the NHPA, as amended, and CFR Part 800 (Revised January 2001), federal agencies are required to take into account the impact of federal undertakings upon historic properties in the area of the undertaking. Historic properties include buildings, structures, sites, objects, and/or districts included in or eligible for inclusion in the National Register of Historic Places. As this project is receiving funding from the Federal Highway Administration (FHWA), it is subject to a Section 106 review.

The identification and evaluation efforts undertaken for this project revealed that the APE of the proposed project does not include any properties currently listed in or eligible for inclusion in the National Register of Historic Places (NRHP) or the Indiana Register of Historic Sites and Structures (IRHSS).

# **Conclusions**

The proposed project is located at the intersection of US 31 and SR 28 in Jefferson and Cicero townships of Tipton County, Indiana. Given the nature of the project, a rather large APE was drawn extending 0.35 miles in all direction from the project limits along US 31 and R 28.

Literature review and a records check at the DHPA indicated that the APE of the proposed project did not contain any property currently listed in the NRHP or the IRHSS. The IHSSI survey, however, indicated the there were five properties (IHSSI #159-309-15038; IHSSI #159-309-15039; IHSSI #159-309-15040; IHSSI #159-630-20045; IHSSI #159-630-20046) rated as "Contributing" and one property (IHSSI #159-309-15037) rated as "Notable" in the IHSSI system, which were located within the APE of the proposed project. None of these properties were recommended eligible for the NRHP because they lacked sufficient integrity to convey architectural and historical significance.

Also, fieldwork and documentary research undertaken for this project also resulted in the identification of five additional properties within the project's APE, which were not included in the IHSSI survey, but met/or would be meeting the 50-year age criteria required for NRHP eligibility evaluation at the time of the letting of the project in 2015. However, the examination and evaluation of these properties indicated that none of them retained sufficient integrity to warrant a "Contributing" rating per the system established for the IHSSI survey. These properties have undergone significant alterations, such as replacement of most original materials and large or unsympathetic additions, which results in them being considered as "Non Contributing". They were, therefore, not evaluated further for NRHP eligibility in this report.

In other words, it is the conclusion of this HPR that there are no NRHP listed or eligible above-ground resources located within the APE of this proposed project.

# An Archeological Records Check and Phase Ia Field Reconnaissance Report: New US 31 Interchange at SR 28 Tipton County, Indiana (Des. No. 1382317)

Jeff Laswell Principal Investigator

Prepared by Jeff Laswell

With Contributions By Anuradha V. Kumar and Cameron Hicks



Prepared for:

Tim Muench, Project Manager Indiana Department of Transportation 100 N Senate Avenue Indianapolis, Indiana 46204

November 5, 2014

## **Cultural Resources Office**

Environmental Services Indiana Department of Transportation 100 North Senate Avenue, N642 Indianapolis, Indiana 46204 (317) 233-2093

#### MANAGEMENT SUMMARY

In response to a request from the Indiana Department of Transportation, Project Management, an archaeological records check and Phase Ia field reconnaissance has been conducted for the construction of a new interchange on US 31 at SR 28 in Tipton County, Indiana. The proposed project will include a bridge to carry SR 28 over US 31, on- and off-ramps, road widening, turn lanes, added travel lanes on SR 28 and an access road/parking area to Tucker Cemetery. Due to the size and scope of the proposed project, a number of commercial and residential re-locations are also part of this project. The proposed project (INDOT Des. No. 1382317) includes approximately 48.6ac (19.6 ha) of new-permanent, temporary and existing right-of-way (r/w). However, in order to accommodate any future changes in design, the survey area encompassed 64 ac (25.9 ha).

The objective of this archaeological investigation was to locate record and assess all archaeological historic and prehistoric resources within the project area pursuant to Section 106 of the National Historic Preservation Act (NHPA) of 1966, as stipulated by 36 CFR Part 800 and the Indiana Historic Preservation Act (IC 14-21-1). All archaeological resources were evaluated with respect to the criteria set forth under Section 101 (National Register of Historic Places [NRHP]) of the NHPA and IC 14-21-1-9 (Indiana Register of Historic Sites and Structures [IRHSS]). The archaeological investigation was performed under the supervision of personnel from the Indiana Department of Transportation, Cultural Resources Office (INDOT, CRO) who meet the Secretary of Interior's Professional Qualification Standards as per 36 CFR Part 61.

Jeff Laswell, Matt Coon, David Moffatt and Shaun Miller of INDOT, CRO conducted a Phase Ia field reconnaissance on August 19 – September 24, 2014. The survey area was subject to both pedestrian survey and shovel testing in accordance with IDNR, DHPA (2008) Draft Indiana Archaeological Guidelines and the INDOT Indiana Cultural Resources Manual (2014). The archaeological reconnaissance identified the presence of eight archaeological sites (12Ti249-256) and assessed two previously recorded sites (12Ti163 and 12Ti164) within or adjacent to the proposed project limits. Based upon historic documentation and the results of the Phase Ia field reconnaissance, site 12Ti254 was determined to be potentially eligible under Criterion D of the National Register of Historic Places (NRHP). If site 12Ti254 cannot be avoided by the proposed project, then Phase II testing is recommended in order to assess the significance and integrity of the archaeological deposits. All remaining archaeological sites were found to be ineligible for the NRHP and no further work is recommended. Ground disturbing activities will occur within 100 ft of Tucker Cemetery and an approved cemetery development plan will be required in accordance with IC 14-21-1-26.5. In the event that archaeological deposits or human remains are encountered during the construction phase of the project, all construction activities must cease and an archaeologist from IDNR, DHPA and INDOT, CRO must be notified.

# **APPENDIX G**

Final Memorandum of Agreement (MOA)

## MEMORANDUM OF AGREEMENT BETWEEN THE FEDERAL HIGHWAY ADMINISTRATION AND THE INDIANA STATE HISTORIC PRESERVATION OFFICER SUBMITTED TO THE ADVISORY COUNCIL ON HISTORIC PRESERVATION PURSUANT TO 36 C.F.R. Section 800.6(b)(iv) REGARDING THE NEW US 31 INTERCHANGE CONSTRUCTION AT SR 28 IN JEFFERSON AND CICERO TOWNSHIPS, TIPTON COUNTY, INDIANA DES. NO. 1382317

**WHEREAS** the Federal Highway Administration ("FHWA") proposes to construct a new interchange at SR 28 in Jefferson and Cicero Townships, Tipton County, Indiana; and

**WHEREAS** the FHWA, in consultation with the Indiana State Historic Preservation Officer ("Indiana SHPO"), has defined this interchange construction project area of potential effects ("APE"), as the term defined in 36 C.F.R. Section 800.16(d), to be the area extending approximately 0.85 miles in all directions from the intersection; and

**WHEREAS** the FHWA, in consultation with the Indiana SHPO, has found that archaeological site 12-Ti-254 is within the area of potential effects; and

**WHEREAS** the FHWA, in consultation with the Indiana SHPO, has determined, pursuant to 36 C.F.R. Section 800.4(c), that archaeological site 12-Ti-254 is potentially eligible for inclusion in the National Register of Historic Places (National Register); and

**WHEREAS** the FHWA, in consultation with the Indiana SHPO, has determined pursuant to 36 C.F.R. Section 800.5(a) that the interchange construction project at US 31 and SR 28 will have an adverse effect on archaeological site 12-Ti-254; and

**WHEREAS** the FHWA has consulted with the Indiana SHPO in accordance with Section 106 of the National Historic Preservation Act (16 U.S.C. 470f) and its implementing regulations (36 C.F.R. Section 800) to resolve the adverse effect on archaeological site 12-Ti-254; and

**WHEREAS** the public was given an opportunity to comment on the undertaking's adverse effect in a notice published on November 26, 2014 in the Tipton County Tribune; and

**WHEREAS** the FHWA has notified the Advisory Council on Historic Preservation ("Council") of the adverse effect and invited the Council's participation in the project, pursuant to 36 CFR Section 800.6(a)(1), in a letter dated December 1, 2014; and

**WHEREAS** the Council declined to participate in consultation in a letter dated December 23, 2014; and

**WHEREAS** the FHWA, in consultation with the Indiana SHPO, has invited the Indiana Department of Transportation ("INDOT") to participate in the consultation and to become a signatory to this memorandum of agreement; and

**WHEREAS** the FHWA has consulted with the Indiana SHPO in accordance with Section 106 of the National Historic Preservation Act (16 U.S.C. 470f) and its implementing regulations (36 C.F.R. Part 800) concerning the scope of work as presented in the materials and plans dated December 18, 2014 and agreed to proceed with the project as proposed; and

**NOW, THEREFORE**, the FHWA and the Indiana SHPO agree that, upon the submission of a copy of this executed memorandum of agreement, as well as the documentation specified in 36 C.F.R. Section 800.11(e) and (f) to the Council pursuant to 36 C.F.R. Section 800.6[b][1][iv]) and upon the FHWA's approval of the new interchange construction on US 31 at SR 28, the FHWA shall ensure that the following stipulations are implemented in order to take into account the effect of the new interchange construction on US 31 at SR 28 on historic properties.

# I. MITIGATION STIPULATIONS

- A. The Phase Ia archaeological reconnaissance identified one site, 12-Ti-254, recommended as potentially eligible for inclusion on the National Register. Before construction in 2015, Phase II testing shall be performed at the each site to determine eligibility. If the site is determined eligible for inclusion on the National Register, Phase III data recovery shall be conducted to mitigate for project impacts to the site.
- B. No less than 10% of the site as defined by the Phase Ia survey shall be tested during Phase II investigations; Phase III data recovery, if required, shall excavate an additional 35% in addition to the Phase II 10% of the site area as mitigation.
- C. Prior to fieldwork, an archaeological work plan outlining the methodologies to be followed during Phase II and Phase III investigations shall be submitted to the Indiana Department of Natural Resources, Division of Historic Preservation and Archaeology for approval under IC-14-21-1-25.
- D. A report of investigations detailing all archaeological investigations shall be provided to SHPO for their approval within six (6) months after fieldwork ends. All cultural material shall be curated at Applied Anthropology Laboratories, Ball State University, Muncie, Indiana.
- E. Prior to construction in 2015, a Phase Ia field reconnaissance will be conducted for an approximate 10 acre parcel subject to acquisition that was added after the 2014 Phase Ia reconnaissance was complete (see Appendix A:6 in the 800.11 documentation for specific location).
- F. All archaeological investigations shall be conducted according to the Secretary of the Interior's Standards and Guidelines for Archaeology, Indiana Code 14-21-1, 312 IAC 21, 312 IAC 22, and the most current *Guidebook for Indiana Historic Sites and Structures Inventory Archaeological Sites*.
- G. If any human remains are encountered during the project, work shall cease in the immediate area and the human remains left undisturbed. The FHWA will contact the county coroner and law enforcement officials immediately, and the discovery must be reported to the Indiana SHPO within two (2) business days. The discovery must be treated in accordance with IC 14-21-1 and 312 IAC 22. If the remains are determined to be Native American, the FHWA will notify the appropriate Federally recognized Indian

Tribes, and the Indiana SHPO will provide notice to the Native American Affairs Commission as per IC 14-21-1-25.5. Work at this site shall not resume until a plan for the treatment of the human remains is developed and approved in consultation with the Indiana SHPO, the INDOT Cultural Resources Office, and any appropriate consulting parties. The plan will comply with IC 14-21-1, 312 IAC 22, the most current *Guidebook for Indiana Historic Sites and Structures Inventory – Archaeological Sites*, and all other appropriate Federal and State guidelines, statutes, rules, and regulations.

H. In ensuring that any human remains and grave goods identified are treated in a sensitive, respectful, and careful manner, FHWA shall be guided by the Council's "Policy Statement Regarding Treatment of Human Remains and Grave Goods" (February 23, 2007), the Native American Graves Protections and Repatriation Act ("NAGPRA") regulations set forth in 43 CFR 10, and other guidelines as appropriate.

### **II. OBJECTION RESOLUTION PROVISION**

Disagreement and misunderstanding about how this memorandum of agreement is or is not being implemented shall be resolved in the following manner:

- A. If the Indiana SHPO or any invited signatory to this memorandum of agreement should object in writing to the FHWA regarding any action carried out or proposed with respect to the construction of the US 31 and SR 28 interchange or implementation of this memorandum of agreement, then the FHWA shall consult with the objecting party to resolve this objection. If after such consultation the FHWA determines that the objection cannot be resolved through consultation, then the FHWA shall forward all documentation relevant to the objection to the Council, including the FHWA's proposed response to the objection. Within 45 days after receipt of all pertinent documentation, the Council shall exercise one of the following options:
  - i. Provide the FHWA with a staff-level recommendation, which the FHWA shall take into account in reaching a final decision regarding its response to the objection; or
  - ii. Notify the FHWA that the objection will be referred for formal comment pursuant to 36 C.F.R. Section 800.7(c), and proceed to refer the objection and comment. The FHWA shall take into account the Council's comments in reaching a final decision regarding its response to the objection.
- B. If comments or recommendations from the Council are provided in accordance with this stipulation, then the FHWA shall take into account any Council comment or recommendations provided in accordance with this stipulation with reference only to the subject of the objection. The FHWA's responsibility to carry out all actions under the memorandum of agreement that are not the subjects of the objection shall remain unchanged.

## III. POST REVIEW DISCOVERY

In the event that one or more historic properties--other than archaeological site 12-Ti-254 are discovered or that unanticipated effects on historic properties are found during the implementation of this memorandum of agreement, the FHWA shall follow the procedure

specified in 36 C.F.R. Section 800.13, as well as and IC 14-21-1-27 and IC 14-21-1-29, by stopping work in the immediate area and informing the Indiana SHPO and the INDOT Cultural Resources Office of such unanticipated discoveries or effects within two (2) business days. Any necessary archaeological investigations will be conducted according to the provisions of IC 14-21-1 and 312 IAC 21, 312 IAC 22 and the most current *Guidebook for Indiana Historic Sites and Structures Inventory – Archaeological Sites*.

# **IV. AMENDMENT**

Any signatory to this memorandum of agreement may request that it be amended, whereupon the parties shall consult to consider the proposed amendment. 36 C.F.R. 800.6(c)(7) shall govern the execution of any such amendment.

# V. TERMINATION

- A. If the terms of this memorandum of agreement have not been implemented by December 31, 2016 then this memorandum of agreement shall be considered null and void. In such an event, the FHWA shall so notify the parties to this memorandum of agreement and, if it chooses to continue with the construction of the US 31 interchange at SR 28, then it shall reinitiate review of the construction of the US 31 and SR 28 interchange in accordance with 36 C.F.R. Sections 800.3 through 800.7.
- B. Any signatory to the memorandum of agreement may terminate it by providing thirty (30) days notice to the other parties, provided that the parties shall consult during the period prior to termination to seek agreement on amendments or other actions that would avoid termination. In the event of termination, the FHWA shall comply with 36 C.F.R. Sections 800.3 through 800.7 with regard to the review of the US 31 and SR 28 interchange construction.
- C. In the event that the FHWA does not carry out the terms of this memorandum of agreement, the FHWA shall comply with 36 C.F.R. Sections 800.3 through 800.7 with regard to the review of the US 31 and SR 28 interchange construction.

The execution of this memorandum of agreement by the FWHA, the Indiana SHPO, and the Indiana Department of Transportation, the submission of it to the Council with the appropriate documentation specified in 36 C.F.R. Section 800.11(e) and (f), and the implementation of its terms evidence that the FHWA has afforded the Council an opportunity to comment on the construction of the US 31 and SR 28 interchange and its effect on historic properties and that the FHWA has taken into account the effects of the construction of the US 31 and the SR 28 interchange on historic properties.

# **SIGNATORIES:** (required): FEDERAL HIGHWAY ADMINISTRATION INDIANA STATE HISTORIC PRESERVATION OFFICER

## **INVITED SIGNATORIES:** INDIANA DEPARTMENT OF TRANSPORTATION

# **REQUIRED SIGNATORY**

FEDERAL HIGHWAY ADMINISTRATION Richard J. Marquis, Division Administrator

Date:

### **REQUIRED SIGNATORY**

### INDIANA STATE HISTORIC PRESERVATION OFFICER

By: MATAM K. Jell Deputy STATE HISTORIC Date: 1/9/2015 Chris Smith, Deputy Director preservation officer By:

Des. No. 1382317 Final MOA, January 6, 2015

D-99

### **INVITED SIGNATORY**

By:

## INDIANA DEPARTMENT OF TRANSPORTATION

Laura Hilden, Environmental Services Director

Date: 162014

 $\frac{1}{2}$ 

US 31 and SR 28 Interchange Project Kempton, Jefferson Township, Tipton County, Indiana INDOT Des. No. (1382317)

Prepared by: Cameron Hicks and Jeff Laswell Cultural Resources Office Environmental Services Indiana Department of Transportation (INDOT) 100 N. Senate Ave. IGCN, Room N642 Indianapolis, IN 46204 November 5, 2014

### PROJECT DESCRIPITION AND CEMETERY LOCATION

The Indiana Department of Transportation (INDOT) is proposing the construction of a new interchange on US 31 at SR 28 in Tipton County, Indiana. The proposed project will include a bridge to carry SR 28 over US 31, on- and off-ramps, road widening, turn lanes, added travel lanes on SR 28 and an access road/parking area to Tucker Cemetery. The project limits are adjacent to the cemetery both east and north of the property, located in the NE ¼ of SE ¼ of NE ¼ of NE ¼ of Section 13 Township 21 North Range 3 East, Jefferson Township, Tipton County, Indiana (Appendix: Figures 1 and 2). Construction activities will occur in undisturbed ground within 100 ft of the cemetery property boundaries; therefore, an approved cemetery development plan is required in accordance with IC 14-21-1-26.5. Currently, access to the cemetery is via an easement through the commercial property to the north (Flamingo Motel). The project will impact this access by acquiring limited access right-of-way and the taking of the easement (Appendix: Figure 3). To mitigate the access, a local service road with a cul-de-sac and drive will be constructed along the north side of the cemetery (Appendix: Figure 4). The local service road will also serve the property west and north of the cemetery and will access SR 28 near the west end of the project. In order to provide an acceleration lane for the northwest loop along southbound US 31 in front of the cemetery, the existing side ditch will be enclosed with a 36" pipe, backfilled with earth and regraded. An existing AT&T fiber optic line exists within the US 31right-of-way and is planned to remain in place. No permanent or temporary right-of-way is planned to be taken from the cemetery (Appendix: Figures 5 and 6).

### **CEMETERY DESCRIPTION**

According to Marla Featherstone, Recorder for Tipton County, an 1855 plat map for Tucker Cemetery described it as beginning in the NE ¼ of the NE ¼ of Section 13 of Township 21N Range 3E, extending west 20 rods, south 8 rods, east 20 rods, and north 8 rods to the place of origin – dimensions being 132 ft. by 330 ft. totaling 1 acre.<sup>1</sup> Generally, the cemetery is bounded by commercial buildings to the north and US 31 to the east, while the surrounding southern and western sides are open farmland. Specifically, the grounds of the cemetery are comprised of a knoll, with the highest part being on the western two-thirds of the property, with a gradual slope downward to road-level on the eastern third (Appendix: Cemetery Photographs). The western boundary of the property slopes downward as well, but less gradually. It appears that the walnut trees which occupy the central area of the knoll were part of an early to mid-twentieth century attempt at improving the property. These mature trees dot the property amongst the headstones.

The cemetery's boundaries are all fairly well-defined by fence-lines on the northern, southern and western sides of the property. The east side, which is closest to US 31, is approximately 18 m (60 ft) from the center-line of the US 31 southbound lane, beginning near the base of the road berm. Toward

<sup>&</sup>lt;sup>1</sup> Marla Featherstone, personal communication, 2013.

US 31 and SR 28 Interchange Project Kempton, Jefferson Township, Tipton County, Indiana INDOT Des. No. (1382317)

this side of the property there is the stump of a cedar tree, which may have at some time signified the eastern extent of burials at 25 m (82 ft) west from the US 31 southbound lane center-line near the base of the slope (Appendix: Figure 7). However, burials located at the base of the slope appear unlikely and were most likely limited to the top of the knoll and the upper portion of the slope. While there are a number of depressions near the base of the knoll at this location, which could signify interments, they are most likely the result of previous tree-falls.

There is not a recorded plot map for Tucker Cemetery, available to the Jefferson Township Trustee (under whose name the property is listed under) or the Tipton County Recorder's Office. It is listed in the Indiana Historic Sites and Structures Inventory as a Contributing site (IHSSI # 159-309-15038, Cemetery Registry ID # CR-80-13).<sup>2</sup> Tucker (also known as Center Grove) Cemetery was established in 1852 and contains the burials of a number of early settlers from the area, with approximately 129 altogether, for which 101 stones are present.<sup>3</sup> It was in use from its establishment until ca.1916 (See Appendix: Partial List of Interments).<sup>4</sup>

The current existing r/w extends 18.3 m (60 ft) west from the center-line of the US 31 southbound lane and the proposed construction limits extend 13.7 m (45 ft) from the same location and direction (Appendix: Figures 5-6). Disturbance from the US 31 road berm extends at least 16 m (52 ft) from center-line and is approximately 3 m (10 ft) in height (Figure 8). Due to the size of the berm, previous disturbance most likely extends at least 2 m (6.5 ft) further west (encompassing all existing r/w [18.3 m – 60 ft] from center-line). A description of soils mapped within the boundaries of the property is presented in Table 1.<sup>5</sup>

Soil	Slope	Drainage	Description
Patton silty clay loam (Pn)	0-2%	poorly drained - hydric	Formed in depressions on till and lake plains
Tuscola, till substratum strawn complex (TuB2)	0-6%	moderately well drained - eroded	Formed on low rises on till and lake plains
Williamstown silt Ioam (WkB)	1-4%	moderately well drained	Formed on rises and slopes on till plains from loamy till

Table 1. Soils within Tucker Cemetery

While the eastern interment boundary of the cemetery is unclear, all construction activities and equipment use, including staging, stockpile, and temporary land use activities will avoid the cemetery and its boundaries and will be limited to existing r/w (18.3 m 60 ft from center-line). Construction disturbance will be limited to 13.7 m (45 ft) from center-line. These stipulations will be added to Project Commitments Database as an added measure to ensure no portions of the cemetery property are impacted as a result of project activities. If during any phase of the construction any buried human remains are disturbed, the Department of Natural Resources must be notified of the discovery within

<sup>&</sup>lt;sup>2</sup> Indiana Landmarks. *Indiana Historic Sites and Structures Inventory, Tipton County Interim Report*. Indiana Landmarks, 2010.

<sup>&</sup>lt;sup>3</sup> State Historic Architectural and Archaeological Research Database. "Cemetery Registry." Accessed August 5, 2013. https://secure.in.gov/apps/dnr/shaard/structural\_surveys.html?\_flowExecutionKey=\_c04ABF4DC-CCE2-3ACD-F751-DBF9271B6542\_k8E1F313E-A629-F562-717A-47CE038B4998.

<sup>&</sup>lt;sup>4</sup> Find a Grave. "Grave Search Results." Accessed August 5, 2013. http://www.findagrave.com/cgibin/fg.cgi?page=gsr&GSsr=41&GScid=87187&.

<sup>&</sup>lt;sup>5</sup> United States Department of Agriculture, Natural Resources Conservation Service

Web Soil Survey. Accessed November 5, 2014 http://websoilsurvey.nrcs.usda.gov

US 31 and SR 28 Interchange Project Kempton, Jefferson Township, Tipton County, Indiana INDOT Des. No. (1382317)

two (2) business days, per IC 14-21-1-27. If human remains or burials are discovered, the relevant state statutes, including IC 23-14 and IC 14-21-1, will be adhered to.

# APPENDIX

## TABLE OF CONTENTS

Project and Cemetery Location Map

Cemetery Location Map, Quadrangle

Proposed Project Design Plans and Cemetery Location

Proposed Project Design Plans and Cemetery Location, Aerial Photograph

Detail of Cemetery and Proposed Plans

Detail of Cemetery and Proposed Plans, Aerial Photograph

Photographs of Cemetery Slope and US 31 Road Berm

Tucker Cemetery Partial List of Burials

Tucker Cemetery Photographs

US 31 and SR 28 Interchange Project Kempton, Jefferson Township, Tipton County, Indiana INDOT Des. No. (1382317)



Figure 1. Location map of project area and Tucker Cemetery

## Tucker Cemetery Development Plan US 31 and SR 28 Interchange Project

US 31 and SR 28 Interchange Project Kempton, Jefferson Township, Tipton County, Indiana INDOT Des. No. (1382317)

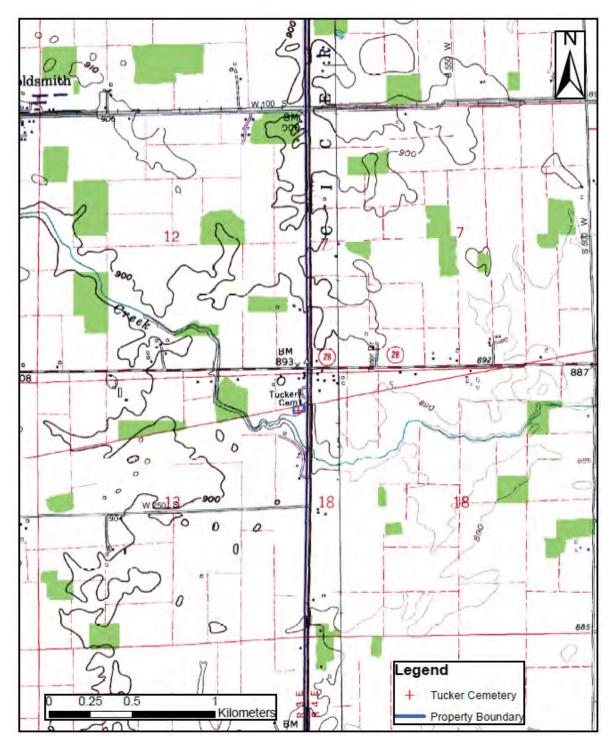


Figure 2. Portions of USGS 7.5' series Kempton and Tipton, Indiana topographic quadrangle showing the location of Tucker Cemetery, just south of the intersection of SR 28 and US 31

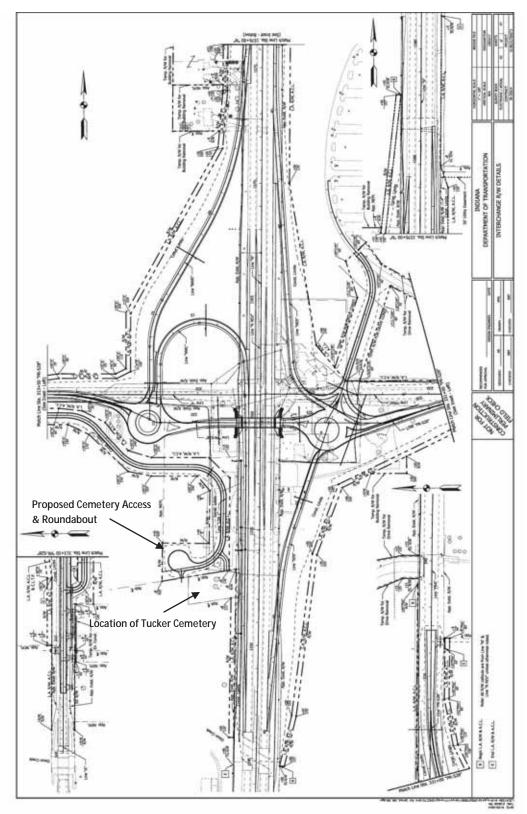


Figure 3. US 31/SR 28 Interchange plans showing location of cemetery in reference to proposed right of way and project area limits



Figure 4. US 31/SR 28 Interchange plans showing location of cemetery in reference to proposed right of way and project area limits over a 2012 aerial photograph

US 31 and SR 28 Interchange Project Kempton, Jefferson Township, Tipton County, Indiana INDOT Des. No. (1382317)

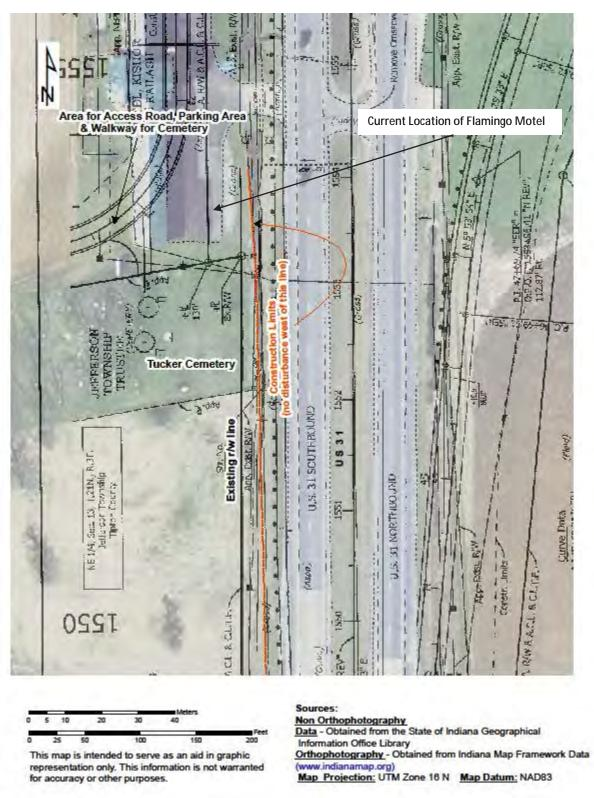




Figure 5. US 31/SR 28 Interchange plans showing detailed location of cemetery in reference to proposed right of way and project area limits over a 2005 aerial photograph





representation only. This information is not warranted for accuracy or other purposes.

Sources: Non Orthophotography Data - Obtained from the State of Indiana Geographical Information Office Library Orthophotography - Obtained from Indiana Map Framework Data (www.indianamap.org) Map Projection: UTM Zone 16 N Map Datum: NAD83

Figure 6. 2005 aerial photograph showing detailed location of cemetery in reference to proposed construction limits and existing r/w line



Figure 7. View of cemetery, facing southwest (cedar stump in foreground)



Figure 8. View of cemetery boundary and road berm in background, facing southeast

US 31 and SR 28 Interchange Project Kempton, Jefferson Township, Tipton County, Indiana INDOT Des. No. (1382317)

### Partial List of Interments (Find-a-Grave.com 2013)

Find A Grave Search Results



http://www.findagrave.com/cgi-bin/fg.cgi?page=gsr&GScid=87187[8/5/2013 10:59:58 AM]

### Find A Grave Search Results

	Tipton County Indiana, USA
Basey, Unknown A. (m) b. unknown d. unknown	Tucker Cemeteny Kempton Tipton County Indiana, USA
Basey, William J. 😭 📾 b. unknown d. Sep. 18, 1865	Tucker Cemetery Kempton Tipton County
Basey, Willis A. (a) b. unknown d. Aug. 28, 1875	Indiana, USA <u>Tucker Cemetery</u> Kempton Tipton County Indiana, USA
Bass, Pvt James Henry Strain b. unknown d. 1875	<u>Tucker Cemetery</u> Kempton Tipton County Indiana, USA
Find Your Ancestors at Genea	
Bennett, Ezekiel 😭 🕼 b. unknown d. Nov. 21, 1880	<u>Tucker Cametery</u> Kempton Tipton County Indiana, USA
Bennett, John A. 🚓 🔐 b. Jan. 18, 1878 d. May 8, 1881	<u>Tucker Cemetery</u> Kempton Tipton County Indiana, USA
Bilby, Infant Son ()) b. unknown d. May 27, 1852	Tucker Cemeteny Kempton Tipton County Indiana, USA
Bilby, Infant son 🚓 🖗 b. unknown d. 1852	<u>Tucker Cemeteny</u> Kempton Tipton County Indiana, USA
Carver, Mollie M. (***) b. unknown d. Nov. 9, 1877	<u>Tucker Cemetery</u> Kempton Tipton County Indiana, USA
Casey, Appola 🖗 b, 1811 d, 1887	<u>Tucker Cemetery</u> Kempton Tipton County Indiana, USA
Christen, Sarah b. 1811 d. 1872	<u>Tucker Cemetery</u> Kempton Tipton County Indiana, USA
Cloud, Bertha (m b. unknown d. Apr. 22, 1884	<u>Tucker Cemetery</u> Kempton Tipton County Indiana, USA
Cloud, Carl (m b. unknown d. Oct. 11, 1889	<u>Tucker Cemetery</u> Kempton Tipton County Indiana, USA
Cloud, James (***) b. 1818 d. 1886	<u>Tucker Cemetery</u> Kempton Tipton County Indiana, USA
Cloud, Myrtle (***) b. unknown d. May 14, 1886	<u>Tucker Cemetery</u> Kempton Tipton County Indiana, USA
Cloud. Ruth A (***) b. 1822 d. 1881	Tucker Cemetery Kempton Tipton County Indiana, USA
<u>Cloud, Thomas H</u> b, 1842 d, Oct. 8, 1862	Tucker Cemetery Kempton Tipton County Indiana, USA
Cloud, Willis A. (m b. unknown d. Nov. 5, 1889	Tucker Cemetery Kempton Tipton County Indiana, USA
Cole, Abraham 😪	Tucker Cemetery

http://www.findagrave.com/cgi-bin/fg.cgi?page=gsr&GScid=87187[8/5/2013 10:59:58 AM]

### Find A Grave Search Results

Kempton Tipton County Indiana, USA
<u>Tucker Cemetery</u> Kempton Tipton County Indiana, USA
<u>Tucker Cemetery</u> Kempton Tipton County Indiana, USA
<u>Tucker Cemetery</u> Kempton Tipton County Indiana, USA
Tucker Cemetery Kempton Tipton County Indiana, USA
Tucker Cemetery Kempton Tipton County Indiana, USA
gyBank 🖛
Records 41 - 80 -
Terms of Use

US 31 and SR 28 Interchange Project Kempton, Jefferson Township, Tipton County, Indiana INDOT Des. No. (1382317)

Find A Grave Search Results



http://www.findagrave.com/cgi-bin/fg.cgi?page=gsr&GSsr=41&GScid=87187&[8/5/2013 11:04:59 AM]

Find A Grave Search Results

the second s	Tipton Count Indiana, US
Gommel, George J. (20) b. unknown d. Jun. 22, 188	6 Tucker Cemeter Kempto Tipton Count Indiana, US
<u>Gommel, John G.</u> b. Feb. 8, 1817 d. May 19,	Tucker Cemetery
<u>Gommel, Regena</u> (m b. Jan. 10, 1829 d. Mar. 10	Tucker Cemetery
<u>Graham, Elijah</u> b. Feb. 7, 1859 d. Jul. 28, 1	.919 Tucker Cemetery Kempto Tipton Count Indiana, US
	Find Your Ancestors at GenealogyBank
<u>Graham, John</u> b. 1831 d. 1881	Tucker Cemetery Kempto Tipton Count Indiana, US
<u>Graham, Mary E</u> b. 1835 d. 1878	Tucker Cemetery Kempto Tipton Count Indiana, US
Graham, Tillman St. b. Sep. 23, 1869 d. Nov. 11	Tucker Cemetery
Hancock, Mary F. (** b. unknown d. Aug. 21, 187	Tucker Cemetery
Hemerie, Fedes b. unknown d. Nov. 15, 187	75 Tucker Cemetery Kempto Tipton Count Indiana, US
Hernerle, John C. (**) b. unknown d. Oct. 22, 187	1 Tucker Cemetery Kempto Tipton Count Indiana, US
Hemerle, Thomas (mb. unknown d. Oct. 25, 187	1 Tucker Cemetery Kempto Tipton Count Indiana, US
<u>Hemerley, Fedes</u> (**) b. 1829 d. 1875	Tucker Cemetery Kempto Tipton Count Indiana, US
Hemerley, Leonard (19) b. 1830 d. 1891	Tucker Cemetery Kempto Tipton Court Indiana, US
Hemmerle, Sarah Anna b. Jan. 29, 1867 d. Oct. 11,	
Houtt, Infant Son (m b. unknown d. Jul. 29, 1876	3 Tocker Cemetery Kempto Tipton Count Indiana, US
Houtt, Infant Son (in) b. unknown d. Jun. 23, 187	7 Tucker Cemetery Kempto Tipton Count Indiana, US
Hulick, Harold R. (1) b. Mar. 12, 1883 d. Aug. 23	Tucker Cemeter
Hulick, Hiawatha (m b. Aug. 22, 1879 d. Dec. 28	Tucker Cemetery
Hulick, Leslie O.	Tucker Cemeters

http://www.findagrave.com/cgi-bin/fg.cgi?page=gsr&GSsr=41&GScid=87187&[8/5/2013 11:04:59 AM]

Find A Grave Search Results

b. Aug. 15, 1873 d. Sep. 11, 1873	Kemptor Tipton County Indiana, USA
Kinder, Marinda 🎉 💮 b. unknown d. unknown	Tucker Cemetery Kemptor Tipton County Indiana, USA
Kinder, Morton 🚓 🔤 b. unknown d. Jul. 15, 1879	Tucker Cemetery Kemptor Tipton County Indiana, USA
Kritsch, Otto A. (19) b. unknown d. Feb. 19, 1885	<u>Tucker Cemetery</u> Kemptor Tipton County Indiana, USA
Little, Jehaliah H Decker (m b. 1808 d. 1884	Tucker Cemetery Kemptor Tipton County Indiana, USA
Little, Joseph 🕵 🔤 b. unknown d. 1873	Tucker Cemetery Kemptor Tipton County Indiana, USA
Find Your And	estors at GenealogyBank 🖛
A	dvertisement
Vital Records Found	
Death Certificates found for Anyone.	Marriage Certificates found for Anyone
Birth Certificates. found for Anyone.	Divorce Certificates found for Anyone
Vital Records for Anyone	Sponsored by Archives
← <u>Records 1 - 40</u>	Records 81 - 120 -
A	ccuracy Disclaimer and Terms of Use

US 31 and SR 28 Interchange Project Kempton, Jefferson Township, Tipton County, Indiana INDOT Des. No. (1382317)

Find A Grave Search Results



http://www.findagrave.com/cgi-bin/fg.cgi?page=gsr&GSsr=81&GScid=87187&[8/5/2013 11:05:49 AM]

### Find A Grave Search Results

	Tipton County Indiana, USA
Sewell, Andrew W (	Tucker Cemetery
b. 1838 d. 1866	Kempton Tipton County Indiana, USA
Sewell, Asa (0) b. 1810 d. 1896	<u>Tucker Cemetery</u> Kempton Tipton County Indiana, USA
<u>Sewell, Margaret</u> (m) b. 1812 d. 1864	<u>Tucker Cemetery</u> Kempton Tipton County Indiana, USA
Stanart, Diana A. (** b. unknown d. Jun. 8, 1886	<u>Tucker Cemetery</u> Kempton Tipton County Indiana, USA
Find Your Ancestors at Geneal	
Stoddard, Maggie A. (m	Tucker Cemetery
b. unknown d. Oct. 19, 1880	Kempton Tipton County Indiana, USA
Tetter, Newton N. (a) b. unknown d. Sep. 20, 1874	Tucker Cemetery Kempton
B. BINNOWN D. Bep. 20, 1074	Tipton County Indiana, USA
VanBibber, Allison 😤 📾	Tucker Cemetery Tipton County Indiana, USA
VanBibber, Infant Daughter fr b. unknown d. unknown	<u>Tucker Cemetery</u> Kempton Tipton County Indiana, USA
VanBibber, Infant Daughter Sta b. Feb., 1861 d. unknown	Tucker Cemetery Tipton County Indiana, USA
VanBibber, Lincoln S. Sta b. Jan. 20, 1861 d. Dec. 31, 1863	Tucker Cemetery Tipton County Indiana, USA
VanBibber, Lincoln S. (19 b. unknown d. Dec. 21, 1863	<u>Tucker Cemetery</u> Kempton Tipton County Indiana, USA
VanBibber, Madison (m b. unknown d. May 21, 1867	<u>Tucker Cemetery</u> Kempton Tipton County Indiana, USA
<u>Vanbibber, Maria</u>	Tucker Cemetery Kempton Tipton County Indiana, USA
VanBibber, Maria 55 b. 1793 d. Mar. 24, 1866	<u>Tucker Cemetery</u> Tipton County Indiana, USA
VanBibber, Mary (***) b. 1825 d. 1876	<u>Tucker Cemetery</u> Kempton Tipton County Indiana, USA
VanBibber, Mary Axtell 55 b. Apr. 8, 1825 d. Aug. 30, 1876	Tucker Cemetery Tipton County Indiana, USA
VanBibber, Merritt 🕵 b. Jul. 22, 1820 d. Dec. 12, 1895	<u>Tucker Cemetery</u> Tipton County Indiana, USA
VanBibber, Merritt (m b. 1820 d. 1895	<u>Tucker Cemetery</u> Kempton Tipton County Indiana, USA
VanBuskirk, Dillard (*) b. 1818 d. 1909	Tucker Cemetery Kempton Tipton County Indiana, USA
VanBuskirk, George W. (1) b. unknown d. Apr. 4, 1864	Indiana, USA <u>Tucker Cemetery</u> Kempton Tipton County

http://www.findagrave.com/cgi-bin/fg.cgi?page=gsr&GSsr=81&GScid=87187&[8/5/2013 11:05:49 AM]

### Find A Grave Search Results

		Indiana, USA
VanBuskirk, Horace (m b. unknown d. Sep. 30, 1863		<u>Tucker Cemetery</u> Kempton Tipton County Indiana, USA
<u>VanBuskirk, Joseph</u> b. 1794 d. 1866		<u>Tucker Cemetery</u> Kempton Tipton County Indiana, USA
VanBuskirk, Leah (* b. unknown d. Sep. 22, 1861		<u>Tucker Cemetery</u> Kempton Tipton County Indiana, USA
VanBuskirk, Mary 💏 🕼 b. unknown d. Sep. 27, 1861		<u>Tucker Cemetery</u> Kempton Tipton County Indiana, USA
⇒ E	ind Your Ancestors at Genealo	gyBank 🖛
	Advertisement	
Find Vital Records	Advertisement	
Find Vital Records	Advertisement	
Find Vital Records	Advertisement Loading	
Find Vital Records		Records 121 - 129 →
		Records 121 - 129

US 31 and SR 28 Interchange Project Kempton, Jefferson Township, Tipton County, Indiana INDOT Des. No. (1382317)

Find A Grave Search Results



http://www.findagrave.com/cgi-bin/fg.cgi?page=gsr&GSsr=121&GScid=87187&[8/5/2013 11:06:24 AM]

# **Cemetery Photographs**



View of Tucker Cemetery, facing south, south-west





View of eastern portion of cemetery, facing north. Note depression



View of eastern portion of cemetery, facing south



View of northern boundary of cemetery, facing northwest



Showing stump of cedar tree in eastern portion of cemetery, facing west



Showing southern border of cemetery, facing west



View from northwestern corner of cemetery, facing southeast

Views of a few of the memorials stones present at Tucker Cemetery -representative sample of cemetery's period of use











ca.1910 memorial with multiple interments listed, suggesting it is a substitute for a number of missing individual stones



Michael R. Pence, Governor Cameron F. Clark, Director



## Indiana Department of Natural Resources



Division of Historic Preservation & Archaeology+402 W. Washington Street, W274+Indianapolis, IN 46204-2739 Phone 317-232-1646+Fax 317-232-0693+dhpa@dnr.IN.gov+www.IN.gov/dnr/historic

December 8, 2014

Mr. Jeffery Laswell Cultural Resources Office Environmental Services Indiana Department of Transportation 100 North Senate Avenue, Room N642 Indianapolis, Indiana 46204

**Re:** Cemetery development plan for construction within 100 feet of the Tucker Cemetery, Tipton County, Indiana (Des. No. 1382317)

Mr. Laswell:

Per IC 14-21-1-26.5, the Division of Historic Preservation and Archaeology (DHPA) has reviewed the development plan that you submitted to our office regarding the above project that will involve the proposed road rehabilitation activities within 100 feet of the Tucker Cemetery (Des. No. 1382317), Tipton County, Indiana. The plan you submitted is acceptable, with the following conditions:

1. All proposed road rehabilitation activities and equipment use will take place outside the boundaries of the cemeteries, including staging, stockpile, and temporary land use activities.

2. If during any phase of the proposed activities any buried human remains are disturbed, the Department of Natural Resources must be notified of the discovery within two (2) business days, per IC 14-21-1-27. In that event, please call (317) 232-1646. If human remains or burials are discovered, the relevant state statutes, including IC 23-14 and IC 14-21-1, will be adhered to.

3. If during any phase of the proposed activities any artifacts or burial objects are discovered, ground disturbing activities shall cease, and the Department of Natural Resources will be notified within two business days, per IC 14-21-1-29. In that event, please call (317) 232-1646.

4. Any proposed changes or modifications to this development plan for maintenance activities within 100 feet of the cemeteries shall be submitted to the DHPA in writing (e-mail is acceptable) for review and comment prior to implementation.

5. This approved cemetery development plan is not transferable.

If you have any questions regarding this matter, please do not hesitate to contact Mitch Zoll at (317) 232-3492 or mzoll@dnr.in.gov.

Very truly yours, Mitchell K. Zoll, Director Division of Historic Preservation & Archaeology

MKZ:mkz

From: Zoll, Mitchell K
Sent: Wednesday, February 04, 2015 1:55 PM
To: Laswell, Jeffrey
Subject: RE: Tucker Cemetery Development Plan Des No 1382317; US 31 / SR 28 Interchange in Tipton County

I'm ok with the change. Do you need a letter or will this email work? Mitch

From: Laswell, Jeffrey
Sent: Wednesday, February 04, 2015 1:42 PM
To: Zoll, Mitchell K
Cc: Miller, Shaun (INDOT); Carpenter, Patrick A
Subject: Tucker Cemetery Development Plan Des No 1382317; US 31 / SR 28 Interchange in Tipton County

Mitch,

The PM for the Tipton County project contacted me today concerning the CDP for Tucker Cemetery (please see email chain below). Due to utility relocations, construction activities are proposed beyond the 45' specified within the CDP; however, these activities will not extend beyond existing r/w (60' from center line). The CDP allowed for various construction activities within existing r/w, but we did state that construction disturbance will be limited to the existing road berm, which is now not the case. I have enclosed a map showing the existing r/w limits and the current utility easement (CDP Change). The space between the easement and the existing r/w limits is 10 ft (3 m), which is most likely disturbed from past US 31 road construction. Again, all construction activities will remain outside the cemetery boundaries, we now are requesting the use of all existing r/w. I have also included the CDP and SHPO letter for reference.

"While the eastern interment boundary of the cemetery is unclear, all construction activities and equipment use, including staging, stockpile, and temporary land use activities will avoid the cemetery and its boundaries and will be limited to existing r/w (18.3 m 60 ft from center-line). Construction disturbance will be limited to 13.7 m (45 ft) from center-line."

Please let me know If you have any questions -

Thanks

Jeff

Jeffrey Laswell Archaeologist INDOT Environmental Services Cultural Resources Office 100 N. Senate Ave. IGCN - Room N642 Indianapolis, Indiana 46204-2216 (317) 233-2093

# **Appendix E** State Transportation Improvement Program Status **Air Quality**

The project is was first listed in the State Transportation Improvement Program May 16, 2013 in Amendment # 14-1, as transmitted by INDOT to FHWA in a letter dated via email August 5, 2013, and revised August 12, 2013. It has since been subject to administrative modifications as implementation dates have changed (see next page).

This project falls in an area that is in attainment of all National Ambient Air Quality Standards and is not a project of air quality concern, therefore hot spot analyses for carbon monoxide and particulate matter are not required.

	희원恕 루	Ted Stone McNeil, Michael; Neiswinger, Brad RE: Des# 1323317 Thursday, July 17, 2014 11:34:26	Ted Stone McNell, Michael; Nelswinger, Brad McNell, Michael; Nelswinger, Brad RE: Des# 1382317 Thursday, July 17, 2014 11:34:26 AM								
20	Phase Code	Funding Program	Total	Federal %	Federal Funding Amt.	Match %	Match	2014	2015	2016	2017
	PE	Major New - Consulting	\$1,200,000.00	80.00 %	\$960,000.00 20.00 %	20.00%		\$240,000.00 \$1,200,000.00			
	RW	Major New - ROW	Major New - \$3,000,000.00 ROW		80.00 \$2,400,000.00 20.00 %	20.00		\$600,000.00 \$2,000,000.00 \$1,000,000.00	\$1,000,000.00		
	S	Major New - Construction	Major New - \$9,500,000.00 Construction		80.00 \$7,600,000.00 20.00 \$1,900,000.00	20.00	\$1,900,000.00		\$9,500,000.00		
	PE	Major New - Consulting	\$258,425.00	80.00	\$206,740.00 20.00 %	20.00%	\$51,685.00	\$258,425.00			
	CN	Major New - Construction	Major New - (\$576,000.00) Construction		80.00 (\$460,800.00) 20.00 (\$115,200.00)	20.00%	(\$115,200.00)			(\$576,000.00)	

not	
S	
column	
3	
This	

SPONSORDESSTIPROUTEWORK TYPENAMENAMENAMENAMENAMEIndiana Department0100734Init.SR 28HMA Overlay,Indiana Department0100734Init.SR 28PreventiveInforman Department0100734Init.SR 28PreventiveInforman Department1005346Init.Init.Init.New RoadTipton County1005346Init.Init.Init.Init.												
0100734 Init. SR 28 1005946 Init. IR 1014	LOCATION	DISTRICT MILES	ES FEDERAL CATEGORY	Estimated Cost left to Complete Project*	PROGRAM	PHASE	FEDERAL	МАТСН	2014	2015	2016	2017
0100734 Init. SR 28 1005946 Init. IR 1014												
1005946 Init. IR 1014	From 0.9 mile W of W jct SR 19 to 0.64 mile E of E jct SR 19	Greenfield	1.964 STP		Road Construction	CN	\$333,600.00	\$83,400.00		\$0.00	\$0.00	\$417,000.00
-	CR 560 W rom 2500' North of SR 28 to CR 100 South	Greenfield	0 STP		100% Local Funds	ЪЕ	00.0\$	\$30,000.00	\$30,000.00			
	-		-	_	Group IV Program	Щ	\$120,000.00	\$0.00	\$120,000.00			
					Group IV Program	CN	\$1,040,000.00	\$0.00	00.0\$	\$1,040,000.00		
					100% Local Funds	CN	\$0.00	\$260,000.00	00.0\$	\$260,000.00		
Indiana Department 1173405 Init. PR 31 New Road of Transportation	From 0.11 mi N of CR550N to 0.27 mi S of CR700N	Greenfield	1.5 STP		Major New - Construction	CN	\$294,400.00	\$73,600.00	\$368,000.00			
Indiana Department 1006359 Init. US 31 Small Structure Pipe of Transportation	Pipe 7.483 mi. N. of SR 28 (SS-31-80-155.66L)	Greenfield	SHN 0		Bridge Construction	S	\$61,600.00	\$15,400.00	\$77,000.00			
Indiana Department 1006169 Init. SR 19 HMA Overlay, of Transportation Maintenance	From 0.42 miles S of SR 28(Cicero Creek) to SR 28	Greenfield	.42 STP		Road Construction	CN	\$170,400.00	\$42,600.00			\$0.00	\$213,000.00
Tipton County 1382317 M 02 US 31 New Interchange Construction	e At SR28 in Tipton County	Greenfield	SHN 0		<mark>Major New -</mark> Consulting	<mark>BE</mark>	\$206,740.00	<mark>\$51,685.00</mark>	<mark>\$258,425.00</mark>			
-	-	-		-	Major New - Construction	CN	-\$460,800.00	<mark>-\$115,200.00</mark>			<mark>(\$576,000.00)</mark>	
Comments: PE increased by 258,425 to tot	Comments: PE increased by 258,425 to total of 1,458,425, CN decreased by 576,000 and moved to 16 from 15	0 and moved to 16 from 15										
Tipton County 1382317 A 01 US 31 New Interchange Construction	e At SR28 in Tipton County	Greenfield	<mark>0</mark> On Federal Aid		<mark>Major New -</mark> Consulting	BE	<mark>\$960,000.00</mark>	\$240,000.00	<mark>\$1,200,000.00</mark>			
				-	<mark>Major New - ROW</mark>	RW	\$2,400,000.00	\$600,000.00	\$2,000,000.00	\$1,000,000.00		
					Major New - Construction	CN	\$7,600,000.00	\$1,900,000.00		<mark>\$9,500,000.00</mark>		
Tipton County 1382318 A 18 SR 28 New Br, Comp. Cont. Pres. Conc Bulb T-Beam	Over US31 s.Conc	Greenfield	<mark>0</mark> On Federal Aid		Major New - Construction	CN	<mark>\$2,400,000.00</mark>	\$600,000.00			\$3,000,000.00	
Comments: Add CN in FY 16 to the 14-17 STIP. jw	<mark>17 STIP. jw</mark>											
Tipton County 1382319 A 18 US 31 Signs, Lighting, Signals And Markings	At SR28 in Tipton County Kings	Greenfield	SHN <mark>0</mark>		<mark>Major New -</mark> Construction	CN	<mark>\$400,000.00</mark>	\$100,000.00			<mark>\$500,000.00</mark>	
Comments: Add CN in FY 16 to the 14-17 STIP.jw	17 STIP.jw											
Indiana Department 1400587 A 18 US 31 New Br, Cont. Rc of Transportation Slab	c On northbound exit ramp to SR28	Greenfield	SHN 0		<mark>Major New -</mark> Construction	CN	\$460,800.00	\$115,200.00			<mark>\$576,000.00</mark>	
Comments: Add CN to FY 16 in the 14-17 STIP jw E-5	17 STIP.jw											

\*Estimated Costs left to Complete Project column is for costs that may extend beyond the four years of a STI fiscally constrained and is for information purposes.

<mark>Tipton County</mark>	<mark>1382318</mark>	<mark>A 18</mark>	<mark>SR 28</mark>	New Br, Comp.Cont.Pres.Conc .Bulb T-Beam	Over US31
		comments:	: <mark>Add CN in</mark>	Comments: Add CN in FY 16 to the 14-17 STIP. jw	<mark>w</mark>
<mark>Tipton County</mark>	<mark>1382319</mark>	A 18	<mark>US 31</mark>	<mark>Signs, Lighting,</mark> Signals And Markings	<mark>At SR28 in Tipt</mark> t
		comments:	: <mark>Add CN in</mark>	Comments: Add CN in FY 16 to the 14-17 STIP.jw	×
Indiana Department of Transportation	<mark>1400587</mark>	A 18	<mark>US 31</mark>	<mark>New Br, Cont. Rc</mark> Slab	<mark>On northbound</mark> SR28
E-2	0	omments	: Add CN to	Comments: Add CN to FY 16 in the 14-17 STIP.jw	N
Page 584 of 695		Report C	Created:12	Report Created:12/19/2014 3:29:16PM	

Comments: PE increased by 258,425 to total of 1,458,425, CN de	At SR28 in Tipto	
ed by 258,425 to tote	New Interchange Construction	
: PE increase	1382317 A 01 US 31 1	
<mark>omments:</mark>	A 01	
	<mark>1382317</mark>	
	Tipton Count <mark>y</mark>	

Comments: PE increased by 258,425 to total of 1,458,425, CN de	County 1382317 A 01 US 31 New Interchange At SR28 in Tipto Construction	
	Tipton County	

<mark>1,458,425, CN de</mark>	At SR28 in Tipto
Comments: PE increased by 258,425 to total of 1,458,425, CN de	New Interchange Construction
PE increa	<mark>US 31</mark>
comments:	1382317 A 01 US 31
0	<mark>1382317</mark>
	Tipton County

At SR28 in Tipto	1382317 A 01 US 31 New Interchange	US 31	<mark>A 01</mark>	<mark>1382317</mark>	Tipton County
Comments: PE increased by 258,425 to total of 1,458,425, CN de	<mark>sed by 258,425 to tot</mark>	PE increa	comments:	0	
	Construction				

Indiana Department of Transportation (INDOT)	nt of Trar	Isportatio	on (INDO	T)	
State Preservation and Local Initiated Projects FY 2014 - 2017	and Loc	al Initiate	ed Projec	ts FY 2014 - 2017	
SPONSOR	DES	STIP	ROUTE	STIP ROUTE WORK TYPE	LOCATION
		NAME			

## Appendix F Red Flag and Phase II Environmental Site Assessments



## **INDIANA DEPARTMENT OF TRANSPORTATION**

Driving Indiana's Economic Growth

100 North Senate Avenue Room N642 Indianapolis, Indiana 46204-2216 (317) 232-5348 FAX: (317) 233-4929

Michael R. Pence, Governor Michael B. Cline, Commissioner

Date: June 18, 2013

- To: Tim Muench INDOT Project Manager 100 N Senate Avenue, Room N642 Indianapolis, IN 46204
- From: Hazardous Materials Unit Environmental Services Indiana Department of Transportation 100 N Senate Avenue, Room N642 Indianapolis, IN 46204
- Re: RED FLAG INVESTIGATION DES No. 1382317 – Corridor Development US 31 at SR 28 Interchange Tipton County, Indiana

#### NARRATIVE

The intersection of US 31 and SR 28 is currently a signalized intersection with gas stations in the northeast and southeast quadrants and vacant buildings in the southwest quadrant. A large manufacturing facility is located behind the gas station in the northeast quadrant. At this time there is no traffic analysis of these interchanges. Maps of the three (3) alternatives for a new interchange are included at the end of this report and are described below.

Alternative 1 - Modified Diamond Southeast Quadrant Loop: The proposal for this alternative is to construct a modified diamond interchange with a loop in the southeast quadrant. This layout requires very little right of way from the northeast quadrant where the manufacturing facility is located.

Alternative 2 – Roundabout Diamond: The proposal for this alternative is to construct a roundabout diamond interchange. The layout has been drawn and estimated with two (2) lane roundabouts, but at this time it is not known how many lanes would be necessary.

Alternative 3 – Modified Diamond Northwest Quadrant Loop: The proposal for this alternative is to construct a modified diamond interchange with a loop in the northwest quadrant. This layout requires very little right of way from the southwest quadrant.

Infrastructure			
		within ½ mile, including an explana project. If there are no items, plea	•
Religious Facilities	N/A	Recreational Facilities	N/A
Airports	N/A	Pipelines	N/A
Cemeteries	1	Railroads	N/A
Hospitals	N/A	Trails	N/A
Schools	N/A	Managed Lands	N/A

Explanation:

Cemeteries: Tucker Cemetery is located adjacent to the west side of SR 31 south of SR 28. A Cemetery Development Plan may be necessary because the cemetery is potentially within 100 feet of the proposed project.

Water Resources			
		hin ½ mile, including an explanation oject. If there are no items, please i	
NWI - Points	N/A	NWI - Wetlands	10
Karst Springs	N/A	IDEM 303d Listed Lakes	N/A
Canal Structures – Historic	N/A	Lakes	N/A
NWI - Lines	3	Floodplain - DFIRM	3
IDEM 303d Listed Rivers and Streams (Impaired)	N/A	Cave Entrance Density	N/A
Rivers and Streams	2	Sinkhole Areas	N/A
Canal Routes - Historic	N/A	Sinking-Stream Basins	N/A

Explanation:

NWI – Wetlands: Ten (10) NWI Wetlands are located within the 0.5 mile search radius. Five (5) of the wetlands are associated with Dixon Creek, which flows through the project area. One (1) of the wetlands is located adjacent to the western part of the project area near SR 28. It is recommended that a Waters of the US Report be prepared.

NWI – Lines: Three (3) NWI Lines are located within the 0.5 mile search radius. One (1) of the Wetland Lines associated with Dixon Creek is located in the southern portion of the project area crossing US 31. It is recommended that a Waters of the US Report be prepared.

Rivers: Two (2) stream segments associated with Dixon Creek are located in the southern and western portions of the project area crossing US 31 and SR 28. It is recommended that a Waters of the US Report be prepared.

Floodplains: Three (3) floodplain areas associated with Dixon Creek are located in the southern and western portions of the project area crossing US 31 and SR 28. It is recommended that a Waters of the US Report be prepared.

#### Mining/Mineral Exploration

Indicate the number of items of concern found within  $\frac{1}{2}$  mile, including an explanation why each item within the  $\frac{1}{2}$  mile radius will/will not impact the project. If there are no items, please indicate N/A:

Petroleum Wells	N/A	Petroleum Fields	1
Mines – Surface	N/A	Mines – Underground	N/A

Explanation:

Petroleum Fields: The project is located in the Trenton oil field. The Trenton Oil Field (no longer active) covers several Indiana counties. When this field was active, the wells were not usually plugged. Sometimes oil and brine would upwell past the crude and often ineffective plugs, and oil or brine would surface. These contaminants can make their way to streams and rivers. The probability of a release into a stream or river is low, but it is possible; therefore, construction personnel should be made aware of this possibility so that proper safety precautions are taken during construction.

Brownfield Sites	1	Restricted Waste Sites	N/A
Corrective Action Sites (RCRA)	N/A	Septage Waste Sites	N/A
Confined Feeding Operations	1	Solid Waste Landfills	N/A
Construction Demolition Waste	N/A	State Cleanup Sites	N/A
Industrial Waste Sites (RCRA Generators)	N/A	Tire Waste Sites	N/A
Infectious/Medical Waste Sites	N/A	Waste Transfer Stations	N/A
Lagoon/Surface Impoundments	N/A	RCRA Waste Treatment, Storage, and Disposal Sites (TSDs)	N/A
Leaking Underground Storage Tanks (LUSTs)	2	Underground Storage Tanks	1
Manufactured Gas Plant Sites	N/A	Voluntary Remediation Program	N/A
NPDES Facilities	N/A	Superfund	N/A
NPDES Pipe Locations	N/A	Institutional Control Sites	2
Open Dump Sites	N/A		

#### Explanation:

Brownfield Sites: One (1) Brownfield Site, the GETRAG site, is located just northeast of the intersection of SR 28 and US 31 and is located adjacent to the northeastern corner of the Day's Marathon Site. This site consists of 232.86 acres and has a large industrial facility and supporting structures. The property is not in use at this time. A Phase I performed in 2007 by Schneider Engineer indicated that low levels of soil and groundwater contamination from a 2002 used oil UST/site remediation land farm at Day's Marathon had migrated onto the GETRAG site. Soil and groundwater with low levels of petroleum contamination may be present adjacent to or in the project area, depending on the final alternative chosen. Construction workers should be made aware of the possibility of encountering petroleum contamination and have the proper PPE available. The contractor should also be prepared to arrange for removal and disposal of contaminated soil and groundwater that is encountered.

Confined Feeding Operations: One (1) confined feeding operation is located approximately 0.33 mile east of the eastern terminus of the proposed project area. No impact is expected.

Leaking Underground Storage Tanks (LUSTs): Two (2) LUST sites are located within the 0.5 mile search radius: Day's Marathon, which is located on the northeast corner of the intersection and Sherrill's Gas Station, which is located on the southeast corner of the intersection. Both sites are currently active gas stations, and it is worth noting that both facilities depend on on-site groundwater wells for potable water.

A petroleum release was reported by Day's Marathon on October 1, 2007. Several investigations were performed, and a total of 1,387.47 tons of petroleum contaminated soil were removed for disposal in 2009. Low levels of groundwater and soil contamination remain on this site. Active Environmental Services, the consultant for Day's Marathon, has drafted a letter to INDOT concerning contamination in the right-of-way both north and south of SR 28 and east of SR 31. This letter is being reviewed by IDEM before being finalized and is attached, along with maps outlining the areas of contamination.

Sherrill's Gas Station has been an active LUST site since 2007. Petroleum and lead contamination of soil and groundwater are of concern at this site. August Mack Environmental is currently performing additional site investigation to further delineate the extent of contamination.

INDOT Construction workers should be made aware of the possibility of encountering petroleum contamination and have the proper PPE available. The contractor should also be prepared to arrange for removal and disposal of contaminated soil and groundwater that is encountered.

Underground Storage Tanks: According to IDEM records, an Amoco Service Station was located on the southwest corner of the intersection. Two (2) 8,000 gallon gasoline USTs, one (1) 6,000 gallon gasoline UST, and one (1) 550 gallon waste oil UST were in use at this property until September of 1986. A notification form dated 12-1-86 indicates that all USTs had been removed by that time. Because sampling was not completed at the time of UST removal, it is recommended that a Phase II Environmental Site Assessment be performed to confirm the presence or absence of petroleum contamination.

Institutional Control Sites: See the GETRAG Brownfield site above.

#### **Ecological Information**

The Tipton County listing of the Indiana Natural Heritage Data Center information on endangered, threatened, or rare (ETR) species and high quality natural communities is attached with ETR species highlighted.

Early Coordination with USFWS and DNR is recommended.

#### **Cultural Resources**

Coordination with INDOT Environmental Services Cultural Resources will be forthcoming.

#### RECOMMENDATIONS

INFRASTRUCTURE: Tucker Cemetery is located adjacent to the west side of SR 31 south of SR 28. A Cemetery Development Plan may be necessary because the cemetery is potentially within 100 feet of the proposed project.

WATER RESOURCES: Several water resources are located within the ½ mile radius; therefore, it is recommended that a Waters of the US Report be prepared.

MINING/MINERAL EXPLORATION: The project is located in the Trenton oil field. The Trenton Oil Field (no longer active) covers several Indiana counties. When this field was active, the wells were not usually plugged. Sometimes oil and brine would upwell past the crude and often ineffective plugs, and oil or brine would surface. These contaminants can make their way to streams and rivers. The probability of a release into a stream or river is low, but it is possible; therefore, construction personnel should be made aware of this possibility so that proper safety precautions are taken during construction.

HAZMAT CONCERNS: Two (2) LUST sites and a Brownfield/Institutional Control site are located within the proposed project area. Petroleum contamination of soil and groundwater is present on all three (3) sites. Construction workers should be made aware of the possibility of encountering petroleum contamination and have the proper PPE available. The contractor should also be prepared to arrange for removal and disposal of contaminated soil and groundwater that is encountered.

According to IDEM records, an Amoco Service Station was located on the southwest corner of the intersection. Two (2) 8,000 gallon gasoline USTs, one (1) 6,000 gallon gasoline UST, and one (1) 550 gallon waste oil UST were in use at this property until September of 1986. A notification form dated 12-1-86 indicates that all USTs had been removed by that time. Because sampling was not completed at the time of UST removal, it is recommended that a Phase II Environmental Site Assessment be performed to confirm the presence or absence of petroleum contamination.

ECOLOGICAL INFORMATION: Early Coordination with USFWS and DNR is recommended.

CULTURAL RESOURCES: Coordination with INDOT Environmental Services Cultural Resources will be forthcoming.

INDOT Environmental Services concurrence:

Keite MMMA (Signature)

Prepared by: Marlene Mathas Hazardous Materials Specialist INDOT Environmental Services

Graphics/Attachments:

ALTERNATIVES 1, 2, AND 3

GENERAL SITE MAP SHOWING PROJECT AREA: YES

INFRASTRUCTURE: YES

#### WATER RESOURCES: YES

MINING/MINERAL EXPLORATION: YES

HAZMAT CONCERNS: YES

TIPTON COUNTY ENDANGERED, THREATENED AND RARE SPECIES LIST

DAY'S MARATHON NOTICE TO INDOT FOR PETROLEUM CONTAMINATION IN ROW

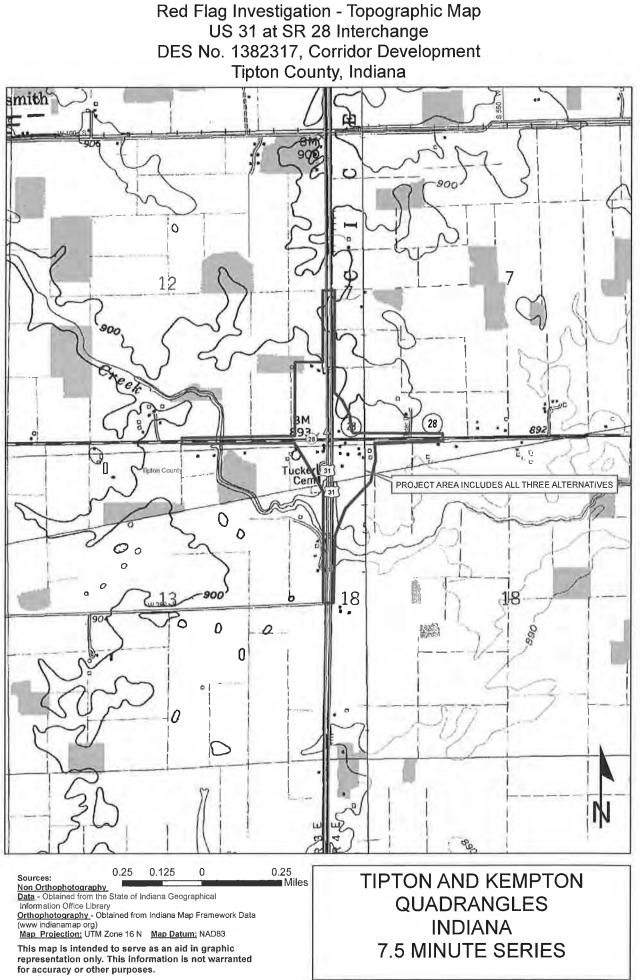
MAPS - CONTAMINATION FROM DIESEL AND GASOLINE



 $\square$ 








F-11

Red Flag Investigation - Infrastructure Map US 31 at SR 28 Interchange DES No. 1382317, Corridor Development Tipton County, Indiana




Sources: 0.2 0.1 0 0.2 Miles	1	Religious Facility	Recreation Facility		Project Area
Non Orthophotography Data - Obtained from the State of Indiana Geographical		Religious Facility	Pipeline		Half Mile Radius
Information Office Library Orthophotography - Obtained from Indiana Map Framework Data		Indiana Map Airport	+++ Railroad	$\sim$	Interstate
(www.indianamap.org) Map Projection: UTM Zone 16 N <u>Map Datum:</u> NAD83	(f)	Cemeteries		•	State Route
This map is intended to serve as an aid in graphic		Hospital	Managed Lands	$\sim$	US Route
representation only. This information is not warranted for accuracy or other purposes.		School	County Boundary	$\sim$	Local Road

Red Flag Investigation - Water Resources Map US 31 at SR 28 Interchange DES No. 1382317, Corridor Development Tipton County, Indiana



F-13

Red Flag Investigation - Mining/Mineral Resources Map US 31 at SR 28 Interchange DES No. 1382317, Corridor Development Tipton County, Indiana



Petroleum Field

This map is intended to serve as an aid in graphic representation only. This information is not warranted for accuracy or other purposes.

Red Flag Investigation - Hazardous Material Concerns Map US 31 at SR 28 Interchange DES No. 1382317, Corridor Development Tipton County, Indiana



#### Voluntary Remediation Open Dump Waste Site S.C. Brownfield Program **RCRA Corrective Action Sites** E (S) Restricted Waste Site ۲ Superfund **Confined Feeding Operation** MPT-Institutional Controls (.) Septage Waste Site ٥ Construction/Demolition Site County Boundary Solid Waste Landfill V Industrial Waste Sites Project Area State Cleanup Site Infectious/Medical Waste Site 畲 Half Mile Radius Lagoon $\otimes$ Tire Waste Site Leaking Underground Storage Tank -0-Interstate Waste Transfer Station Manufactured Gas Plant State Route RCRA Waste Treatment ~ Storage Disposal NPDES Facilites US Route $\bigcirc$ Underground Storage Tank Local Road ۲ NPDES Pipe Locations Sources:

0.125 0.25 0 Miles

This map is intended to serve as an aid in graphic representation only. This information is not warranted for accuracy or other purposes.

0.25

<u>Non Orthophotography</u> Data - Obtained from the State of Indiana Geographical Information Office Library Orthophotography - Obtained from Indiana Map Framework Data (www.indianamap.org) Map\_Projection: UTM Zone 16 N Map\_Datum: NAD83 F-15

#### Page 1 of 1 04/16/2013

#### Indiana County Endangered, Threatened and Rare Species List

County: Tipton

Species Name	Common Name	FED	STATE	GRANK	SRANK	
Mollusk: Bivalvia (Mussels) Lampsilis fasciola	Wavyrayed Lampmussel		SSC	G5	S3	
Ptychobranchus fasciolaris	Kidneyshell		SSC	G4G5	S2	
Villosa lienosa	Little Spectaclecase		SSC	G5	S3	
Bird Laterallus jamaicensis	(153ka9(& 1841))		SE	(G){}	(\$1016)	
Vascular Plant Carex atherodes Panicum leibergii	Awned Sedge Leiberg's Witchgrass		ST ST	(63) (63)	(ST) (S2)	

Indiana Natural Heritage Data Center	Fed:	LE = Endangered; LT = Threatened; C = candidate; PDL = proposed for delisting
Division of Nature Preserves	State:	SE = state endangered; ST = state threatened; SR = state rare; SSC = state species of special concern;
Indiana Department of Natural Resources		SX = state extirpated; SG = state significant; WL = watch list
This data is not the result of comprehensive county rveys.	GRANK:	Global Heritage Rank: G1 = critically imperiled globally; G2 = imperiled globally; G3 = rare or uncommon globally; G4 = widespread and abundant globally but with long term concerns; G5 = widespread and abundant globally; G? = unranked; GX = extinct; Q = uncertain rank; T = taxonomic subunit rank
	\$RANK;	State Heritage Rank: S1 = critically imperiled in state; S2 = imperiled in state; S3 = rare or uncommon in state; G4 = widespread and abundant in state but with long term concern; SG = state significant; SH = historical in state; SX = state extirpated; B = breeding status; S? = unranked; SNR = unranked; SNA = nonbreeding status unranked



April 29, 2013

6387.05

Mr. Mickey Rogers INDOT Greenfield District Capital Program Management Real Estate Manager Indiana Department of Transportation 32 South Broadway Greenfield, Indiana 46140

Reference: Day's Marathon 1983 South US 31 Tipton, Indiana 46072 Facility ID # 1428 Incident #: 200710501

#### Dear Mr. Rogers:

Active Environmental Services, Inc. is submitting this letter in response to the Indiana Department of Environmental Management (IDEM) letter dated January 28, 2013. A copy of the IDEM letter is in Appendix A. The intent of this letter is to inform the Indiana Department of Transportation (INDOT) of contamination that exists within known INDOT, Right-of-Way (ROW).

A petroleum release was reported at the referenced site by Active Environmental Services Inc. (Active Environmental) on October 1, 2007. As requested by IDEM, Active Environmental submitted an Initial Site Characterization (ISC) on December 19, 2007. In a letter dated February 25, 2008 IDEM requested a Further Site Investigation (FSI), Active Environmental submitted a FSI on May 30, 2008. Quarterly Sampling for this site began on December 2, 2008 and ended January 16, 2013. Quarterly Sampling analytical data are listed on the attached tables.

As part of the Corrective Action Plan (CAP) a total of 1,387.47 tons of soil was excavated, stockpiled, transported, and disposed December 1-8, 2009. Confirmatory Sample and Excavation Sample Analytical Results are listed on the attached tables. The excavation area with sampling locations is illustrated on the attached plates.

Ground water samples are submitted for the analysis of BTEX/MTBE and Naphthalene and are compared to the IDEM Risk Integrated System of Closure (RISC) Residential and Industrial Default Closure Levels updated May, 2009. Ground water and soil contamination exists at MW-8, MW-4, and GP-15. Observation Well and Boring Locations are illustrated on the attached plates.

For ground water samples collected 1/16/13; the laboratory reported ground water Benzene Concentrations below detectable limits for MW-8 and MW-4. Laboratory Analytical Data for the historical ground water monitoring wells are on the attached Tables. Locations of the observation well network and boring locations are illustrated on the attached plates.

If you have questions or comments, please contact me at (317) 871-8560.

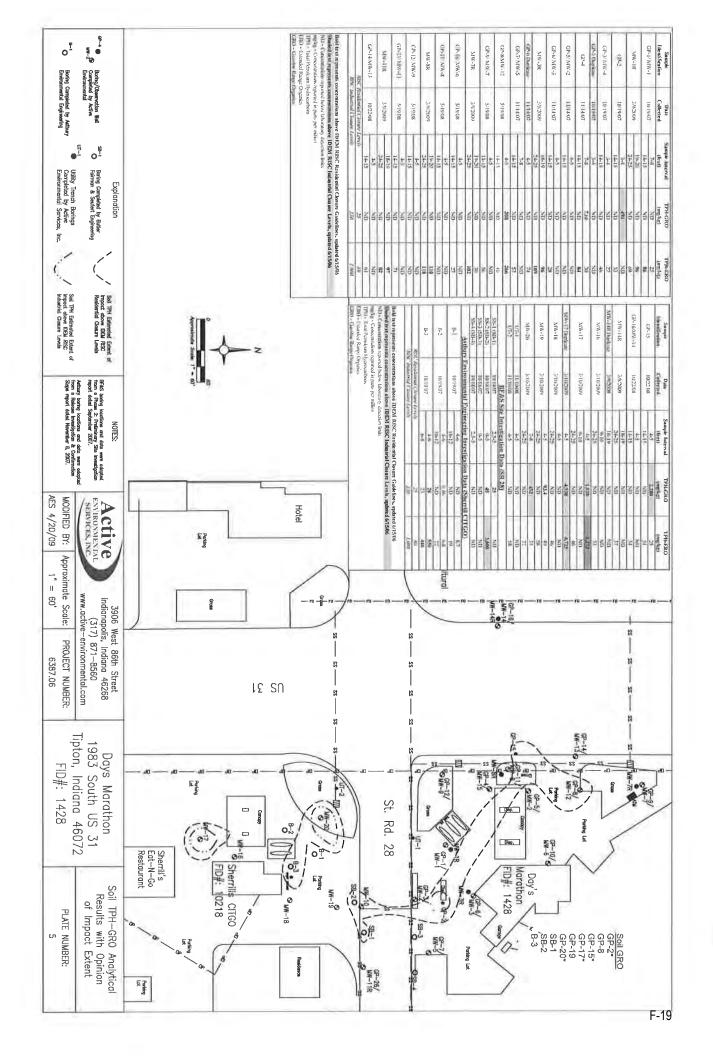
Yours very truly,

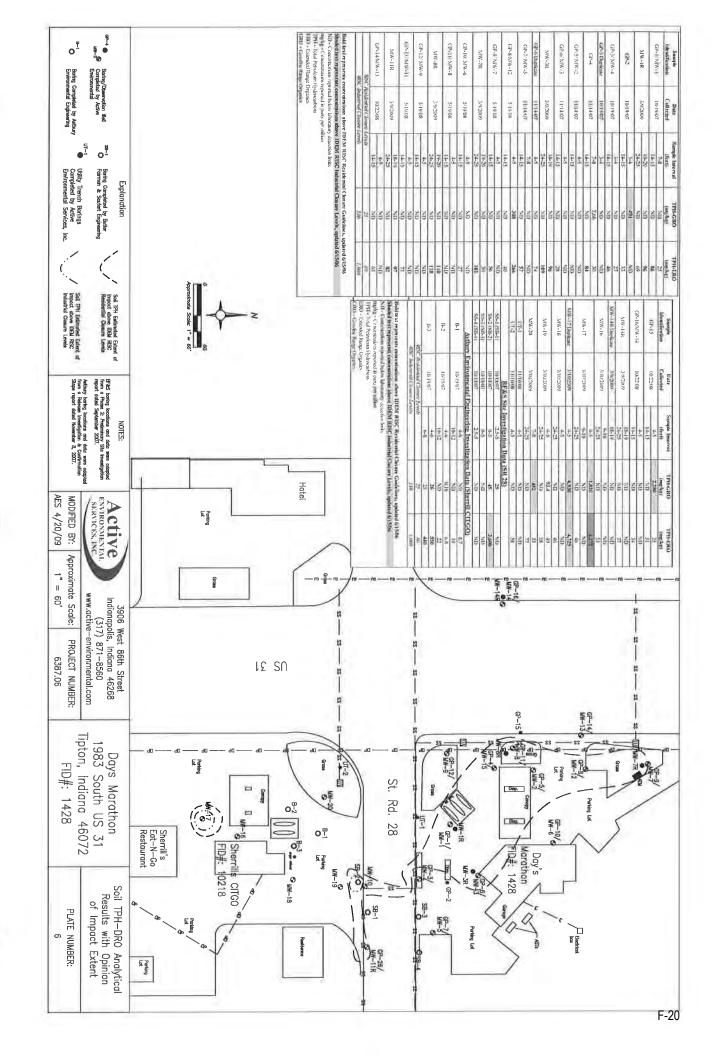
ACTIVE ENVIRONMENTAL SERVICES, INC.

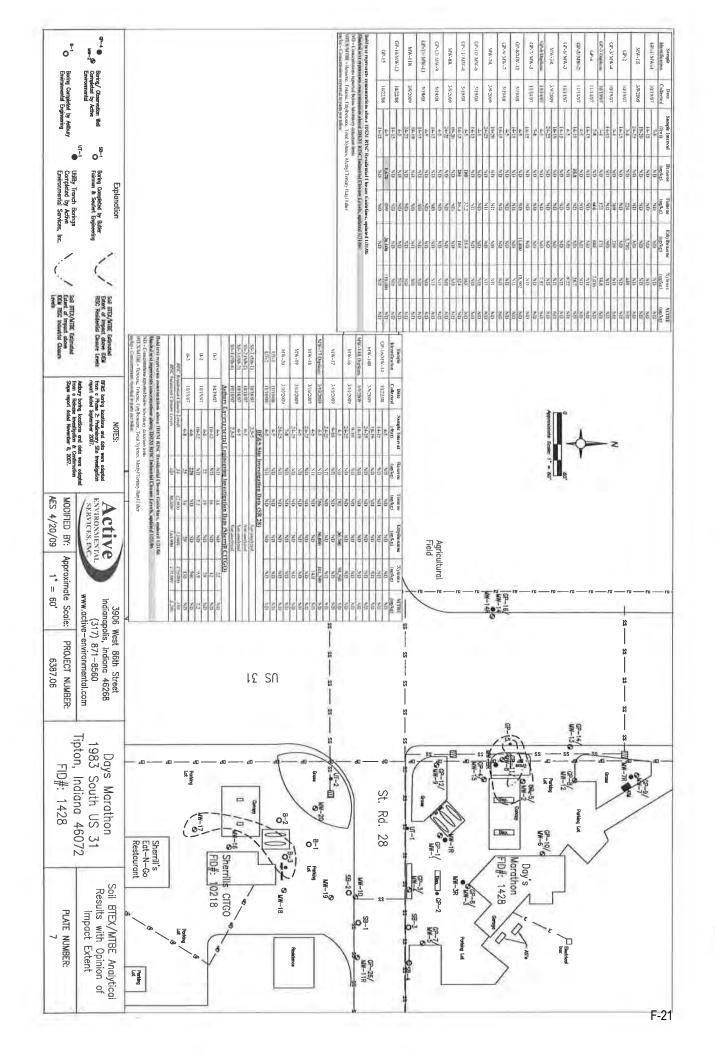
Kim Forster, L.P.G. #<sup>1</sup>630 Hydrogeologist

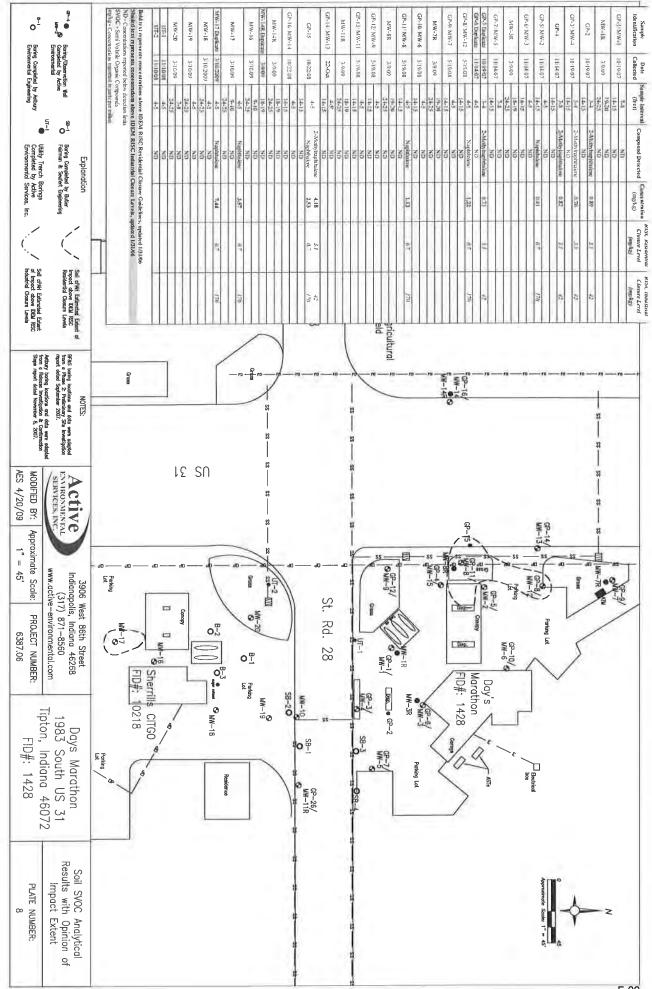
cc: Bob Day, Days Marathon, 1983 South US 31, Tipton, Indiana 46072

3906 West 86<sup>th</sup> Street, Indianapolis, Indiana 46268 317-871-8560 Fax 317-871-8561 <u>www.active-environmental.com</u> ©Active Environmental Services, Inc.









F-22

## INDIANA DEPARTMENT OF TRANSPORTATION



Driving Indiana's Economic Growth

100 North Senate Avenue Room 642 Indianapolis, Indiana 46204 PHONE: (317) 232-5113 FAX: (317) 233-4929 Michael R. Pence, Governor Karl B. Browning, Commissioner

### Phase II Environmental Site Assessment New Intersection at US 31 and SR 28 Tipton West Des # 1382317

Prepared by: INDOT Environmental Services Environmental Policy – Hazardous Materials 100 North Senate Avenue, Room N642 Indianapolis, Indiana 46201

Prepared for: Indiana Department of Transportation Production Management December 2013

#### TABLE OF CONTENTS

1.0	Executive Summary 1				
2.0	Introduction				
3.0	Background4				
	3.1 Site Description and Features				
	3.2 Physical Setting				
	3.3 Site History and Land Use				
	3.4 Adjacent Property Land Use				
	3.5 Summary of Previous Assessments				
4.0	Work Performed and Rationale7				
	4.1 Scope of Assessment				
	4.2 Exploration, Sampling, and Test Screening Methods7				
	4.3 Chemical Analytical Methods				
5.0	Presentation and Evaluation of Results10				
6.0	Interpretation and Conclusions12				
	6.1 Recognized Environmental Condition12				
	6.2 Conclusions				
7.0	Recommendations				
8.0	Signatures of Environmental Professionals13				
9.0	Qualifications of Environmental Professional 14				
APPENDICES					
A – MAPS					
B — B	BORING LOGS				

C – LABORATORY ANALYSIS REPORTS

#### **1.0** Executive Summary.

On August 19, 2013, Indiana Department of Transportation Environmental Services (INDOT ES) performed a Phase II Environmental Site Assessment on a 1.0 acre parcel located at the southwest corner of US 31 and SR 28 that was formerly a manufactured home model office, and before that a gas station (hereafter referred to as the Site). This Phase II was requested as part of an INDOT project to construct a new intersection at US 31 and SR 28. The Site is bordered on the north by SR 28, to the west by a farm field, to the south by a motel, and to the east by US 31. The general vicinity is a mixture of rural, commercial, and manufacturing. The northwest corner of the intersection is a farm field. The northeast corner is a gas station and large (currently vacant) manufacturing facility. The southeast corner is a former gas station south of the restaurant. An additional Phase II ESA was conducted on the former gas station south of the separate report.

According to IDEM records, Amoco was the last entity to operate the Site as a gas station. In September of 1986 Amoco removed two (2) 8,000 gallon and one (1) 6,000 gallon gasoline underground storage tanks (USTs) and a 550 gallon used oil UST. It also appears that a hydraulic lift cylinder was removed sometime during demolition of the original structure. The concrete vault associated with the hydraulic lift is still in place. No analytical data from soil or groundwater sampling from the UST removal or site demolition was available.

A total of ten (10) soil probes were installed to depths of up to twenty (20) feet in areas of potential subsurface contamination to the soil and/or groundwater. Soil samples collected from SP02 were field screened only, and not sent for laboratory analysis. Soil probes SP03, SP04, SP06, and SP07 were completed to a depth of twelve (12.0) feet for the collection of soil samples only. Soil probes SP01, SP05, and SP08 were completed to a depth of fifteen (15.0) feet for the collection of soil and groundwater samples. SP09 was completed to a depth of nine (9.0) feet for the collection of soil only, and SP10 was completed to a depth of twenty (20.0) feet for the collection of soil and groundwater. Groundwater was typically encountered between ten (10.0) and twelve (12.0) feet on the northeast half of the property, and between thirteen (13.0) and fifteen (15.0) feet on the southwest half of the property.

Two (2) additional samples were collected. One (1) surface soil sample was collected from a stained area in the ditch off the northwest corner of the concrete. A water sample was collected from the concrete vault associated with the former hydraulic lift.

Analytical results for the soil samples indicate that low levels of petroleum and lead contamination may be present in the subsurface soils, mainly between four (4.0) and nine (9.0) feet. All soil sample analytical results, except for the sample from SP05, were either below

detection limits or less than IDEM's Remediation Closure Guide (RCG) Residential Migration to Groundwater (MTG) Screening Level. Soil sample SP05S had a concentration of 0.795 parts per million (ppm) for naphthalene, which is above the IDEM's RCG Residential MTG Screening Level of 0.092 ppm. It should also be noted that the surface soil sample results were less than detection limits for Benzene, Toluene, Ethylbenzene, and Xylenes with MTBE (BTEX w/MTBE) and 87.40 ppm for lead.

Groundwater sample results from SP01, SP05, SP08, and SP10 were all less than detection limits for BTEX w/MTBE except for SP08W, which had a concentration of 7.5 parts per billion (ppb) MTBE. SP05W was also analyzed for cPAHs, and the only detection was for naphthalene at 17.8 ppb, which is above IDEM RCG Residential Tap Water Screening Level of 1.4 ppb.

The water sample collected from the hydraulic lift indicated a low level of PCBs, namely Aroclor 1260. Additional sampling of the sludge will be conducted at this location. Disposition of sludge and water eventually removed from this location will be determined after evaluating the analytical result for waste characterization under the Resource Conservation and Recovery Act (RCRA).

After evaluating the Site using site history, field observations, and laboratory analysis, it has been determined that the Site represents a Recognized Environmental Condition (REC). While the vertical and horizontal extent of soil and groundwater contamination cannot be delineated within the scope of work performed during this study, it can be determined that low levels of soil and groundwater petroleum contamination are present over most of the Site as a result of the past operation of the Site as a gas station using USTs. It is likely that the soil and groundwater contamination are historical and have degraded to current concentrations as a result of natural processes.

It is not recommended that this Site be subject to additional soil or groundwater sampling and testing. Low levels of soil and groundwater contamination will be encountered during excavation associated with construction of the new intersection at SR 28 and US 31. Proper PPE should be utilized by construction personnel, and any potentially contaminated soil or groundwater encountered at this site should be handled according to federal, state, and local regulations.

#### 2.0 Introduction.

INDOT has plans to build a new US 31 interchange at State Road 28 near the future Chrysler Tipton Transmission Plant, which is scheduled to be in operation by the end of 2014. A Phase II Environmental Site Assessment (ESA) conducted according to ASTM 1903 was recommended after a Red Flag Investigation indicated that the property on the southwest corner of the current intersection (hereafter referred to as the Site) was formerly used as a manufactured home model office, and before that, a gas station. On August 19, 2013, Indiana Department of Transportation Environmental Services (INDOT ES) performed a Phase II ESA on the one (1.0) acre parcel.

An additional Phase II ESA was conducted on the former gas station south of the restaurant and gas station on the southeast corner of the intersection and is the subject of a separate report.

#### 3.0 Background.

- 3.1 Site Description and Features. The subject site is a one (1.0) acre parcel located at the southwest corner of US 31 and SR 28. The Site is fairly level and mostly covered with concrete. A few patches of grass can be found adjacent to the roadway. Debris from moving a manufactured house off the site has been left (concrete blocks, scrap wood, pipes) at the Site.
- 3.2 Physical Setting. This Site is located in a mainly rural area dedicated to farming, even though commercial and manufacturing facilities are near. The topography is fairly level, and the elevation of the Site is approximately 890 feet Mean Sea Level (MSL). Surface water drainage is toward the west-northwest. The following paragraphs include excerpts from the USDA Soil Conservation Service 1989 Tipton County Soil Survey.

"Tipton County is on a depositional plain of low relief known as the Tipton Till Plain. Glaciation rather than the underlying bedrock was the chief factor responsible for the landforms in the county. The county was completely covered by ice of the late Wisconsin glacial period. Only slight changes to the landscape were made by post-Wisconsin glacial streams. Relief is strongest along the breaks between the nearly level uplands and the bottom lands along the streams that drain the county.

The water for farms, homes, and industry comes from wells that can supply water at an average rate of 400 gallons per minute. The depth to a good source of groundwater averages about 75 feet, and ranges from 25 to 150 feet."

According to USDA Soil Conservation Service, two classifications of soil are present on the Site. Soils on the northern portion of the Site are classified as Patton silty clay loam, sandy substratum.

"This nearly level, deep, poorly drained soil is in depressions on lake plains and till plains. It is often ponded by surface runoff from the adjacent soils. Typically the surface layer is very dark gray silty clay loam about nine (9) inches thick. The subsurface layer also is very dark gray silty clay loam. It is about three (3) inches thick. The subsoil is about forty-three (43) inches thick. The upper part is gray, mottled, firm silty clay loam, and the lower part is mottled gray and yellowish brown silty clay loam that has strata of silt loam. The substratum to a depth of about sixty (60) inches is light olive brown silt loam that has thin strata of sandy loam and loamy sand. In some areas the solum is less than forty-five (45) inches thick. In a few areas, the subsoil has more clay and less silt. In places the surface layer is silty clay. Permeability is moderately slow or moderate in the subsoil of the Patton soil and moderate in the substratum. The available water

capacity is high. Surface runoff is very slow or ponded. The water table is near or above the surface during winter and early spring. The organic matter content is high in the surface layer."

Soils on the southern portion of the Site are classified as Tuscola, till substratum-Strawn complex, 1 to 7 percent slopes, eroded.

"These gently sloping, deep soils are on till plains and lake plains. The moderately well drained Tuscola soil is on low rises, and the well drained Strawn soil is on higher parts of the landscape. Typically, the Tuscola soil has a surface layer of dark brown silt loam about eight (8) inches thick. The next layer is brown loam about seven (7) inches thick. The subsoil is about twenty-eight (28) inches thick. It is brown and firm. It is clay loam in the upper part and sandy loam in the lower part. The upper part of the substratum is dark yellowish brown loam sandy. The next part is yellow brown, stratified very fine sand and silt loam. The lower part to a depth of about sixty (60) inches is yellowish brown loam. In some small areas the solum is less than forty (40) inches thick. In a few areas the subsoil has more clay. In places the surface layer is loam or sandy loam. Typically, the Strawn soil has a surface layer of brown loam about eighty (8) inches thick. The subsoil is dark yellowish brown, firm clay loam about ten (10) inches thick. The substratum to a depth of about sixty (60) inches is yellowish brown loam. In some small areas the solum is more than twenty two (22) inches thick. In a few areas the subsoil has more clay. Permeability is moderate in the subsoil of the Tuscola and Strawn soils and moderately slow in the substratum. The available water capacity is high in the Tuscola soil and moderate in the Strawn soil. Surface runoff is medium on both soils. The Tuscola soil has a water table at a depth of two (2) to four (4) feet during winter and early spring. The organic matter content is moderately low in the surface layer of both soils."

Gravel, fill, silt loam, silty clay, sandy clay, sandy clay loam, clay, and sand were encountered at the project site during the Phase II ESA as depicted on the soil probe logs found at Appendix B. Four (4) to six (6) inches of concrete was found throughout most of the study area. Groundwater was typically encountered between ten (10.0) and fifteen (15.0) feet.

3.3 Site History and Land Use. The Site is currently not being used. The most current use of the property was to display a model home for manufactured home sales. It appears from available maps that a manufactured home, maybe two (2), were located on the Site from approximately 1999 to 2009. The next readily available information indicated that the Site was a gas station until at least 1986. IDEM records state that two (2) 8,000 gasoline, one (1) 6,000 gallon gasoline, and one (1) 550 gallon used oil underground storage tanks (USTs) were removed from the ground in September of 1986.

- 3.4 Adjacent Property Land Use. To the west of the Site is farmland. To the north across SR 28 is farmland. To the south is a motel. To the east across US 31 are a restaurant and two (2) former gas stations. To the northeast across the intersection of US 31 and SR 28 is a gas station. To the north and east of the gas station is a large manufacturing facility that will, as stated above, house the Chrysler Tipton Transmission Plant.
- 3.5 Summary of Previous Assessments. Records of previous environmental assessments were not found for this Site. A review of IDEM's Virtual File Cabinet only revealed the UST notification form stating that the USTs had been removed. Site investigations and remediation work have been done on the northeast corner of the intersection at Day's Marathon and at the former Citgo on the southeast corner of the intersection. Both sites are still active Leaking Underground Storage Tank (LUST) sites. As stated above, the original gas station east of US 31, which is located south of the restaurant and former Citgo, is the subject of a separate Phase II ESA prepared by INDOT ES.

#### 4.0 Work Performed and Rationale.

4.1 Scope of Assessment. A Phase II ESA was requested by Tim Muench of INDOT Production Management. Mr. Muench is coordinating activities for the construction of a new intersection at US 31 and SR 28. This Phase II ESA was conducted at the Site on August 19, 2013, by INDOT Environmental Services Personnel. ATC Associates of Indianapolis provided Geoprobe<sup>™</sup> equipment and two (2) operators.

Probe locations were selected based on a review of historical maps and a site visit. A total of ten (10) soil probes were installed to depths of up to twenty (20) feet in areas of potential subsurface contamination to the soil and/or groundwater. Soil and groundwater samples were collected and are discussed below. A site map showing probe location can be found in Appendix A.

Two (2) additional samples were collected. One (1) soil sample was collected from a stained area in the ditch off the northwest corner of the concrete. A water sample was collected from what appeared to be a concrete vault containing a hydraulic lift cylinder from the original construction. The cylinder is gone; however, the concrete vault contains water and sludge.

4.2 Exploration, Sampling, and Test Screening Methods. INDOT utilized field observations, soil probes, soil and groundwater samples, and laboratory analysis to evaluate the soil and groundwater for contamination at the Site. INDOT Hazardous Material Specialist Marlene Mathas directed drilling and sampling activities on August 19, 2013. Also participating in the Phase II ESA were Anthony Johnson, INDOT Hazardous Materials Specialist, and Shirley Clark, INDOT Environmental Coordinator. ATC Associates provided Geoprobe™ equipment and operators. Activities are described below.

Soil probe locations were labeled SP01 through SP10. Geoprobe<sup>™</sup> hydraulic sampling equipment was used to collect soil and groundwater samples. Soil samples collected from SP02 were field screened only, and not sent for laboratory analysis. Soil probes SP03, SP04, SP06, and SP07 were completed to a depth of twelve (12.0) feet for the collection of soil samples only. Soil probes SP01, SP05, and SP08 were completed to a depth of fifteen (15.0) feet for the collection of soil and groundwater samples. SP09 was completed to a depth of nine (9.0) feet for the collection of soil only, and SP 10 was completed to a depth of twenty (20.0) feet for the collection of soil and groundwater. Groundwater was typically encountered between ten (10.0) and twelve (12.0) feet on the northeast half of the property, and between thirteen (13.0) and fifteen (15.0) feet on the southwest half of the property.

Soil samples were obtained using a 2.25 inch diameter, four (4) foot long stainless steel outer casing with dual tube 1.25 inch acetate liners connected to 1.25 inch center rods. New, disposable acetate liners were used for each sample collection interval. A new pair of disposable nitrile gloves was used for each sample collected. Soil samples were inspected for evidence of contamination by observing such characteristics as staining or atypical odors. During probing operations, soil samples were collected from each soil probe for field screening by a PID at two (2.0) foot intervals, and detectable levels of Total Volatile Vapors (TVV) were observed and are noted on the soil probe logs in Appendix B.

Soil samples from the ditch off the northwest corner of the concrete were collected using a stainless steel scoop. A water sample from the concrete vault associated with the hydraulic lift was collected using a 0.75 inch outer diameter 36 inch disposable poly bailer.

Upon completion of the advancement of soil borings, groundwater samples were collected by placing a one (1.0) inch diameter, schedule 40 PVC, flush-joint pipe with a ten (10) foot long, factory slotted well screen of 0.010 inch slot size into the bore hole. The well screen was attached to a PVC riser. The groundwater samples were collected utilizing a 0.75 inch outer diameter 36 inch disposable poly bailer.

4.3 Chemical Analytical Methods. The soil sample collected from the interval displaying the greatest potential for contamination within each boring (i.e. discoloration, odor, elevated PID readings) was placed in a laboratory-supplied sample container and sealed. Samples for Benzene, Toluene, Ethylbenzene, and Xylenes with Methyl Tertiary Butyl Ether (BTEX w/MTBE) were collected using a Terra Core Sampler. Nine (9) soil samples from the soil probe were analyzed for BTEX w/MTBE by EPA Method 8260/5035A and Lead by EPA Method 6010. Samples SP01S and SP05S were analyzed for Carcinogenic Polynuclear Aromatic Hydrocarbons (cPAHs) by EPA Method 8270.

All groundwater samples collected were analyzed for BTEX w/MTBE using EPA Method 8260, and the groundwater sample collected from SP05 was analyzed for cPAHs using EPA Method 8270. One (1) quality assurance/quality control water sample was collected for BTEX w/MTBE analysis by Method 8260 and was a trip blank sample prepared by the laboratory.

The soil sample from the ditch was collected with a Terra Core Sampler and placed in a laboratory-supplied sample container and sealed. This sample was analyzed for BTEX w/MTBE by EPA Method 82660/5035A and Lead by EPA Method 6010. The water

sample from the hydraulic lift was placed in a laboratory-supplied sampled container and sealed. This sample was analyzed for Polychlorinated Biphenyls (PCBs) by EPA Method 8082.

All of the above samples were labeled, placed on ice in an insulated cooler, and delivered to Pace Analytical in Indianapolis for laboratory analysis. Chain of custody documentation was prepared and accompanied the samples through the collection, transportation, and analytical process.

#### 5.0 Presentation and Evaluation of Results.

Analytical results and field screening for the soil samples indicate that low levels of petroleum and lead contamination are present in the subsurface soils, mainly between four (4.0) and nine (9.0) feet. All soil sample analytical results, except for the sample from SP05, were either below detection limits or less than IDEM's Remediation Closure Guide (RCG) Residential Migration to Groundwater (MTG) Screening Level. Soil sample SP05S had a concentration of 0.795 ppm for naphthalene, which is above the IDEM's RCG Residential MTG Screening Level of 0.092 ppm. It should also be noted that the surface soil sample results were less than detection limits for BTEX w/MTBE and 87.40 ppm for lead. Results are presented in Table 1 below.

Sample I.D.	Sample Date	Xylenes (ppm)	Naphthalene (ppm)	Lead (ppm)
IDEM Residential Direct Contact		260	50	400
IDEM RCG Residential MTG		200	.092	270
SP01S	08/19/13	<.0089	<.0061	14.60
SP03S	08/19/13	<0.238	NS	29.30
SP04S	08/19/13	<.0083	NS	12.00
SP05S	08/19/13	<.0092	0.795	10.60
SP06S	08/19/13	<.0082	NS	13.30
SP07S	08/19/13	<0.207	NS	13.30
SP08S	08/19/13	0.005	NS	8.60
SP09S	08/19/13	<.0088	NS	12.70
SP10S	08/19/13	<.008	NS	14.40
SW	08/20/13	<.010	NS	87.40

Table 1						
Summary of Soil Analytical Results						
US 31 and SR 28 – Tipton West						

Notes:

- BTEX – Only detection was for Xylene. Benzene, Toluene, Ethylbenzene, and MTBE were less than detection limits.

- Except for Naphthalene, all other cPAHs were less than detection limits.

- NS - Not sampled for specific parameter.

- Bold - Concentration reported above IDEM's RCG Residential MTG Screening Level.

Groundwater sample results from SP01, SP05, SP08, and SP10 were all less than detection limits for BTEX w/MTBE except for SP08W, which had a concentration of 7.5 ppb MTBE, which is well below the Residential Tap Screening Level of 120 ppb. SP05W was also analyzed for cPAHs, and the only detection was for naphthalene at 17.8 ppb, which is above IDEM RCG Residential Tap Water Screening Level of 1.4 ppb.

# Table 2Summary of Groundwater Analytical ResultsUS 31 and SR 28 – Tipton West

Sample I.D. Sample Date		MTBE (ppb)	Naphthalene (ppb)			
IDEM RCG - Residential (Tap)		120	1.4			
SP01W	08/19/13	<4.0	NS			
SP05W	08/19/13	<4.0	17.8			
SP08W	08/19/13	7.5	NS			
SP10W	08/19/13	<4.0	NS			
ТВ	08/19/13	<4.0	NS			

Notes:

-cPAHs were all less than laboratory detection limits.

- Results reported in micrograms per liter ( $\mu$ g/L) = ppb.

- NS = Not sampled for specific parameter

**Bold** = Concentration reported above IDEM's RCG Residential Tap Water Screening Level.

The water sample collected from the hydraulic lift indicated a low level of PCBs, namely Aroclor 1260 at 13.8 ppb. Additional sampling of the sludge will be conducted at this location.

#### 6.0 Interpretation and Conclusions.

6.1 Recognized Environmental Condition. After evaluating the site using site history, field observations, and laboratory analysis, it has been determined that the site represents a Recognized Environmental Condition (REC). According to ASTM E1527-05, the term *recognized environmental conditions* means the presence or likely presence of any *hazardous substances* or *petroleum products* on a *property* under conditions that indicate an existing release, a past release, or a *material threat* of a release of any *hazardous substances* or *petroleum products* into structures on the *property* or into the ground, groundwater, or surface water of the *property*. The term includes *hazardous substances* or *petroleum products* even under conditions in compliance with laws.

6.2 Conclusions. While the vertical and horizontal extent of soil and groundwater contamination cannot be determined within the scope of work performed during this assessment, it can be determined that low levels of soil and groundwater contamination are present as a result of the past operation of the Site as a gas station using USTs. Soil and groundwater contamination are historical and have degraded to current concentrations as a result of natural processes.

#### 7.0 Recommendations.

It is not recommended that this site be subject to additional soil or groundwater sampling and testing. Low levels of soil and groundwater contamination will be encountered during excavation associated with construction of the new intersection at US 31 and SR 28. Proper PPE should be utilized by construction personnel, and any potentially contaminated soil or groundwater encountered at this site should be handled according to federal, state, and local regulations.

The water sample collected from the hydraulic lift indicated a low level of PCBs, namely Aroclor 1260 at 13.8 ppb. Additional sampling of the sludge will be conducted at this location. Upon receipt of the analytical results, the sludge will be characterized under RCRA, the contents removed, and disposal made according to federal, state, and local regulations.

#### 8.0 Signature of Environmental Professionals.

Marlene Mathas, CHMM #13672 Hazardous Materials Specialist

Keineth McMullen Environmental Policy Manager

#### 9.0 Qualifications of Environmental Professional.

Marlene Mathas. Ms. Mathas is a Certified Hazardous Materials Manager. She graduated from Indiana University and has over twenty-five (25) years of experience in the environmental field. In her current position with INDOT Environmental Services, she is responsible for ensuring that workflow and deadlines are met in order to provide support for property acquisition and road construction projects. Ms. Mathas prepares and reviews Phase I Environmental Site Assessments and Red Flag Investigations. She also reviews contractor documents prepared for site investigations and remediation projects.

Ms. Mathas has held a variety of positions in both the public and private sectors. She worked for the Indiana Army National Guard as an Environmental Specialist, and from there moved on to different positions within the Indiana Department of Environmental Management. Her duties in these positions included hazardous waste management, writing environmental assessment documents for construction projects, underground storage tank management, spill/emergency response, and project management for hazardous waste remediation.

After leaving IDEM, Ms. Mathas moved to private industry, where she was responsible for the overall day-to-day operations of environmental consulting/contracting firms in addition to technical duties. She performed Phase I and Phase II Environmental Site Assessments and asbestos inspections. She was involved in site investigation and closure of landfills and hazardous waste sites under RCRA. In addition, Ms. Mathas performed and managed numerous leaking underground storage tank site investigations and obtained reimbursement of costs for clients from the Indiana Underground Storage Tank Excess Liability Trust Fund. She was also certified as an asbestos building inspector by IDEM.

# INDIANA DEPARTMENT OF TRANSPORTATION



Driving Indiana's Economic Growth

100 North Senate Avenue Room 642 Indianapolis, Indiana 46204 PHONE: (317) 232-5113 FAX: (317) 233-4929 Michael R. Pence, Governor Karl B. Browning, Commissioner

# Phase II Environmental Site Assessment New Intersection at US 31 and SR 28 Tipton East Des # 1382317

Prepared by: INDOT Environmental Services Environmental Policy – Hazardous Materials 100 North Senate Avenue, Room N642 Indianapolis, Indiana 46201

Prepared for: Indiana Department of Transportation Production Management December 2013

# TABLE OF CONTENTS

#### Page

1.0	Executive Summary 1					
2.0	Introduction					
3.0	Background 4					
	3.1 Site Description and Features					
	3.2 Physical Setting					
	3.3 Site History and Land Use5					
	3.4 Adjacent Property Land Use6					
	3.5 Summary of Previous Assessments					
4.0	Work Performed and Rationale7					
	4.1 Scope of Assessment					
	4.2 Exploration, Sampling, and Test Screening Methods7					
	4.3 Chemical Analytical Methods					
5.0	Presentation and Evaluation of Results9					
6.0	Interpretation and Conclusions10					
	6.1 Recognized Environmental Condition10					
	6.2 Conclusions					
7.0	Recommendations11					
8.0	Signatures of Environmental Professionals11					
9.0	Qualifications of Environmental Professionals12					
APPE	INDICES					
A – N	A – MAPS					
B – BORING LOGS						

C – LABORATORY ANALYSIS REPORTS

#### **1.0** Executive Summary.

On August 20, 2013, Indiana Department of Transportation Environmental Services (INDOT ES) performed a Phase II Environmental Site Assessment (ESA) on an approximately 0.7 acre parcel that was formerly a gas station located south of the northeast corner of US 31 and SR 28. This parcel is part of an 80.792 acre parcel that is owned by Jerry Harlow, Trustee Agbert Yeary Testamentary Trust. This Phase II was requested as part of an INDOT project to construct a new intersection at US 31 and SR 28.

The Site is bordered on the north by Sherrill's Restaurant, to the west by US 31, to the south by vacant land and a farm field, to the east by vacant land and a farm field. The general vicinity is a mixture of rural, commercial, and manufacturing. The northwest corner of the intersection of US 31 and SR 28 is a farm field. The northeast corner is a gas station and large (currently vacant) manufacturing facility. The southeast corner is a former gas station and restaurant. The southwest corner is a former manufactured home model lot and gas station. An additional Phase II ESA was conducted on the southwest corner of the intersection and is the subject of a separate report.

According to IDEM records, Sherrill's Gas Station, which is located on the northeast corner of the intersection of US 31 and SR 28 just north of the subject site, is not an active gas station; however, it has been an active LUST site since 2007. Petroleum and lead contamination of soil and groundwater are of concern at this site. August Mack Environmental is currently performing additional site investigation to further delineate the extent of contamination. This facility depends on on-site groundwater wells for potable water.

Further north, on the northeast corner of US 31 and SR 28, a petroleum release was reported by Day's Marathon on October 1, 2007. Several investigations were performed, and a total of 1,387.47 tons of petroleum contaminated soil were removed for disposal in 2009. Low levels of groundwater and soil contamination remain on this site.

INDOT Construction workers should be made aware of the possibility of encountering petroleum contamination and have the proper PPE available. The contractor should also be prepared to arrange for removal and disposal of contaminated soil and groundwater that is encountered.

A total of six (6) soil probes were installed to depths of up to fifteen (15) feet in areas of potential subsurface contamination to the soil and/or groundwater. Soil probes SP01, SP03, SP04, and SP06 were completed to a depth of twelve (12.0) feet for the collection of soil samples only. Soil probe SP02 was completed to a depth of twelve (12.0) feet for the collection of soil and groundwater samples. SP05 was completed to a depth of fifteen (15.0) feet for the collection the collection of soil and groundwater samples. Groundwater was typically encountered between ten (10.0) and eleven (11.0) feet on the property.

Analytical results and field screening for the soil samples indicate that low levels of petroleum and lead contamination are present in the subsurface soils, mainly between four (4.0) and nine (9.0) feet. All soil sample analytical results, except for the samples from SP01 and SP06, were either below detection limits or less than IDEM's Remediation Closure Guide (RCG) Residential Migration to Groundwater (MTG) Screening Level and the RCG Residential Direct Contact Screening Level. Soil sample SP01S had concentrations of .145 ppm for Benzene and 40.7 ppm for Ethylbenzene, which are both above the RCG Residential Contact Screening Level. Soil sample SP05S had concentrations of 23.9 ppm for Arsenic and 17.8 ppm for Chromium, which are both above the RCG Residential Direct Contact Screening Level.

Groundwater sample results from SP01 and SP05 were all less than detection limits for BTEX w/MTBE. SP05W was also analyzed for cPAHs, and all results were less than detection limits. Results are presented in Appendix C.

After evaluating the Site using site history, field observations, and laboratory analysis, it has been determined that the Site represents a Recognized Environmental Condition (REC). While the vertical and horizontal extent of soil and groundwater contamination cannot be delineated within the scope of work performed during this study, it can be determined that low levels of soil and groundwater petroleum contamination are present over most of the Site as a result of the past operation of the Site as a gas station using USTs. It is likely that the soil and groundwater contamination are historical and have degraded to current concentrations as a result of natural processes.

It is not recommended that this Site be subject to additional soil or groundwater sampling and testing. Low levels of soil and groundwater contamination will be encountered during excavation associated with construction of the new intersection at SR 28 and US 31. Proper PPE should be utilized by construction personnel, and any potentially contaminated soil or groundwater encountered at this site should be handled according to federal, state, and local regulations.

Based upon the July GPR Survey, it is recommended that exploratory excavation of the site occur to confirm the location of the USTs. Subsequently, those USTs should be properly closed by removal from the ground.

#### 2.0 Introduction.

INDOT has plans to build a new US 31 interchange at State Road 28 near the future Chrysler Tipton Transmission Plant, which is scheduled to be in operation by the end of 2014. A Phase II Environmental Site Assessment (ESA) conducted according to ASTM 1903 was recommended after a Red Flag Investigation indicated that the property southeast of the current intersection (hereafter referred to as the Site) was formerly used as a service station. On August 20, 2013, Indiana Department of Transportation Environmental Services (INDOT ES) performed a Phase II ESA on the Site.

An additional Phase II ESA was conducted on the former manufactured home sales property located on the southwest corner of the intersection and is the subject of a separate report.

#### 3.0 Background.

- 3.1 Site Description and Features. The subject site is approximately 0.7 acre parcel south of Sherrill's Restaurant south of the southeast corner of US 31 and SR 28. The Site is fairly level and is covered with asphalt and concrete to the north, west, and south of the building. Grass can be found adjacent to the roadway, to the east, to the northeast, and to the southeast.
- 3.2 Physical Setting. This Site is located in a mainly rural area dedicated to farming, even though commercial and manufacturing facilities are near. The topography is fairly level, and the elevation of the Site is approximately 890 feet Mean Sea Level (MSL). Surface water drainage is generally toward the south-southeast. The following paragraphs include excerpts from the USDA Soil Conservation Service 1989 Tipton County Soil Survey.

"Tipton County is on a depositional plain of low relief known as the Tipton Till Plain. Glaciation rather than the underlying bedrock was the chief factor responsible for the landforms in the county. The county was completely covered by ice of the late Wisconsin glacial period. Only slight changes to the landscape were made by post-Wisconsin glacial streams. Relief is strongest along the breaks between the nearly level uplands and the bottom lands along the streams that drain the county.

The water for farms, homes, and industry comes from wells that can supply water at an average rate of 400 gallons per minute. The depth to a good source of groundwater averages about 75 feet, and ranges from 25 to 150 feet."

According to USDA Soil Conservation Service, two classifications of soil are present on the Site. The site is divided into two soil classifications diagonally. Soils on the northwest portion of the Site are classified as Patton silty clay loam, sandy substratum.

"This nearly level, deep, poorly drained soil is in depressions on lake plains and till plains. It is often ponded by surface runoff from the adjacent soils. Typically the surface layer is very dark gray silty clay loam about nine (9) inches thick. The subsurface layer also is very dark gray silty clay loam. It is about three (3) inches thick. The subsoil is about forty-three (43) inches thick. The upper part is gray, mottled, firm silty clay loam, and the lower part is mottled gray and yellowish brown silty clay loam that has strata of silt loam. The substratum to a depth of about sixty (60) inches is light olive brown silt loam that has thin strata of sandy loam and loamy sand. In some areas the solum is less than forty-five (45) inches thick. In a few areas, the subsoil has more clay and less silt. In places the surface layer is silty clay.

the subsoil of the Patton soil and moderate in the substratum. The available water capacity is high. Surface runoff is very slow or ponded. The water table is near or above the surface during winter and early spring. The organic matter content is high in the surface layer."

Soils on the southeastern portion of the Site are classified as Tuscola, till substratum-Strawn complex, 1 to 7 percent slopes, eroded.

"These gently sloping, deep soils are on till plains and lake plains. The moderately well drained Tuscola soil is on low rises, and the well drained Strawn soil is on higher parts of the landscape. Typically, the Tuscola soil has a surface layer of dark brown silt loam about eight (8) inches thick. The next layer is brown loam about seven (7) inches thick. The subsoil is about twenty-eight (28) inches thick. It is brown and firm. It is clay loam in the upper part and sandy loam in the lower part. The upper part of the substratum is dark yellowish brown loam sandy. The next part is yellow brown, stratified very fine sand and silt loam. The lower part to a depth of about sixty (60) inches is yellowish brown loam. In some small areas the solum is less than forty (40) inches thick. In a few areas the subsoil has more clay. In places the surface layer is loam or sandy loam. Typically, the Strawn soil has a surface layer of brown loam about eighty (8) inches thick. The subsoil is dark yellowish brown, firm clay loam about ten (10) inches thick. The substratum to a depth of about sixty (60) inches is yellowish brown loam. In some small areas the solum is more than twenty two (22) inches thick. In a few areas the subsoil has more clay. Permeability is moderate in the subsoil of the Tuscola and Strawn soils and moderately slow in the substratum. The available water capacity is high in the Tuscola soil and moderate in the Strawn soil. Surface runoff is medium on both soils. The Tuscola soil has a water table at a depth of two (2) to four (4) feet during winter and early spring. The organic matter content is moderately low in the surface layer of both soils."

Gravel, fill, silt loam, silty clay, sandy clay, clay, and sand were encountered at the project site during the Phase II ESA as depicted on the soil probe logs found at Appendix B. The site is covered with a mixture of concrete, asphalt, sand, gravel, and grass. Groundwater was typically encountered between ten (10.0) and eleven (11.0) feet.

3.3 Site History and Land Use. The former service station building did not appear to be in use at the time of this study. A 13 September 1963 ad in the Tipton Tribune stated that Agbert Yeary Philip's 66 Junction Roads was open for business. According to an article in the 23 September 1980 Kokomo Tribune, the State Fire Marshal requested that all three service stations in the area test their USTs after gasoline was found in a ditch between Sherrill's gas station and an abandoned house to the east. In that article, the station at the subject site is referred to as "abandoned", and Mr. Yeary stated that he would not

have his tanks tested after it was found that the Shell on the northeast corner of the intersection had three (3) leaking USTs. It is assumed that the USTs are still in place as indicated by a Ground Penetrating Radar (GPR) survey conducted on July 16, 2013, by Mr. Tony Johnson with INDOT Environmental Services. Possible UST locations are indicated on the site map.

- 3.4 Adjacent Property Land Use. To the west of the Site is US 31. To the north is Sherrill's Restaurant, and further north is the former Citgo operated by Sherrill's. To the east is a grass covered lot and further east is farmland. To the south is a grass covered lot and further south is farmland.
- 3.5 Summary of Previous Assessments. Records of previous environmental assessments were not found for this Site. The following is a summary of information from sites that are near the subject site.
  - 3.5.1 On the northeast corner of US 31 and SR 28, a petroleum release was reported by Day's Marathon on October 1, 2007. Several investigations were performed, and a total of 1,387.47 tons of petroleum contaminated soil were removed for disposal in 2009. Low levels of groundwater and soil contamination remain on this site.
  - 3.5.2 The former Citgo located on the southeast corner of the intersection is still being investigated to determine the vertical and horizontal extent of contamination. After reviewing information from IDEM's Virtual File Cabinet, it is possible that soil and/or groundwater contamination is migrating to the south from the former Citgo.
  - 3.5.3 A separate Phase II ESA was conducted by INDOT Environmental Services on August 19, 2013, on the southwest corner of US 31 and SR 28, which is the site of a former Amoco. While the vertical and horizontal extent of soil and groundwater contamination could not be delineated within the scope of work performed during the study, it was determined that low levels of soil and groundwater petroleum contamination were present over most of the Site as a result of the past operation of the Site as a gas station using USTs. It is likely that the soil and groundwater contamination are historical and have degraded to current concentrations as a result of natural processes.

#### 4.0 Work Performed and Rationale.

4.1 Scope of Assessment. A Phase II ESA was requested by Tim Muench of INDOT Production Management. Mr. Muench is coordinating activities for the construction of a new intersection at US 31 and SR 28. This Phase II ESA was conducted at the Site on August 20, 2013, by INDOT Environmental Services Personnel. ATC Associates of Indianapolis provided Geoprobe<sup>™</sup> equipment and two (2) operators.

Probe locations were selected based on a review of historical maps and a site visit. A total of six (6) soil probes were installed to depths from twelve (12) to fourteen (14) feet in areas of potential subsurface contamination to the soil and/or groundwater. Soil and groundwater samples were collected and are discussed below. A site map showing probe locations can be found in Appendix A.

4.2 Exploration, Sampling, and Test Screening Methods. INDOT utilized field observations, soil probes, soil and groundwater samples, and laboratory analysis to evaluate the soil and groundwater for contamination at the Site. INDOT Hazardous Material Specialist Marlene Mathas directed drilling and sampling activities on August 20, 2013. Also participating in the Phase II ESA were Anthony Johnson, INDOT Hazardous Materials Specialist, and Shirley Clark, INDOT Environmental Coordinator. ATC Associates provided Geoprobe™ equipment and operators. Activities are described below.

Soil probe locations were labeled SP01 through SP06. Geoprobe<sup>™</sup> hydraulic sampling equipment was used to collect soil and groundwater samples. Soil probes SP01, SP03, SP04, and SP06 were completed to a depth of twelve (12.0) feet for the collection of soil samples only. Soil probe SP02 was completed to a depth of fifteen (12.0) feet for the collection of soil and groundwater samples. Soil probe SP05 was completed to a depth of fifteen (12.0) feet for the collection of fifteen (14.0) feet for the collection of soil and groundwater samples. Groundwater was typically encountered between ten (10.0) and eleven (11.0) feet on the Site.

Soil samples were obtained using a 2.25 inch diameter, four (4) foot long stainless steel outer casing with dual tube 1.25 inch acetate liners connected to 1.25 inch center rods. New, disposable acetate liners were used for each sample collection interval. A new pair of disposable nitrile gloves was used for each sample collected. Soil samples were inspected for evidence of contamination by observing such characteristics as staining or atypical odors. During probing operations, soil samples were collected from each soil probe for field screening by a PID at two (2.0) foot intervals, and detectable levels of Total Volatile Vapors (TVV) were observed and are noted on the soil probe logs in Appendix B. Noticeable odors, discoloration, and lithology identification are also presented on the soil probe logs in Appendix B.

Upon completion of the advancement of soil borings, groundwater samples were collected by placing a one (1.0) inch diameter, schedule 40 PVC, flush-joint pipe with a ten (10) foot long, factory slotted well screen of 0.010 inch slot size into the bore hole. The well screen was attached to a PVC riser. The groundwater samples were collected utilizing a 0.75 inch outer diameter 36 inch disposable poly bailer.

4.3 Chemical Analytical Methods. The soil sample collected from the interval displaying the greatest potential for contamination within each boring (i.e. discoloration, odor, elevated PID readings) was placed in a laboratory-supplied sample container and sealed. Samples for Benzene, Toluene, Ethylbenzene, and Xylenes with Methyl Tertiary Butyl Ether (BTEX w/MTBE) were collected using a Terra Core Sampler. One (1) sample from each soil probe was analyzed for BTEX w/MTBE by EPA Method 8260/5035A. A soil sample from SP03S was also analyzed for Carcinogenic Polynuclear Aromatic Hydrocarbons (cPAHs) by EPA Method 8270. Soil samples from SP01, SP02, SP04, and SP05 were analyzed for Lead by EPA Method 6010. Soil sample from SP06S was sampled for RCRA Metals by EPA Methods 6010 and 7471.

Groundwater samples collected from probes SP02 and SP05 were analyzed for BTEX w/MTBE using EPA Method 8260, and the groundwater sample collected from SP05 was also analyzed for cPAHs using EPA Method 8270. One (1) quality assurance/quality control water sample was collected for BTEX w/MTBE analysis by Method 8260 and was a trip blank sample prepared by the laboratory.

All of the above samples were labeled, placed on ice in an insulated cooler, and delivered to Pace Analytical in Indianapolis for laboratory analysis. Chain of custody documentation was prepared and accompanied the samples through the collection, transportation, and analytical process.

#### 5.0 Presentation and Evaluation of Results.

Analytical results and field screening for the soil samples indicate that low levels of petroleum and lead contamination are present in the subsurface soils, mainly between four (4.0) and nine (9.0) feet. All soil sample analytical results, except for the samples from SP01 and SP06, were either below detection limits or less than IDEM's Remediation Closure Guide (RCG) Residential Migration to Groundwater (MTG) Screening Level and the RCG Residential Direct Contact Screening Level. Soil sample SP01S had concentrations of .145 ppm for Benzene and 40.7 ppm for Ethylbenzene, which are both above the RCG Residential Contact Screening Level. Soil sample SP05S had concentrations of 23.9 ppm for Arsenic and 17.8 ppm for Chromium, which are both above the RCG Residential Direct Contact Screening Levels. Results are presented below and in Appendix C.

Sample ID	Sample Date	Benzene (ppm)	Toluene (ppm)	Ethylbenzene (ppm)	Xylenes (ppm)	Arsenic (ppm)	Barium (ppm)	Chromium (ppm)	Lead (ppm)
IDEM RCG Residentia Contact		15	820	76	260	5.5	21000	4.1	400
IDEM RCG Residential MTG		.051	14	16	200	5.9	1700	.12	270
SP01S	08/20/13	.145	9.18	40.7	141	NS	NS	NS	30.5
SP02S	08/20/13	<.0049	<.0049	<.0049	<.0098	NS	NS	NS	14.9
SP03S	08/20/13	<.0047	<.0047	<.0047	<.0094	NS	NS	NS	NS
SP04S	08/20/13	<.0033	<.0033	<.0033	<.0067	NS	NS	NS	4.8
SP05S	08/20/13	<.0046	<.0046	<.0046	<.0091	NS	NS	NS	12.7
SP06S	08/20/13	<.004	<.004	<.004	<.0081	23.9	163	17.8	13.4

# Summary of Soil Analytical Results US 31 and SR 28 – Tipton East

Notes:

- NS - Not sampled for specific parameter.

- Bold - Concentration reported above IDEM's RCG Residential MTG Screening Level

-Italic - Concentration reported above IDEM's RCG Residential Direct Contact

Groundwater sample results from SP01 and SP05 were all less than detection limits for BTEX w/MTBE. SP05W was also analyzed for cPAHs, and all results were less than detection limits. Results are presented in Appendix C.

## 6.0 Interpretation and Conclusions.

6.1 Recognized Environmental Condition. After evaluating the site using site history, field observations, and laboratory analysis, it has been determined that the site represents a Recognized Environmental Condition (REC). According to ASTM E1527-05, the term *recognized environmental conditions* means the presence or likely presence of any *hazardous substances* or *petroleum products* on a *property* under conditions that indicate an existing release, a past release, or a *material threat* of a release of any *hazardous substances* or *petroleum products* into the ground, groundwater, or surface water of the *property*. The term includes *hazardous substances* or *petroleum products* even under conditions in compliance with laws.

6.2 Conclusions. While the vertical and horizontal extent of soil and groundwater contamination cannot be determined within the scope of work performed during this assessment, it can be determined that low levels of soil and groundwater contamination are present as a result of the past operation of the Site as a gas station using USTs. Soil and groundwater contamination are historical and have degraded to current concentrations as a result of natural processes. In addition, it is also assumed that the original USTs have never been properly closed.

#### 7.0 Recommendations.

It is not recommended that this site be subject to additional soil or groundwater sampling and testing. Low levels of soil and groundwater contamination will be encountered during excavation associated with construction of the new intersection at US 31 and SR 28. Proper PPE should be utilized by construction personnel, and any potentially contaminated soil or groundwater encountered at this site should be handled according to federal, state, and local regulations.

Based upon the July GPR Survey, it is recommended that exploratory excavation of the site occur to confirm the location of the USTs. Subsequently, those USTs should be properly closed by removal from the ground.

### 8.0 Signature of Environmental Professionals.

Milano 3-10-14

Marlene Mathas, CHMM #13672 Hazardous Materials Specialist

3/20/14 Min e

Kenneth McMullen Environmental Policy Manager



#### 9.0 Qualifications of Environmental Professional.

Marlene Mathas. Ms. Mathas is a Certified Hazardous Materials Manager. She graduated from Indiana University and has over twenty-five (25) years of experience in the environmental field. In her current position with INDOT Environmental Services, she is responsible for ensuring that workflow and deadlines are met in order to provide support for property acquisition and road construction projects. Ms. Mathas prepares and reviews Phase I Environmental Site Assessments and Red Flag Investigations. She also reviews contractor documents prepared for site investigations and remediation projects.

Ms. Mathas has held a variety of positions in both the public and private sectors. She worked for the Indiana Army National Guard as an Environmental Specialist, and from there moved on to different positions within the Indiana Department of Environmental Management. Her duties in these positions included hazardous waste management, writing environmental assessment documents for construction projects, underground storage tank management, spill/emergency response, and project management for hazardous waste remediation.

After leaving IDEM, Ms. Mathas moved to private industry, where she was responsible for the overall day-to-day operations of environmental consulting/contracting firms in addition to technical duties. She performed Phase I and Phase II Environmental Site Assessments and asbestos inspections. She was involved in site investigation and closure of landfills and hazardous waste sites under RCRA. In addition, Ms. Mathas performed and managed numerous leaking underground storage tank site investigations and obtained reimbursement of costs for clients from the Indiana Underground Storage Tank Excess Liability Trust Fund. She was also certified as an asbestos building inspector by IDEM.