Appendix F: Public Involvement

- Notice of Survey July 17, 2015 and February 22, 2017
- Public Information Meeting January 28, 2015
- Public Information Meeting April 5, 2017
- Community Advisory Committee Meeting October 26, 2017



ENGINEERING

ENVIRONMENTAL

INSPECTION

LAND SURVEYING

LAND ACQUISITION

PLANNING

WATER & WASTEWATER

SINCE 1965

OFFICERS

William F. Hall. PF Dave Richter, PE, PLS Steven W. Jones Christopher R. Pope, PE B. Keith Bryant, PE Michael Rowe, PE

PROFESSIONAL STAFF Andrew T. Wolka, PE Devin L. Stettler, AICP Darryl P. Wineinger, PE Adam C. Post, PE Michael S. Oliphant, AICP E. Rachelle Pemberton, PE Timothy J. Coomes, PLS Jon E. Clodfelter, PE Steven R. Passey, PE Kurt C. Courtney, PE Brian J. Pierson, PE Christopher L. Hammond, PE Paul D. Glotzbach, PE Brian S. Frederick, PE Jay N. Ridens, PE Christopher J. Dyer, PE Matthew R. Lee, PE Christopher J. Wheeler, PE William R. Curtis, PE Jeromy A. Richardson, PE Heather E. Kilgour, PE Adam J. Greulich, PLS Scott M. Siple, PE Whitney D. Neukam, PE Matthew A. Taylor, PE Josh O. Betz, PLS Dann C. Barrett, PE Scott G. Minnich, PE Jack R. Stocks, PE Nicholas J. Kocher, PE Jennifer L. Hart, PE

> Jeffrey R. Andrews, PE Kelton S. Cunningham, PE

July 17, 2015

RE: Notice of Survey

Heavy Haul Route Des. No. 1382612 Clark County, Indiana

Dear Property Owner,

County records indicate that you own or occupy property near the subject highway project. We have been retained by the Indiana Department of Transportation for this project and our employees will be performing a field survey of the project area in the near future. It may be necessary for them to come onto your property to complete the work. This is permitted by law under Indiana Code IC 8-23-7-26. They will show you their identification, if you are available, before coming onto your property. If you have sold this property, or it is occupied by someone else, please let us know the name and address of the new owner or current occupant so we can contact them about the survey.

Notice of Survey Letter

At this state we generally do not know what effect, if any, the project may eventually have on your property. If it is determined later that your property is involved, you will be contacted with additional information.

This survey work will include mapping the location of such features as trees, buildings, fences, drives, obtaining ground elevations, and evaluation of land use for completion of environmental documentation. The survey is needed for the proper planning and design of this highway project. Please be assured of our sincere desire to cause you as little inconvenience as possible during this survey. If any problems do occur, please contact the undersigned, or the project manager, Matt Taylor, at the phone number or address shown to the left.

Sincerely,

Indianapolis, IN

Road, I

UNITED CONSULTING

Tim Coomes, PLS Manager, Survey Dept.

C: file (14-402)

February 4, 2014 Notice of Survey Mailing List

Name	Address	City	State	Zip
State of Indiana	150 W. Market St., Ste. 603	Indianapolis	IN	46204
Jeffersonville Redevelopment Authority	501 court Ave. East	Jeffersonville	IN	47130
PGP Corp	701 Loop Rd.	Jeffersonville	IN	47130
State of Indiana c/o American Commercial	5146 Loop Rd.	Jeffersonville	IN	47130
Clark W. Nickles	1501 Tunnel Mill Rd.	Charlestown	IN	47111
PGP Corp.	7925 Beech Daly Rd.	Taylor	MI	48180
Crown Jewel Investments, LLC	617 Brown Forman Rd.	Jeffersonville	IN	47130
Roll Forming Corp	P.O. Box 369 Industrial Park	Shelbyville	KY	40066
State of Indiana c/o Gateway Galvanizing, Inc.	1117 Brown Forman Rd.	Jeffersonville	IN	47130
Griffin Powell Properties, LLC	5171 Maritime Dr.	Jeffersonville	IN	47130
R K Properties	7393 Pete Andres Rd.	Floyds Knobs	IN	47119
JPMC, LLC	4750 New Middle Rd.	Jeffersonville	IN	47130
Koetter Development, Inc.	7393 Pete Andres Rd.	Floyds Knobs	IN	47119
Coldwater Veneer Investments LLC	548 Race St.	Coldwater	MI	49036
Jeffery A. & Rebecca J. Corbett	2709 Blackiston Mill Rd.	Clarksville	IN	47129
Donald L. & N. Vivian Smith	1622 Utica-Sellersburg Rd.	Jeffersonville	IN	47130
Floyd L. & Donna M. Kittrell	1702 Utica-Sellersburg Rd.	Jeffersonville	IN	47130
Daniel R. & Cheri Lea Keller	1706 Utica-Sellersburg Rd.	Jeffersonville	IN	47130
Garland G. & Paulette Oakes	1808 Utica-Sellersburg Rd.	Jeffersonville	IN	47130
Steven M. & Bonita E. Willman	1720 Utica-Sellersburg Rd.	Jeffersonville	IN	47130
John E. & Sandra M. Clark, Jr.	1722 Utica-Sellersburg Rd.	Jeffersonville	IN	47130
Gary & Melinda Romans	1726 Utica-Sellersburg Rd.	Jeffersonville	IN	47130
Stephen M. & Anne Starck	1804 Utica-Sellersburg Rd.	Jeffersonville	IN	47130
Arthur W. & Virginia Sutton, Jr., Trustees	2458 N. Mariposa St.	Pomona	CA	91767
Greater Clark County School	2112 Utica-Sellersburg Rd.	Jeffersonville	IN	47130
Roger L. & Annette L. Clipp	2114 Utica-Sellersburg Rd	Jeffersonville	IN	47130
Thomas E. Trich, Jr. & Melinda Anderson	2118 Utica-Sellersburg Rd.	Jeffersonville	IN	47130
Gilmore Construction, Inc.	900 Lighthouse Dr.	Jeffersonville	IN	47130
Thomas L. Stillwell	8010 Weyanoke Ct.	Prospect	KY	40059
Charles John Raven II	1415 Old Salem Rd.	Utica	IN	47130
David Ray & Phyllis James	1318 Old Salem Rd.	Jeffersonville	IN	47130
Joe & Peggy Nealy	1508 Salem Rd.	Jeffersonville	IN	47130
Lee Allen & Darrell Lee James	1510 Old Salem Rd.	Jeffersonville	IN	47130
T.J. Mark, LLC	926 Baxter Ave.	Louisville	KY	40204
John E. & Demetria D. Frazier	3014 Old Cypress Trail	Jeffersonville	IN	47130

May 27, 2014 - Survey Notice List

Name	Address	City	State	Zip
Amanda & Luke Huffman	1622 Utica Sellersburg Rd.	Jeffersonville	IN	47130
Brian & Debra Hill	1616 Utica Sellersburg Rd.	Jeffersonville	IN	47130
William & Deborah Wanke	1513 Fox Den Dr.	Jeffersonville	IN	47130
Douglas Womack	1610 Utica Sellersburg Rd.	Jeffersonville	IN	47130
John & Cheryl Skinner	1608 Utica Sellersburg Rd.	Jeffersonville	IN	47130
Stephen & Julie Byers	1515 Glenbrook Park Rd.	Jeffersonville	IN	47130
Douglas & Tammy Sneed	1519 Glenbrook Park Rd.	Jeffersonville	IN	47130
Cheryl VanHorn	1520 Glenbrook Park Rd.	Jeffersonville	IN	47130
Donnie & Amanda Edlin	1516 Glenbrook Park Rd.	Jeffersonville	IN	47130
Barbara Roy	Barbaros Bay PO Box 1271	Jeffersonville	IN	47130
Henry & Barbara William	1320 Utica Sellersburg Rd.	Jeffersonville	IN	47130
Scott & Rhonda Baldwin	1318 Utica Sellersburg Rd.	Jeffersonville	IN	47130
William & Deborah Wanke	1513 Fox Den Dr.	Jeffersonville	IN	47130
David & Lori Lewis	1507 Fox Run Trail	Jeffersonville	IN	47130
William & Deborah Wanke	1513 Fox Run Trail	Jeffersonville	IN	47130
William & Davis Templeton	1509 Fox Trail	Jeffersonville	IN	47130
Holloway & Sons	13115 Aiken Rd.	Louisville	KY	40223
James & Pamela Buss	1701 Fox Hollow Way	Jeffersonville	IN	47130
Larry Hazuga	1800 Fox Hollow Way	Jeffersonville	IN	47130
Scott & Rosemary Slaughter	1707 Fox Hollow Way	Jeffersonville	IN	47130

July 17, 2015 - Notice Survey Mailing List

Name	Address	City	State	Zip
R K Properties	7393 Pete Andres Rd.	Floyds Knobs	IN	47119
State of Indiana c/o Gateway Galvanizing, Inc.	1117 Brown Forman Rd.	Jeffersonville	IN	47130
Koetter Development, Inc.	7393 Pete Andres Rd.	Floyds Knobs	IN	47119
John E. & Sandra M. Clark, Jr.	1722 Utica-Sellersburg Rd.	Jeffersonville	IN	47130
Gilmore Construction, Inc.	900 Lighthouse Dr.	Jeffersonville	IN	47130
Larry Hazuga	1800 Fox Hollow Way	Jeffersonville	IN	47130

Weintraut & Associates, inc.

RE: Des. No. 1382612, Clark County Transportation Corridor

Notice of Entry for Survey or Investigation February 22, 2017

Dear Property Owner,

Our information indicates that you own property near the above proposed transportation project. Representatives of the Indiana Department of Transportation will be conducting environmental surveys of the project area in the near future. It may be necessary for them to enter onto your property to complete this work. This is permitted under Indiana Code § 8-23-7-26. Anyone performing this type of work has been instructed to identify him or herself to you, if you are available, before they enter your property. If you no longer own this property or it is currently occupied by someone else, please let us know the name of the new owner or occupant so that we can contact them about the survey.

Please read the attached notice to inform you of what the "Notice of Entry for Survey or Investigation" means. The survey work may include the identification and mapping of wetlands, archaeological investigations (which may involve the survey, testing, or excavation of identified archaeological sites), and various other environmental studies. The information we obtain from such studies is necessary for the proper planning and design of this highway project. It is our sincere desire to cause you as little inconvenience as possible during this survey.

If any problems do occur, please contact INDOT representative Matt Taylor of United Consulting at 317-895-2585 or matt@ucindy.com. You may also call or write to the INDOT Archaeological Team Lead Shaun Miller at 317-233-6795 or smiller@indot.gov. His address is: Indiana Department of Transportation, Indiana Government Center North, Room 642, 100 North Senate Avenue, Indianapolis, IN, 46204.

Please be aware that Indiana Code § 8-23-7-27 and 28 provides that you may seek compensation from INDOT for damages occurring to your property (land or water) that result from INDOT's entry for the purposes mentioned above in Indiana Code § 8-23-7-26. In this case, a basic procedure that may be followed is for you and/or an INDOT employee or representative to present an account of the damages to one of the two above named contacts. They will check the information and forward it to the appropriate person at INDOT who will contact you to discuss the situation and compensation.

In addition, you may contact Nicole Curry, the Seymour District Real Estate and Right-of-Way Manager (DREM) at 812-524-3970. Her address is: Indiana Department of Transportation, Seymour District, 185 Agrico Lane, Seymour, Indiana 47274. The DREM can provide you with a form to request compensation for damages. After filling out the form, you can return it to the DREM for consideration, and the DREM may be contacted if you have questions regarding the matter, rights, and procedures.

If you are not satisfied with the compensation that INDOT determines is owed you, Indiana Code § 8-23-7-8 provides the following:

The amount of damages shall be assessed by the county agricultural extension educator of the county in which the land or water is located and two (2) disinterested residents of the county, one (1) appointed by the aggrieved party and one (1) appointed by the department. A written report of the assessment of the damages shall be mailed to the aggrieved party and the department by first class United States mail. If either the department or the aggrieved party is not satisfied with the assessment of damages, either or both may file a petition, not later than fifteen (15) days after receiving the report, in the circuit or superior court of the county in which the land or water is located.

It our sincere desire to cause as little inconvenience as possible during our work, and we thank you in advance for your cooperation.

Sincerely,

Linda Weintraut, Ph.D.

Linda Wentia

Weintraut & Associates

PO Box 5034

Zionsville, Indiana

(317) 733-9770

To: Nichols, Angela L

Subject: Open House Scheduled Jan. 28 for New Road from Jeff Port to S.R. 265

Date: Friday, January 15, 2016 3:46:24 PM

January 28, 2015 Public Information meeting materials

Indiana Department of Transportation News Release
·
2
_

Open House Scheduled Jan. 28 for New Road from Jeff Port to S.R. 265

The public is invited to attend an open house on Thursday, Jan. 28, to learn preliminary information about a proposed new road, known locally as Segment A of the Heavy-Haul Route, which would connect the Ports of Indiana-Jeffersonville with the future State Road 265 exit at Old Salem Road.

The open house will be held from 6:30 p.m. to 8 p.m. at Utica Elementary School, located at 210 Maplehurst Drive in Jeffersonville, just off Utica Sellersburg Road near the Greater Clark County Schools Administration Building. Project maps and other information will be on display. The public is invited to share comments and questions with project-team members during the informal open house before and after a presentation that begins at 7 p.m.

About the project

The Indiana Economic Development Corporation, the Ports of Indiana, the Kentuckiana Regional Planning and Development Agency, Clark County, the City of Jeffersonville Redevelopment Commission and the River Ridge Development Authority are partnering with the Indiana Department of Transportation to develop the federally funded project. The need for the proposed project is to address rapid industrial and commercial growth in the area that will increase heavy-haul vehicles mixing with local traffic.

Federal law requires review and documentation of the project's potential impacts. The ongoing impact review has identified an approximately 1.3-mile-wide study area in which route alternatives are being assessed.

Other nearby projects

The Thursday, Jan. 28, open house will only discuss the proposed new road connecting the Ports of Indiana-Jeffersonville with State Road 265, known locally as Segment A of the Heavy-Haul Route.

There are two separate projects that connect with the future State Road 265 exit at Old Salem Road. State, local and private organizations broke ground in October on Segment B of the Heavy-Haul Route between State Road 265 and the River Ridge Commerce Center.

In addition, Clark County is developing a project with INDOT to improve Old Salem Road from N. 6th Street in Utica to State Road 265.

View this message on the web	
?	

Customer Service: Angela Nichols 1030 Spring Street Jeffersonville, IN 47130 812-920-0586 anichols@indot.in.gov Media Contact: Will Wingfield

Update your subscriptions, modify your password or email address, or stop subscriptions at any time on your <u>Subscriber Preferences Page</u>. You will need to use your email address to log in. If you have questions or problems with the subscription service, please visit <u>subscriberhelp.govdelivery.com</u>.

This service is provided to you at no charge by Indiana Department of Transportation.

Click here to receive Silver Alerts.

317-233-4675

wwingfield@indot.in.gov

This email was sent to anichols@indot.in.gov using GovDelivery, on behalf of: Indiana Department of Transportation \cdot 100 N. Senate Ave., IGCN 755 \cdot Indianapolis, IN 46204 \cdot 866-849-1368



From: Indiana Department of Transportation

To: Nichols, Angela L

Subject: Reminder: Open House Scheduled Jan. 28 for New Road from Jeff Port to S.R. 265

Date: Monday, January 25, 2016 9:32:08 AM

Indiana Department of Transportation News Release
indiana Department of Transportation News Neicase
_

Reminder: Open House Scheduled Jan. 28 for New Road from Jeff Port to S.R. 265

The public is invited to attend an open house on Thursday, Jan. 28, to learn preliminary information about a proposed new road, known locally as Segment A of the Heavy-Haul Transportation Corridor, which would connect the Ports of Indiana-Jeffersonville with the future State Road 265 exit at Old Salem Road.

The open house will be held from 6:30 p.m. to 8 p.m. at Utica Elementary School, located at 210 Maplehurst Drive in Jeffersonville, just off Utica Sellersburg Road near the Greater Clark County Schools Administration Building. Project maps and other information will be on display. The public is invited to share comments and questions with project-team members during the informal open house before and after a presentation that begins at 7 p.m.

About the project

The Indiana Economic Development Corporation, the Ports of Indiana, the Kentuckiana Regional Planning and Development Agency, Clark County, the City of Jeffersonville Redevelopment Commission and the River Ridge Development Authority are partnering with the Indiana Department of Transportation to develop the federally funded project. The need for the proposed project is to address rapid industrial and commercial growth in the area that will increase heavy-haul vehicles mixing with local traffic.

Federal law requires review and documentation of the project's potential impacts. The ongoing impact review has identified an approximately 1.3-mile-wide study area in which route alternatives are being assessed.

Other nearby projects

The Thursday, Jan. 28, open house will only discuss the proposed new road connecting the Ports of Indiana-Jeffersonville with State Road 265, known locally as Segment A of the Heavy-Haul Route.

There are two separate projects that connect with the future State Road 265 exit at Old Salem Road. State, local and private organizations broke ground in October on Segment B of the Heavy-Haul Route between State Road 265 and the River Ridge Commerce Center.			
In addition, Clark County is developing a project with INDOT to improve Old Salem Road from N. 6th			
direct in direct to diate Notat 255.			
View this message on the web			
?			
Street in Utica to State Road 265.			



Update your subscriptions, modify your password or email address, or stop subscriptions at any time on your <u>Subscriber Preferences Page</u>. You will need to use your email address to log in. If you have questions or problems with the subscription service, please visit <u>subscriberhelp.govdelivery.com</u>.

This service is provided to you at no charge by Indiana Department of Transportation.

Click here to receive Silver Alerts.

This email was sent to anichols@indot.in.gov using GovDelivery, on behalf of: Indiana Department of Transportation \cdot 100 N. Senate Ave., IGCN 755 \cdot Indianapolis, IN 46204 \cdot 866-849-1368



SIGN-IN SHEET PLEASE PRINT DATE: 2016-01-28

HEAVY HAUL TRANSPORTATION CORRIDOR (SEGMENT A) PUBLIC MEETING

Before including your address, phone number, e-mail address, or other personal identifying information on the meeting Sign-In Sheet or on your comment submittal, be advised that your comment ~ including your personal identifying information ~ may be made publicly available at any time. While you can ask us to withhold personal identifying information from public review, we cannot guarantee that we will be able to do so.

NAME	ADDRESS	EMAIL-OPTIONAL
Kim Harbin	105 NGAStreet	Kimray SG @ hotmail.com
Joanna Penn	3110 New Chapel	je payra e hotmail. 12.
Tom TRICH	2118 Ottica Sellesburg	Louthedutchman 1@ 11ve. Con
Melinda Anderson	2118 Otre - Sellersby Re	M. nanderson & Sbrylubal. nel
Scott STEW AMI	1302 Pont Rord Left	SSTEWANTE ponts of INDIA. CO
Stoart May	179 W. 150 E. Washington, IN 47501	Storetm @ scindy, com
DONNA KittRELL	1702 Utien SBURG Rd.	
Dan & Oche 111	1808 Utica Dellesbrogko.	
Davil Kelly	1706 Hica - Sellusher Dr	Cherikeller 77@ yahoo, com



SIGN-IN SHEET PLEASE PRINT DATE: 2016-01-28

HEAVY HAUL TRANSPORTATION CORRIDOR (SEGMENT A) PUBLIC MEETING

Before including your address, phone number, e-mail address, or other personal identifying information on the meeting Sign-In Sheet or on your comment submittal, be advised that your comment ~ including your personal identifying information ~ may be made publicly available at any time. While you can ask us to withhold personal identifying information from public review, we cannot guarantee that we will be able to do so.

NAME	ADDRESS	EMAIL-OPTIONAL
RANDY WARMAN	7260 SHADELAND STN	rwarma Structure point.
Marc Aldenbrand	6200 E Hry 62	Marce rivery dge cc. com
Bob Stein	,	
RICH STEPHENSON	3615 ALYN G 47130	RICKY W STEPHENSONA MAHOO
Tarrad Stephenson	3615 AlynC+ 4730	tana dianetagima
JAM HORTON &	5515 CORYDON RIDGEDUE	
MICHELE HORTON	1	
BRIAN LENFERT	655 PARKWOOD CLARKENILLE	-
Bill + Debbie Wanke	1513 Fox Den Dr Jeff	



SIGN-IN SHEET PLEASE PRINT DATE: 2016-01-28

HEAVY HAUL TRANSPORTATION CORRIDOR (SEGMENT A) PUBLIC MEETING

Before including your address, phone number, e-mail address, or other personal identifying information on the meeting Sign-In Sheet or on your comment submittal, be advised that your comment ~ including your personal identifying information ~ may be made publicly available at any time. While you can ask us to withhold personal identifying information from public review, we cannot guarantee that we will be able to do so.

NAME	ADDRESS	EMAIL-OPTIONAL
DIMMY CINTER	115 5 4° UTIA	
Jim Buss	1701 Fox Hour	BUSSMAN 17015 GMAIL. COM
BONIFA SteWE WILLMAN	1720 Utica Sellersburg	
STEPHEN M. STARCK	1864 UTICA- SELLERSBURG.	STEPHEN STARCK @ GMAIL
Josh Culver	1760 shedelad star Indianpolis, In	sculvere structure point com
John W Stean	5312 Chateau Copt Jeffu.	Ishean Otwo com
DENN9 HILL	5753 LENTZIER JEH	DMH DHERITABELINES LLC. COM
Eizabeth Beilman	News & Tribine	elizabeth, beilmana newsoundtribune.
Rick Marguis		rick, marguised do to gov
Msharmad Hayeet		Mohammad. Hajeer @ dot- gov



SIGN-IN SHEET	PLEASE PRINT	DATE: 2016-01-28

HEAVY HAUL TRANSPORTATION CORRIDOR (SEGMENT A) PUBLIC MEETING

Before including your address, phone number, e-mail address, or other personal identifying information on the meeting Sign-In Sheet or on your comment submittal, be advised that your comment ~ including your personal identifying information ~ may be made publicly available at any time. While you can ask us to withhold personal identifying information from public review, we cannot guarantee that we will be able to do so.

NAME	ADDRESS	/ EMAIL-OPTIONAL
Rob WAIZ	3313 LAKewood Blue	
KevIN WILKERSON	271 WEBSTER BLVD	
LEON NOEL	711 OLD SALEM RD.	
Ed Green		ed@C2 Strategic.com
Janet Hill	1011 Utica Charlestown Rd	J
Abtt Oven	909 Capital Hills D. Jeff	mousene city of jett. net
(Gues Grood	1519 Gleubrook PK.	



INDIANA DEPARTMENT OF TRANSPORTATION



Driving Indiana's Economic Growth

January 28, 2016

Heavy Haul Transportation Corridor - Segment A

The Heavy Haul Transportation Corridor is a set of projects that will connect the River Ridge Commerce Center with the Port of Indiana-Jeffersonville through the new SR 265/Old Salem Rd interchange being constructed as part of the Ohio River Bridges East End Crossing Project.

These projects, which total \$30.4 million, are being facilitated by the Indiana Department of Transportation (INDOT). They will be funded through a partnership of the Federal Highway Administration (FHWA), INDOT, River Ridge Development Authority (RRDA), Ports of Indiana (POI), Clark County and the City of Jeffersonville. United Consulting and American Structurepoint are acting on behalf of the parties to plan and design these three projects, each on an independent schedule and each with its own function.

Segment A - between SR 265 and Port of Indiana-Jeffersonville

This project will connect the POI to the SR 265 interchange at Old Salem Road. A timeline for this project has not been finalized. An Environmental Assessment (EA) for Segment A is in progress and is expected to be completed in early 2017. Right-of-way acquisition will follow during 2017 and 2018 and the construction contract should be let in spring of 2019. *Project Budget - \$18,600,000*

Other Segments of the Heavy Haul Transportation Corridor

Segment B - from SR 265 through River Ridge Commerce Center to SR 62

This project will be designed and constructed without any Federal funds. The project was advertised for bids on Aug. 18, 2015, by RRDA and is scheduled to open to traffic by end of 2016 to coincide with the scheduled opening of the new East End Bridge across the Ohio River, connecting Utica in Southern Indiana to Prospect, Kentucky. *Project Budget - \$10,500,000*

Segment C - New rail corridor between POI and RRDA

This project will acquire the separate right-of-way for a new rail connection between River Ridge and the Port that will be designed and constructed at a later date under a separate project. Ultimately, this project will enable the Port to handle more freight capacity and transfer bulk products more efficiently from trucks and rail to barges.

Project Budget - \$1,300,000

Other Regionally Significant Projects

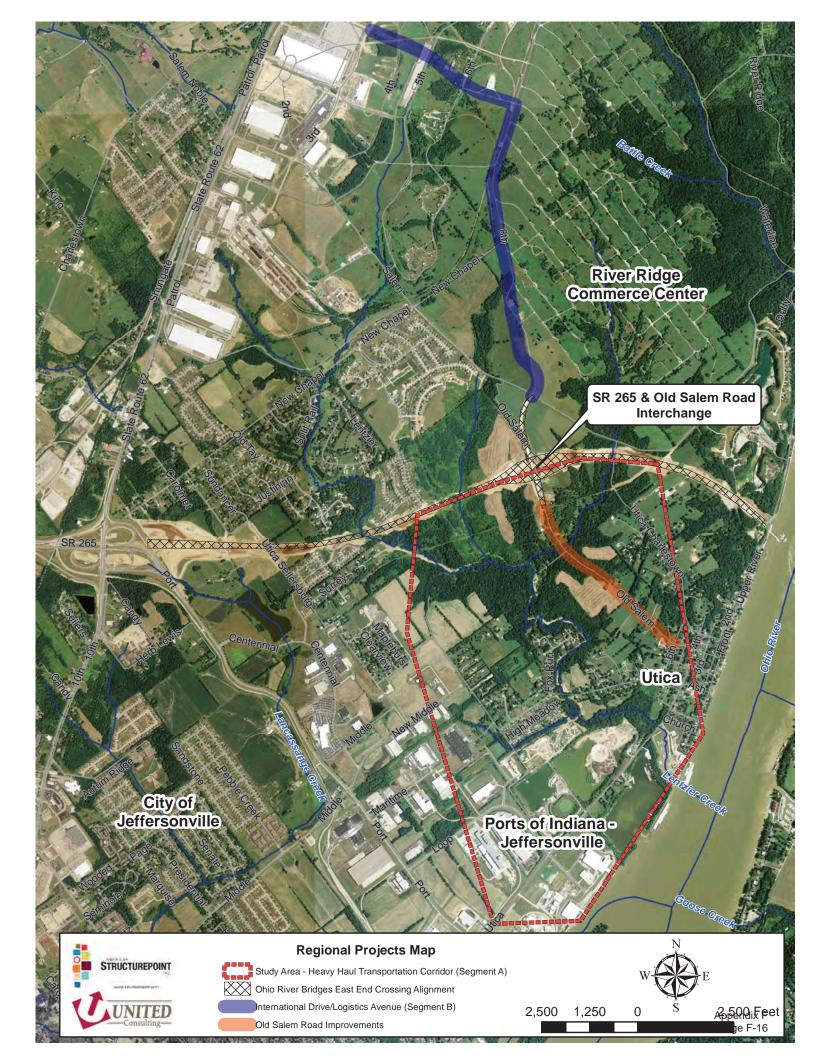
Old Salem Road Improvement

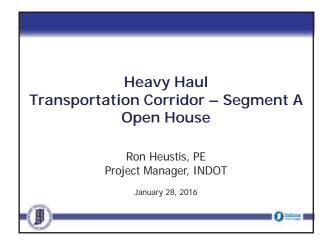
Separate from the three Heavy Haul Transportation Corridor projects, the Old Salem Road improvement project will improve the existing roadway to two 11 foot lanes with shoulders and improved drainage from SR 265 to 6th Street in Utica. The northern end near SR 265 will intersect with Segment A of the Heavy Haul Transportation Corridor. The proposed letting date is August 2016. Right-of-way acquisition is currently underway. HNTB is acting as the consultant for INDOT for planning and design of the project. *Project Budget - \$3,700,000*

Ohio River Bridges East End Crossing

As part of the Louisville-Southern Indiana Ohio River Bridges Project, the East End Crossing will construct a new connection between SR 265 in Indiana and I-71 in Kentucky, improving cross-river mobility, safety, and alleviating traffic congestion. The project started construction in 2013 and is scheduled to be open to traffic in late 2016.

Project Budget - \$1,050,000,000



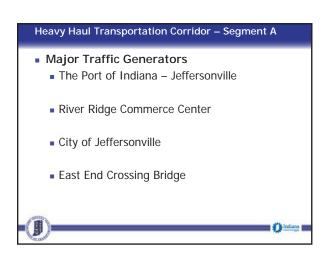


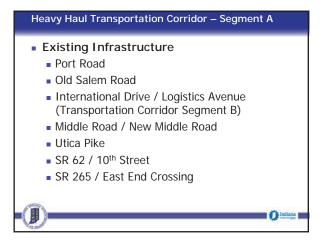




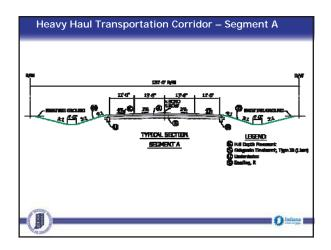









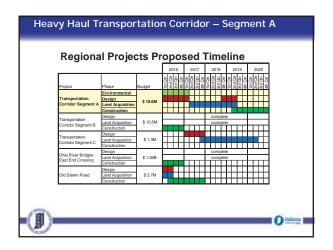





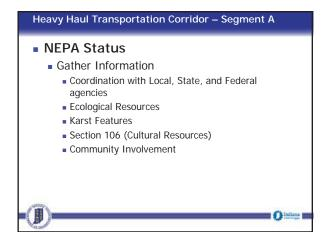








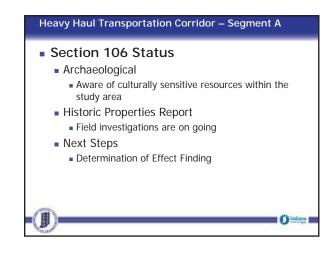


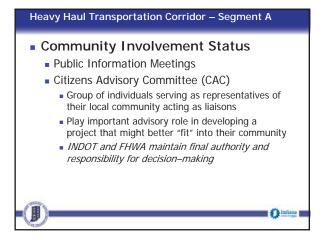














INDIANA DEPARTMENT OF TRANSPORTATION



Driving Indiana's Economic Growth

100 North Senate Avenue Room N642 Indianapolis, Indiana 46204 PHONE: (317) 234-0796 FAX: (317) 233-4929

Michael R. Pence, Governor Brandye L. Hendrickson, Commissioner

JANUARY 28, 2016

THE PURPOSE OF THIS MEETING IS TO PROVIDE INFORMATION TO CONCERNED CITIZENS AND TO RECEIVE INPUT AND FEEDBACK. THIS FORM IS PROVIDED FOR YOUR CONVENIENCE TO COMMENT ON THE PROJECT OR THE PRESENTATION. COMMENTS MAY BE SUBMITTED TODAY, OR MAILED ANYTIME IN THE NEXT **2 WEEKS TO OUR CONSULTANT:**

American Structurepoint, Inc.

Attn: Briana M. Hope, Environmental Project Manager

7260 Shadeland Station Indianapolis, Indiana 46256

Fax: (317) 543-0270

E-mail: bhope@structurepoint.com

FINAL COMMENT DATE: FEBRURAY 11, 2016

PROJECT: HEAVY HAUL TRANSPORTATION CORRIDOR-SEGMENT A **CLARK COUNTY (DES #: 1382612)**

		MI) TONI			
ADDRESS:	1728	Utica	Sellers	BURG -	Ro
	Jef	ter son	ville.	10 4	1130
E-MAIL: COMMENT	bw.			AIL . Con	
(h)e	still	Ne ed	MORE	direct	COMMUNICATION
			11/11/20		
		77.			100
SIGNATUR	E:				

Community Advisory Committee Nomination

A Community Advisory Committee (CAC) is being organized to participate in the development of the environmental and engineering evaluations, potentially continuing its direct involvement with the project through the preparation of final design plans.

The CAC will be selected from area residents, businesses and officials having direct interest in the project. Committee members will be selected as representatives of larger groups and will be responsible for coordinating and facilitating communications with their represented group.

The CAC is, just as the name states, an advisory group. The Committee will be solicited for input and comments which will assist in preparation of the environmental and engineering documents. Its input will be carefully considered as the project advances through the planning studies into the detailed design and eventually into construction.

You are invited to nominate an individual for inclusion as a member of the CAC. Please provide the information requested below to enable us to select a group of individuals which will desirably constitute a representative assembly of local citizens to guide the development of this project.

Nominee:	BONITA WILLMAN
Address:	1720 Utica Sellersburg Ro
Phone:	812-284-5080
E-Mail:	
What group	nee a resident/business in the area? o or organization does the nominee
represent?	
What speci regarding th	fic interests does the nominee have his project?
Additional	Comments:
31	
-	

INDIANA DEPARTMENT OF TRANSPORTATION



Driving Indiana's Economic Growth

100 North Senate Avenue Room N642 Indianapolis, Indiana 46204 PHONE: (317) 234-0796 FAX: (317) 233-4929

Michael R. Pence, Governor Brandye L. Hendrickson, Commissioner

JANUARY 28, 2016

THE PURPOSE OF THIS MEETING IS TO PROVIDE INFORMATION TO CONCERNED CITIZENS AND TO RECEIVE INPUT AND FEEDBACK. THIS FORM IS PROVIDED FOR YOUR CONVENIENCE TO COMMENT ON THE PROJECT OR THE PRESENTATION. COMMENTS MAY BE SUBMITTED TODAY, OR MAILED ANYTIME IN THE NEXT 2 WEEKS TO OUR CONSULTANT:

American Structurepoint, Inc.

Attn: Briana M. Hope, Environmental Project Manager

7260 Shadeland Station Indianapolis, Indiana 46256

Fax: (317) 543-0270

E-mail: bhope@structurepoint.com

FINAL COMMENT DATE: FEBRURAY 11, 2016

PROJECT: HEAVY HAUL TRANSPORTATION CORRIDOR-SEGMENT A CLARK COUNTY (DES #: 1382612)

NAME: (PL	EASE PRINT) ZONNA KIHROL
ADDRESS:	1702 Utica Sellersburg Rd.
	Jeff, IN 47/30
E-MAIL:	dowNA. KittRell @ VAhoo. com
COMMENT	
SIGNATUR	E:

Community Advisory Committee Nomination

A Community Advisory Committee (CAC) is being organized to participate in the development of the environmental and engineering evaluations, potentially continuing its direct involvement with the project through the preparation of final design plans.

The CAC will be selected from area residents, businesses and officials having direct interest in the project. Committee members will be selected as representatives of larger groups and will be responsible for coordinating and facilitating communications with their represented group.

The CAC is, just as the name states, an advisory group. The Committee will be solicited for input and comments which will assist in preparation of the environmental and engineering documents. Its input will be carefully considered as the project advances through the planning studies into the detailed design and eventually into construction.

You are invited to nominate an individual for inclusion as a member of the CAC. Please provide the information requested below to enable us to select a group of individuals which will desirably constitute a representative assembly of local citizens to guide the development of this project.

Nominee: Bonita Willman
Address: 1720 Utica Sellersburg Rd.
Phone: Jeffersonville, IN. 47130
E-Mail: b.W. Bluedoga gmail. com
Is the nominee a resident/business in the area?
What group or organization does the nominee represent?
What specific interests does the nominee have regarding this project?
Additional Comments:

INDIANA DEPARTMENT OF TRANSPORTATION



Driving Indiana's Economic Growth

100 North Senate Avenue Room N642 Indianapolis, Indiana 46204 PHONE: (317) 234-0796 FAX: (317) 233-4929 Michael R. Pence, Governor Brandye L. Hendrickson, Commissioner

JANUARY 28, 2016

THE PURPOSE OF THIS MEETING IS TO PROVIDE INFORMATION TO CONCERNED CITIZENS AND TO RECEIVE INPUT AND FEEDBACK. THIS FORM IS PROVIDED FOR YOUR CONVENIENCE TO COMMENT ON THE PROJECT OR THE PRESENTATION. COMMENTS MAY BE SUBMITTED TODAY, OR MAILED ANYTIME IN THE NEXT 2 WEEKS TO OUR CONSULTANT:

American Structurepoint, Inc.

Attn: Briana M. Hope, Environmental Project Manager

7260 Shadeland Station Indianapolis, Indiana 46256

Fax: (317) 543-0270

E-mail: bhope@structurepoint.com

FINAL COMMENT DATE: FEBRURAY 11, 2016

PROJECT: HEAVY HAUL TRANSPORTATION CORRIDOR-SEGMENT A CLARK COUNTY (DES #: 1382612)

NAME: (PLEA	ASE PRINT)				
ADDRESS: _					
E-MAIL: COMMENTS:					
E			7000		
SICNATUDE.		313.50	10 E	- T-	

Community Advisory Committee Nomination

A Community Advisory Committee (CAC) is being organized to participate in the development of the environmental and engineering evaluations, potentially continuing its direct involvement with the project through the preparation of final design plans.

The CAC will be selected from area residents, businesses and officials having direct interest in the project. Committee members will be selected as representatives of larger groups and will be responsible for coordinating and facilitating communications with their represented group.

The CAC is, just as the name states, an advisory group. The Committee will be solicited for input and comments which will assist in preparation of the environmental and engineering documents. Its input will be carefully considered as the project advances through the planning studies into the detailed design and eventually into construction.

You are invited to nominate an individual for inclusion as a member of the CAC. Please provide the information requested below to enable us to select a group of individuals which will desirably constitute a representative assembly of local citizens to guide the development of this project.

Nominee:	Bob Hill	
Address:	1011 Utica Charleston	on Rd, Jeff. 47130
Phone:	812-282-0524	
E-Mail:	Jan Far	mer bobe hiddenhill nursery com
Is the nomi	nee a resident/business in the area?	both
What group represent?	or organization does the nominee	Utica
_	fic interests does the nominee have his project?	
Additional	Comments: He is ver questions	y good at asking the right s. the is a retired journalist

INDIANA DEPARTMENT OF TRANSPORTATION



Driving Indiana's Economic Growth

100 North Senate Avenue Room N642 Indianapolis, Indiana 46204 PHONE: (317) 234-0796 FAX: (317) 233-4929

Michael R. Pence, Governor Brandye L. Hendrickson, Commissioner

JANUARY 28, 2016

THE PURPOSE OF THIS MEETING IS TO PROVIDE INFORMATION TO CONCERNED CITIZENS AND TO RECEIVE INPUT AND FEEDBACK. THIS FORM IS PROVIDED FOR YOUR CONVENIENCE TO COMMENT ON THE PROJECT OR THE PRESENTATION. COMMENTS MAY BE SUBMITTED TODAY, OR MAILED ANYTIME IN THE NEXT 2 WEEKS TO OUR CONSULTANT:

American Structurepoint, Inc.

Attn: Briana M. Hope, Environmental Project Manager

7260 Shadeland Station Indianapolis, Indiana 46256

Fax: (317) 543-0270

E-mail: bhope@structurepoint.com

FINAL COMMENT DATE: FEBRURAY 11, 2016

PROJECT: HEAVY HAUL TRANSPORTATION CORRIDOR-SEGMENT A **CLARK COUNTY (DES #: 1382612)**

NAME: (PLEASE PRINT) **ADDRESS:** E-MAIL:

COMMENTS:

SIGNATURE

Community Advisory Committee Nomination

A Community Advisory Committee (CAC) is being organized to participate in the development of the environmental and engineering evaluations, potentially continuing its direct involvement with the project through the preparation of final design plans.

The CAC will be selected from area residents, businesses and officials having direct interest in the project. Committee members will be selected as representatives of larger groups and will be responsible for coordinating and facilitating communications with their represented group.

The CAC is, just as the name states, an advisory group. The Committee will be solicited for input and comments which will assist in preparation of the environmental and engineering documents. Its input will be carefully considered as the project advances through the planning studies into the detailed design and eventually into construction.

You are invited to nominate an individual for inclusion as a member of the CAC. Please provide the information requested below to enable us to select a group of individuals which will desirably constitute a representative assembly of local citizens to guide the development of this project.

Nominee:	Bonita W	allman
Address:	1720 Utica	Sellenburg Rd. Jeff. and. 4.
Phone:	812 - 284-	5080
E-Mail:		
What group represent? What specified was a specified with the specified with the specified was a specified was a specified with the specified was a specified with the specified was a specified with the specified was a specifie	nee a resident/business in the are o or organization does the nomine fic interests does the nominee has his project?	nee home owner
nes	y hall wall.	
Additional	Comments:	
- 3	3800 - 300	
	2011 177 S	
25.57	- w - 30 f	

130

From: Indiana Department of Transportation

To: Nichols, Angela L

Subject: April 5 Open House Scheduled for Heavy Haul Transportation Corridor

Date: Tuesday, March 28, 2017 8:36:14 AM

April 5, 2017 Public Information meeting materials

Having trouble viewing this email? View it as a Web page.

Indiana Department of Transportation News Release



April 5 Open House Scheduled for Heavy Haul Transportation Corridor

Update on proposed routes connecting ports with State Road 265

CLARK COUNTY, Ind. -- The public is invited to attend an open house on Wednesday, April 5 to learn about route alternatives being considered for the Heavy Haul Transportation Corridor connecting the Ports of Indiana-Jeffersonville with the State Road 265 exit at Old Salem Road.

The open house will be held from 6:30 to 8 p.m. at Utica Elementary School, 210 Maplehurst Drive in Jeffersonville. The school is just off Utica Sellersburg Road near the Greater Clark County Schools Administration Building.

Project maps and other information will be on display. The public is invited to share comments and questions with members of the project team during the informal open house before and after a presentation that begins at 7 p.m.

With advance notice, special accommodations will be made for individuals needing auxiliary aids or services of interpreters, signers, readers, or large print. Anyone with such needs should contact Rickie Clark with the Indiana Department of Transportation's Office of Public Involvement at 317-232-6601 or relark@indot.in.gov.

About the project

The Indiana Economic Development Corporation, the Ports of Indiana, the Kentuckiana Regional Planning and Development Agency, Clark County, the City of Jeffersonville Redevelopment Commission, and the River Ridge Development Authority are partnering with INDOT to develop the federally funded project. The proposed project is needed to address rapid industrial and commercial growth in the area that will increase heavy-haul vehicles mixing with local traffic.

Federal law requires review and documentation of the project's potential impacts. The ongoing impact review has identified an approximately 1.3-mile-wide study area in which route alternatives are being assessed.

The April 5 open house will focus only on the proposed new road connecting the Ports of Indiana-Jeffersonville with State Road 265, known as Segment A of the Heavy-Haul Transportation Corridor. Segment B connecting State Road 265 with River Ridge Commerce Center was completed in December 2016 and is now known as International Drive. The impact review for the purchase of rail right of way, known as Segment C, will be completed after the Segment A review is completed and approved.

Old Salem Road

INDOT and Clark County have awarded a separate, \$3 million contract to T & C Contracting Inc. of

	ouisville to rebuild and improve about 1 mile of Old Salem Road from 6th Street in Utica to the State oad 265 interchange.
lir	old Salem Road remains closed just south of State Road 265 as crews clear trees and relocate utility nes ahead of road construction. Access to Utica from State Road 265 remains via the State Road 2/Port Road exit.
be	nder the contract, work will shift from tree clearing and utility relocation to road construction eginning on or after May 1. The newly improved Old Salem Road is scheduled to open for traffic by ec. 31, 2017, pending weather and other factors.
	?
С	ustomer Service
١N	NDOT Seymour District
18	85 Agrico Lane
S	eymour, IN 47274
8	77-305-7611
Se	ecommunications@indot.IN.gov
M	ledia Contacts
W	/ill Wingfield, 317-233-4675 or wwingfield@indot.in.gov
Α	ndy Dietrick, 317-232-4005 or adietrick@indot.in.gov
L	2
	?

Update your subscriptions, modify your password or email address, or stop subscriptions at any time on your <u>Subscriber Preferences Page</u>. You will need to use your email address to log in. If you have questions or problems with the subscription service, please visit <u>subscriberhelp.govdelivery.com</u>.

This service is provided to you at no charge by <u>Indiana Department of Transportation</u>.

Click here to receive Silver Alerts.

This email was sent to anichols@indot.in.gov using GovDelivery, on behalf of: Indiana Department of Transportation \cdot 100 N. Senate Ave., IGCN 755 \cdot Indianapolis, IN 46204 \cdot 866-849-1368



From: Indiana Department of Transportation

To: Nichols, Angela L

Subject: Reminder: Wednesday Open House Scheduled for Heavy Haul Transportation Corridor

Date: Monday, April 03, 2017 10:11:39 AM

Having trouble viewing this email? View it as a Web page.

Indiana Department of Transportation News Release



Reminder: Wednesday Open House Scheduled for Heavy Haul Transportation Corridor

Update on proposed routes connecting ports with State Road 265

CLARK COUNTY, Ind. -- The public is invited to attend an open house on Wednesday, April 5 to learn about route alternatives being considered for the Heavy Haul Transportation Corridor connecting the Ports of Indiana-Jeffersonville with the State Road 265 exit at Old Salem Road.

The open house will be held from 6:30 to 8 p.m. at Utica Elementary School, 210 Maplehurst Drive in Jeffersonville. The school is just off Utica Sellersburg Road near the Greater Clark County Schools Administration Building.

Project maps and other information will be on display. The public is invited to share comments and questions with members of the project team during the informal open house before and after a presentation that begins at 7 p.m.

With advance notice, special accommodations will be made for individuals needing auxiliary aids or services of interpreters, signers, readers, or large print. Anyone with such needs should contact Rickie Clark with the Indiana Department of Transportation's Office of Public Involvement at 317-232-6601 or relark@indot.in.gov.

About the project

The Indiana Economic Development Corporation, the Ports of Indiana, the Kentuckiana Regional Planning and Development Agency, Clark County, the City of Jeffersonville Redevelopment Commission, and the River Ridge Development Authority are partnering with INDOT to develop the federally funded project. The proposed project is needed to address rapid industrial and commercial growth in the area that will increase heavy-haul vehicles mixing with local traffic.

Federal law requires review and documentation of the project's potential impacts. The ongoing impact review has identified an approximately 1.3-mile-wide study area in which route alternatives are being assessed.

The April 5 open house will focus only on the proposed new road connecting the Ports of Indiana-Jeffersonville with State Road 265, known as Segment A of the Heavy-Haul Transportation Corridor. Segment B connecting State Road 265 with River Ridge Commerce Center was completed in December 2016 and is now known as International Drive. The impact review for the purchase of rail right of way, known as Segment C, will be completed after the Segment A review is completed and approved.

Old Salem Road

INDOT and Clark County have awarded a separate, \$3 million contract to T & C Contracting Inc. of

Louisville to rebuild and improve ab Road 265 interchange.	out 1 mile of Old Salem Road from 6th Street in Utica to the State	
Old Salem Road remains closed just south of State Road 265 as crews clear trees and relocate utility lines ahead of road construction. Access to Utica from State Road 265 remains via the State Road 62/Port Road exit.		
	om tree clearing and utility relocation to road construction ewly improved Old Salem Road is scheduled to open for traffic by d other factors.	
Customer Service		
INDOT Seymour District		
185 Agrico Lane		
Seymour, IN 47274		
877-305-7611		
secommunications@indot.IN.gov		
Media Contact		
Andy Dietrick		
317-232-4005		
adietrick@indot.in.gov		
	2	

Update your subscriptions, modify your password or email address, or stop subscriptions at any time on your <u>Subscriber Preferences Page</u>. You will need to use your email address to log in. If you have questions or problems with the subscription service, please visit <u>subscriberhelp.govdelivery.com</u>.

This service is provided to you at no charge by <u>Indiana Department of Transportation</u>.

Click here to receive Silver Alerts.

This email was sent to anichols@indot.in.gov using GovDelivery, on behalf of: Indiana Department of Transportation \cdot 100 N. Senate Ave., IGCN 755 \cdot Indianapolis, IN 46204 \cdot 866-849-1368



SIGN-IN SHEET	PLEASE PRINT	DATE: 2017-04-05
HEAVY	HAUL TRANSPORTATION CORF	RIDOR
Before including your address, phone number, e-mail add bmittal, be advised that your comment ~ including your p to withhold personal identifying inform		nade publicly available at any time. While you can ask us
NAME	ADDRESS	EMAIL-OPTIONAL
Marty Sabla		Marty SAbla@ GMuiL. Cou
KEN RUSH	3	Ken. Rush Epumat.
JACK COFFMAN		ICOFFMANQ CO.CLARK, IN. US
BODITA/Steve WILLMAN		tw. bluedog@gmail.co
PANIEL O CHERI KEITER		2-3
Joseph Rhodea		j the dea @ Voss Industries
JAMES BUSS		BUSSMAN 1701 OF GHAIL. COM
Daland D. Odes III		
Nathan Proitt	30 Quarternaster Quart	nproiteacity of jeffinet

Y HAUL TRANSPORTATION CORRID	OR
PUBLIC MEETING	
ur personal identifying information ~ may be mad	e publicly available at any time. Think you can also
ADDRESS	EMAIL-OPTIONAL
1616 UTTCA/Sollersburg Rd.	16
900 Lighthouse Dr. Jeth	ragilmor@aol.com
1722 utra/ Sellers burg Re	5 clar K 1722 8 AOLICE
	address, or other personal identifying information ur personal identifying information ~ may be made formation from public review, we cannot guarante ADDRESS ADDRESS 1616 UTTCA/SOLEASBARY Rel- 200 Augustanse Dr. Jaffansonvice

SIGN-IN SHEET	PLEASE PRINT	DATE: 2017-04-05
HFΔ	VY HAUL TRANSPORTATION CORRIDO	OR
nen	PUBLIC MEETING	
Before including your address, phone number, e-mai submittal, be advised that your comment ~ including y to withhold personal identifying i		publicly available at any time. While you can ask us
NAME	ADDRESS	EMAIL-OPTIONAL
Millo Mallus	4514 Lorgium Beach	DOCUM ATHIS BELL SOUTH
Scott Stawart	1402 Pont Rond, Jeff.	SSKWANTE PUNTS OF INDIMA.
Rathy Eaton McKalp	2,,	,
Rob WAIZ		runize city of Jeft
P.00		
	3-2-0	

SIGN-IN SHEET	PLEASE PRINT	DATE: 2017-04-05
HEA	AVY HAUL TRANSPORTATION CORRIDO	DR
	PUBLIC MEETING	
submittal, be advised that your comment ~ including	il address, or other personal identifying information of your personal identifying information ~ may be made information from public review, we cannot guarante	publicly available at any time. While you can ask us
NAME	ADDRESS	EMAIL-OPTIONAL
Melinda Romans	1726 Wica Sellersburg Pd	melinda romans Cyahoo. Co
DONNAY FLOYD KITHEELC	1702 UtiCA Sellersburgs	el down Kithella yAloo. Co
Roberta Kent (Kent)	1806 Utica - Sellersburg	Rd
BRIAN DIKON	50/ E. Court Aux	bdixonaco.clark.
Roding 61055	717 Mayor Gran Clarkwill	15,00 @ porty of indian.com
		A PRODUCTION OF THE RESIDENCE OF THE SECOND COMMENTS.

www.in.gov/indot

SIGN-IN SHEET	PLEASE PRINT	DATE: 2017-04-05

HEAVY HAUL TRANSPORTATION CORRIDOR PUBLIC MEETING

Before including your address, phone number, e-mail address, or other personal identifying information on the meeting Sign-In Sheet or on your comment submittal, be advised that your comment including your personal identifying information may be made publicly available at any time. While you can ask us to withhold personal identifying information from public review, we cannot guarantee that we will be able to do so.

NAME	ADDRESS	EMAIL-OPTIONAL	
Paul Tinnell	1200 Brown Forman Rd 47130	Partine 1 @ Cakesper effection	s, con
Debbie Wanke	1513 Fox Den Dr. 47130	dajwanke @ gmail. com	
John Groun	4415 chickasawhaw Dr	John Croar Com	
Chart Reischl	827 mechanic St. Jeff.	Creischle City of jeft net.	
STEPHEN M. STARCK	1804 UTICA. 5-BUKG Rd.	STEPHEN STARGE & COMAIL	
RONNIE HATTABAUGH	1806 OTICA-SBURY Rd	(Comi Hallat)	
BZCINAUKE	1513 FOX DEN DRIVE	W. WANKE @ INSIGH bb. CA	m
Victoria Remmes	6215 Avrora De Char	W. WANKE @ INSTERT BB. CA esseum, IN 47/18/1	
Brian Rommes	11		



www.in.gov/indot



INDIANA DEPARTMENT OF TRANSPORTATION

April 5, 2017 Open House - Heavy Haul Transportation Corridor

Update on proposed routes connecting ports with State Road 265

About the project

The Indiana Economic Development Corporation, the Ports of Indiana, the Kentuckiana Regional Planning and Development Agency, Clark County, the City of Jeffersonville Redevelopment Commission, and the River Ridge Development Authority are partnering with INDOT to develop the federally funded project. The proposed project is needed to address rapid industrial and commercial growth in the area that will increase heavy-haul vehicles mixing with local traffic.

Federal law requires review and documentation of the project's potential impacts. The ongoing impact review has identified an approximately 1.3-mile-wide study area in which route alternatives are being assessed.

The April 5 open house will focus only on the proposed new road connecting the Ports of Indiana-Jeffersonville with State Road 265, known as Segment A of the Heavy-Haul Transportation Corridor. Segment B connecting State Road 265 with River Ridge Commerce Center was completed in December 2016 and is now known as International Drive. The impact review for the purchase of rail right of way, known as Segment C, will be completed after the Segment A review is completed and approved.

Old Salem Road

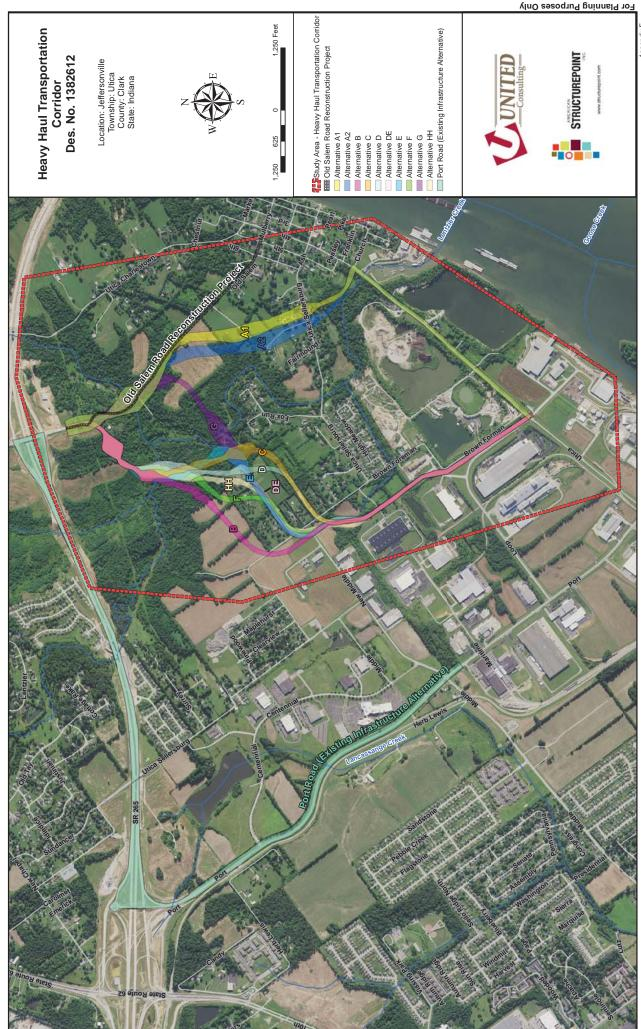
INDOT and Clark County have awarded a separate, \$3 million contract to T & C Contracting Inc. of Louisville to rebuild and improve about 1 mile of Old Salem Road from 6th Street in Utica to the State Road 265 interchange.

Old Salem Road remains closed just south of State Road 265 as crews clear trees and relocate utility lines ahead of road construction. Access to Utica from State Road 265 remains via the State Road 62/Port Road exit.

Under the contract, work will shift from tree clearing and utility relocation to road construction beginning on or after May 1. The newly improved Old Salem Road is scheduled to open for traffic by Dec. 31, 2017, pending weather and other factors.

Customer Service

INDOT Seymour District 185 Agrico Lane Seymour, IN 47274 877-305-7611 secommunications@indot.IN.gov



INDIANA ROLLANDIANA PORTANA PO

INDIANA DEPARTMENT OF TRANSPORTATION

100 North Senate Avenue Room N642 Indianapolis, Indiana 46204 PHONE: (317) 234-0796 FAX: (317) 233-4929 **Eric Holcomb, Governor Joe McGuinness, Commissioner**

THE PURPOSE OF THIS MEETING IS TO PROVIDE INFORMATION TO CONCERNED CITIZENS AND TO RECEIVE INPUT AND FEEDBACK. THIS FORM IS PROVIDED FOR YOUR CONVENIENCE TO COMMENT ON THE PROJECT OR THE PRESENTATION. COMMENTS MAY BE SUBMITTED TODAY, OR MAILED ANYTIME IN THE NEXT 2 WEEKS TO OUR CONSULTANT:

American Structurepoint, Inc.

Attn: Briana M. Hope, Environmental Project Manager

7260 Shadeland Station Indianapolis, Indiana 46256

Fax: (317) 543-0270

SIGNATURE: _

E-mail: bhope@structurepoint.com

FINAL COMMENT DATE: April 19, 2017

PROJECT: HEAVY HAUL TRANSPORTATION CORRIDOR CLARK COUNTY (DES #: 1382612)

NAME: (PLEASE PRINT)	
ADDRESS:	
E-MAIL:	
COMMENTS:	

A Community Advisory Committee (CAC) is being organized to participate in the development of the environmental and engineering evaluations, potentially continuing its direct involvement with the project through the preparation of final design plans.

The CAC will be selected from area residents, businesses and officials having direct interest in the project. Committee members will be selected as representatives of larger groups and will be responsible for coordinating and facilitating communications with their represented group.

The CAC is, just as the name states, an advisory group. The Committee will be solicited for input and comments which will assist in preparation of the environmental and engineering documents. Its input will be carefully considered as the project advances through the planning studies into the detailed design and eventually into construction.

You are invited to nominate an individual for inclusion as a member of the CAC. Please provide the information requested below to enable us to select a group of individuals which will desirably constitute a representative assembly of local citizens to guide the development of this project.

Nominee:	
Address:	
Phone:	
E-Mail:	
Is the nominee a resident/business in the area?	
What group or organization does the nominee represent?	
What specific interests does the nominee have regarding this project?	
Additional Comments:	

Heavy Haul Transportation Corridor Open House

Ron Heustis, PE Project Manager, INDOT

Project Team

- Indiana Department of Transportation
- Federal Highway Administration
- City of Jeffersonville
- Clark County
- Indiana Economic Development Corporation
- Ports of Indiana
- River Ridge Development Authority
- United Consulting
- American Structurepoint

Meeting Agenda

- Public Information Meeting
- Alternatives for Consideration
- Proposed Project Schedule
- Alternatives Screening Matrix
- Land Acquisition Process
- Open House

Alternatives Development

- All alternatives are initially developed based on engineering considerations specific to the proposed project (speed, vehicles, known site conditions)
- Consideration given to constructability, including factors such as deviations from standards, accessibility to site, traffic maintenance, unusual construction techniques required
- Design Criteria
 - New 2-lane roadway or sufficient capacity for additional demand on existing alternatives
 - Designed to Heavy Haul standards (maximum vehicle weight of 134,000 lbs)
 - 35-mph speed limit

Alternatives Development (cont.)

- Existing infrastructure alternatives
 - Widen and reconstruct Port Road (Alternate Port Road)
 - Additional capacity required
 - Additional pavement structure required for Heavy Haul vehicles
 - Widen SR 265 over Lentzier Creek tributary for extension of acceleration lane
 - Utica Pike and Old Salem Road alternatives (Alternatives A1 and A2)
 - Widen and reconstruct Utica Pike and Old Salem Road
 - Additional capacity required
 - Additional pavement structure required for Heavy Haul vehicles
 - Address roadway grades that exceed allowable grade for Heavy Haul vehicles

Alternatives Development (cont.)

- New terrain alternatives
 - Alternates B, C, D, E, F, G, DE, HH
 - New 2-lane roadway
 - New bridge over Lentzier Creek

Alternatives Development (cont.)

- Alternatives A1, A2, and B
 - Based on connectivity, engineering considerations and environmental information available to desktop review
- Alternatives C, D, E, F, G
 - Changes made based on initial input from resource agencies and field investigations
- Alternatives DE, HH
 - Further changes made based on additional input from resource agencies and additional field investigations



Proposed Project Schedule

Project schedule may be adjusted due to environmental, land acquisition, or other circumstances

- Environmental started in second quarter of 2014 and continues to first quarter of 2018
- Design started in first quarter of 2016 and continues to second quarter of 2019
- Right-of-way acquisition starts in first quarter of 2018 and continues to second quarter of 2019
- Construction starts in third quarter of 2019 and continues into fourth quarter of 2020.

Regional Projects Proposed Timeline

Regional Projects Proposed Timeline

			ı	20	17			20	18			20	19	١		20	20			
Project	Phase	Budget	1st Qfr	2nd Qtr	3rd Qfr	4th Otr	1st Qtr	2nd Qtr	3rd Qfr	4th Qtr	1st Qtr	2nd Qtr	3rd Qtr	4th Qtr	1st Qtr	2nd Qtr	3rd Qtr	4th Oir		
Transportation Corridor Segment A	Environmental Design	\$ 18.6M																		
Corridor Segiment A	Land Acquisition Construction		H				E													
Transportation Corridor Segment B	Design Land Acquisition Construction	\$ 10.5M							E	COI	mpl mpl	ete								
Transportation Corridor Segment C	Environmental Design Land Acquisition	\$ 1.3M																		
Ohio River Bridges East End Crossing	Design Land Acquisition Construction	\$ 1.05B	E	_		_	F	COI	mpl mpl	ete	9				Ī			_		
Old Salem Road	Design Land Acquisition Construction	\$ 3.7M						COI	mpl	ete	H							_		

Alternative Screening Matrix

- Working to identify a preferred alternative
- Considerations
 - Purpose and need
 - Environmental
 - Engineering

Alternative Screening Matrix (cont.)

- Purpose and Need
 - Does alternative provide connectivity between existing infrastructure and major traffic generators?
 - Does the alternative address inadequate system connection south of the SR 265/Old Salem Road interchange?
 - Will the infrastructure be designed to effectively handle Heavy Haul vehicles?

Alternative Screening Matrix (cont.)

- Environmental considerations
 - Archaeological
 - Environmental justice
 - Farmland
 - Forest
 - Hazardous materials sites
 - Historic properties
 - Karst

- Noise
- New permanent right-of-way
- Residential/business relocations
- Section 4(f) property use
- Streams
- Surface water
- Wetlands

Alternative Screening Matrix (cont.)

- Engineering considerations
 - Constructability
 - Estimated cost
 - Length
 - New construction
 - Structure length



Community Involvement Status

- Public information meetings
- Citizens Advisory Committee (CAC)
 - Group of individuals serving as representatives of their local community acting as liaisons (neighborhood organizations, first responders, schools, etc.)
 - Play important advisory role in developing a project that might better "fit" into your community
 - INDOT and FHWA maintain final authority and responsibility for decision making
 - CAC meeting to be scheduled within next 3 to 6 months

Land Acquisition Process

- How land is purchased by local agencies explains the process of buying property needed for highway improvements
- Land acquisition process must follow the Uniform Act of 1970
- Uniform Act of 1970
 - All federal, state, and local governments must comply
 - Requires just compensation
- Acquisition process
 - Appraisals
 - Review appraisals
 - Negotiations (buying)
- Amount of compensation cannot be less than fair market value

Land Acquisition Process (cont.)

- Partial acquisition
 - Agency will state amount to be paid of the part of the land to be acquired.
 - Separate amount will be stated for damages to the portion retained.
 - If remainder has little or no value, agency will consider purchasing remainder.
- Agreement
 - When agreement is reached, owner will be asked to sign an option to buy, purchase agreement, easement, or deed.
- No agreement
 - Mediation
 - Condemnation

Feel free to view visuals and project layout displayed around the room and ask project questions to the Transportation Corridor Team.

CAC meeting materials

October 6, 2017

Ms. Pamela Fisher Director Indiana Economic Development Corporation 1 North Capitol Ave., Suite 700 Indianapolis, IN 46204

Re: Community Advisory Committee (CAC) Meeting

Heavy Haul Transportation Corridor Utica Township, Clark County, Indiana

Des. No. 1382612

Dear Ms. Fisher:

The Indiana Department of Transportation (INDOT); in partnership with the Indiana Economic Development Corporation, Jeffersonville Port of Indiana, Clark County Commissioners, City of Jeffersonville Redevelopment Authority, and River Ridge Development Authority; is developing a road project to provide a direct connection between the Jeffersonville Port of Indiana, the River Ridge Commerce Center (RRCC), and State Road 62. The project corridor generally extends north approximately 1.75 miles from the Port of Indiana to the SR 265/Old Salem Road interchange. The project is funded, in part, by the Federal Highway Administration (FHWA).

As part of the environmental analysis of this project, INDOT is forming a Community Advisory Committee (CAC) to gain input from the community and its leaders. CAC members serve as liaisons between the project management team and the groups/organizations they represent, as well as the larger community. The purpose of the CAC is to provide input regarding the transportation needs to be addressed by the project, alternatives to be considered, potential environmental impacts of the alternatives, and the means to address these impacts. Local residents, business leaders, and local stakeholders are being invited to serve on the CAC.

United Consulting and American Structurepoint, Inc., have been contracted by INDOT to perform the engineering design and environmental documentation and are also responsible for coordinating the public involvement process, which includes the CAC. You have been identified through coordination with the participating project partners as a possible member of the CAC because of your involvement in the community and/or your neighborhood.

You or one representative from your organization are being invited to participate at the CAC meeting, which will be held on Thursday, October 26, 2017, at the Indiana Department of Transportation Project Office, 1030 Spring Street, Jeffersonville, Indiana 47130. The meeting will begin at 1:00 PM and continue for approximately one hour.

A tentative agenda for this meeting is as follows:

- Introduction of the project team and history of the project
- Explanation of the Community Advisory Committee and its role in the development of the project
- Project timeline and project development process
- Review of Alternatives Screening Matrix and overview of the project and current design
- Questions and discussion
- Next steps

We appreciate your participation in the development of the Heavy Haul Transportation Corridor Project. Please do not hesitate to contact me at (317) 547-5580 or by email at lboits@structurepoint.com if you have any questions on the CAC process or about this meeting specifically. We look forward to meeting you on October 26, 2017.

Very truly yours,

American Structurepoint, Inc.

Leah S. Boits Environmental Project Manager

Distribution List:

Pam Fisher, Indiana Economic Development Corporation

Scott Stewart, Ports of Indiana

Jack Coffman, Clark County Commissioners

Rob Waiz, City of Jeffersonville

Jerry Acy, River Ridge Development Authority

Larry Chaney, Kentuckiana Regional Planning and Development Agency

Stacia Franklin, Clark County Planning and Zoning

Les Kavanaugh, Clark County Emergency Management Agency

Jamey Noel, Clark County Sheriff's Office

Leon Noel, Utica Township Volunteer Fire Department

Bonita Willman

Bob Hill

Henry Dorman, Town of Utica

Kenny Kavanaugh, City of Jeffersonville Police Department

Eric Hedrick, City of Jeffersonville Fire Department

Gary Gilmore, Gilmore Construction, Inc.

SIGN-IN SHEET	PLEASE PRINT	DATE: 2017-10-26

HEAVY HAUL TRANSPORATION CORRIDOR

COMMUNITY ADVISORY COMMITTEE

Before including your address, phone number, e-mail address, or other personal identifying information on the meeting Sign-In Sheet or on your comment submittal, be advised that your comment ~ including your personal identifying information from public review, we cannot guarantee that we will be able to do so.

Name	Initials	Representative	Agency/Corporation
Pamela Fisher		<i>t</i>	Indiana Economic Development Corporation
Scott Stewart	X		Ports of Indiana
Jack Coffman	0	5224 VANOA 950.	Clark County Commissioners
Rob Waiz	RW	45	City of Jeffersonville, Economic Development
Marc Hildenbrand	127	199	River Ridge Development Authority
Larry Chaney	1.2		Kentuckiana Regional Planning and Development Agency
Henry Dorman	(CON	afra Town DOARd	Town of Utica, Planning and Zoning Board
Stacia Franklin		2.5 2.*	Clark County Planning and Zoning
Les Kavanaugh		725-	Clark County Emergency Management Agency
Jamey Noel		7212 HA	Clark County Sheriff's Office
Kenny Kavanaugh	IKK	44	City of Jeffersonville Police Department
Eric Hedrick	/		City of Jeffersonville Fire Department
Leon Noel			Utica Township Volunteer Fire Department
Bonita Willman			
Bob Hill	BH		1 1 1 1 1 1 1 1 1 1 1 1 1 1 1 1 1 1 1
Gary Gilmore	RA	Gary & Ruth Gilmore	Gilmore Construction, Inc.
ANDY DIETRI	CK ACO 1	INDUT COMMUNICATIONS	INDOT
DAN MI	A DEM	GUMORE	
Becky Boyo	RSB	Gilmore	
Marc Hildenbra	ALL L	RRDA	



SIGN-IN SHEET	PLEASE PRINT	DATE: 2017-10-26
SIGIA-IIA SIIEET	FEEASC FRIIT	DATE: 2017-10-26

HEAVY HAUL TRANSPORATION CORRIDOR

COMMUNITY ADVISORY COMMITTEE

Before including your address, phone number, e-mail address, or other personal identifying information on the meeting Sign-In Sheet or on your comment submittal, be advised that your comment including your personal identifying information may be made publicly available at any time. While you can ask us to withhold personal identifying information from public review, we cannot guarantee that we will be able to do so.

Name	Initials	Representative	Agency/Corporation
Michelle Aller	-		PHWA-IN INDOT-CRO FHWA-IN United Consulting
Aneradha Kuma	LAK		INDOT-CRO
Nohammad Haji	- mh		FHWA - IN
Jeff Andrews	JRA		United Consulting
Laura Hilden			INDUT - ES
Ron Heustis			INDOT PM
(0.00)			
	\Box		
	\sqcup		
175 175		= 10	
	<u> </u>		
		45)	
		19.	
		99(0)	
		787	
		5-11	



Meeting Agenda

October 26, 2017

INDOT CAC Members 2. Community Advisory Committee (CAC) Briana Hope American Structurepoint • Purpose and Objectives • Rules of Engagement Comments and Feedback 3. Project Background Ron Heustis **INDOT** Purpose and Need • Project History and General Description • Project Development Process and Project Timeline 4. Project Alternatives Briana Hope American Structurepoint • Initial Alternatives – mapping and screening matrix • Refined Alternatives – mapping and screening matrix 5. Design Issues and Community Concerns Ron Heustis/Briana Hope INDOT/American Structurepoint

6. Open Forum

Noise

Access

• Construction Timeline

During ConstructionPermanent Access

CAC Members

Ron Heustis

7. Public Comment

1. Welcome and Introductions

CAC Purpose and Objectives

A Community Advisory Committee (CAC) is a group of individuals serving as representatives of their local community and neighborhood groups to act as a liaison for the exchange of information between the community and transportation officials. CAC members are given the opportunity to participate in the development of project evaluations, potentially continuing its direct involvement with the project through the preparation of final design plans for the proposed project. The Indiana Department of Transportation (INDOT), in partnership with Federal Highway Administration (FHWA) maintain final authority and responsibility concerning decision-making regarding the Heavy Haul Transportation Corridor project.

The purpose of a Community Advisory Committee (CAC) is, just as the name states, an <u>advisory</u> group. The CAC serves in an advisory capacity and its members play a role helping with the development of a transportation facility that fits its physical settings and preserves aesthetic, historic, and environmental resources within the community. The Committee will be solicited for input and comments which will assist in preparation of the environmental and engineering documents. Your input will be considered as the project advances through the planning studies into the detailed design and eventually into construction.

The Community Advisory Committee has been selected from area residents, businesses and officials having direct interest in the project. Committee members were selected as representatives of larger groups and will be responsible for coordinating and facilitating communications between INDOT, United Consulting, and American Structurepoint, Inc. as the project is developed.

Rules of Engagement

Mission: To assist INDOT and its partners by providing input on community issues and feedback on specific areas of project development. Members of the CAC will serve as liaisons to their respective groups/organizations and the community at-large.

Individuals selected to serve on the CAC will actively participate in the CAC process. The CAC meeting will be open to the public; however, space may be limited, and non-CAC members will be present in the capacity of observers. Time will be provided at the end of each CAC meeting for members of the public to provide comments.

All meetings will conform to the following Rules of Engagement, requiring participants to be:

- Considerate
- Open to new ideas
- Flexible
- Concise, and
- Brief

Discussion within the CAC will be limited to those specific areas of the project included in the agenda. Issues raised outside the agenda that are related to the project will be identified as "Parking Lot" items and will be discussed during the open forum. In general, discussion issues include such items as identification of community concerns, further refinements of issues discussed during project development, and other design features that might allow for the project to better "fit" into the community.

Meeting summaries will be prepared and sent out to CAC members.

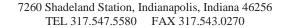
Comments and Feedback

Your comments on the proposed project are important to the environmental assessment process. CAC meeting minutes will be prepared to capture comments, ideas, and issues raised during the meeting. In addition to comments provided during the CAC meeting, the following options are offered as opportunities to submit comments on the project:

1. 4x6 index cards are available to write down any comments. These can be handed to one of the members of the Project Team, or mailed to:

Heavy Haul Transportation Corridor (Des. No. 1382612) American Structurepoint, Inc. Attn: Leah Boits 7260 Shadeland Station Indianapolis, Indiana 46256

2. Submit comments via e-mail to: lboits@structurepoint.com





www.structurepoint.com

HEAVY HAUL TRANSPORTATION CORRIDOR (DES. NO. 1382612) COMMUNITY ADVISORY COMMITTEE (CAC) MEETING MEETING MINUTES

Location: INDOT Project Office, 1030 Spring Street, Jeffersonville, Indiana

Date: October 26, 2017

Project Name: Heavy Haul Transportation Corridor

Des. No.: 1382612 Owner: INDOT Minutes By: Leah Boits

<u>Attendees</u>	Representing	Email
Michelle Allen	FHWA	michelle.allen@dot.gov
Mohammad Hajeer	FHWA	mohammad.hajeer@dot.gov
Anuradha Kumar	INDOT - CRO	akumar@indot.IN.gov
Laura Hilden	INDOT – ES	<u>lhilden@indot.IN.gov</u>
Ron Heustis	INDOT	rheustis@indot.IN.gov
Andy Dietrick	INDOT Communications	adietrick@indot.IN.gov
Scott Stewart	Ports of Indiana	sstewart@portsofindiana.com
Rob Waiz	City of Jeffersonville	rwaiz@cityofjeff.net
Marc Hidenbrand	River Ridge Development Authority	marc@riverridgecc.com
Henry Dorman	Utica Town Board	N/A
Kenny Kavanaugh	City of Jeffersonville Police Department	kkavanaugh@cityofjeff.net
Bob Hill	Neighborhood Representative	farmerbob@hiddenhillnursery.com
Dan Moore	Gilmore Construction, Inc.	contact@danmooreattorney.com
Gary and Ruth Gilmore	Gilmore Construction, Inc.	ragilmor@aol.com
Becky Boyd	Gilmore Construction, Inc.	N/A
Chris Pope	United Consulting	chrisp@ucindy.com
Jeff Andrews	United Consulting	jeffa@ucindy.com
Briana Hope	American Structurepoint, Inc.	bhope@structurepoint.com
Leah Boits	American Structurepoint, Inc.	lboits@structurepoint.com

The following notes reflect our understanding of the discussions at this meeting. If you have any questions, additions, or comments, please contact the issuer of these minutes.

ITEMS DISCUSSED:

Welcome and Introductions (Briana Hope)

1. The meeting began at 1:00 PM with introductions.

Community Advisory Committee (Briana Hope)

2. A Community Advisory Committee (CAC) is a group of individuals serving as representatives of their local community and neighborhood groups to act as a liaison for the exchange of information between the community and transportation officials.

- 3. The committee has been selected from area residents, businesses, and officials having direct interest in the project, as well as from applications received at previous public information meetings.
- 4. The purpose of the CAC is to be an advisory group that helps with the development of a transportation facility that fits within the community.
- 5. The purpose of the meeting was to give CAC members the opportunity to participate in the development of the project.
- 6. INDOT, in partnership with FHWA maintain the final authority and responsibility concerning the decision-making regarding the Heavy Haul Transportation Corridor project.
- 7. Receiving comments on the proposed project. Comments were accepted during the meeting as well as via email to Leah Boits.

Project Background (Ron Heustis and Briana Hope)

- 8. The project purpose and need includes providing connectivity between existing infrastructure major traffic generators; providing system connection south of the SR 265/Old Salem Road interchange; and providing infrastructure designed to effectively handle "heavy haul" vehicles.
- 9. The proposed project would construct two 13-foot travel lanes with 11-foot shoulders; the proposed corridor would be approximately 1.75 miles long. Guardrail would be installed where needed. The "heavy haul" road would consist of 14.5-inch thick pavement with lime subgrade.
- 10. The project history and public involvement includes a public information meeting on January 28, 2016 and April 5, 2017. At these information meetings at alternatives were under consideration and presented and comments solicited.

<u>Project Alternatives</u> (Ron Heustis and Briana Hope)

- 11. A total of 12 alternatives have been presented to the public and discussed over the past two public information meetings: No-Build, A1, A2, B, C, D, DE, E, F, G, HH, Port Road Existing Infrastructure).
- 12. Through coordination with resource agencies and the public, three alternatives (DE, HH, F) are considered viable options and are still being evaluated.

Design Issues and Community Concerns (Ron Heustis and Briana Hope)

- 13. Noise: initial study is complete and no noise barriers are warranted at this time
- 14. Construction timeline: Spring 2019 letting; two construction seasons
- 15. Environmental timeline: last public information meeting was in April 2017; a public hearing is slated for January 2018; Finding of No Significant Impact (FONSI) anticipated by February 2018

16. Access:

- a. During construction: access maintained to all residences/properties
- b. Permanent Access: current access will be maintained or a new access point of the same standards will be provided (like for like)

Open Forum (CAC Members)

- 17. Dan Moore (representing Gilmore Construction)
 - a. Suggested upgrading Port Road to meet "heavy haul" standards in order to avoid the Gilmore property
 - b. Indicated that this would be the third acquisition from the Gilmore property for transportation projects
 - a. INDOT Response: Port Road is one of the alternatives considered and evaluated as part of the environmental process. However, this alternative currently does not appear to meet the system connection south of SR 265/Old Salem Road interchange criteria of the purpose and need. Therefore, it has been removed from consideration.

18. Town of Utica

- a. Would like the selected alternative to avoid the Gilmore property; avoidance of this property will help development in Utica
 - a. INDOT response: see #17(a) above
- b. Will access roads be built to the Heavy Haul Transportation Corridor
 - a. The owner/manager of the facility will have the final decision of if and where access roads will be built or permitted
 - b. Final jurisdiction of this facility is still being considered

Public Comment

- 19. 4x6 index cards were available to write down comments. Comments could be handed to any team member at the time of the meeting or mailed to Leah Boits at American Structurepoint.
- 20. Comments could also be submitted via email to Leah Boits at American Structurepoint.
- 21. Comments provided during the discussion will be taken into consideration as the development of the project design continues.

cc: Attendees

Very truly yours, American Structurepoint, Inc.

Leah S. Boits Project Manager