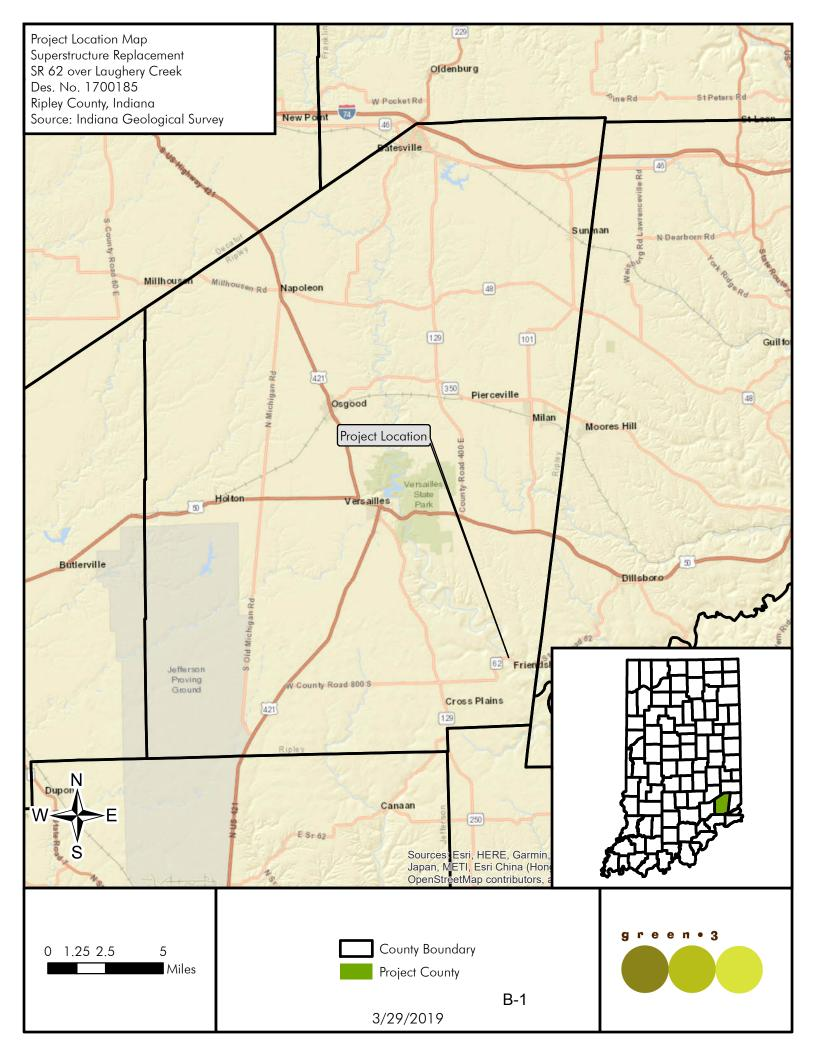
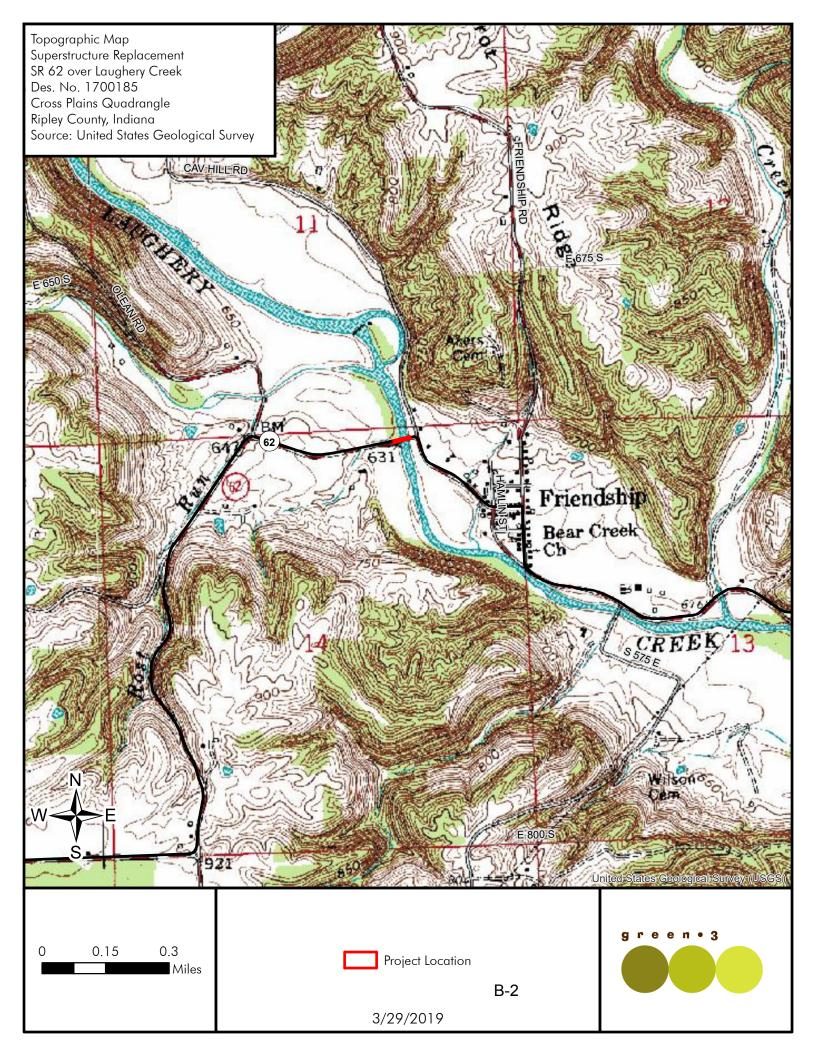
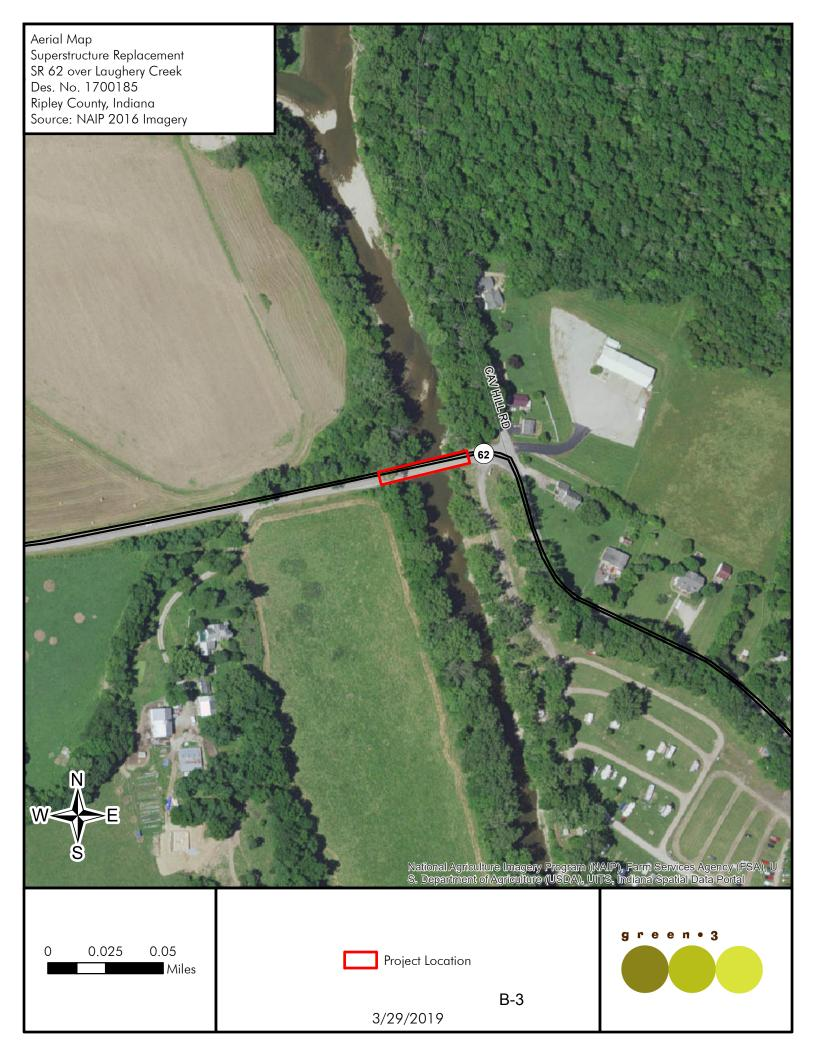
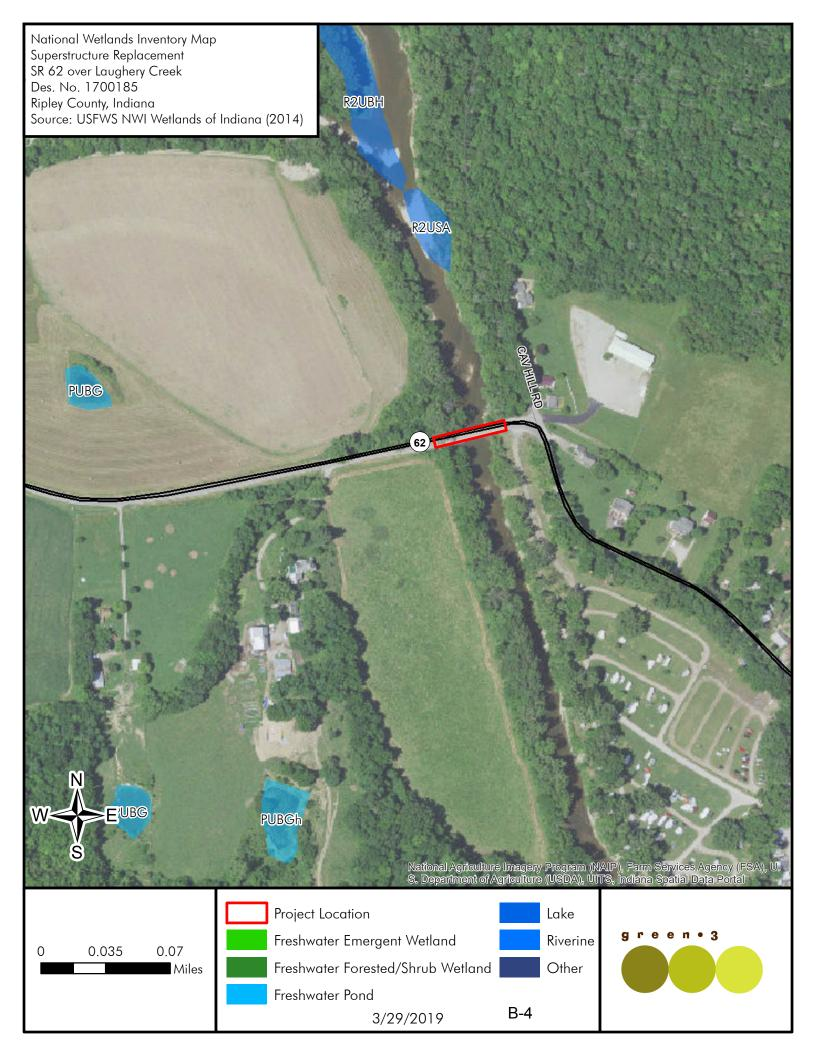
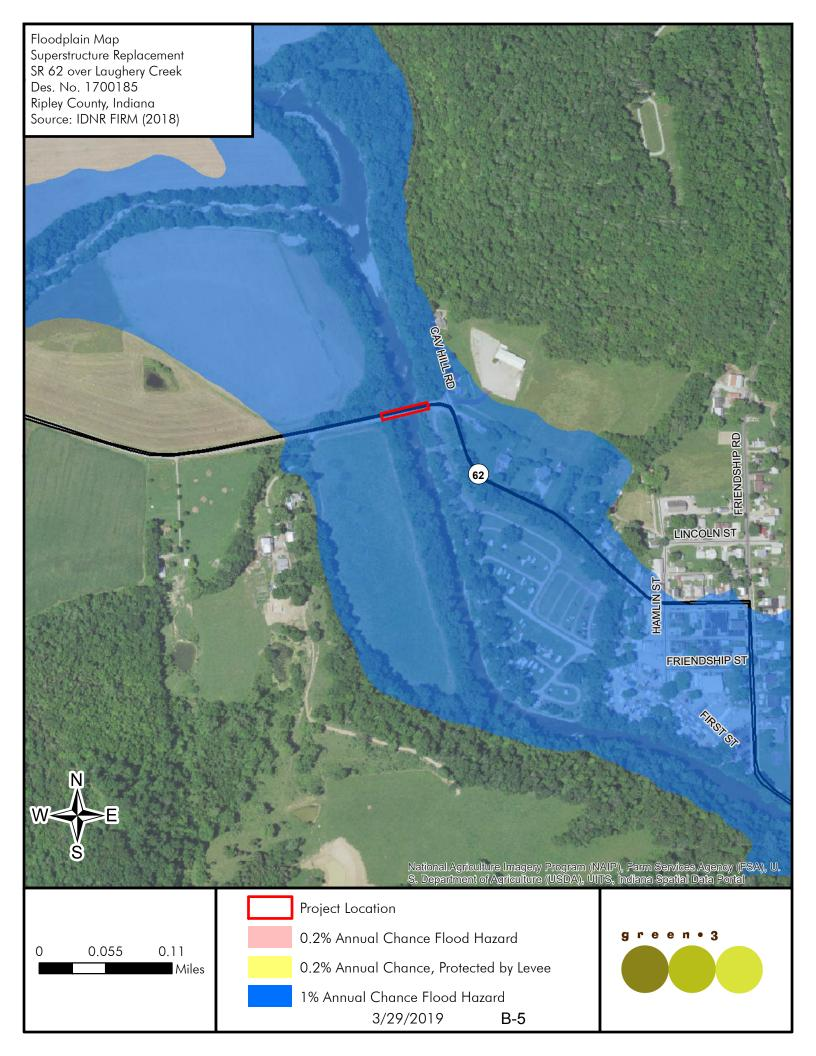
Des 1700185 CE-2 Appendix B Graphics and Plan Sheets











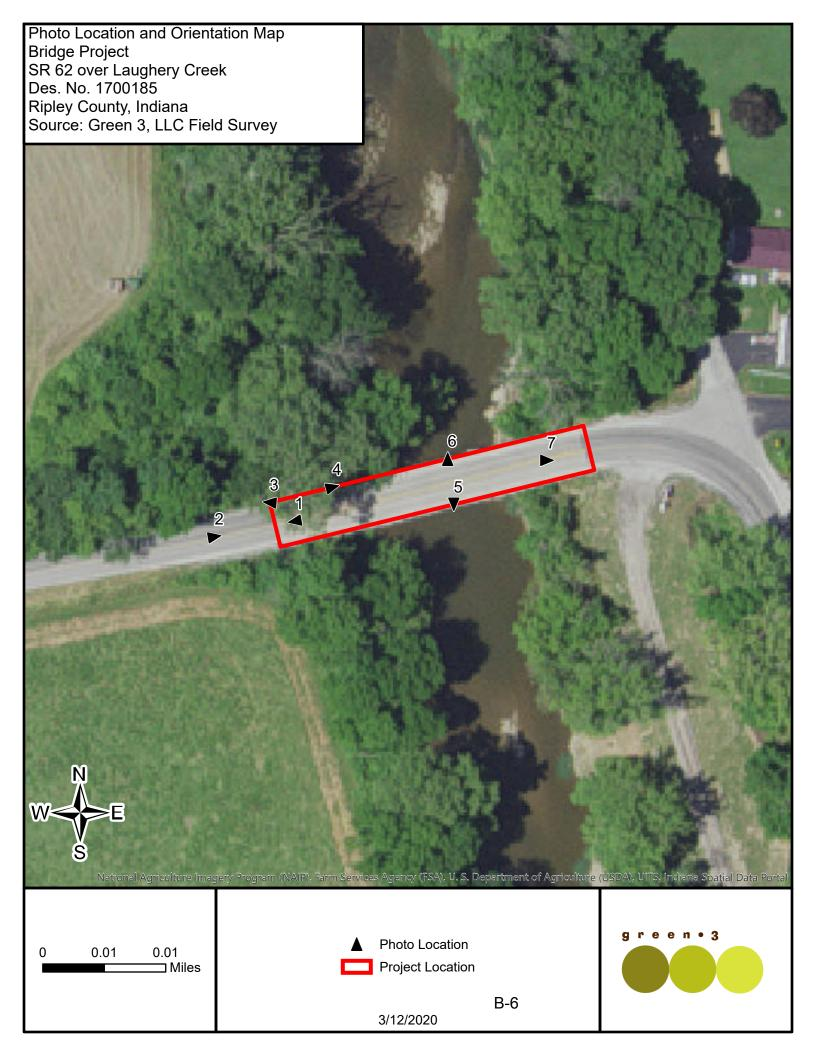




Photo 1: West Bridge Approach Facing West



Photo 3: Northwest Quadrant Right of Way Facing Northwest



Photo 2: West Bridge Approach Facing East



Photo 4: Northwest Quadrant Right of Way Facing Northeast



Photo 5: Facing Southeast From Bridge Towards Laughery Creek



Photo 7: Southeast Quadrant of Right of Way Facing Southeast



Photo 6: Facing Northwest From Bridge Towards Laughery
Creek

PROJECT	DESIGNATION NO.
1700185	1700185
CONTRACT	BRIDGE FILE
B-40434	062-69-05860 B

STRUCTURE INFORMATION					
STRUCTURE	TYPE SPAN AND SKEW O				
062-69-05860 B	Continuous Steel Beam Bridge	3 Spans: 66'-9", 67'-6", 66'-9", Square	Laughery Creek		

INDIANA DEPARTMENT OF TRANSPORTATION



BRIDGE PRESERVATION PLANS

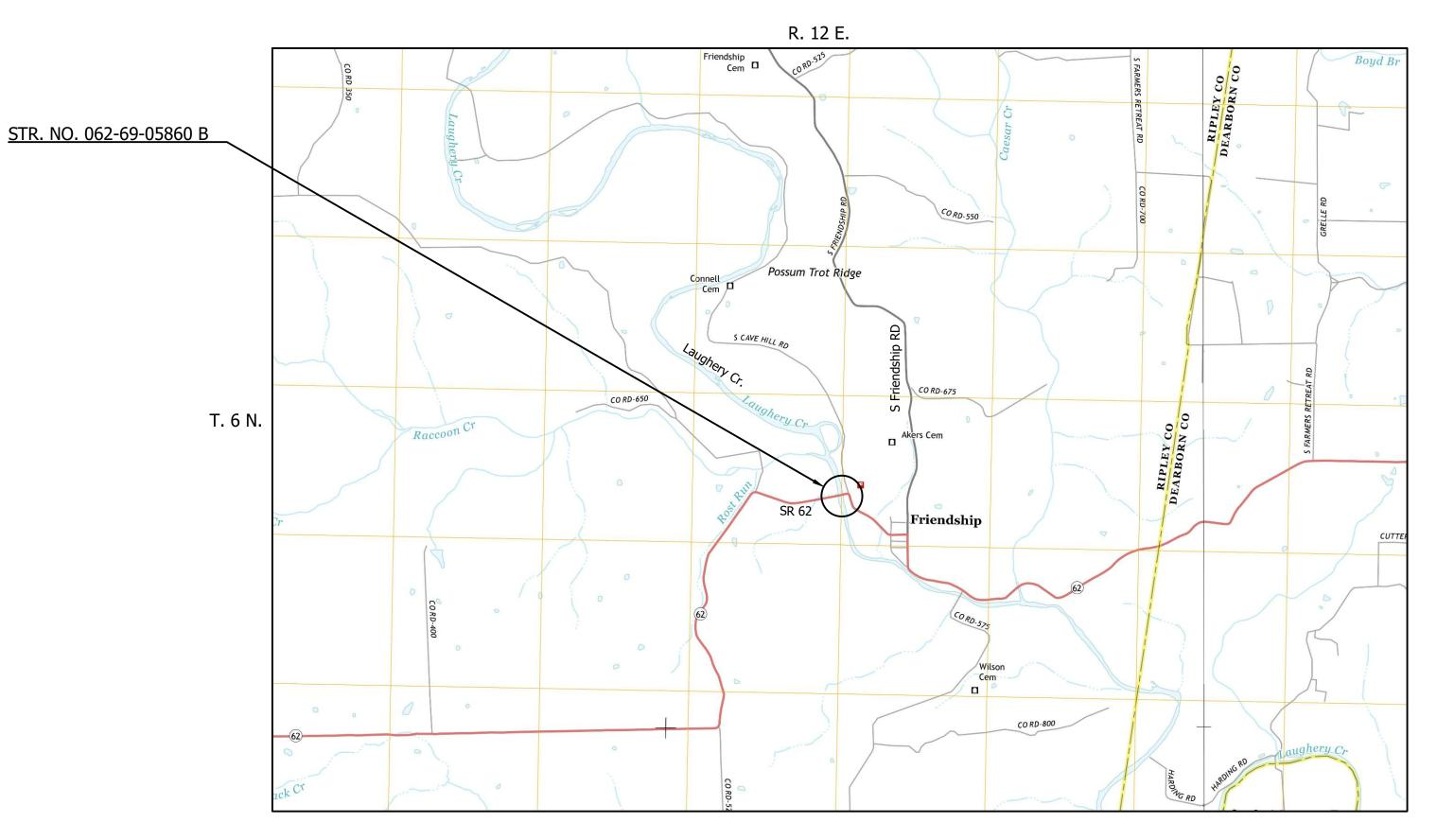
FOR SPANS OVER 20 FEET

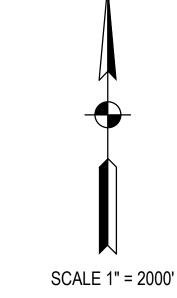
ROUTE: SR 62 AT: 219+21 PROJECT NO. 1700185 P.E.

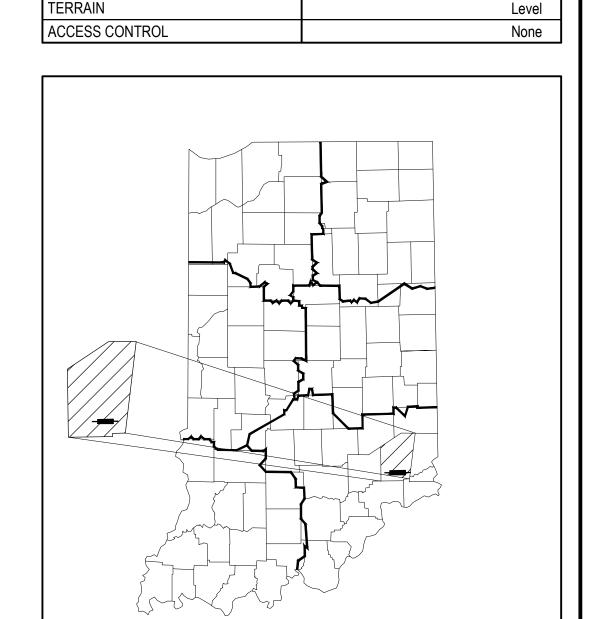
1700185 R/W

1700185 CONST.

SUPERSTRUCTURE REPLACEMENT ON S.R. 62 OVER LAUGHERY CREEK. THE PROJECT IS LOCATED 3.91 MILES EAST OF SR 129, IN SECTION 14, T-6-N, R-12-E, RIPLEY COUNTY, INDIANA.







TRAFFIC DATA

DESIGN DATA

404 V.P.D.

509 V.P.D.

47 V.P.H.

21 % D.H.V. 23 % A.A.D.T.

3R (Non-Freeway)

Major Collector

45.5 %

45 MPH

45 MPH

A.A.D.T. (2022)

A.A.D.T. (2042)

D.H.V. (2042)

DESIGN SPEED

POSTED SPEED

RURAL/URBAN

DIRECTIONAL DISTRIBUTION

PROJECT DESIGN CRITERIA

FUNCTIONAL CLASSIFICATION

LATITUDE: 38°58'20.53" N. LONGITUDE: 85°09'11.19" W.

PROJECT LOCATION SHOWN BY -

RIPLEY COUNTY

BRIDGE LENGTH = 0.038 mi. ROAD LENGTH = 0.001 mi. TOTAL LENGTH = 0.039 mi. MAX. GRADE = +1.19%

HUC: 05090203070030

PRELIMINARY PLANS 9-19-19

INDIANA DEPARTMENT OF TRANSPORTATION STANDARD SPECIFICATIONS DATED 2020

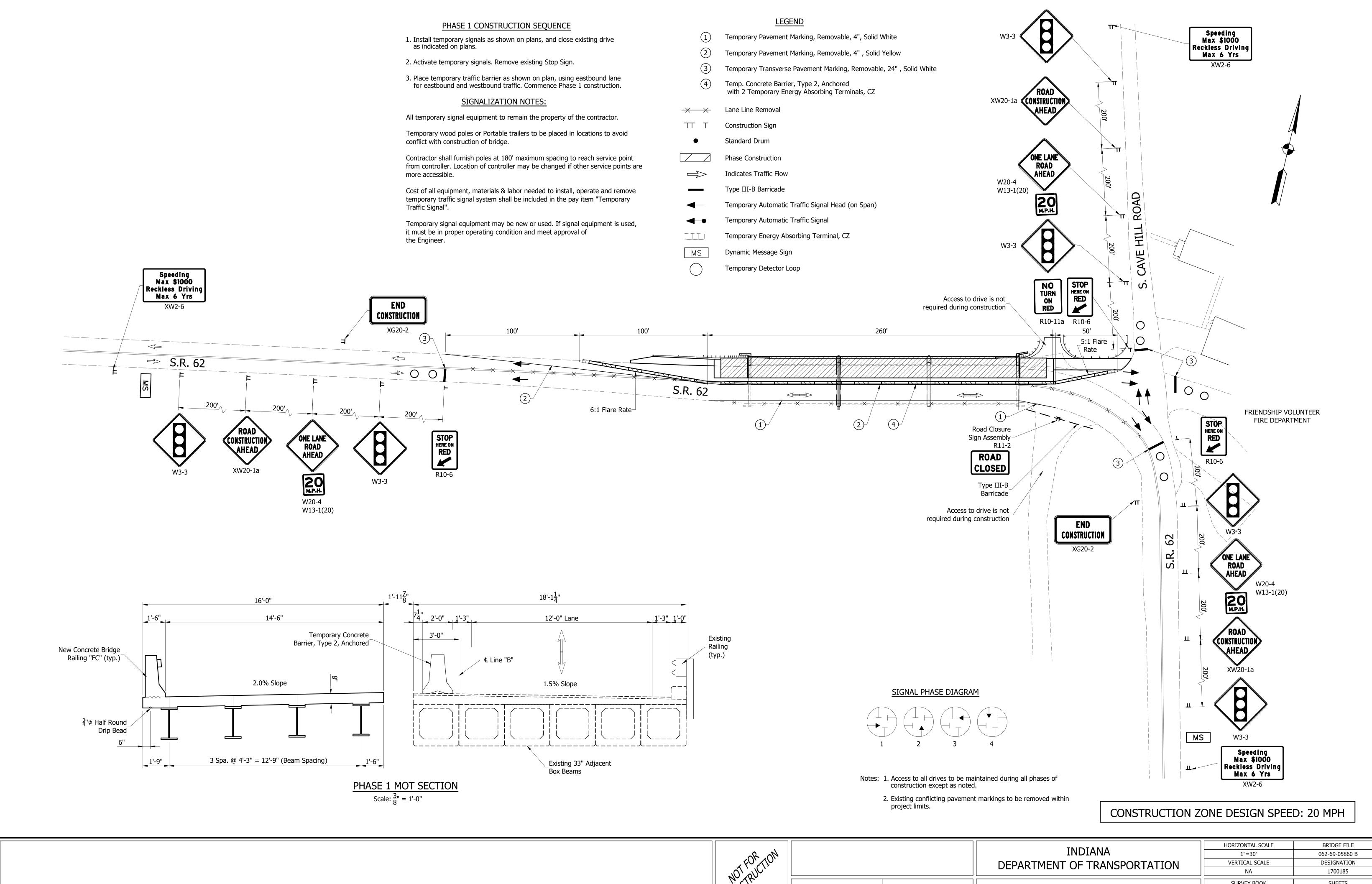


PLANS PREPARED BY:	USI Consultants, Inc.	317-544-4996
		PHONE NUMBER
CERTIFIED BY:		
APPROVED		DATE
FOR LETTING:		
	INDIANA DEPARTMENT OF TRANSPORTATION	DATE

TO BE USED WITH THESE PLANS					
		BR	IDGE F	FILE	
		062-	69-05	860B	
		DESIG	SNATIC	ON NO.	
		1700185			
		Ş	SHEET	S	
		1	of	12	
	CONTRACT	PRO	DJECT	NO.	
	B-40434	1	70018	35	

B-9

LOCATION MAP

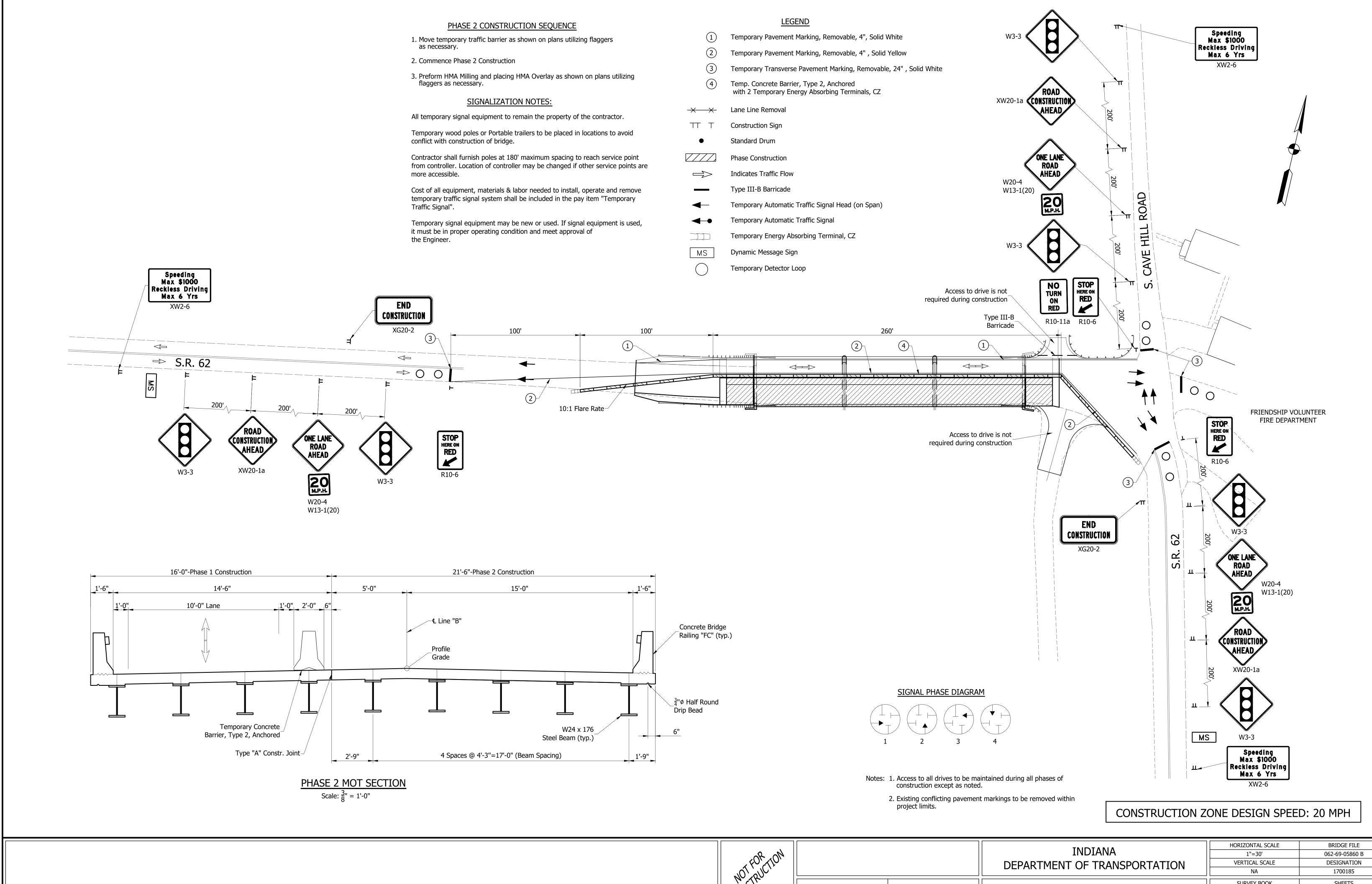


DESIGNED:	MKT	DRAWN:	DWB	
CHECKED:	МЈН	CHECKED:	МЈН	

SURVEY BOOK SHEETS MAINTENANCE OF TRAFFC 3 of 12 CONTRACT PROJECT PHASE 1

B-40434

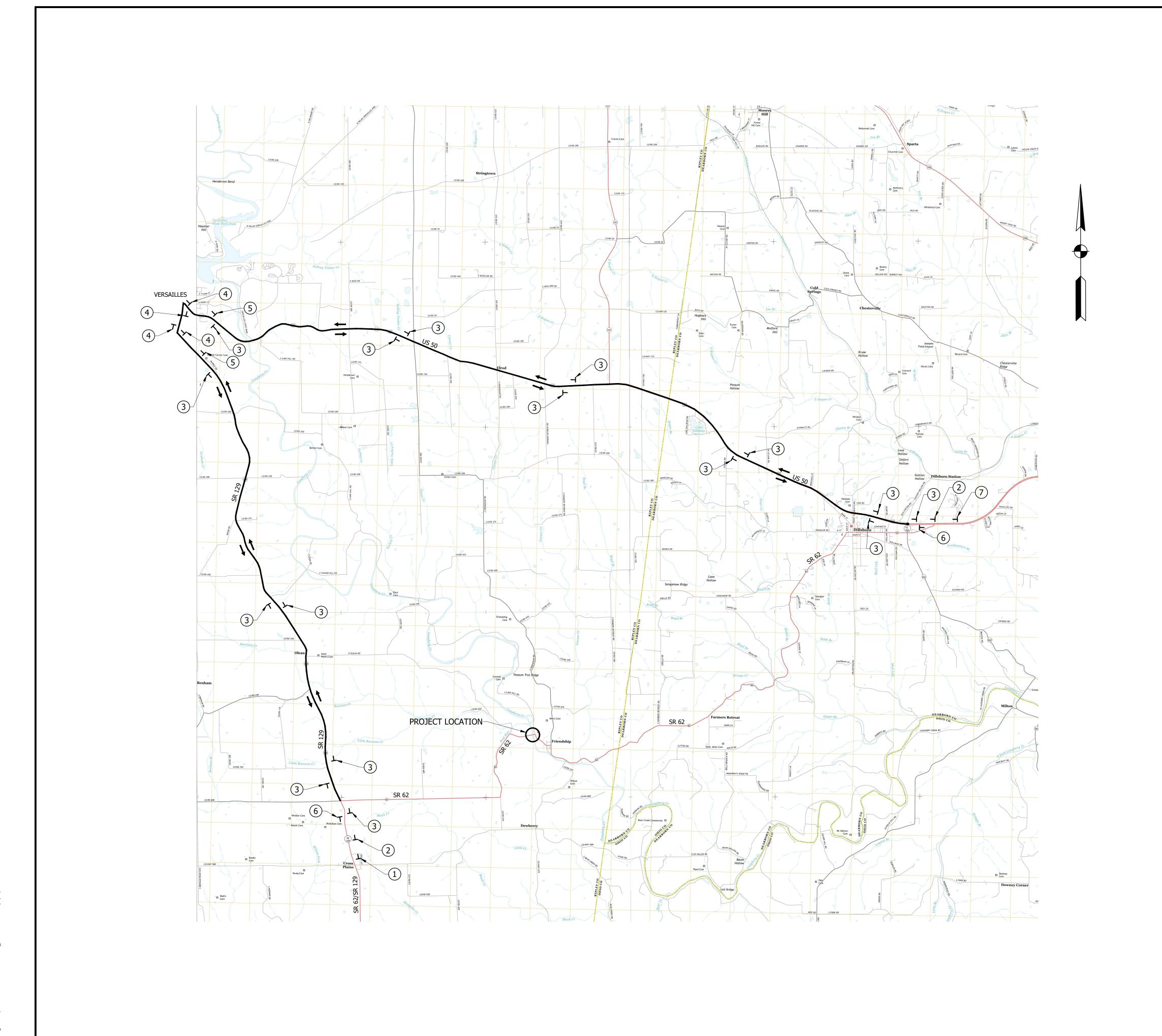
1700185



DRAWN: CHECKED: CHECKED: MAINTENANCE OF TRAFFIC PHASE 2

SURVEY BOOK SHEETS 4 of 12 CONTRACT PROJECT 1700185 B-40434

B-11



LEGEND	DESCRIPTION	l	SIZE	TYPE	NO.
1	ROAD CONSTRUCTION X MILES_ AHEAD	XW20-2 (4 Miles)	60" X 36"	A	1
2	DETOUR	XW20-2	48" X 48"	Α	2
	TRUCK ROUTE	R14-1	48" X 48"	A	2
	TRUCK	M4-4(S)	24" X 12"		
	DETOUR	XM4-8	24" X 12"		
3	INDIANA 11	M1-5 (S.R. 337)	24" X 24"	Detour Route Assembly	16
	WEST EAST	M3-1 or M3-3	24" X 12"	Assembly	
	1	M6-3	21" X 15"		
	TRUCK	M4-4(S)	24" X 12"		
	DETOUR	XM4-8	24" X 12"		
4	WEST EAST	M1-5 (S.R. 62)	24" X 24"	Detour Route	4
		M3-1 or M3-3	24" X 12"	Assembly	
	→	M6-1 (L or R)	21" X 15"		
	TRUCK	M4-4(S)	24" X 12"		
	DETOUR	XM4-8	24" X 12"		
5	62	M1-5 (S.R. 62)	24" X 24"	Detour Route	2
	WEST EAST	M3-1 or M3-3	24" X 12"	Assembly	2
		M5-1 (L or R)	21" X 15"		
	END	XM4-6	24" X 12"		
	DETOUR	XM4-8	24" X 12"		
6	indiana 62	M1-5 (S.R. 62)	24" X 24"	Detour Route Assembly	2
		M5-1 (L or R) or M6-3	21" X 15"		
7	ROAD CONSTRUCTION X MILES AHEAD	XW20-2 (8 Miles)	60" X 36"	Α	1

<u>LEGEND</u>

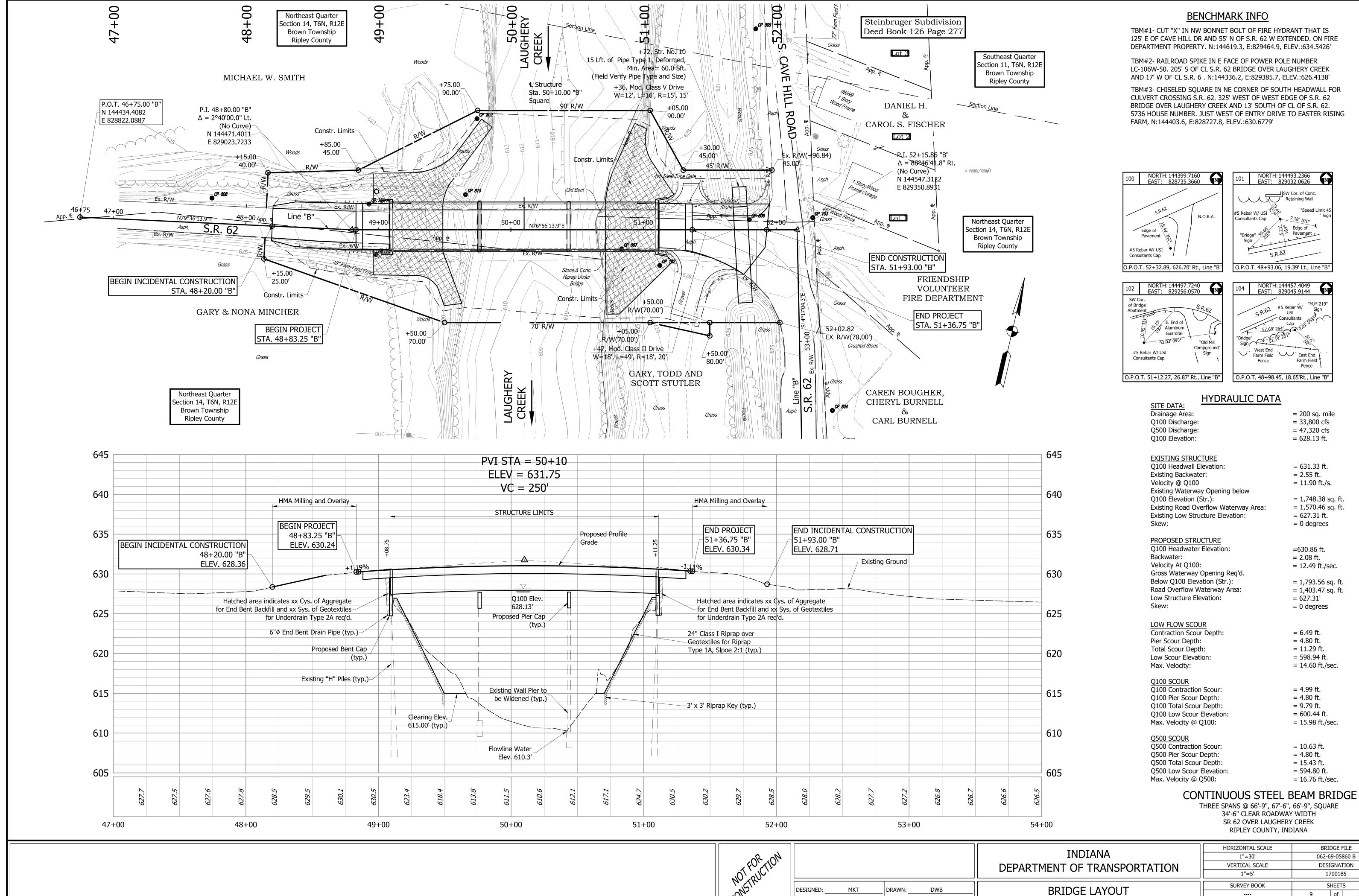
T Construction Sign

TEORTION
NOT FOR TON

B-12

				DEI
DESIGNED:	MKT	DRAWN:	DWB	
CHECKED:	МЈН	CHECKED:	МЈН	

TRIPTARIA	HORIZONTAL SCALE BRIDGE FILE			
INDIANA	1"=4000'	062-69-05860 B		
PARTMENT OF TRANSPORTATION	VERTICAL SCALE DESIGNATION			TON
TAKTIMENT OF TRANSFORTATION	NA	1700185		
	SURVEY BOOK		ПССТ	
MAINTENANCE OF TRAFFIC	SURVET BOOK	SHEETS		<u> </u>
MAINTLINANCE OF TRAFFIC		6	of	1.
TRUCK DETOUR	CONTRACT	PROJECT		
TROCK DETOOK	B-40434	1700185		



B-13

CHECKED:

MJH

CHECKED:

9 of

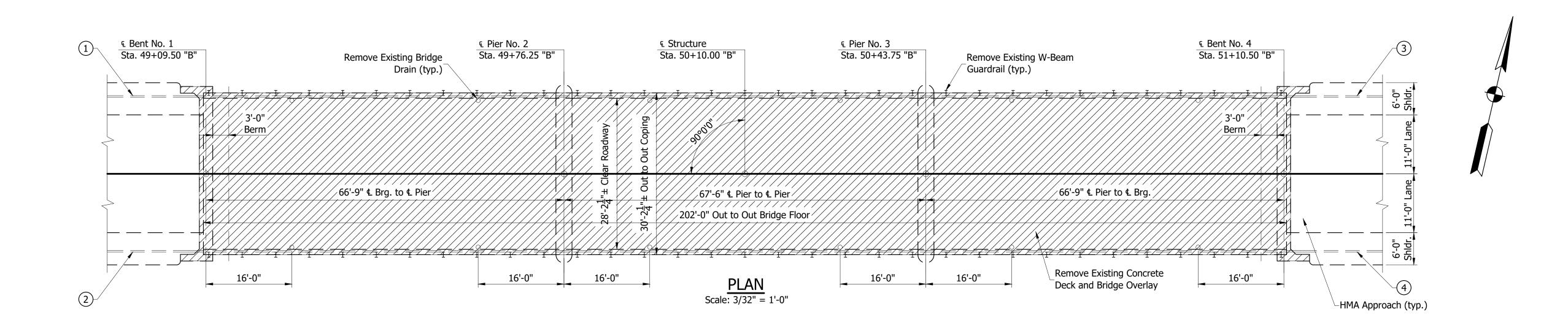
PROJECT

1700185

CONTRACT

B-40434

12



NOTE: Hatched area indicates portions to be removed

30'-2\frac{1}{4}" \to Out Coping 12'-1"-Phase 1 Removal 18'-1\frac{1}{4}"-Phase 2 Removal 28'-2\frac{1}{4}" \to Clear Roadway 14'-1" \to 14'-1" \to 14'-1" \to 14'-1" \to 15' \to 27' \to 15' \to

TYPICAL SECTION
Scale: 3/8"=1'-0"

B-14

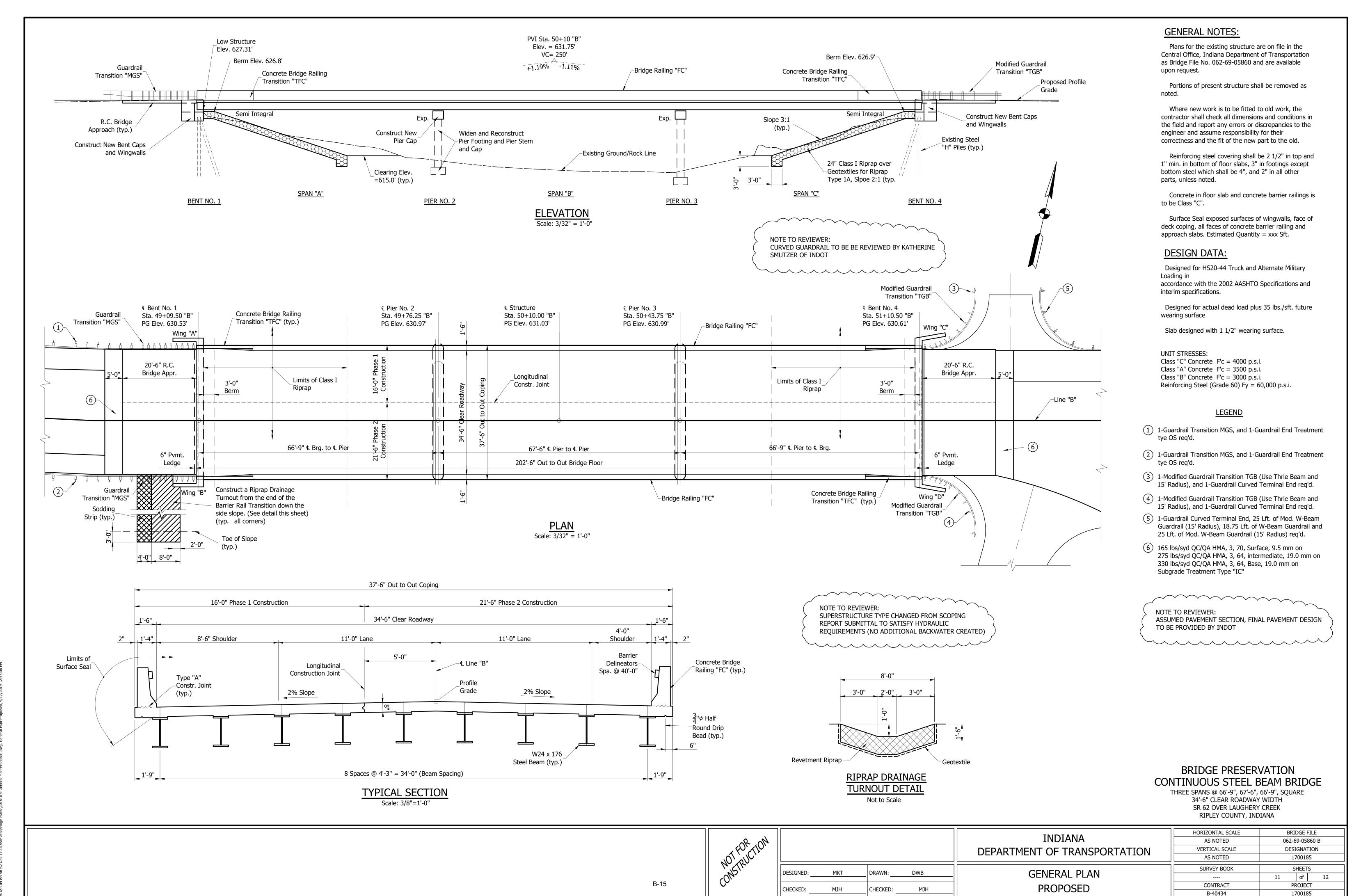
LEGEND

- 1 Remove 62.5 Lft. Existing W-Beam Guardrai
- 2 Remove 62.5 Lft. Existing W-Beam Guardrai
- 3 Remove 100 Lft. Existing W-Beam Guardrai
- 2 Remove 10 Lft. Existing W-Beam Guardrai

EXISTING CONTINUOUS PRESTRESSED CONCRETE BOX BEAM BRIDGE

THREE SPANS @ 66'-9", 67'-6", 66'-9", SQUARE $28'-2\frac{1}{4}$ " CLEAR ROADWAY WIDTH SR 62 OVER LAUGHERY CREEK RIPLEY COUNTY, INDIANA

HORIZONTAL SCALE BRIDGE FILE INDIANA AS NOTED 062-69-05860 B DEPARTMENT OF TRANSPORTATION VERTICAL SCALE DESIGNATION AS NOTED 1700185 SURVEY BOOK SHEETS GENERAL PLAN DWB DESIGNED: 10 of 12 ----PROJECT **EXISTING** CONTRACT CHECKED: MJH CHECKED: 1700185 B-40434



Des 1700185 CE-2 Appendix C Early Coordination Sample Early Coordination Letter - Graphics and photos from Appendix B were attached.

fun. innovative. smart.



March 13, 2020

Re: Des. No. 1700185, SR 62 over Laughery Creek Bridge Project, Approximately 3.91 Miles East of SR 129

Dear Environmental Reviewer,

The Indiana Department of Transportation (INDOT) and Federal Highway Administration (FHWA) intend to proceed with a bridge rehabilitation project at State Road (SR) 62 over Laughery Creek in Ripley County, Indiana. This letter is part of the early coordination phase of the environmental review process. We are requesting comments from your area of expertise regarding any possible environmental effects associated with this project. Please use the above designation number (Des. No. 1700185) and description in your reply. We will incorporate your comments into a study of the project's environmental impacts.

This project is located at SR 62 over Laughery Creek, approximately 3.91 miles east of SR 129 in Brown Township, Ripley County, Indiana. This section of SR 62 is a two lane Major Collector. The existing bridge (062-69-05860A) is a prestressed concrete continuous box beam with 3 spans. The existing structure is in poor condition due to deterioration, and has a wearing surface with a rating of 3 out of 9, and a superstructure in poor condition with a rating of 4 out of 9 (with advanced deterioration). The intent of this project is to replace the superstructure. The preferred alternative is a bridge rehabilitation, specifically on the superstructure, that will increase the service of the bridge to an additional 20-30 years. Right of way has not been finalized; however, it is anticipated that more than 0.5 acre of right of way will be required. No relocations of residents or businesses will be required for this project. Traffic will be maintained through phased construction for local traffic and a detour route for truck traffic. One side of the bridge will be removed and replaced while the other side is open for traffic. The detour route for truck traffic will utilize US 50 and SR 129 and will be approximately 21 miles in length.

Land use in the vicinity of the project is primarily agricultural, with residential areas to the east and the southwest. Green 3, LLC. will perform waters and wetlands determinations and a biological assessment to identify any ecological resources that may be present. This project qualifies for the application of the USFWS range-wide programmatic informal consultation for the Indiana bat and northern long-eared bat and project information will be submitted through USFWS's Information for Planning and Consultation (IPaC) separately. Permit coordination will occur with INDOT Ecology and Waterway Permitting specialists to determine permit requirements.

Please respond with comments, questions, and concerns within thirty (30) calendar days from the date of this letter; if no response is received, it will be assumed that your agency feels that there are no adverse effects incurred as a result of this proposed project. However, should you find that an extension to the response time is necessary, a reasonable amount may be granted upon request. If you have any questions regarding this matter, please feel free to contact Laney Walstra at Green 3, LLC at laney@green3studio.com or 317-634-4110, or INDOT Project Manager Terry Summers at tsummers@indot.in.gov or 812-524-3749. Thank you in advance for your input on this project.

Sincerely,

Laney Walstra Green 3 LLC

Enclosures: Project Maps Project Area Photographs

SR 62 over Laughery Creek Bridge Project DES 1700185, Ripley County

Early Coordination Notice Sent to the Following Agencies:

Federal Highway Administration Seymour District erica.tait@dot.gov

Indiana Geological Survey
On-Line Submission
https://igs.indiana.edu/eAssessment/

Christie Stanifer
Environmental Coordinator
IDNR, Div. of Fish & Wildlife
environmentalreview@dnr.in.gov

IDEM Groundwater Section https://www.in.gov/idem/cleanwater/pages/well-head/

IDEM
On-Line Submission
http://www.in.gov/idem/5284.htm

INDOT Manager, Public Hearings rclark@indot.in.gov

US Dept. of HUD Melanie Castillo melanie.h.castillo@hud.gov

Regional Environmental Coordinator Midwest Regional Office National Park Service 601 Riverfront Drive Omaha, Nebraska 6810 Field Supervisor

U.S. Fish and Wildlife Service Bloomington Office Robin McWilliams robin mcwilliams@fws.gov

State Conservationist NRCS Indianapolis Office Rick Neilson rick.neilson@in.usda.gov

INDOT District Environmental Manager David Dye DDye@indot.in.gov U.S. Army Corps of Engineers Louisville District <u>Gregory.A.McKay@usace.army.mil</u>

Chief, Bridge Program Section Eighth Coast Guard District 1222 Spruce St St. Louis, Missouri 63103-2832

Ripley County Surveyor <u>surveyor@ripleycounty.com</u>

Ripley Co. Commissioners

Mark Horstman, President

commissionerhorstman@ripleycounty.com

Ripley County Council
Ronald J. Decker, President Pro Tem
councildecker@ripleycounty.com

Floodplain Administrator tbrinson@ripleycounty.com

Ripley Co. Highway Department rchwy@comcast.net

Old Mill Campground and Flea Market oldmillfriendshipfleamarket@gmail.com

Friendship Volunteer Fire Dept. friendshipfire@seidata.com

Indiana Department of Environmental Management

We Protect Hoosiers and Our Environment.

100 North Senate Avenue - Indianapolis, IN 46204 (800) 451-6027 - (317) 232-8603 - www.idem.IN.gov

INDOT-Seymour District

185 Agrico Lane Seymour , IN 47274 Date Green 3, LLC. Laney Walstra 1104 Prospect Street Indianapolis , IN 46203

To Engineers and Consultants Proposing Roadway Construction Projects:

RE: The existing bridge (062-69-05860A) is a prestressed concrete continuous box beam with 3 spans. The existing structure is in poor condition due to deterioration, and has a wearing surface with a rating of 3 out of 9, and a superstructure in poor condition with a rating of 4 out of 9 (with advanced deterioration). The preferred alternative is a bridge rehabilitation, specifically on the superstructure, that will increase the service of the bridge to an additional 20-30 years. Right of way has not been finalized; however, it is anticipated that more than 0.5 acre of right of way will be required. Traffic will be maintained through phased construction for local traffic and a detour route for truck traffic. One side of the bridge will be removed and replaced while the other side is open for traffic. The detour route for truck traffic will utilize US 50 and SR 129 and will be approximately 21 miles in length.

This letter from the Indiana Department of Environmental Management (IDEM) serves as a standardized response to enquiries inviting IDEM comments on roadway construction, reconstruction, or other improvement projects within existing roadway corridors when the proposed scope of the project is beneath the threshold requiring a formal National Environmental Policy Act-mandated Environmental Assessment or Environmental Impact Statement. As the letter attempts to address all roadway-related environmental topics of potential concern, it is possible that not every topic addressed in the letter will be applicable to your particular roadway project.

For additional information on specific roadway-related topics of interest, please visit the appropriate Web pages cited below, many of which provide contact information for persons within the various program areas who can answer questions not fully addressed in this letter. Also please be mindful that some environmental requirements may be subject to change and so each person intending to include a copy of this letter in their project documentation packet is advised to download the most recently revised version of the letter; found at: http://www.in.gov/idem/5283.htm (http://www.in.gov/idem/5283.htm).

To ensure that all environmentally-related issues are adequately addressed, IDEM recommends that you read this letter in its entirety, and consider each of the following issues as you move forward with the planning of your proposed roadway construction, reconstruction, or improvement project:

WATER AND BIOTIC QUALITY

1. Section 404 of the Clean Water Act requires that you obtain a permit from the U.S. Army Corps of Engineers (USACE) before discharging dredged or fill materials into any wetlands or other waters, such as rivers, lakes, streams, and ditches. Other activities regulated include the relocation, channelization, widening, or other such alteration of a stream, and the mechanical clearing (use of heavy construction equipment) of wetlands. Thus, as a project owner or sponsor, it is your responsibility to ensure that no wetlands are disturbed without the proper permit. Although you may initially refer to the U.S. Fish and Wildlife Service National Wetland Inventory maps as a means of identifying potential areas of concern, please be mindful that those maps do

not depict jurisdictional wetlands regulated by the USACE or the Department of Environmental Management. A valid jurisdictional wetlands determination can only be made by the USACE, using the 1987 Wetland Delineation Manual.

USACE recommends that you have a consultant check to determine whether your project will abut, or lie within, a wetland area. To view a list of consultants that have requested to be included on a list posted by the USACE on their Web site, see USACE Permits and Public Notices (http://www.lrl.usace.army.mil /orf/default.asp) (http://www.lrl.usace.army.mil/orf/default.asp) (http://www.lrl.usace.army.mil/orf/default.asp)) and then click on "Information" from the menu on the right-hand side of that page. Their "Consultant List" is the fourth entry down on the "Information" page. Please note that the USACE posts all consultants that request to appear on the list, and that inclusion of any particular consultant on the list does not represent an endorsement of that consultant by the USACE, or by IDEM.

Much of northern Indiana (Newton, Lake, Porter, LaPorte, St. Joseph, Elkhart, LaGrange, Steuben, and Dekalb counties; large portions of Jasper, Starke, Marshall, Noble, Allen, and Adams counties; and lesser portions of Benton, White, Pulaski, Kosciusko, and Wells counties) is served by the USACE District Office in Detroit (313-226-6812). The central and southern portions of the state (large portions of Benton, White, Pulaski, Kosciosko, and Wells counties; smaller portions of Jasper, Starke, Marshall, Noble, Allen, and Adams counties; and all other Indiana counties located in north-central, central, and southern Indiana) are served by the USACE Louisville District Office (502-315-6733).

Additional information on contacting these U.S. Army Corps of Engineers (USACE) District Offices, government agencies with jurisdiction over wetlands, and other water quality issues, can be found at http://www.in.gov/idem/4396.htm (http://www.in.gov/idem/4396.htm). IDEM recommends that impacts to wetlands and other water resources be avoided to the fullest extent.

- 2. In the event a Section 404 wetlands permit is required from the USACE, you also must obtain a Section 401 Water Quality Certification from the IDEM Office of Water Quality Wetlands Program. To learn more about the Wetlands Program, visit: http://www.in.gov/idem/4384.htm (http://www.in.gov/idem/4384.htm).
- 3. If the USACE determines that a wetland or other water body is isolated and not subject to Clean Water Act regulation, it is still regulated by the state of Indiana. A State Isolated Wetland permit from IDEM's Office of Water Quality (OWQ) is required for any activity that results in the discharge of dredged or fill materials into isolated wetlands. To learn more about isolated wetlands, contact the OWQ Wetlands Program at 317-233-8488.
- 4. If your project will involve over a 0.5 acre of wetland impact, stream relocation, or other large-scale alterations to water bodies such as the creation of a dam or a water diversion, you should seek additional input from the OWQ Wetlands Program staff. Consult the Web at: http://www.in.gov/idem/4384.htm (http://www.in.gov/idem/4384.htm) for the appropriate staff contact to further discuss your project.
- 5. Work within the one-hundred year floodway of a given water body is regulated by the Department of Natural Resources, Division of Water. The Division issues permits for activities regulated under the follow statutes:
 - o IC 14-26-2 Lakes Preservation Act 312 IAC 11
 - IC 14-26-5 Lowering of Ten Acre Lakes Act No related code
 - o IC 14-28-1 Flood Control Act 310 IAC 6-1
 - o IC 14-29-1 Navigable Waterways Act 312 IAC 6
 - o IC 14-29-3 Sand and Gravel Permits Act 312 IAC 6
 - o IC 14-29-4 Construction of Channels Act No related code

For information on these Indiana (statutory) Code and Indiana Administrative Code citations, see the DNR Web site at: http://www.in.gov/dnr/water/9451.htm (http://www.in.gov/dnr/water/9451.htm). Contact the DNR Division of Water at 317-232-4160 for further information.

The physical disturbance of the stream and riparian vegetation, especially large trees overhanging any

affected water bodies should be limited to only that which is absolutely necessary to complete the project. The shade provided by the large overhanging trees helps maintain proper stream temperatures and dissolved oxygen for aquatic life.

- 6. For projects involving construction activity (which includes clearing, grading, excavation and other land disturbing activities) that result in the disturbance of one (1), or more, acres of total land area, contact the Office of Water Quality Watershed Planning Branch (317/233-1864) regarding the need for of a Rule 5 Storm Water Runoff Permit. Visit the following Web page
 - http://www.in.gov/idem/4902.htm (http://www.in.gov/idem/4902.htm)

To obtain, and operate under, a Rule 5 permit you will first need to develop a Construction Plan (http://www.in.gov/idem/4917.htm#constreq (http://www.in.gov/idem/4917.htm#constreq)), and as described in 327 IAC 15-5-6.5 (http://www.in.gov/legislative/iac/T03270/A00150 [PDF] (http://www.in.gov/legislative/iac/T03270/A00150.PDF), pages 16 through 19). Before you may apply for a Rule 5 Permit, or begin construction, you must submit your Construction Plan to your county Soil and Water Conservation District (SWCD) (http://www.in.gov/isda/soil/contacts/map.html (http://www.in.gov/isda/soil/contacts/map.html)).

Upon receipt of the construction plan, personnel of the SWCD or the Indiana Department of Environmental Management will review the plan to determine if it meets the requirements of 327 IAC 15-5. Plans that are deemed deficient will require re-submittal. If the plan is sufficient you will be notified and instructed to submit the verification to IDEM as part of the Rule 5 Notice of Intent (NOI) submittal. Once construction begins, staff of the SWCD or Indiana Department of Environmental Management will perform inspections of activities at the site for compliance with the regulation.

Please be mindful that approximately 149 Municipal Separate Storm Sewer System (MS4) areas are now being established by various local governmental entities throughout the state as part of the implementation of Phase II federal storm water requirements. All of these MS4 areas will eventually take responsibility for Construction Plan review, inspection, and enforcement. As these MS4 areas obtain program approval from IDEM, they will be added to a list of MS4 areas posted on the IDEM Website at: http://www.in.gov/idem/4900.htm (http://www.in.gov/idem/4900.htm).

If your project is located in an IDEM-approved MS4 area, please contact the local MS4 program about meeting their storm water requirements. Once the MS4 approves the plan, the NOI can be submitted to IDEM.

Regardless of the size of your project, or which agency you work with to meet storm water requirements, IDEM recommends that appropriate structures and techniques be utilized both during the construction phase, and after completion of the project, to minimize the impacts associated with storm water runoff. The use of appropriate planning and site development and appropriate storm water quality measures are recommended to prevent soil from leaving the construction site during active land disturbance and for post construction water quality concerns. Information and assistance regarding storm water related to construction activities are available from the Soil and Water Conservation District (SWCD) offices in each county or from IDEM.

- 7. For projects involving impacts to fish and botanical resources, contact the Department of Natural Resources Division of Fish and Wildlife (317/232-4080) for addition project input.
- 8. For projects involving water main construction, water main extensions, and new public water supplies, contact the Office of Water Quality Drinking Water Branch (317-308-3299) regarding the need for permits.
- For projects involving effluent discharges to waters of the State of Indiana, contact the Office of Water Quality
 Permits Branch (317-233-0468) regarding the need for a National Pollutant Discharge Elimination System (NPDES) permit.
- 10. For projects involving the construction of wastewater facilities and sewer lines, contact the Office of Water Quality Permits Branch (317-232-8675) regarding the need for permits.

AIR QUALITY

The above-noted project should be designed to minimize any impact on ambient air quality in, or near, the project area. The project must comply with all federal and state air pollution regulations. Consideration should be given to the following:

 Regarding open burning, and disposing of organic debris generated by land clearing activities; some types of open burning are allowed (http://www.in.gov/idem/4148.htm (http://www.in.gov/idem/4148.htm)) under specific conditions. You also can seek an open burning variance from IDEM.

However, IDEM generally recommends that you take vegetative wastes to a registered yard waste composting facility or that the waste be chipped or shredded with composting on site (you must register with IDEM if more than 2,000 pounds is to be composted; contact 317/232-0066). The finished compost can then be used as a mulch or soil amendment. You also may bury any vegetative wastes (such as leaves, twigs, branches, limbs, tree trunks and stumps) onsite, although burying large quantities of such material can lead to subsidence problems, later on.

Reasonable precautions must be taken to minimize fugitive dust emissions from construction and demolition activities. For example, wetting the area with water, constructing wind barriers, or treating dusty areas with chemical stabilizers (such as calcium chloride or several other commercial products). Dirt tracked onto paved roads from unpaved areas should be minimized.

Additionally, if construction or demolition is conducted in a wooded area where blackbirds have roosted or abandoned buildings or building sections in which pigeons or bats have roosted for 3-5 years precautionary measures should be taken to avoid an outbreak of histoplasmosis. This disease is caused by the fungus Histoplasma capsulatum, which stems from bird or bat droppings that have accumulated in one area for 3-5 years. The spores from this fungus become airborne when the area is disturbed and can cause infections over an entire community downwind of the site. The area should be wetted down prior to cleanup or demolition of the project site. For more detailed information on histoplasmosis prevention and control, please contact the Acute Disease Control Division of the Indiana State Department of Health at (317) 233-7272.

2. The U.S. EPA and the Surgeon General recommend that people not have long-term exposure to radon at levels above 4 pCi/L. (For a county-by-county map of predicted radon levels in Indiana, visit: http://www.in.gov/idem/4145.htm (http://www.in.gov/idem/4145.htm).)

The U.S. EPA further recommends that all homes (and apartments within three stories of ground level) be tested for radon. If in-home radon levels are determined to be 4 pCi/L, or higher, EPA recommends a follow-up test. If the second test confirms that radon levels are 4 pCi/L, or higher, EPA recommends the installation of radon-reduction measures. (For a list of qualified radon testers and radon mitigation (or reduction) specialists visit: http://www.in.gov/isdh/regsvcs/radhealth/pdfs/radon_testers_mitigators_list.pdf (http://www.in.gov/isdh/regsvcs/radhealth/pdfs/radon_testers_mitigators_list.pdf).) It also is recommended that radon reduction measures be built into all new homes, particularly in areas like Indiana that have moderate to high predicted radon levels.

To learn more about radon, radon risks, and ways to reduce exposure visit: http://www.in.gov/isdh/regsvcs/radhealth/radon.htm (http://www.in.gov/isdh/regsvcs/radhealth/radon.htm), http://www.in.gov/idem/4145.htm (http://www.in.gov/idem/4145.htm), or http://www.epa.gov/radon/index.html (http://www.epa.gov/radon/index.html).

3. With respect to asbestos removal: all facilities slated for renovation or demolition (except residential buildings that have (4) four or fewer dwelling units and which will not be used for commercial purposes) must be inspected by an Indiana-licensed asbestos inspector prior to the commencement of any renovation or demolition activities. If regulated asbestos-containing material (RACM) that may become airborne is found, any subsequent demolition, renovation, or asbestos removal activities must be performed in accordance with the proper notification and emission control requirements.

If no asbestos is found where a renovation activity will occur, or if the renovation involves removal of less than 260 linear feet of RACM off of pipes, less than 160 square feet of RACM off of other facility components, or less than 35 cubic feet of RACM off of all facility components, the owner or operator of the project does not need to notify IDEM before beginning the renovation activity.

For questions on asbestos demolition and renovation activities, you can also call IDEM's Lead/Asbestos section at 1-888-574-8150.

However, in all cases where a demolition activity will occur (even if no asbestos is found), the owner or operator must still notify IDEM 10 working days prior to the demolition, using the form found at http://www.in.gov/icpr/webfile/formsdiv/44593.pdf (http://www.in.gov/icpr/webfile/formsdiv/44593.pdf).

Anyone submitting a renovation/demolition notification form will be billed a notification fee based upon the amount of friable asbestos containing material to be removed or demolished. Projects that involve the removal of more than 2,600 linear feet of friable asbestos containing materials on pipes, or 1,600 square feet or 400 cubic feet of friable asbestos containing material on other facility components, will be billed a fee of \$150 per project; projects below these amounts will be billed a fee of \$50 per project. All notification remitters will be billed on a quarterly basis.

For more information about IDEM policy regarding asbestos removal and disposal, visit: http://www.in.gov/idem/4983.htm (http://www.in.gov/idem/4983.htm).

- 4. With respect to lead-based paint removal: IDEM encourages all efforts to minimize human exposure to lead-based paint chips and dust. IDEM is particularly concerned that young children exposed to lead can suffer from learning disabilities. Although lead-based paint abatement efforts are not mandatory, any abatement that is conducted within housing built before January 1, 1978, or a child-occupied facility is required to comply with all lead-based paint work practice standards, licensing and notification requirements. For more information about lead-based paint removal visit: http://www.in.gov/isdh/19131.htm (http://www.in.gov/isdh/1931.htm).
- 5. Ensure that asphalt paving plants are permitted and operate properly. The use of cutback asphalt, or asphalt emulsion containing more than seven percent (7%) oil distillate, is prohibited during the months April through October. See 326 IAC 8-5-2, Asphalt Paving Rule (http://www.ai.org/legislative/iac/T03260/A00080.PDF (http://www.ai.org/legislative/iac/T03260/A00080.PDF)).
- 6. If your project involves the construction of a new source of air emissions or the modification of an existing source of air emissions or air pollution control equipment, it will need to be reviewed by the IDEM Office of Air Quality (OAQ). A registration or permit may be required under 326 IAC 2 (View at: www.ai.org/legislative/iac/t03260/a00020.pdf (http://www.ai.org/legislative/iac/t03260/a00020.pdf).) New sources that use or emit hazardous air pollutants may be subject to Section 112 of the Clean Air Act and corresponding state air regulations governing hazardous air pollutants.
- 7. For more information on air permits visit: http://www.in.gov/idem/4223.htm (http://www.in.gov/idem/4223.htm), or to initiate the IDEM air permitting process, please contact the Office of Air Quality Permit Reviewer of the Day at (317) 233-0178 or OAMPROD atdem.state.in.us.

LAND QUALITY

In order to maintain compliance with all applicable laws regarding contamination and/or proper waste disposal, IDEM recommends that:

- 1. If the site is found to contain any areas used to dispose of solid or hazardous waste, you need to contact the Office of Land Quality (OLQ)at 317-308-3103.
- 2. All solid wastes generated by the project, or removed from the project site, need to be taken to a properly

permitted solid waste processing or disposal facility. For more information, visit http://www.in.gov/idem/4998.htm (http://www.in.gov/idem/4998.htm).

- 3. If any contaminated soils are discovered during this project, they may be subject to disposal as hazardous waste. Please contact the OLQ at 317-308-3103 to obtain information on proper disposal procedures.
- 4. If PCBs are found at this site, please contact the Industrial Waste Section of OLQ at 317-308-3103 for information regarding management of any PCB wastes from this site.
- If there are any asbestos disposal issues related to this site, please contact the Industrial Waste Section of OLQ at 317-308-3103 for information regarding the management of asbestos wastes (Asbestos removal is addressed above, under Air Quality).
- 6. If the project involves the installation or removal of an underground storage tank, or involves contamination from an underground storage tank, you must contact the IDEM Underground Storage Tank program at 317/308-3039. See: http://www.in.gov/idem/4999.htm (http://www.in.gov/idem/4999.htm).

FINAL REMARKS

Should you need to obtain any environmental permits in association with this proposed project, please be mindful that IC 13-15-8 requires that you notify all adjoining property owners and/or occupants within ten days your submittal of each permit application. However, if you are seeking multiple permits, you can still meet the notification requirement with a single notice if all required permit applications are submitted with the same ten day period.

Should the scope of the proposed project be expanded to the extent that a National Environmental Policy Act Environmental Assessment (EA) or Environmental Impact Statement (EIS) is required, IDEM will actively participate in any early interagency coordination review of the project.

Meanwhile, please note that this letter does not constitute a permit, license, endorsement or any other form of approval on the part of the Indiana Department of Environmental Management regarding any project for which a copy of this letter is used. Also note that is it the responsibility of the project engineer or consultant using this letter to ensure that the most current draft of this document, which is located at http://www.in.gov/idem/5284.htm (http://www.in.gov/idem/5284.htm), is used.

Signature(s) of the Applicant

I acknowledge that the following proposed roadway project will be financed in part, or in whole, by public monies.

Project Description

The existing bridge (062-69-05860A) is a prestressed concrete continuous box beam with 3 spans. The existing structure is in poor condition due to deterioration, and has a wearing surface with a rating of 3 out of 9, and a superstructure in poor condition with a rating of 4 out of 9 (with advanced deterioration). The preferred alternative is a bridge rehabilitation, specifically on the superstructure, that will increase the service of the bridge to an additional 20-30 years. Right of way has not been finalized; however, it is anticipated that more than 0.5 acre of right of way will be required. Traffic will be maintained through phased construction for local traffic and a detour route for truck traffic. One side of the bridge will be removed and replaced while the other side is open for traffic. The detour route for truck traffic will utilize US 50 and SR 129 and will be approximately 21 miles in length.

With my signature, I do hereby affirm that I have read the letter from the Indiana Department of Environment that appears directly above. In addition, I understand that in order to complete that project in which I am interested, with a minimum of impact to the environment, I must consider all the issues addressed in the aforementioned letter, and further, that I must obtain any required permits.

Date: 9/09/2020			
Signature of the INDOT Project Engineer or Other	er Responsible Agent	M.	Terry Summers
Date:5/20/2020			
Signature of the For Hire Consultant	XW alaka		
	Laney	Walstra	





Organization and Project Information

Project ID:

Des. ID: 1700185

Project Title: SR 62 over Laughery Creek Bridge Project

Name of Organization: Green 3, LLC. Requested by: Laney Walstra

Environmental Assessment Report

Geological Hazards:

- High liquefaction potential
- 1% Annual Chance Flood Hazard

2. Mineral Resources:

- Bedrock Resource: Low Potential
- Sand and Gravel Resource: Low Potential

3. Active or abandoned mineral resources extraction sites:

Petroleum Exploration Wells

*All map layers from Indiana Map (maps.indiana.edu)

DISCLAIMER:

This document was compiled by Indiana University, Indiana Geological Survey, using data believed to be accurate; however, a degree of error is inherent in all data. This product is distributed "AS-IS" without warranties of any kind, either expressed or implied, including but not limited to warranties of suitability to a particular purpose or use. No attempt has been made in either the design or production of these data and document do define the limits or jurisdiction of any federal, state, or local government. The data used to assemble this document are not accurately and are for reference purposes only. They are not to be constructed as a local document or survey. metadata links below) and are for reference purposes only. They are not to be construed as a legal document or survey instrument. A detailed on-the-ground survey and historical analysis of a single site may differ from these data and this document.

This information was furnished by Indiana Geological Survey

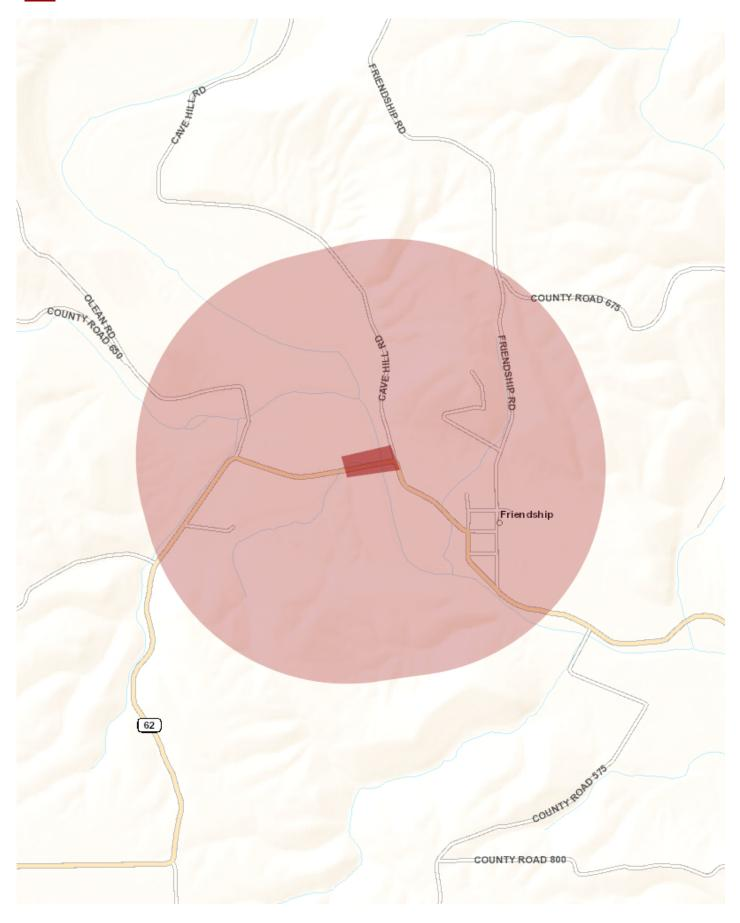
Address: 420 N. Walnut St., Bloomington, IN 47404

Email: IGSEnvir@indiana.edu

Phone: 812 855-7428 Date: March 16, 2020

C-10







Metadata:

- https://maps.indiana.edu/metadata/Geology/Petroleum Wells.html
- https://maps.indiana.edu/metadata/Geology/Seismic Earthquake Liquefaction Potential.html
- https://maps.indiana.edu/metadata/Geology/Industrial_Minerals_Sand_Gravel_Resources.html
- https://maps.indiana.edu/metadata/Hydrology/Floodplains FIRM.html
- $\bullet \ https://maps.indiana.edu/metadata/Geology/Bedrock_Geology.html$

Laney Walstra

From: Surveyor <surveyor@ripleycounty.com>
Sent: Monday, March 16, 2020 7:41 AM

To: Laney Walstra

Subject: FW: Early Coordination - SR 62 over Laughery Creek Bridge Project (DES 1700185)

From: Jeff French < jpfrench@frenchsurvey.com>

Sent: Friday, March 13, 2020 5:20 PM

To: laney@green3studio.com

Cc: Surveyor <surveyor@ripleycounty.com>

Subject: RE: Early Coordination - SR 62 over Laughery Creek Bridge Project (DES 1700185)

Hi Laney,

The Ripley County Surveyor's Office does not have any concern or issues with the bridge project.

Thanks, Jeff

Jeffrey P. French, LS Ripley County Surveyor 244 North Main Street Versailles, IN 47042 812.689.5995 jpfrench@frenchsurvey.com

From: Surveyor < <u>surveyor@ripleycounty.com</u>>

Sent: Friday, March 13, 2020 4:44 PM

To: Jeff French < ipfrench@frenchsurvey.com>

Subject: FW: Early Coordination - SR 62 over Laughery Creek Bridge Project (DES 1700185)

From: Laney Walstra < laney@green3studio.com>

Sent: Friday, March 13, 2020 11:17 AM

To: erica.tait@dot.gov; environmentalreview@dnr.in.gov; rclark@indot.in.gov; melanie.h.castillo@hud.gov; robin_mcwilliams@fws.gov; rick.neilson@in.usda.gov; DDye@indot.in.gov; Gregory.A.McKay@usace.army.mil; Surveyor <surveyor@ripleycounty.com>; Mark Horstman <commissionerhorstman@ripleycounty.com>; Ron Decker <councildecker@ripleycounty.com>; Tad Brinson <tbrinson@ripleycounty.com>; rchwy@comcast.net;

oldmillfriendshipfleamarket@gmail.com; friendshipfire@seidata.com

Subject: RE: Early Coordination - SR 62 over Laughery Creek Bridge Project (DES 1700185)

All,



March 17, 2020

Laney Walstra Green 3 1104 Prospect Street Indianapolis, Indiana 46203

Dear Ms. Walstra:

The proposed project to make bridge improvements along State Road 62 over Laughery Creek in Ripley County, Indiana, (Des No 1700185) as referred to in your letter received March 13, 2020, will not cause a conversion of prime farmland.

The attached packet of information is for your use competing Parts VI and VII of the AD-1006. After completion, the federal funding agency needs to forward one copy to NRCS for our records.

If you need additional information, please contact John Allen at 317-295-5859.

Sincerely,

RICHARD NEILSON Digitally signed by RICHARD NEILSON Date: 2020.03.20 06:49:41 -04'00'

Acting For

JERRY RAYNOR State Conservationist

Enclosures





F/	U.S. Departmen	ū		ATING			
PART I (To be completed by Federal Agency)		Date Of Land Evaluation Request					
Name of Project DES1700185 SR62 LaugheryCr			gency Involved	Federal F	Highway	Administ	ration
Proposed Land Use Right of Way			nd State Riple				
PART II (To be completed by NRCS)		Date Regi	uest Received /13/2020	Ву	Person Co	ompleting For	m:
Does the site contain Prime, Unique, Statew (If no, the FPPA does not apply - do not com	•	? Y	ES NO	Acres Ir	rigated	Average 200 ac	Farm Size
Major Crop(s)	Farmable Land In Govt.	Jurisdiction		Amount of F	armland As	Defined in FP	PA
Corn	Acres: 249119 % 87	•		Acres: 189	998 <u>c</u> % 60	6	
Name of Land Evaluation System Used LESA	Name of State or Local S	ite Assessn	nent System	Date Land E 3/17/202		eturned by NF	RCS
PART III (To be completed by Federal Agen	ncy)					Site Rating	
A. Total Acres To Be Converted Directly				Site A	Site B	Site C	Site D
B. Total Acres To Be Converted Indirectly							
C. Total Acres In Site							
PART IV (To be completed by NRCS) Land	Evaluation Information						
A. Total Acres Prime And Unique Farmland				0.30			
B. Total Acres Statewide Important or Local	Important Farmland			0.00			
C. Percentage Of Farmland in County Or Lo	cal Govt. Unit To Be Converted			<0.001			
D. Percentage Of Farmland in Govt. Jurisdic	tion With Same Or Higher Relati	ve Value		99			
PART V (To be completed by NRCS) Land Relative Value of Farmland To Be Co		s)		60			
PART VI (To be completed by Federal Ager (Criteria are explained in 7 CFR 658.5 b. For 0		CPA-106)	Maximum Points	Site A	Site B	Site C	Site D
1. Area In Non-urban Use			(15)	12			
2. Perimeter In Non-urban Use			(10)	8			
3. Percent Of Site Being Farmed			(20)	0			
4. Protection Provided By State and Local C	Government		(20)	20			
5. Distance From Urban Built-up Area			(15)	0			
6. Distance To Urban Support Services			(15)	8			
7. Size Of Present Farm Unit Compared To	Average		(10)	0			
8. Creation Of Non-farmable Farmland			(10)	0			
Availability Of Farm Support Services			(5)	5			
10. On-Farm Investments			(20)	3			
11. Effects Of Conversion On Farm Support	Services		(10)	0			
12. Compatibility With Existing Agricultural L	Jse		(10)	0			
TOTAL SITE ASSESSMENT POINTS			160	56	0	0	0
PART VII (To be completed by Federal A	gency)						
Relative Value Of Farmland (From Part V)			100	60	0	0	0
Total Site Assessment (From Part VI above	or local site assessment)		160	56	0	0	0
TOTAL POINTS (Total of above 2 lines)			260	116	O L Sita Assass	0 sment Used?	0
Site Selected:	Date Of Selection			YES		NO V	
Reason For Selection: Name of Federal agency representative comp	leting this form:	0 V C C -			l Da	ate: 7/6/202	0

State of Indiana DEPARTMENT OF NATURAL RESOURCES Division of Fish and Wildlife

Early Coordination/Environmental Assessment

DNR #: ER-22331 Request Received: March 13, 2020

Requestor: Green 3 LLC

Laney Walstra 1104 Prospect Street Indianapolis, IN 46203

Project: SR 62 bridge (#062-69-05860A) rehabilitation over Laughery Creek, about 3.91 miles

east of SR 129; Des #1700185

County/Site info: Ripley

The Indiana Department of Natural Resources has reviewed the above referenced project per your request. Our agency offers the following comments for your information and in accordance with the National Environmental Policy Act of 1969.

If our agency has regulatory jurisdiction over the project, the recommendations contained in this letter may become requirements of any permit issued. If we do not

have permitting authority, all recommendations are voluntary.

Regulatory Assessment: This proposal will require the formal approval of our agency for construction in a

floodway, pursuant to the Flood Control Act (IC 14-28-1), unless it qualifies under the INDOT and IDNR Memorandum of Understanding for Maintenance Activity Exemption, dated March 1997. Please include a copy of this letter with the permit application, if

required.

Natural Heritage Database: The Natural Heritage Program's data have been checked.

To date, no plant or animal species listed as state or federally threatened, endangered,

or rare have been reported to occur in the project vicinity.

Fish & Wildlife Comments: Avoid and minimize impacts to fish, wildlife, and botanical resources to the greatest

extent possible, and compensate for impacts. The following are recommendations that

address potential impacts identified in the proposed project area:

1) Riparian Habitat:

It is unclear if any forested habitat impacts, whether permanent or temporary due to construction access or staging, will occur. We recommend a mitigation plan be developed (and submitted with the permit application, if required) for any unavoidable habitat impacts that will occur. The DNR's Floodway Habitat Mitigation guidelines (and

plant lists) can be found online at:

http://www.in.gov/legislative/iac/20190130-IR-312190041NRA.xml.pdf.

Impacts to non-wetland forest of one (1) acre or more should be mitigated at a minimum 2:1 ratio. If less than one acre of non-wetland forest is removed in a rural setting, replacement should be at a 1:1 ratio based on area. Impacts to non-wetland forest under one (1) acre in an urban setting should be mitigated by planting five trees, at least 2 inches in diameter-at-breast height (dbh), for each tree which is removed that is 10" dbh or greater (5:1 mitigation based on the number of large trees). Impacts to wetland habitat should be mitigated at the appropriate ratio according to the 1991

INDOT/IDNR/USFWS Memorandum of Understanding.

The mitigation site should be located in the floodway, downstream of the one (1) square mile drainage area of that stream (or another stream within the 8-digit HUC, preferably as close to the impact site as possible) and adjacent to existing forested riparian

State of Indiana DEPARTMENT OF NATURAL RESOURCES Division of Fish and Wildlife

Early Coordination/Environmental Assessment

habitat.

2) Wildlife Passage:

The new, replacement, or rehabbed structure, and any bank stabilization under the structure, should not create conditions that are less favorable for wildlife passage under the structure compared to current conditions. Minimize the use of riprap and use alternative erosion protection materials whenever possible. Riprap must not be placed in the active thalweg channel or placed in the streambed in a manner that precludes fish or aquatic organism passage (riprap must not be placed above the existing streambed elevation). Where riprap must be used, we recommend placing only enough riprap to provide stream bank toe protection, such as from the toe of the bank up to the ordinary high water mark (OHWM). The banks above the OHWM should be restored, stabilized, and revegetated using geotextiles and a mixture of grasses, sedges, wildflowers, shrubs, and trees native to the area and specifically for stream bank/floodway stabilization purposes as soon as possible upon completion.

Where hard armoring is needed, wildlife passage can be facilitated by using a smooth-surfaced material instead of riprap, such as articulated concrete block mats, fabric-formed concrete mats or other similar smooth-surfaced materials as these materials will not impair wildlife movement.

Information about bioengineering techniques can be found at http://www.in.gov/legislative/iac/20120404-IR-312120154NRA.xml.pdf. Also, the following is a USDA/NRCS document that outlines many different bioengineering and other bank stabilization techniques: http://directives.sc.egov.usda.gov/17553.wba.

The additional measures listed below should be implemented to avoid, minimize, or compensate for impacts to fish, wildlife, and botanical resources:

- 1. Revegetate all bare and disturbed areas in the floodway with a mixture of native grasses, sedges, wildflowers, and also native hardwood trees and shrubs if any woody plants are disturbed during construction as soon as possible upon completion. Do not use any varieties of Tall Fescue or other non-native plants, including prohibited invasive species (see 312 IAC 18-3-25).
- 2. Minimize and contain within the project limits inchannel disturbance and the clearing of trees and brush.
- 3. Do not work in the waterway from April 1 through June 30 without the prior written approval of the Division of Fish and Wildlife.
- 4. Do not cut any trees suitable for Indiana bat or Northern Long-eared bat roosting (greater than 5 inches dbh, living or dead, with loose hanging bark, or with cracks, crevices, or cavities) from April 1 through September 30.
- 5. Do not construct any temporary runarounds or causeways.
- 6. Appropriately designed measures for controlling erosion and sediment must be implemented to prevent sediment from entering the stream or leaving the construction site; maintain these measures until construction is complete and all disturbed areas are stabilized.
- 7. Seed and protect all disturbed streambanks and slopes not protected by other methods that are 3:1 or steeper with erosion control blankets that are heavy-duty, biodegradable, and net free or that use loose-woven / Leno-woven netting to minimize the entrapment and snaring of small-bodied wildlife such as snakes and turtles (follow manufacturer's recommendations for selection and installation); seed and apply mulch on all other disturbed areas.

THIS IS NOT A PERMIT

State of Indiana DEPARTMENT OF NATURAL RESOURCES Division of Fish and Wildlife

Early Coordination/Environmental Assessment

Contact Staff:

Christie L. Stanifer, Environ. Coordinator, Fish & Wildlife
Our agency appreciates this opportunity to be of service. Please contact the above staff member at (317) 232-4080 if we can be of further assistance.

Christie L. Stanifer Date: April 9, 2020

Christie L. Stanifer
Environ. Coordinator
Division of Fish and Wildlife

Christian Radcliff

From: Washburn, Eric CIV < Eric. Washburn@uscg.mil>

Sent: Friday, June 5, 2020 2:17 PM

To: Christian Radcliff

Subject: Ripley County Bridge Project

Good afternoon. We are all set...the CG will not be issuing a permit at that location.

Tks.

Eric

Christian Radcliff

From: McWilliams, Robin <robin_mcwilliams@fws.gov>

Sent: Tuesday, June 9, 2020 2:29 PM

To: Christian Radcliff

Subject: Re: [EXTERNAL] Des 1700185 SR 62 over Laughery Creek Early Coordination Letter

Dear Christian,

Sorry for the delay. I did see this and then it got lost in my emails!

This responds to your recent letter requesting our comments on the aforementioned project.

These comments have been prepared under the authority of the Fish and Wildlife Coordination Act (16 U.S.C. 661 et. seq.) and are consistent with the intent of the National Environmental Policy Act of 1969, the Endangered Species Act of 1973, and the U.S. Fish and Wildlife Service's Mitigation Policy.

The project is within the range of the Indiana bat (Myotis sodalis) and northern long-eared bat (Myotis septentrionalis) and should follow the new Indiana bat/northern long-eared bat programmatic consultation process, if applicable (i.e. a federal transportation nexus is established). The Service has 14 days after a "Not Likely to Adversely Affect" determination letter is generated to review the project and provide additional comments or request additional information; if you do not receive a response from us within 14 days, we have no additional comments.

Based on a review of the information you provided, the U.S. Fish and Wildlife Service has no other comments on the project as currently proposed. However, should new information arise pertaining to project plans or a revised species list be published, it will be necessary for the Federal agency to reinitiate consultation. Standard recommendations are provided below.

We appreciate the opportunity to comment at this early stage of project planning. If you have any questions about our recommendations, please call (812) 334-4261 x. 207.

Sincerely, Robin McWilliams Munson

Standard Recommendations:

- 1. Do not clear trees or understory vegetation outside the construction zone boundaries. (This restriction is not related to the "tree clearing" restriction for potential Indiana Bat habitat.)
- 2. Restrict below low-water work in streams to placement of culverts, piers, pilings and/or footings, shaping of the spill slopes around the bridge abutments, and placement of riprap.
- Culverts should span the active stream channel, should be either embedded or a 3-sided or open-arch culvert, and be installed where practicable on an essentially flat slope. When an open-bottom culvert or arch is used in a stream, which has a good natural bottom substrate, such as gravel, cobbles and boulders, the existing substrate should be left undisturbed beneath the culvert to provide natural habitat for the aquatic community.
- 3. Restrict channel work and vegetation clearing to the minimum necessary for installation of the stream crossing structure.

- 4. Minimize the extent of hard armor (riprap) in bank stabilization by using bioengineering techniques whenever possible. If riprap is utilized for bank stabilization, extend it below low-water elevation to provide aquatic habitat.
- 5. Implement temporary erosion and sediment control methods within areas of disturbed soil. All disturbed soil areas upon project completion will be vegetated following INDOT's standard specifications.
- 6. Avoid all work within the inundated part of the stream channel (in perennial streams and larger intermittent streams) during the fish spawning season (April 1 through June 30), except for work within sealed structures such as caissons or cofferdams that were installed prior to the spawning season. No equipment shall be operated below Ordinary High Water Mark during this time unless the machinery is within the caissons or on the cofferdams.
- 7. Evaluate wildlife crossings under bridge/culverts projects in appropriate situations. Suitable crossings include flat areas below bridge abutments with suitable ground cover, high water shelves in culverts, amphibian tunnels and diversion fencing

Robin McWilliams Munson Fish and Wildlife Biologist U.S. Fish and Wildlife Service 620 South Walker Street Bloomington, IN 46142 812-334-4261

Mon-Tues 8-3:30p Wed-Thurs 8:30-3p Telework

From: Christian Radcliff <christian@green3studio.com>

Sent: Tuesday, June 9, 2020 1:38 PM

To: McWilliams, Robin < robin_mcwilliams@fws.gov>

Subject: [EXTERNAL] Des 1700185 SR 62 over Laughery Creek Early Coordination Letter

Good afternoon Robin,

I am preparing the CE for the above referenced project. One of my coworkers, Laney Walstra (laney@green3studio.com) should have sent the attached early coordination letter to you for your review and comment. She says that she did not receive a response from you; however, I know that you are usually very diligent to respond. I wanted to give you the opportunity to issue a comment for the project if you wished to do so. If you have no comment on the project that is fine as well! I'm hoping to submit he environmental document on Friday this week, so if you could respond by then it would be greatly appreciated. If you already issued a response to Laney and she somehow has lost it, could you please forward that to me?

Thanks!

Christian Radcliff Ecologist

christian@green3studio.com



United States Department of the Interior

FISH AND WILDLIFE SERVICE

Indiana Ecological Services Field Office 620 South Walker Street Bloomington, IN 47403-2121

Phone: (812) 334-4261 Fax: (812) 334-4273

http://www.fws.gov/midwest/Endangered/section7/s7process/step1.html



April 06, 2020

In Reply Refer To:

Consultation Code: 03E12000-2020-I-1219

Event Code: 03E12000-2020-E-05483

Project Name: Des 1700185 SR 62 over Laughery Creek

Subject: Concurrence verification letter for the 'Des 1700185 SR 62 over Laughery Creek'

project under the revised February 5, 2018, FHWA, FRA, FTA Programmatic Biological Opinion for Transportation Projects within the Range of the Indiana Bat

and Northern Long-eared Bat.

To whom it may concern:

The U.S. Fish and Wildlife Service (Service) has received your request to verify that the **Des 1700185 SR 62 over Laughery Creek** (Proposed Action) may rely on the concurrence provided in the February 5, 2018, FHWA, FRA, FTA Programmatic Biological Opinion for Transportation Projects within the Range of the Indiana Bat and Northern Long-eared Bat (PBO) to satisfy requirements under Section 7(a)(2) of the Endangered Species Act of 1973 (ESA) (87 Stat. 884, as amended; 16 U.S.C 1531 *et sea.*).

Based on the information you provided (Project Description shown below), you have determined that the Proposed Action is within the scope and adheres to the criteria of the PBO, including the adoption of applicable avoidance and minimization measures, and may affect, but is <u>not likely to adversely affect</u> (NLAA) the endangered Indiana bat (*Myotis sodalis*) and/or the threatened Northern long-eared bat (*Myotis septentrionalis*).

The Service has 14 calendar days to notify the lead Federal action agency or designated non-federal representative if we determine that the Proposed Action does not meet the criteria for a NLAA determination under the PBO. If we do <u>not</u> notify the lead Federal action agency or designated non-federal representative within that timeframe, you may proceed with the Proposed Action under the terms of the NLAA concurrence provided in the PBO. This verification period allows Service Field Offices to apply local knowledge to implementation of the PBO, as we may identify a small subset of actions having impacts that were unanticipated. In such instances, Service Field Offices may request additional information that is necessary to verify inclusion of the proposed action under the PBO.

For Proposed Actions that include bridge/structure removal, replacement, and/or maintenance activities: If your initial bridge/structure assessments failed to detect Indiana bats, but you later detect bats during construction, please submit the Post Assessment Discovery of Bats at Bridge/Structure Form (User Guide Appendix E) to this Service Office. In these instances, potential incidental take of Indiana bats may be exempted provided that the take is reported to the Service.

If the Proposed Action is modified, or new information reveals that it may affect the Indiana bat and/or Northern long-eared bat in a manner or to an extent not considered in the PBO, further review to conclude the requirements of ESA Section 7(a)(2) may be required. If the Proposed Action may affect any other federally-listed or proposed species, and/or any designated critical habitat, additional consultation between the lead Federal action agency and this Service Office is required. If the proposed action has the potential to take bald or golden eagles, additional coordination with the Service under the Bald and Golden Eagle Protection Act may also be required. In either of these circumstances, please contact this Service Office.

Project Description

The following project name and description was collected in IPaC as part of the endangered species review process.

Name

Des 1700185 SR 62 over Laughery Creek

Description

Des 1700185 involves the replacement of the superstructure of the bridge carrying SR 62 over Laughery Creek in Ripley County, Indiana. The existing bridge is a three-span bridge with poor condition of the wearing surface and superstructure. The project proposes to replace the superstructure to extend the usable life of the bridge. The existing pipe culvert east of the existing bridge will be replaced. Suitable habitat in the vicinity of the project area includes stands of trees in the riparian corridor of Laughery Creek and individual trees within 1,000 feet of the stands of trees. Tree removal of approximately 0.20 acres will be necessary to complete the project. Tree removal will occur outside of the active season for bats and within 100 feet of the existing road surface. The dominant trees to be removed are Sugar Maple (Acer saccharum) and Sycamore (Platanus occidentalis). Temporary lighting may be utilized to complete construction. No permanent lighting is anticipated for this project. Construction is anticipated to occur in Winter 2021 and Spring 2022.

The Red Flag Investigation dated March 20, 2020 indicated that a search into the USFWS bat database did not indicate the presence of bats within 0.5 mile of the project area. An inspection on the bridge and culvert on February 25, 2020 did not indicate the presence of bats on the structures.

Determination Key Result

Based on your answers provided, this project(s) may affect, but is not likely to adversely affect the endangered Indiana bat and/or the threatened Northern long-eared bat, therefore, consultation with the U.S. Fish and Wildlife Service pursuant to Section 7(a)(2) of the Endangered Species Act of 1973 (ESA) (87 Stat. 884, as amended 16 U.S.C. 1531 *et seq.*) is required. However, also based on your answers provided, this project may rely on the concurrence provided in the revised February 5, 2018, FHWA, FRA, FTA Programmatic Biological Opinion for Transportation Projects within the Range of the Indiana Bat and Northern Long-eared Bat.

Qualification Interview

- 1. Is the project within the range of the Indiana bat^[1]?
 - [1] See Indiana bat species profile

Automatically answered

Yes

- 2. Is the project within the range of the Northern long-eared bat^[1]?
 - [1] See Northern long-eared bat species profile

Automatically answered

Yes

- 3. Which Federal Agency is the lead for the action?
 - A) Federal Highway Administration (FHWA)
- 4. Are *all* project activities limited to non-construction^[1] activities only? (examples of non-construction activities include: bridge/abandoned structure assessments, surveys, planning and technical studies, property inspections, and property sales)
 - [1] Construction refers to activities involving ground disturbance, percussive noise, and/or lighting. No
- 5. Does the project include *any* activities that are **greater than** 300 feet from existing road/rail surfaces^[1]?
 - [1] Road surface is defined as the actively used [e.g. motorized vehicles] driving surface and shoulders [may be pavement, gravel, etc.] and rail surface is defined as the edge of the actively used rail ballast.

No

- 6. Does the project include *any* activities **within** 0.5 miles of a known Indiana bat and/or NLEB hibernaculum^[1]?
 - [1] For the purpose of this consultation, a hibernaculum is a site, most often a cave or mine, where bats hibernate during the winter (see suitable habitat), but could also include bridges and structures if bats are found to be hibernating there during the winter.

No

7. Is the project located **within** a karst area?

No

- 8. Is there *any* suitable^[1] summer habitat for Indiana Bat or NLEB **within** the project action area^[2]? (includes any trees suitable for maternity, roosting, foraging, or travelling habitat)
 - [1] See the Service's summer survey guidance for our current definitions of suitable habitat.
 - [2] The action area is defined as all areas to be affected directly or indirectly by the Federal action and not merely the immediate area involved in the action (50 CFR Section 402.02). Further clarification is provided by the national consultation FAQs.

Yes

- 9. Will the project remove *any* suitable summer habitat^[1] and/or remove/trim any existing trees **within** suitable summer habitat?
 - [1] See the Service's <u>summer survey guidance</u> for our current definitions of suitable habitat. *Yes*
- 10. Will the project clear more than 20 acres of suitable habitat per 5-mile section of road/rail? *No*

- 11. Have presence/probable absence (P/A) summer surveys^{[1][2]} been conducted^{[3][4]} **within** the suitable habitat located within your project action area?
 - [1] See the Service's <u>summer survey guidance</u> for our current definitions of suitable habitat.
 - [2] Presence/probable absence summer surveys conducted within the fall swarming/spring emergence home range of a documented Indiana bat hibernaculum (contact local Service Field Office for appropriate distance from hibernacula) that result in a negative finding requires additional consultation with the local Service Field Office to determine if clearing of forested habitat is appropriate and/or if seasonal clearing restrictions are needed to avoid and minimize potential adverse effects on fall swarming and spring emerging Indiana bats.
 - [3] For projects within the range of either the Indiana bat or NLEB in which suitable habitat is present, and no bat surveys have been conducted, the transportation agency will assume presence of the appropriate species. This assumption of presence should be based upon the presence of suitable habitat and the capability of bats to occupy it because of their mobility.
 - [4] Negative presence/probable absence survey results obtained using the <u>summer survey guidance</u> are valid for a minimum of two years from the completion of the survey unless new information (e.g., other nearby surveys) suggest otherwise.

No

- 12. Does the project include activities **within documented Indiana bat habitat**^{[1][2]}?
 - [1] Documented roosting or foraging habitat for the purposes of this consultation, we are considering documented habitat as that where Indiana bats and/or NLEB have actually been captured and tracked using (1) radio telemetry to roosts; (2) radio telemetry biangulation/triangulation to estimate foraging areas; or (3) foraging areas with repeated use documented using acoustics. Documented roosting habitat is also considered as suitable summer habitat within 0.25 miles of documented roosts.)
 - [2] For the purposes of this key, we are considering documented corridors as that where Indiana bats and/or NLEB have actually been captured and tracked to using (1) radio telemetry; or (2) treed corridors located directly between documented roosting and foraging habitat.

No

13. Will the removal or trimming of habitat or trees occur **within** suitable but **undocumented Indiana bat** roosting/foraging habitat or travel corridors?

Yes

- 14. What time of year will the removal or trimming of habitat or trees **within** suitable but **undocumented Indiana bat** roosting/foraging habitat or travel corridors occur^[1]?
 - [1] Coordinate with the local Service Field Office for appropriate dates.
 - *B)* During the inactive season
- 15. Does the project include activities within documented NLEB habitat^{[1][2]}?
 - [1] Documented roosting or foraging habitat for the purposes of this consultation, we are considering documented habitat as that where Indiana bats and/or NLEB have actually been captured and tracked using (1) radio telemetry to roosts; (2) radio telemetry biangulation/triangulation to estimate foraging areas; or (3) foraging areas with repeated use documented using acoustics. Documented roosting habitat is also considered as suitable summer habitat within 0.25 miles of documented roosts.)
 - [2] For the purposes of this key, we are considering documented corridors as that where Indiana bats and/or NLEB have actually been captured and tracked to using (1) radio telemetry; or (2) treed corridors located directly between documented roosting and foraging habitat.

No

16. Will the removal or trimming of habitat or trees occur **within** suitable but **undocumented NLEB** roosting/foraging habitat or travel corridors?

Yes

- 17. What time of year will the removal or trimming of habitat or trees **within** suitable but **undocumented NLEB** roosting/foraging habitat or travel corridors occur?
 - *B)* During the inactive season
- 18. Will *any* tree trimming or removal occur **within** 100 feet of existing road/rail surfaces? *Yes*
- 19. Will *any* tree trimming or removal occur **between** 100-300 feet of existing road/rail surfaces?

No

20. Are *all* trees that are being removed clearly demarcated? *Yes*

21. Will the removal of habitat or the removal/trimming of trees include installing new or replacing existing **permanent** lighting?

No

22. Does the project include wetland or stream protection activities associated with compensatory wetland mitigation?

No

23. Does the project include slash pile burning?

No

- 24. Does the project include *any* bridge removal, replacement, and/or maintenance activities (e.g., any bridge repair, retrofit, maintenance, and/or rehabilitation work)? *Yes*
- 25. Is there *any* suitable habitat^[1] for Indiana bat or NLEB **within** 1,000 feet of the bridge? (includes any trees suitable for maternity, roosting, foraging, or travelling habitat)
 - [1] See the Service's current <u>summer survey guidance</u> for our current definitions of suitable habitat. *Yes*
- 26. Has a bridge assessment^[1] been conducted **within** the last 24 months^[2] to determine if the bridge is being used by bats?
 - [1] See <u>User Guide Appendix D</u> for bridge/structure assessment guidance
 - [2] Assessments must be completed no more than 2 years prior to conducting any work below the deck surface on all bridges that meet the physical characteristics described in the Programmatic Consultation, regardless of whether assessments have been conducted in the past. Due to the transitory nature of bat use, a negative result in one year does not guarantee that bats will not use that bridge/structure in subsequent years.

Yes

SUBMITTED DOCUMENTS

 Des 1700185 Bat Inspection.pdf https://ecos.fws.gov/ipac/project/ RDR7GBPVJVEWRPWBCMBMSEJZJE/
 projectDocuments/21134826 27. Did the bridge assessment detect *any* signs of Indiana bats and/or NLEBs roosting in/under the bridge (bats, guano, etc.)^[1]?

[1] If bridge assessment detects signs of *any* species of bats, coordination with the local FWS office is needed to identify potential threatened or endangered bat species. Additional studies may be undertaken to try to identify which bat species may be utilizing the bridge prior to allowing *any* work to proceed.

Note: There is a small chance bridge assessments for bat occupancy do not detect bats. Should a small number of bats be observed roosting on a bridge just prior to or during construction, such that take is likely to occur or does occur in the form of harassment, injury or death, the PBO requires the action agency to report the take. Report all unanticipated take within 2 working days of the incident to the USFWS. Construction activities may continue without delay provided the take is reported to the USFWS and is limited to 5 bats per project.

No

28. Will the bridge removal, replacement, and/or maintenance activities include installing new or replacing existing **permanent** lighting?

No

29. Does the project include the removal, replacement, and/or maintenance of *any* structure other than a bridge? (e.g., rest areas, offices, sheds, outbuildings, barns, parking garages, etc.)

No

30. Will the project involve the use of **temporary** lighting *during* the active season? *Yes*

31. Is there *any* suitable habitat **within** 1,000 feet of the location(s) where **temporary** lighting will be used?

Yes

32. Will the project install new or replace existing **permanent** lighting? *No*

33. Does the project include percussives or other activities (**not including tree removal/ trimming or bridge/structure work**) that will increase noise levels above existing traffic/background levels?

No

34. Are *all* project activities that are **not associated with** habitat removal, tree removal/ trimming, bridge and/or structure activities, temporary or permanent lighting, or use of percussives, limited to actions that DO NOT cause any additional stressors to the bat species?

Examples: lining roadways, unlighted signage, rail road crossing signals, signal lighting, and minor road repair such as asphalt fill of potholes, etc.

Yes

35. Will the project raise the road profile **above the tree canopy**? *No*

36. Are the project activities that are not associated with habitat removal, tree removal/ trimming, bridge and/or structure activities, temporary or permanent lighting, or use of percussives consistent with a No Effect determination in this key?

Automatically answered

Yes, other project activities are limited to actions that DO NOT cause any additional stressors to the bat species as described in the BA/BO

37. Is the habitat removal portion of this project consistent with a Not Likely to Adversely Affect determination in this key?

Automatically answered

Yes, because the tree removal/trimming that occurs outside of the Indiana bat's active season occurs greater than 0.5 miles from the nearest hibernaculum, is less than 100 feet from the existing road/rail surface, includes clear demarcation of the trees that are to be removed, and does not alter documented roosts and/or surrounding summer habitat within 0.25 miles of a documented roost.

38. Is the habitat removal portion of this project consistent with a Not Likely to Adversely Affect determination in this key?

Automatically answered

Yes, because the tree removal/trimming that occurs outside of the NLEB's active season occurs greater than 0.5 miles from the nearest hibernaculum, is less than 100 feet from the existing road/rail surface, includes clear demarcation of the trees that are to be removed, and does not alter documented roosts and/or surrounding summer habitat within 0.25 miles of a documented roost.

39. Is the bridge removal, replacement, or maintenance activities portion of this project consistent with a No Effect determination in this key?

Automatically answered

Yes, because the bridge has been assessed using the criteria documented in the BA and no signs of bats were detected

40. General AMM 1

Will the project ensure *all* operators, employees, and contractors working in areas of known or presumed bat habitat are aware of *all* FHWA/FRA/FTA (Transportation Agencies) environmental commitments, including all applicable Avoidance and Minimization Measures?

Yes

41. Tree Removal AMM 1

Can *all* phases/aspects of the project (e.g., temporary work areas, alignments) be modified, to the extent practicable, to avoid tree removal^[1] in excess of what is required to implement the project safely?

Note: Tree Removal AMM 1 is a minimization measure, the full implementation of which may not always be practicable. Projects may still be NLAA as long as Tree Removal AMMs 2, 3, and 4 are implemented and LAA as long as Tree Removal AMMs 3, 5, 6, and 7 are implemented.

[1] The word "trees" as used in the AMMs refers to trees that are suitable habitat for each species within their range. See the USFWS' current summer survey guidance for our latest definitions of suitable habitat.

Yes

42. Tree Removal AMM 3

Can tree removal be limited to that specified in project plans and ensure that contractors understand clearing limits and how they are marked in the field (e.g., install bright colored flagging/fencing prior to any tree clearing to ensure contractors stay within clearing limits)?

Yes

43. Tree Removal AMM 4

Can the project avoid cutting down/removal of *all* (1) **documented**^[1] Indiana bat or NLEB roosts^[2] (that are still suitable for roosting), (2) trees **within** 0.25 miles of roosts, and (3) documented foraging habitat any time of year?

- [1] The word documented means habitat where bats have actually been captured and/or tracked.
- [2] Documented roosting or foraging habitat for the purposes of this consultation, we are considering documented habitat as that where Indiana bats and/or NLEB have actually been captured and tracked using (1) radio telemetry to roosts; (2) radio telemetry biangulation/triangulation to estimate foraging areas; or (3) foraging areas with repeated use documented using acoustics. Documented roosting habitat is also considered as suitable summer habitat within 0.25 miles of documented roosts.)

Yes

44. Lighting AMM 1

Will *all* **temporary** lighting be directed away from suitable habitat during the active season?

Yes

Project Questionnaire

1. Have you made a No Effect determination for *all* other species indicated on the FWS IPaC generated species list?

Yes

2. Have you made a May Affect determination for *any* other species on the FWS IPaC generated species list?

No

3. How many acres^[1] of trees are proposed for removal between 0-100 feet of the existing road/rail surface?

[1] If described as number of trees, multiply by 0.09 to convert to acreage and enter that number. 0.2

4. Please describe the proposed bridge work:

The existing bridge superstructure will be replaced and the culvert east of the existing bridge will be replaced. The entire superstructure will be removed and replaced with a wider superstructure. The piers will be widened to accommodate the new superstructure.

5. Please state the timing of all proposed bridge work: *Spring and Summer 2022*.

6. Please enter the date of the bridge assessment:

February 25, 2020

Avoidance And Minimization Measures (AMMs)

This determination key result includes the committment to implement the following Avoidance and Minimization Measures (AMMs):

GENERAL AMM 1

Ensure all operators, employees, and contractors working in areas of known or presumed bat habitat are aware of all FHWA/FRA/FTA (Transportation Agencies) environmental commitments, including all applicable AMMs.

LIGHTING AMM 1

Direct temporary lighting away from suitable habitat during the active season.

TREE REMOVAL AMM 1

Modify all phases/aspects of the project (e.g., temporary work areas, alignments) to avoid tree removal.

TREE REMOVAL AMM 2

Apply time of year restrictions for tree removal when bats are not likely to be present, or limit tree removal to 10 or fewer trees per project at any time of year within 100 feet of existing road/rail surface and **outside of documented** roosting/foraging habitat or travel corridors; visual emergence survey must be conducted with <u>no bats observed</u>.

TREE REMOVAL AMM 3

Ensure tree removal is limited to that specified in project plans and ensure that contractors understand clearing limits and how they are marked in the field (e.g., install bright colored flagging/fencing prior to any tree clearing to ensure contractors stay within clearing limits).

TREE REMOVAL AMM 4

Do not remove **documented** Indiana bat or NLEB roosts that are still suitable for roosting, or trees within 0.25 miles of roosts, or

documented foraging habitat any time of year.

Determination Key Description: FHWA, FRA, FTA Programmatic Consultation For Transportation Projects Affecting NLEB Or Indiana Bat

This key was last updated in IPaC on December 02, 2019. Keys are subject to periodic revision.

This decision key is intended for projects/activities funded or authorized by the Federal Highway Administration (FHWA), Federal Railroad Administration (FRA), and/or Federal Transit Administration (FTA), which may require consultation with the U.S. Fish and Wildlife Service (Service) under Section 7 of the Endangered Species Act (ESA) for the endangered **Indiana bat** (*Myotis sodalis*) and the threatened **Northern long-eared bat** (NLEB) (*Myotis septentrionalis*).

This decision key should <u>only</u> be used to verify project applicability with the Service's <u>February 5, 2018, FHWA, FRA, FTA Programmatic Biological Opinion for Transportation Projects</u>. The programmatic biological opinion covers limited transportation activities that may affect either bat species, and addresses situations that are both likely and not likely to adversely affect either bat species. This decision key will assist in identifying the effect of a specific project/activity and applicability of the programmatic consultation. The programmatic biological opinion is <u>not</u> intended to cover all types of transportation actions. Activities outside the scope of the programmatic biological opinion, or that may affect ESA-listed species other than the Indiana bat or NLEB, or any designated critical habitat, may require additional ESA Section 7 consultation.



United States Department of the Interior

FISH AND WILDLIFE SERVICE

Indiana Ecological Services Field Office 620 South Walker Street Bloomington, IN 47403-2121

Phone: (812) 334-4261 Fax: (812) 334-4273

http://www.fws.gov/midwest/Endangered/section7/s7process/step1.html



In Reply Refer To: April 06, 2020

Consultation Code: 03E12000-2020-SLI-1219

Event Code: 03E12000-2020-E-05473

Project Name: Des 1700185 SR 62 over Laughery Creek

Subject: List of threatened and endangered species that may occur in your proposed project

location, and/or may be affected by your proposed project

To Whom It May Concern:

The attached species list identifies any federally threatened, endangered, proposed and candidate species that may occur within the boundary of your proposed project or may be affected by your proposed project. The list also includes designated critical habitat if present within your proposed project area or affected by your project. This list is provided to you as the initial step of the consultation process required under section 7(c) of the Endangered Species Act, also referred to as Section 7 Consultation.

Section 7 of the Endangered Species Act of 1973 requires that actions authorized, funded, or carried out by Federal agencies not jeopardize federally threatened or endangered species or adversely modify designated critical habitat. To fulfill this mandate, Federal agencies (or their designated non-federal representative) must consult with the Service if they determine their project "may affect" listed species or critical habitat.

Under 50 CFR 402.12(e) (the regulations that implement Section 7 of the Endangered Species Act) the accuracy of this species list should be verified after 90 days. This verification can be completed formally or informally. You may verify the list by visiting the ECOS-IPaC website http://ecos.fws.gov/ipac/ at regular intervals during project planning and implementation and completing the same process you used to receive the attached list. As an alternative, you may contact this Ecological Services Field Office for updates.

Please use the species list provided and visit the U.S. Fish and Wildlife Service's Region 3 Section 7 Technical Assistance website at - http://www.fws.gov/midwest/endangered/section7/s7process/index.html. This website contains step-by-step instructions which will help you

determine if your project will have an adverse effect on listed species and will help lead you through the Section 7 process.

For all wind energy projects and projects that include installing towers that use guy wires or are over 200 feet in height, please contact this field office directly for assistance, even if no federally listed plants, animals or critical habitat are present within your proposed project or may be affected by your proposed project.

Although no longer protected under the Endangered Species Act, be aware that bald eagles are protected under the Bald and Golden Eagle Protection Act (16 U.S.C. 668 *et seq.*) and Migratory Bird Treaty Act (16 U.S.C. 703 *et seq*), as are golden eagles. Projects affecting these species may require measures to avoid harming eagles or may require a permit. If your project is near an eagle nest or winter roost area, see our Eagle Permits website at http://www.fws.gov/midwest/midwestbird/EaglePermits/index.html to help you determine if you can avoid impacting eagles or if a permit may be necessary.

We appreciate your concern for threatened and endangered species. Please include the Consultation Tracking Number in the header of this letter with any request for consultation or correspondence about your project that you submit to our office.

Attachment(s):

Official Species List

Official Species List

This list is provided pursuant to Section 7 of the Endangered Species Act, and fulfills the requirement for Federal agencies to "request of the Secretary of the Interior information whether any species which is listed or proposed to be listed may be present in the area of a proposed action".

This species list is provided by:

Indiana Ecological Services Field Office 620 South Walker Street Bloomington, IN 47403-2121 (812) 334-4261

Project Summary

Consultation Code: 03E12000-2020-SLI-1219

Event Code: 03E12000-2020-E-05473

Project Name: Des 1700185 SR 62 over Laughery Creek

Project Type: TRANSPORTATION

Project Description: Des 1700185 involves the replacement of the superstructure of the bridge

carrying SR 62 over Laughery Creek in Ripley County, Indiana. The existing bridge is a three-span bridge with poor condition of the wearing

surface and superstructure. The project proposes to replace the superstructure to extend the usable life of the bridge. The existing pipe culvert east of the existing bridge will be replaced. Suitable habitat in the vicinity of the project area includes stands of trees in the riparian corridor of Laughery Creek and individual trees within 1,000 feet of the stands of trees. Tree removal of approximately 0.20 acres will be necessary to complete the project. Tree removal will occur outside of the active season for bats and within 100 feet of the existing road surface. The dominant trees to be removed are Sugar Maple (Acer saccharum) and Sycamore (Platanus occidentalis). Temporary lighting may be utilized to complete construction. No permanent lighting is anticipated for this project. Construction is anticipated to occur in Winter 2021 and Spring 2022.

The Red Flag Investigation dated March 20, 2020 indicated that a search into the USFWS bat database did not indicate the presence of bats within 0.5 mile of the project area. An inspection on the bridge and culvert on February 25, 2020 did not indicate the presence of bats on the structures.

Project Location:

Approximate location of the project can be viewed in Google Maps: https://www.google.com/maps/place/38.97238877061976N85.1532819698543W



Counties: Ripley, IN

Endangered Species Act Species

There is a total of 2 threatened, endangered, or candidate species on this species list.

Species on this list should be considered in an effects analysis for your project and could include species that exist in another geographic area. For example, certain fish may appear on the species list because a project could affect downstream species. Note that 1 of these species should be considered only under certain conditions.

IPaC does not display listed species or critical habitats under the sole jurisdiction of NOAA Fisheries¹, as USFWS does not have the authority to speak on behalf of NOAA and the Department of Commerce.

See the "Critical habitats" section below for those critical habitats that lie wholly or partially within your project area under this office's jurisdiction. Please contact the designated FWS office if you have questions.

NOAA Fisheries, also known as the National Marine Fisheries Service (NMFS), is an
office of the National Oceanic and Atmospheric Administration within the Department of
Commerce.

Mammals

NAME STATUS

Indiana Bat *Myotis sodalis*

Endangered

There is **final** critical habitat for this species. Your location is outside the critical habitat.

Species profile: https://ecos.fws.gov/ecp/species/5949

Species survey guidelines:

https://ecos.fws.gov/ipac/guideline/survey/population/1/office/31440.pdf

Northern Long-eared Bat Myotis septentrionalis

Threatened

No critical habitat has been designated for this species.

This species only needs to be considered under the following conditions:

• Incidental take of the NLEB is not prohibited here. Federal agencies may consult using the 4(d) rule streamlined process. Transportation projects may consult using the programmatic process. See www.fws.gov/midwest/endangered/mammals/nleb/index.html

Species profile: https://ecos.fws.gov/ecp/species/9045

Critical habitats

THERE ARE NO CRITICAL HABITATS WITHIN YOUR PROJECT AREA UNDER THIS OFFICE'S JURISDICTION.

Des 1700185 CE-2 Appendix D Section 106 of the NHPA

Date: 7/2/2020

Project Designation Number: 1700185

Route Number: State Road (SR) 62

Project Description: SR 62 over Laughery Creek Bridge Rehabilitation

This project involves the rehabilitation of the bridge carrying SR 62 over Laughery Creek, approximately 3.91 miles east of SR 129 in Ripley County, Indiana. The existing bridge (062-69-05860A; NBI 22530), c. 1969, is a prestressed concrete continuous box beam with 3 spans. The need for this project is due to the existing structure's poor condition. The bridge superstructure was rated 4 out of 9 in the December 12, 2019 bridge inspection report. The bridge deck and wearing surface are showing signs of advanced deterioration with cracking and spalling present throughout the superstructure. This is allowing water to leak through the beams of the bridge and to cause additional damage to the superstructure. The purpose of this project is to improve the rating of the bridge superstructure to at least an 8 out of 9.

It is proposed that the superstructure of the bridge that is approximately 30 feet 2 inches in width be removed and replaced, including the bridge deck, beams, and guardrails. The new bridge superstructure will consist of semi integral end bents, concrete bridge railing, and guardrail transitions and will be approximately 37 feet 6 inches in width. Riprap will be placed in the channel for bank stabilization and the piers will be widened to accommodate the additional bridge deck width. Approximately 0.891 acre of new right-of-way will be acquired for this project.

Feature crossed (if applicable): Laughery Creek

Township: Brown Township

City/County: Ripley County

Information reviewed (please check all that apply):

General project location map	USGS map	Aerial photog	graph 🔽 Interim Report
☐ Written description of project a	rea Genera	al project area photos	Soil survey data
Previously completed historic p	property reports	Previously comp	oleted archaeology reports
▼ Bridge Inspection Information	▼ SHAARD	▼ SHAARD GIS	✓ Streetview Imagery

Other (please specify): Bridge Inspection Application System (BIAS); Indiana Historic Bridge Inventory; Indiana State Historic Architectural and Archaeological Research Database (SHAARD); Indiana Historic Buildings, Bridges, and Cemeteries Map (IHBBCM) website; *Ripley County Interim Report*; Arc Map GIS; Ripley County GIS (accessed via https://ripleyin.wthgis.com/); online street-view imagery; MPPA application (including maps and photographs) sent by Green3 dated June 10th, 2020 and on file at INDOT-CRO.

Last revised 9-23-08 Page 1 of 4

Jackson, Christopher

2020 A Phase Ia Archaeological Records Check and Reconnaissance Survey for the Proposed Rehabilitation of the SR 62 Bridge over Laughery Creek (Des 1700185), approximately 3.91 miles east of SR 129, Brown Township, Ripley County, Indiana. Green 3, Indianapolis.

Kelley, Lisa J.

2018 A Phase Ia Archaeological Reconnaissance for the Proposed Replacement of the Small Structure Carrying State Road 62 over an Unnamed Tributary of Laughery Creek in Ripley County, Indiana (INDOT Des. No. 1600684). Publication Series 18-428, Cultural Resource Analysts, Evansville.

Results of the Records Review for Above-Ground Resources:

With regard to above-ground resources, an INDOT Cultural Resources historian who meets the Secretary of the Interior's Professional Qualification Standards as per 36 CFR Part 61 performed a desktop review, checking the Indiana Register of Historic Sites and Structures (State Register) and National Register of Historic Places (National Register) lists for Ripley County. No listed resources are located within 0.25 mile of the project area, a distance that serves as an adequate area of potential effects.

The Indiana Historic Sites and Structures Inventory (IHSSI) and National Register information for Ripley County is available in the Indiana State Historic Architectural and Archaeological Research Database (SHAARD) and the Indiana Historic Buildings, Bridges, and Cemeteries Map (IHBBCM). The *Ripley County Interim Report* (1986; Brown Township) of the Indiana Historic Sites and Structures Inventory (IHSSI) was also consulted.

According to the IHSSI rating system, generally properties rated "contributing" do not possess the level of historical or architectural significance necessary to be considered individually National Register-eligible, although they would contribute to a historic district. If they retain material integrity, properties rated "notable" might possess the necessary level of significance after further research. Properties rated "outstanding" usually possess the necessary level of significance to be considered National Register eligible if they retain material integrity.

An INDOT-CRO historian reviewed the SHAARD online map and checked it against the interim report hard-copy maps. Two (2) resources rated higher than "contributing" are located within 0.25 mile of the project area.

- IHSSI# 137-140-50006, Paul House, 5859 SR 62,1840, Federal, "Notable"
- IHSSI# 137-140-50005, Akers Farm, 7027 S. Friendship Rd., c. 1850, Greek Revival, "Notable"

The INDOT-CRO historian reviewed structures adjacent to the project area utilizing online aerial, streetview photography, and the Ripley County GIS website. The project area is located on a two (2)-lane highway in a rural small-town setting; the adjacent building stock primarily ranges from early to late-twentieth century residential and commercial buildings. The above-listed resources, with survey ratings higher than "contributing," are within 0.25 mile of the project area. The Paul House (IHSSI# 137-140-50006) is located approximately 0.15 mile southeast and the Akers Farm (IHSSI# 137-140-50005) is located approximately 0.22 mile east of the project area. The area is heavily wooded and road alignment in is curved. The above noted resources are outside the viewshed of the project area. Due to the distance from the project area, the alignment of the road, and vegetation in the area, the resources are not considered adjacent.

The most-recent inspection report (S. Hurst; 12/12/2019), referenced via the Bridge Inspection Application System (BIAS), was consulted to review the bridge. The subject structure (Bridge No. 062-69-05860A /NBI No. 22530) carries SR 62 over Laughery Creek and is a 3-span pre-stressed concrete box beam bridge constructed in 1969 and reconstructed in 1982. During the survey of bridges for the

Last revised 9-23-08 Page 2 of 4

Indiana Historic Bridge Inventory, structures built after 1965 were not included in data-gathering; therefore, since the bridge was reconstructed in 1982, it was not evaluated as part of the inventory.

The Program Comment Issued for Streamlining Section 106 Review for Actions Affecting Post-1945 Concrete and Steel Bridges went into effect in 2012 and exempts common concrete and/or steel bridges and culverts built after 1945 from requirements under Section 106 of the National Historic Preservation Act. The *Program Comment* applies for Bridge # 062-69-05860A because it has not been previously listed in or determined eligible for listing in the National Register of Historic Places and it is not located in or adjacent to a historic district (Section IV.A of the *Program Comment*). As an example of a prestressed concrete box beam bridge structure, the bridge is also not one of the types exempted from the Program Comment (arch bridges, truss bridges, bridges with movable spans, suspension bridges, cablestayed bridges, or covered bridges [Section IV.B]). Additionally, this bridge has not been identified as having exceptional significance for association with a person or event, being a very early or particularly important example of its type in the state or the nation, having distinctive engineering or architectural features that depart from standard designs, or displaying other elements that were engineered to respond to a unique environmental context (Section IV.C). This bridge also has not been identified as having some exceptional quality. Based on consultation between FHWA, INDOT, SHPO and interested parties, no bridges with exceptional significance were identified in Indiana (Section IV.C). Because the above criteria from the *Program Comment* have been met, no individual consideration under Section 106 is required for Bridge # 062-69-05860A.

Based on the available information, as summarized above, no above-ground concerns exist.

Archaeology Report Author/Date:

Christopher Jackson/June 24, 2020

Summary of Archaeology Investigation Results:

An archaeological records check and Phase Ia reconnaissance survey were conducted by Green 3 (Jackson 2020). The records check found that the western end of the project area had been previously examined for archaeological resources (Kelley 2018), but that that no archaeological sites have been previously recorded within or adjacent to the current survey area. A 2.4-acre survey area was examined through the excavation of 11 shovel probes and visual inspection of disturbed areas. Potions of the survey area were found to be severely eroded or disturbed during shovel probing, and no cultural materials were present in any of the shovel probes. One archaeological site, consisting of two sections of dry-laid cut limestone wall (one section mostly collapsed), was newly recorded as a result of the survey. This site was determined to be ineligible for the National Register of Historic Places and no further work was recommended. The report was reviewed by INDOT Cultural Resources personnel who meet the Secretary of the Interior's Professional Qualification Standards as per 36 CFR Part 61. It is our opinion that the report is acceptable, and we concur with the evaluations and recommendations made by Green 3 (Jackson 2020). Therefore, there are no archaeological concerns.

Does the project appear to fall under the Minor Projects PA	∆? yes ⊠	no 📙
If yes, please specify category and number (applicable cond	itions are highlighted):	

- **A-9**. Installation, repair, or replacement of erosion control measures along roadways, waterways and bridge piers within previously disturbed soils.
- **B-12**. Replacement, widening, or raising the elevation of the superstructure on existing bridges, and bridge replacement projects (when both the superstructure and substructure are removed), under the following conditions [BOTH Condition A, which pertains to Archaeological Resources, and Condition B, which pertains to Above-Ground Resources, must be satisfied]:

Last revised 9-23-08 Page 3 of 4

Condition A (Archaeological Resources)

One of the two conditions listed below must be met (EITHER Condition i or Condition ii must be satisfied):

- i. Work occurs in previously disturbed soils; OR
- ii. Work occurs in undisturbed soils and an archaeological investigation conducted by the applicant and reviewed by INDOT Cultural Resources Office determines that no National Register-listed or potentially National Register-eligible archaeological resources are present within the project area. If the archaeological investigation locates National Register-listed or potentially National Register-eligible archaeological resources, then full Section 106 review will be required. Copies of any archaeological reports prepared for the project will be provided to the DHPA and any archaeological site form information will be entered directly into the SHAARD by the applicant. The archaeological reports will also be available for viewing (by Tribes only) on INSCOPE.

Condition B (Above-Ground Resources)

The conditions listed below must be met (BOTH Condition i and Condition ii must be satisfied)

- i. Work does not occur adjacent to or within a National Register-listed or National Registereligible district or individual above-ground resource; *AND*
- ii. With regard to the subject bridge, at least one of the conditions listed below is satisfied (AT LEAST one of the conditions a, b or c, must be fulfilled):
 - a. The latest Historic Bridge Inventory identified the bridge as non-historic (see https://www.in.gov/indot/2531.htm);
 - b. The bridge was built after 1945, and is a common type as defined in Section V. of the *Program Comment Issued for Streamlining Section 106 Review for Actions Affecting Post-1945 Concrete and Steel Bridges* issued by the Advisory Council on Historic Preservation on November 2, 2012 for so long as that Program Comment remains in effect AND the considerations listed in Section IV of the Program Comment do not apply;
 - c. The bridge is part of the Interstate system and was determined not eligible for the National Register under the Section 106 Exemption Regarding Effects to the Interstate Highway System adopted by the Advisory Council on Historic Preservation on March 10, 2005, for so long as that Exemption remains in effect.

If no, please explain:

Additional comments: If any archaeological artifacts or human remains are uncovered during construction, demolition, or earthmoving activities, construction in the immediate area of the find will be stopped and the INDOT Cultural Resources Office and the Division of Historic Preservation and Archaeology will be notified immediately.

INDOT Cultural Resources staff reviewer(s): Clint Kelly and Matt Coon

***Be sure to attach this form to the National Environmental Policy Act documentation for this project. Also, the NEPA documentation shall reference and include the description of the specific stipulation in the PA that qualifies the project as exempt from further Section 106 review.

Last revised 9-23-08 Page 4 of 4