



March 29, 2023

Laura Hilden
Director of Environmental Services
Indiana Department of Transportation
100 N. Senate Ave. IGCN 758-ES
Indianapolis, IN 46204

Re: Finding of No Significant Impact (FONSI) Request Packet

Hively Avenue Overpass, Elkhart County, Indiana Des. No. 1801933

Dear Ms. Hilden,

Pursuant to 40 CFR, Part 1500.4(q) and paragraph 5 of the Department of Transportation (DOT) Order 5610.1C implementing the National Environmental Policy Act (NEPA) of 1969, Michael Baker International, Inc. (Michael Baker) is requesting review of the enclosed Finding of No Significant Impact (FONSI) request packet for the above referenced project. This information packet includes the following documentation:

- Attachment A Approved Environmental Assessment (Text Only)
   as released for public involvement
- Attachment B Public Hearing Documentation
- Attachment C Resource Agency Correspondence
- Attachment D EJ Burdens & Benefits Analysis (minor updates)
- Attachment E Project Modifications
- Attachment F Phase II ESA Report
- Attachment G Water Wells Location Exhibits
- Attachment H Vibration Susceptibility Memorandum
- Attachment I Project Commitments

## **Public Involvement**

The approved Environmental Assessment (EA) was released for public involvement by the Federal Highway Administration (FHWA) on June 28, 2022 (Attachment A). The public comment period was from June 30, 2022 to July 31, 2022. During the public comment period, a formal public hearing was held.

A legal notice appeared in two local newspapers, the *Goshen News* on June 30, 2022 and July 7, 2022 and the *Elkhart Truth* on June 30, 2022 and July 7, 2022 (Attachment B2-B11). Due to the scope of the project, the legal notice indicated that a public hearing will be held in lieu of offering the opportunity to request a public hearing. The EA document and preliminary plans were placed at three repositories and available for mailing upon request, for viewing prior and after the hearing for public review and comment. The repository locations included the Zion Missionary Church, City of Elkhart Street Department, and the City of Elkhart's website.







A public hearing was held on July 14, 2022 at Zion Missionary Church and approximately 82 people attended. Members of the public who were in attendance were provided a welcome packet with project information and various displays with project information were available for viewing (these displays were also shown in the presentation). The presentation at the public hearing included information about the scope of the project, the anticipated schedule, and information for how the public could submit a formal comment to be included in the environmental document (Attachment B30). The established deadline for public comments was two weeks after the public hearing on July 31, 2022. A transcript of the public hearing is located in Attachment B68.

Twelve (12) public hearing comments, eight (8) verbal and four (4) written, were received prior to the deadline. One comment was made by the Fourth District City Councilman in the City of Elkhart stating he felt positive toward the project and would like to see it go forward and another comment stated general support of the project (Attachment B86).

Comments were received about truck traffic and the truck route (Attachment B86-B99). Hively Avenue, Main Street, and Sterling/Hammond Avenue are currently identified as a local truck routes. The project will add Warren Street to the truck route to allow connection from the realigned Hively Avenue to Sterling/Hammond Avenue. The current official truck route for the City of Elkhart is available on the City's website located here: City of Elkhart Posted Truck Routes - City of Elkhart (elkhartindiana.org).

A comment was received about the signalization at Warren Street, the potential of a roundabout, and controlling traffic (Attachment B96). The project team has not proposed a roundabout at the Warren Street location or any of the other intersections associated with the project. The City of Elkhart will monitor and adjust the new traffic signal to ensure queuing at the intersection is efficient for both the traveling public and the neighborhood. This has been added as a firm commitment.

A comment was received about the turn radius for trucks and trailers at Warren, Sterling, and Yuma (Attachment B91). The turn radius will be evaluated at Warren, Sterling, and Yuma to ensure 105 feet trucks are accommodated. This has been added as a firm commitment.

A comment was received on how much the Norfolk Southern Railway will be contributing to the Hively Avenue Overpass Project (Attachment B94 and B99). The railroad, in this case, Norfolk Southern, is required by law (federal and state) to contribute financially to the project. IC 8-6-3 Chapter 3: Division of Costs of Improvements to Railroad Grade Separations Sec. 1. (a) (IC 8-6-3-1) provides the statutory requirements. Whenever the separation of grades at the intersection of a railroad or railroads (as defined in IC 8-3-1-2) and a public street or highway is constructed, the railroad or railroads shall pay five (5) percent of the cost of the grade separation as provided in this chapter. The project team is working with Norfolk Southern to determine the final railroad cost contribution based on the approved design plans. Reference the project funding section for funding details.

A comment was received stating concern about vibration from heavy earth equipment that could potentially affect a home's foundation during construction (Attachment B93). There will be temporary increases in vibration during construction associated with equipment and activities related to building demolitions and site clearance, earth moving activities including grading and soil tamping, pile driving for bridge and structure foundations, and general roadway, drainage, sidewalk, and multiple use path construction and reconstruction that requires compaction and pavement rolling. The project will include







upgraded utilities, but prolonged disruption of utilities and Wi-Fi signals is not anticipated. A Vibration Susceptibly Memorandum was prepared for the project and provided recommendations. Reference Vibration Susceptibility section for details.

Comments were received about why there was not an option of putting an exit on the US 20 Bypass (Attachment B91, B95, B97). The project is a City of Elkhart project with the focus on local streets. The purpose is to improve mobility and safety while maintaining access and connectivity for all modes of transportation on local streets. Using US 20 as the grade separation would not achieve the goals of the project and does not meet the purpose and need. In addition, an interchange would have significant impacts. Therefore US 20 was not reviewed or evaluated as part of this project.

All public hearing comments and responses can be found in Attachment B85-B100.

# Resource Agency Correspondence

On August 16, 2022, resource agencies were contacted regarding the availability of the EA for comment (Attachment C). The Indiana Department of Environmental Management (IDEM) responded on August 30, 2022 stating that the project is not located within a Wellhead Protection Area; however, the project is located within 40 feet of a Wellhead Protection Area (Attachment C4). The response also stated that the project is not located within a Source Water Assessment Area. IDEM provided the City of Elkhart Public Works and Utilities contact information. The City of Elkhart Public Works and Utilities was contacted during the early coordination of the project and no comment was received. The City of Elkhart has been involved throughout the project and included in decision making process.

The Indiana Department of Natural Resources (IDNR) responded on September 14, 2022 (Attachment C7). The IDNR letter was similar to the early coordination letter response dated June 19, 2019 included in the EA. The September 14, 2022 response stated "the proposal may require the formal approval of our agency pursuant to the Flood Control Act (IC 14-28-1) for any proposal to construct, excavate, or fill in or on the floodway of a stream or other flowing waterbody which has a drainage area greater than one square mile, unless it qualifies for a bridge exemption (see enclosure) or qualifies under the INDOT and IDNR Memorandum of Understanding (MOU) for Maintenance Activity Exemption, dated March 1997. Please include a copy of this letter with the permit application, if required."

Due to the presence or potential presence of wetland habitat near the project site, IDNR recommends contacting and coordinating with the IDEM 401 program and the US Army Corps of Engineers (USACE) 404 program. Impacts to wetland habitat should be mitigated at the appropriate ratio according to the 1991 INDOT/IDNR/USFWS MOU. There are no water resources within the project area therefore, no impacts and no water resource permits are anticipated.

The Environmental Protection Agency (EPA) originally responded to early coordination on May 23, 2019 requesting additional project information related to the Sole Source Aquifer (SSA) Protection Program review and SSA MOU (July 27, 2021) for Indiana transportation projects located within the St. Joseph SSA. Continued coordination was conducted throughout the project with EPA and is included in the EA. The EPA requested review of the Phase II Environmental Site Assessment (ESA) Report once complete which was included in the firm environmental commitments of the project. INDOT Site Assessment and Management (SAM) concurred with the Phase II ESA Report on November 10, 2022 and it was then provided to the EPA. Reference Phase II ESA Section for a summary of the Phase II ESA Report. EPA







responded on November 23, 2022 with recommendations to be included in the FONSI and project commitments (Attachment C10).

Based on coordination, the EPA understands that 50-85-foot pile foundations are anticipated for the project. EPA suggests "that during the course of the work, appropriate safeguards and BMPs are in place to ensure that local ground water supplies and neighboring drinking water wells are not endangered. Again, such precautions should include notifying general contractors that the site is sensitive, using green-infrastructure practices where possible to reduce potential impacts of stormwater run-off, securing adequate precautions for fueling/servicing large equipment, and developing contingency plans to handle the release of any hazardous materials." Water wells from the IDNR Water Well Viewer(arcgis.com) as of 10/05/2022 will be identified on the project plans (Attachment G). However, it will be the contractor's responsibility to perform field checks to identify any known/unknown water well locations within the project boundary so that trucks/equipment don't damage the wells and so that contractors are aware of the potential conduits for contamination to the aquifer. The purpose is also to inspect wells both inside of and near the project boundary (within 0.25 miles) before, during, and after demolition to be sure that no unintended disturbance was caused.

The completed EPA review stated, "EPA Region 5 has completed review of the Phase II ESA and public comment period notes." EPA concluded "EPA determines that this project is not likely to contaminate the St. Joseph SSA" (Attachment C10). Therefore, no impacts are anticipated, and EPA recommendations are included in the project commitments. Reference Sole Source Aquifer section for more details.

# EJ Burdens & Benefits Analysis

The Environmental Justice (EJ) Burdens and Benefits Analysis was updated for the project with the latest graphics that were shown at the public hearing (Attachment D). The analysis remains the same that concluded the Preferred Alternative has disproportionately high and adverse effects, in the form of displacements and relocations, but the Preferred Alternative has the least adverse effect and overall project impacts while providing the most benefit. All the build alternatives developed and considered have similar displacement impacts. The Preferred Alternative also allows Hively Avenue to remain open for the majority of the construction duration which avoids and minimizes travel impacts, delays, and stress on adjacent business, and allows for vehicular mobility during construction; this is not the case with other build alternatives considered. The No Build Alternative would leave the Study Area in its current condition continuing an existing burden to EJ populations due to the lack of connectivity of existing facilities and an unsafe crossing for pedestrians and bicyclists with the railroad. The No Build provides no net benefit to the community as a whole or EJ populations.

The Preferred Alternative provides mitigation measures including the creation of dedicated green spaces (including a new pocket park), enhanced fully ADA compliant sidewalk including non-impacted sidewalk, wider sidewalk accommodations near Monger Elementary School, parking lot reconfiguration and improved access to El Rosal supermarket (minority business), improved ADA compliant flag bus stop, and improved connectivity to the MapleHeart Trail.

The Preferred Alternative also provides off-set benefits including improved EMS access and response times, improved safety for all modes of transportation including vehicles, pedestrians, bicyclists, and those with disabilities, improved micro air quality within the vicinity (reduced idling associated with traffic), improved community connectivity and access to resources including the Elkhart Environmental Center,







Monger Elementary, local businesses, green space and MapleHeart Trail, improved aesthetics, improved public health, and improved commercial vehicle access and reliability.

The edits to the document included replacing one old graphic with an updated graphic shown to the public at the public hearing (Attachment D50). There was no material change to the findings and conclusions of the EJ Burdens and Benefits Analysis.

### **Relocation Process**

The acquisition and relocation program for the project will be conducted in accordance with 49 CFR 24 of the Uniform Relocation Assistance and Real Property Acquisition Policies Act of 1970 as amended (Uniform Act). Relocation resources are available to all residents and businesses to be relocated by the project without discrimination. No person displaced by this project will be required to move from a displaced dwelling unless comparable replacement housing is available to that person. This is included as a firm commitment.

In an effort to ensure full and fair participation by all potentially affected individuals in the transportation decision making process, continued coordination with residents and businesses anticipated to be relocated by the project has occurred. Kitchen Table Meetings (KTMs) were conducted with those anticipated to be relocated by the project to explain the relocation process and answer any questions. The KTMs are summarized in the Conceptual Stage Relocation Study (CSRS) which is included in the EA documentation. Federal acquisition and relocation brochures were provided to residents and explained along with the right-of-way process during each KTM. Relocation entitlements were reviewed including, where applicable, how the housing differential payment and mortgage, interest, differential payments are determined. Accommodations have been made and documented to address concerns raised by tenants and homeowners. During the KTMs one homeowner and one business owner had family members present to aid in translation. These family members will likely be present in future meetings; however, if requested a translator will be provided. One Section 8 tenant expressed concern about moving to a safe neighborhood and being able to have as much time as possible to move. A notice of intent to acquire will be provided to this tenant so they may use their relocation benefits as soon as possible. Four out of six tenants expressed interest in becoming homeowners. These tenants will receive assistance in using their relocation benefits as a down payment on a home. These are included as firm project commitments.

All land acquisition will be in compliance with Indiana Code Title 32, Article 24 - Eminent Domain. The law requires that the property owner be provided a copy of the appraisal. Providing a copy of the appraisal allows the property owner to see how the offer was determined. A property owner, based on evidence provided, has the right to seek an administrative settlement. The project has an administrative settlement process in place that requires the acceptance by the LPA and State. If a resolution cannot be reached by the parties, the eminent domain process is followed. The INDOT Administrative Settlement process will be followed, and the Condemnation process will be followed if a mutual agreement cannot be met. Through the Administrative Settlement and Condemnation process, an owner may receive more than fair market value. When comparable replacement housing cannot be obtained based on fair market value, "Housing of Last Resort" provisions will be utilized by INDOT to secure a replacement dwelling that is decent, safe, and sanitary. Housing of last resort provisions are in place to provide additional and alternative assistance when comparable replacement dwellings are not identified and available within the monetary limits of property owners or tenants. These are included as firm project commitments.







In addition, the FHWA Temporary Waiver for using an alternate methodology for calculating a replacement housing payment (RHP) eligibility will be implemented for the project. The alternate RHP eligibility calculation procedure allows an upward adjustment to the asking price of the selected comparable replacement dwelling, to an amount which has been determined and documented to be the probable price for which the comparable dwelling will sell. This is included as a firm project commitment.

# **Project Modifications**

Subsequent to the release of the EA for public involvement, changes were made to the maintenance of traffic (MOT) and the funding and schedule were updated for the project. The MOT was originally proposed to be conducted in three phases but was changed to four phases. The updated MOT is identified below and was presented at the public hearing during the presentation (Attachment B47-B49). The MOT plan sheets are shown in Attachment E1-E6. The funding and schedule edits are also listed below.

#### MOT

The MOT plan for the project will be split into four phases, Phase 1, Phase 2A & 2B, Phase 3A & 3B and Phase 4. Phase 1 will install proposed stormwater and waterline crossings across Hively Avenue, Eddy Street, Lowell Avenue and Warren Avenue. Phase 2A will keep Hively Avenue open as construction begins south of Hively Avenue. Major work to be completed during this phase includes reconstruction of Warren Street from Hively Avenue down to Hammond Avenue and the sidewalk along the west side of Hammond Avenue from just north of Yuma Avenue to Hively Avenue. Closures will be required on intersecting side streets including Roosevelt Avenue, Homer Avenue, Hammond Avenue, and Warren Street. During this time a detour route will be provided utilizing SR 33 and CR 45 for the Hammond Avenue closure. Phase 2B will be the same MOT as Phase 2A with the exception that Hammond Avenue will be realigned and reconstructed. Pedestrian traffic will be maintained on the sidewalk along the west side of Hammond Avenue during this phase. Phase 3A will require temporary closures on Roosevelt Avenue, Homer Avenue, Lowell Avenue, and sections of Hively Avenue. During this phase of construction of the main approach roadway and MSE walls will be constructed along the new Hively Avenue alignment. Due to settlement concerns this portion of construction will require 6 months post construction to allow for natural settlement. A detour for Hively will use the newly constructed Warren Street going south to connect to Hammond Avenue north to the original Hively Avenue. Phase 3B will be a shorter-term construction phase which ties the new Hively alignment into the existing. This will include the reconstruction of intersections at Monger and Hively, Roosevelt and Hively, Warren and Hively, and Hazel Street and Hively. Additional work will include the re-alignment to connect Lowell Avenue and Eddy Street directly to Sterling Avenue as well as modifications to the east half of Main Street. A posted detour route will be provided during this phase which incorporates the use of Pleasant Plain Avenue, Mishawaka Rd, and County Road 13. Phase 4 will construct the new Roosevelt Avenue connection to Main Street, modifications to the west half of Main Street, and final modifications to Morton Avenue, Garden Blvd., and Sterling/Hammond Avenue.

#### **Project Funding**

The total project cost is currently estimated at approximately 34 million. It is anticipated that the Norfolk Southern Railway will contribute approximately 5% of the total construction cost. The total construction cost for the project is approximately 20 million. Therefore, it is anticipated that the Norfolk Southern Railway will contribute a total of 1 million to the project and this money will be taken off the local contribution.







## **Project Schedule**

The letting for the project was originally set for July 2023. The project letting is now April 2024.

# Phase II ESA Report

Michael Baker prepared a Phase II ESA Report and INDOT SAM concurred with the report on November 10, 2022 (Attachment F). The Phase II ESA Report provided conclusions and recommendations based upon applicable INDOT SAM guidance, IDEM Remediation Closure Guides (RCGs), RCRA waste (TCPL) and background arsenic (Attachment F21). The Phase II ESA was conducted at 13 potential hazardous waste sites through 19 soil boring (SB) locations (Attachment F22).

Most of the Phase II sample results were non-detect or less than applicable IDEM RCGs except for four (4) borings where sample results were greater than IDEM RCGs and did not meet IDEM Uncontaminated Soil Policy standards located at the following sites:

## IN MI Power Co. & Norfolk Southern Railroad, Site 23

Located east of South Main Street. This site included one sample with reported historic coal, foundry, or railroad operations were observed to have residual coal fines and/or slag fill and corresponding arsenic results greater than IDEM RCGs and local shallow soils (SB 23-1).

#### New commercial building (former salvage yards), Site 51

Located at 2729 Hammond Avenue. This site included samples with 0-4 feet below ground surface (ft. bgs) one volatile organic compound (VOC) (benzene; SB 51-2, sample S-2) and both borings reported historic coal, foundry, or railroad operations were observed to have residual coal fines and/or slag fill and corresponding arsenic results greater than IDEM RCGs and local shallow soils (SB 51-1, 51-2).

#### Advance Auto (former S&R Brass Foundries), Site 65

Located at 2676 South Main Street. This site included samples with one semi-volatile organic compounds (SVOCs) (naphthalene; SB 65-1, sample S-1) and reported historic coal, foundry, or railroad operations were observed to have residual coal fines and/or slag fill and corresponding arsenic results greater than IDEM RCGs and local shallow soils (SB 65-1).

In accordance with the IDEM Uncontaminated Soil Policy, no reuse of excavated material and appropriate handling, removal, and disposal at approved non-hazardous waste landfill (or treatment facility) is required for excavated material of shallow soils (0-4 ft. bgs) at Phase II sites 23, 51, and 65 (SB 23-1, 51-1, 51-2, and 65-1), and subsurface soils (>4 ft. bgs) at site 51 (SB 51-2) (Attachment F24, Figure 4-1). Any associated storm/groundwater or dewatering at Phase II sites 23, 51, and 65 should be implemented as shown on project plans and provisions. These are included as firm commitments of the project.

# Sole Source Aquifer

As part of Resource Agency Correspondence (Attachment C10), project public comment period notes, project descriptions, geologic, hydrologic, and geotechnical conditions, incorporated design elements, and Phase II ESA report were provided to the EPA Region 5 Groundwater & Drinking Water Branch. The completed SSA Review was received on November 23, 2022 stated, "Based on the project proponent's response to questions, EPA's review of the materials provided, and understanding that the review points highlighted in the response are or will be incorporated into the project plans, EPA determines that this project is not likely to contaminate the St. Joseph SSA". The EPA highlights were grouped by activity below







and incorporated as new firm project commitments in this FONSI that were not originally identified in the EA (Attachment I).

## Communication

- "Contractors and engineers should be made aware that the area where work is to be performed overlies a federally recognized Sole Source Aquifer", "... INDOT Geotechnical Services Division be made aware of the Sole Source Aquifer Status of the area before approval of the pile construction plans/methods", and "pile installation should be designed to limit potential for introduction (during installation) or migration (via preferential pathway if not adequately sealed around the piles) of any contaminants"
- "Provide any relevant public inquiry regarding the environmental or aquifer impacts of this
  project; note that review of additional Citizen Concerns would not necessarily "re-open" our SSA
  review unless additional project information is presented which significantly changes our
  understanding of the project on which our recommendations/review were based"

## **Encountering Wells / Storm Water Management**

- "Any wells in close proximity to the project will be either properly abandoned or protected to avoid disturbance or contamination", "... physically locate wells within the project boundary so that trucks/equipment don't damage the wells and so that contractors are aware of the potential conduits for contamination to the aquifer" and "... inspect wells both inside of and near the project boundary (within 0.25 miles) before, during, and after demolition to be sure that no unintended disturbance was caused."
- "It is important to incorporate the routine inspection of storm water management systems" and "Town officials and long-term maintenance contractors and engineers should be made aware that conservative salting practice recommendations were a part of the projects SSA Review process."

# **Material Handling**

- "(wetland) areas should be avoided when staging for construction and should not be used for the temporary storage of any chemicals or fuels during the construction period" and "The contractor must avoid placing fueling, staging and wash-out areas within the eastern residential area whenever possible."
- "... adherence to Material Handling and Spill Prevention Control, SPCC Plan under IDEM's Rule 5
  Permit, and BMPs including secondary containment and routine inspections will be required" and
  "Demolition and/or construction waste is to be removed from the site in compliance with relevant
  federal, state, and local law (i.e. legal disposal)."

#### **Excavation / Hazardous Sites**

- "Any excavation requiring to be filled is to be done so with clean fill per all applicable local and state requirements" and that "... contingency plans should be in place so that the project engineer and all relevant officials are made aware that contact with groundwater was made and take the proper dewatering steps that may be needed."
- "Contractors working on excavation should be made aware of the location of all hazardous material sites incase foul odors or oil sheens are encountered during construction" and that "... any excavation taking place in these (*Phase II 23-1, 51-1, 51-2, and 65-1*) areas will have the soil removed and properly disposed of and the soil will be replaced with clean fill material."







"Contingency plans should be created to handle such situations should they be encountered" to
"... prevent creating new preferential pathways down to the aquifer, particularly where probable
or known soil/groundwater contamination exists."

# Vibration Susceptibility

Concern about residential property damage resulting from vibration was received during the public hearing for the Environmental Assessment (EA). Based on the nature of the comment received, the context of the project study area, and the length and type of construction activities, the project study team assessed potential vibration susceptibility (Attachment H). Best professional judgement was used to identify the extent of vibration caused by the various construction activities. The project team considered other DOT practices including Florida and Minnesota, as well as geotechnical information, and overall construction activities. The construction activities causing most of the vibration are associated with driving the bridge piles into the ground at each end of the bridge and in three pier locations in the center of the bridge. It is estimated that vibration could be felt up to 200 feet from each pile location (Attachment H7). The other construction activity causing vibration is the use of vibration rollers to compact the soil for the new roadway, embankments, and slope area. It is estimated that vibration could be felt up to 75 feet from the slope areas and roadway pavement edge.

The project study team has initially identified sixty (60) residential and/or community-related properties immediately adjacent to the project's construction activities that may have the potential for vibration susceptibility. These sixty residential properties are identified in Table 2 of the Vibration Susceptibility Memorandum (Attachment H8). Heavy commercial and industrial properties were not recommended for vibration susceptibility consideration due to their long-standing proximity to the railroad, construction, and site related activities. The team also assessed potential vibration monitoring locations and recommends the following four (4) locations:

- Monger Avenue Area
- Roosevelt Avenue Area
- Dover Street Area
- Homer Avenue Area

Under the auspice of community impact, the memo recommends that the construction contractor develop and implement a Vibration Monitoring and Control Plan (VMCP). The VMCP should include anticipated vibration-producing activities, potentially impacted receptors and establishing vibration limits as a proactive means to mitigate vibration damage claims. Residential and community-related properties that have the potential for vibration susceptibility, as identified in the VMCP, should be inspected prior to and after construction and monitored during construction. The pre-construction survey should document the condition of the structure and all existing cracks to determine whether any new cracks appeared during construction. With active monitoring of vibration on the construction site the work can be ceased until the excessive vibration is mitigated by the contractor using different construction techniques. This has been added as a firm project commitment.

#### **Project Commitments**

There are 26 commitments listed as firm commitments and 7 included for further consideration in the EA that was released for public involvement. Eight additional commitments were added based on the CSRS recommendations and relocation process. An additional firm commitment was added based on







coordination with Monger Elementary School. Based on public hearing comments, four firm commitments have been added: one about the new traffic signal/queuing, one about turn radius evaluations, and two about vibration susceptibility. Based on the Phase II ESA Report and EPA coordination 20 additional firm commitments have also been included. The new commitments include the following:

- The acquisition and relocation program will be conducted in accordance with 49 CFR 24 of the Uniform Relocation Assistance and Real Property Acquisition Policies Act of 1970 as amended (Uniform Act). Relocation resources are available to all residents and businesses to be relocated by the project without discrimination. No person displaced by this project will be required to move from a displaced dwelling unless comparable replacement housing is available to that person. (INDOT ESD)
- 2. FHWA's Temporary Waiver for Alternate Replacement Housing Payment (RHP) procedures will be implemented for this project. (INDOT ESD)
- 3. All offers will be made in compliance with Indiana Code Title 32, Article 24 Eminent Domain. (INDOT ESD)
- 4. The INDOT Administrative Settlement process will be followed, and the Condemnation process will be followed if a mutual agreement cannot be met. Through the Administrative Settlement and Condemnation process, an owner may receive more than fair market value. (INDOT ESD)
- 5. When comparable replacement housing cannot be obtained based on fair market value, "Housing of Last Resort" provisions will be utilized by INDOT to secure a replacement dwelling that is decent, safe, and sanitary. Housing of last resort provisions are in place to provide additional and alternative assistance when comparable replacement dwellings are not identified and available within the monetary limits of property owners or tenants. (INDOT ESD)
- 6. Percentage Points, Increased Interest Rates, and Closing Cost are provided within the Uniform Act and will be paid in accordance with 49 CFR 24. (INDOT ESD)
- 7. One Section 8 tenant will be issued a notice of intent to acquire so that the tenant may use their relocation benefits as soon as possible. (INDOT ESD)
- 8. Four tenants have expressed interest in becoming homeowners. These tenants will receive assistance in using their relocation benefits as a down payment on a home. (INDOT ESD)
- 9. Pile driving schedules will be coordinated with Monger Elementary School and will be prohibited during state required tests which happen twice a year. (INDOT ESD)
- 10. The City of Elkhart will monitor/adjust the new traffic signal to ensure queuing at the intersection is efficient for both the traveling public and the neighborhood. (INDOT ESD)
- 11. The turn radius will be evaluated at Warren, Sterling, and Yuma to ensure 105 feet trucks are accommodated. (INDOT ESD)







- 12. The construction contractor will develop and implement a Vibration Monitoring and Control Plan (VMCP). The VMCP should include anticipated vibration-producing activities, potentially impacted receptors and establish vibration limits as a proactive means to mitigate vibration damage claims. Residential and community-related properties that have the potential for vibration susceptibility, as identified in the VMCP, should be inspected prior to and after construction and monitored during construction. The pre-construction survey should document the condition of the structure and all existing cracks to determine whether any new cracks appeared during construction. With active monitoring of vibration on the construction site the work can be ceased until the excessive vibration is mitigated by the contractor using different construction techniques. (INDOT ESD)
- 13. Risk to foundation damage should be minimized. Contractors should choose staging areas based on what is identified in the VMCP. (INDOT ESD)
- 14. In accordance with the IDEM Uncontaminated Soil Policy, no reuse of excavated material and appropriate handling, removal, and disposal at approved non-hazardous waste landfill (or treatment facility) is required for excavated material of shallow soils (0-4 ft. bgs) at Phase II sites 23, 51, and 65 (SB 23-1, 51-1, 51-2, and 65-1), and subsurface soils (>4 ft. bgs) at site 51 (SB 51-2) (Phase II Figure 4-1). (INDOT SAM)
- 15. Any associated storm/groundwater or dewatering at Phase II sites 23, 51, and 65 should be implemented as shown on project plans and provisions. (EPA)
- 16. Contractors working on excavation should be made aware of the location of all hazardous material sites incase foul odors or oil sheens are encountered during construction. Contingency plans should be created to handle such situations should they be encountered. (EPA)
- 17. Any excavation taking place at Phase II sites 23, 51, and 65 (SB 23-1, 51-1, 51-2, and 65-1) areas will have the soil removed and properly disposed of and the soil will be replaced with clean fill material. (EPA)
- 18. Any excavation requiring to be filled is to be done so with clean fill per all applicable local and state requirements. This is especially true for areas identified to have contamination present (i.e. Arsenic). (EPA)
- 19. Contractors and engineers should be made aware that the area where work is to be performed overlies a federally recognized Sole Source Aquifer. Pile installation should be designed to limit potential for introduction (during installation) or migration (via preferential pathway if not adequately sealed around the piles) of any contaminants. (EPA)
- Prevent creating new preferential pathways down to the aquifer, particularly where probable or known soil/groundwater contamination exists. (EPA)
- 21. Provide any relevant public inquiry regarding the environmental or aquifer impacts of this project to the EPA; note that review of additional Citizen Concerns would not necessarily "re-open" SSA review unless additional project information is presented which significantly changes EPA's understanding of the project on which our recommendations/review were based. (EPA)







- 22. Contingency plans should be in place so that the project engineer and all relevant officials are made aware if contact with groundwater is made and take the proper dewatering steps that may be needed. Precautions should be taken when dewatering is conducted (e.g. to control any contaminants in the storm/groundwater prior to discharge). (EPA)
- 23. Pile installation should be designed to limit potential for introduction (during installation) or migration (via preferential pathway if not adequately sealed around the piles) of any contaminants. (EPA)
- 24. INDOT Geotechnical Services Division should be made aware of the Sole Source Aquifer Status of the area before approval of the pile construction plans/methods. (EPA)
- 25. It is important to incorporate the routine inspection of storm water management systems. (EPA)
- 26. Although this is not in a Well Head Protection of Source Water Protection Area, there are Private Wells present per this site (<u>Water Well Viewer (arcgis.com</u>). Water wells from Water Well Viewer as of 10/05/2022 will be identified on the project plans. However, it will be the contractor's responsibility to perform field checks to identify any known/unknown water well locations within the project boundary so that trucks/equipment don't damage the wells and so that contractors are aware of the potential conduits for contamination to the aquifer. The purpose is also to inspect wells both inside of and near the project boundary (within 0.25 miles) before, during, and after demolition to be sure that no unintended disturbance was caused. (EPA)
- 27. Any wells in close proximity to the project will be either properly abandoned or protected to avoid disturbance or contamination. It is anticipated that three to six wells will be abandoned, based on the current proposed relocations. The exact number will be determined during the right-of-way acquisition phase of the project. (EPA)
- 28. Wetland areas should be avoided when staging for construction and should not be used for the temporary storage of any chemicals or fuels during the construction period. (EPA)
- 29. The contractor must avoid placing fueling, staging and wash-out areas within the eastern residential area whenever possible. (EPA)
- Town officials and long-term maintenance contractors and engineers (City of Elkhart) should be made aware that conservative salting practice recommendations were a part of the projects SSA Review process. (EPA)
- 31. Demolition and/or construction waste is to be removed from the site in compliance with relevant federal, state, and local law (i.e. legal disposal). (EPA)
- 32. Adherence to the Material Handling and Spill Prevention Control, SPCC Plan under IDEM's Rule 5 Permit, and BMPs including secondary containment and routine inspections will be required. (EPA)







33. The SSA Review of this project is based on the given scope of work. Should amendments to scope of work be made that change the interpretation and recommendations made in the SSA review, please bring this to EPA's attention so that the review can be amended as needed. (EPA)

The project now includes a total of 59 firm commitments and 7 for further consideration. All commitments are identified in Attachment I.

Upon the satisfactory completion of your review of the FONSI request information packet, we would request that you forward the attached information to the FHWA with the request that they prepare the necessary FONSI for this project in order to complete the NEPA process. Please contact me at (312) 575-3902 or Laura.Jack@mbakerintl.com if there are any questions or if additional information is needed.

Sincerely,

Laura Jack

**Environmental Scientist** 



Attachment







# **Attachments**

# **Attachment A: Approved Environmental Assessment (Text Only)**

A-1 Environmental Assessment

# **Attachment B: Public Hearing Documentation**

B-3	Legal Notice
B-8	Goshen News Affidavit
B-12	Elkhart Truth Affidavit
B-17	Public Hearing Postcard
B-19	Public Hearing Flier
B-21	Public Hearing In-Person Meeting Materials
B-35	Public Hearing Presentation
B-58	Public Hearing Sign-in Sheets
B-68	Public Hearing Transcript
B-85	Public Hearing Comment and Responses

# **Attachment C: Resource Agency Correspondence**

C-1	EA Distribution List
C-2	Notification of EA Availability
C-4	IDEM Response
C-7	IDNR Response
C-10	EPA Response

# **Attachment D: EJ Burdens & Benefits Analysis**

D-1 EJ Burdens and Benefits Analysis (minor updates)

# **Attachment E: Project Modifications**

E-1 MOT Phasing Plan Sheets

# **Attachment F: Phase II ESA Report**

F-1 Phase II ESA Report

F-21 Phase II ESA Report Conclusion and

Recommendations







# F-315 INDOT SAM Concurrence Email

# **Attachment G: Water Wells Location Exhibits**

- G-1 Water Well Locations 0.25 mile
- G-2 Water Well Locations Preferred Alternative

# **Attachment H: Vibration Susceptibility Memorandum**

H-1 Vibration Susceptibility Memorandum

# **Attachment I: Project Commitments**

- I-1 Firm Commitments
- I-5 For Consideration





# Attachment A:

Approved Environmental Assessment (Text Only)

# FHWA-Indiana Environmental Document CATEGORICAL EXCLUSION / ENVIRONMENTAL ASSESSMENT FORM GENERAL PROJECT INFORMATION

Road No./County:	East (E.) Hively Avenue/Elkhart County
Designation Number(s):	1801933
Project	Grade separation of E. Hively Avenue (also referred to as Hively Avenue) over the Norfolk Southern Railroad, South (S.) Main Street (also referred to as Main Street), and Hammond Avenue.
Description/Termini:	The west terminus is 0.01 mile west of Burr Oak Avenue that extends approximately 0.57 mile to the east terminus approximately 0.02 west of Clayton Avenue.

	Categorical Exclusion, Level 2 – Required Signatories: INDOT DE and/or INDOT ESD		
	Categorical Exclusion, Level 3 – Required Signatories: INDOT ESD		
	Categorical Exclusion, Level 4 – Required Signatories: INDOT ESD and FHWA		
Х	Environmental Assessment (EA) - Required Signatories: INDOT ESD and FHWA		
	Additional Investigation (AI) – The proposed action included a design change from the original approved environmental document. Required Signatories must include the appropriate environmental approval authority		

Release for Public Involvement	Ant	hony Ross	6/27/2022
	INDOT DE Initials and Date MICHELLE B ALLEN FHWA Signature	INFOT ESD Initials Digitally signed by ALLEN Date: 2022.06.28 06	MICHELLE B
Certification of Public Involvement	Jeffrey B. Clanton Consider		
INDOT DE/ESD Reviewer Signature and Date:	Director of Majo	r Projects Delivery	
Name and Organization of CE/EA Preparer:	Laura Jack, Michael Baker International, I	nc.	

Version: April 2021

		Indiana Depa	rtment of Transpor	tation	
County	Elkhart	Route	East Hively Avenue	Des. No.	1801933
		<u> Part I – F</u>	Public Involveme	<u>ent</u>	
•	•	-	ent, providing for early and nent should be commens	• • •	•
	pes the project have a histo No, then: Opportunity for a Public H	•	under the Historic Bridges F	Yes PA*? X	No X
•	earing is required for all his PO, and the ACHP.	storic bridges processe	ed under the Historic Bridge	es Programmatic Ag	reement between INDOT,
meetings, s Notice of 20, 2020	special purpose meetings, Entry letters were mailed t notifying them about the p	newspaper articles, et o potentially affected project and that individ		<i>roject.</i> roject area on April urveying and field a	(i.e. notice of entry), 25, 2019 and again October activities may be seen in the
was publi	the public involvement req shed in the <i>Elkhart Truth</i>	on October 9, 2021 o	offering the public an oppor	rtunity to submit co	Historic Properties Affected" mment pursuant to 36 CFR , 2021. No comments were

# Public Information Plan

A Public Information Plan (PIP) was developed for the project and continues to be updated (Appendix G, page 9). The PIP is designed to educate and engage the public throughout the design and environmental process. The PIP outlines public involvement tools and helps create consistency with public engagement.

received. The text of the public notice and the affidavit of publication appear in Appendix D, page 22 to 23.

There have been three public information meetings and a formal public hearing. Communication tools have been and will continue to be provided through a variety of channels. Based on community context, meeting notification materials have been translated to Spanish to effectively reach as many people as possible in the community. A Spanish translator has been used to provide translation at the public information meetings and one will be provided at the public hearing to accommodate Spanish speakers who attend. The City of Elkhart provides translation services using city staff who are familiar with the community. All project materials are provided on the City of Elkhart's website <a href="https://elkhartindiana.org/government/street-department/hively-overpass/">https://elkhartindiana.org/government/street-department/hively-overpass/</a> and city staff continually interface with the local community regarding project details including impacts, milestones, and schedule. A project email was setup for any public questions or comments throughout the project. Comments are addressed by the project team and a record is kept in a project comment response table (Appendix G, page 108).

#### **Public Information Meetings**

Public notices were posted for the public information meetings (PIMs) via local newspapers the *Goshen News* (Appendix G, page 36 and page 76), the *Elkhart Truth* (Appendix G, page 38 and 77), and the *El Puente* newspaper (Appendix G, page 40 and 79). Postcards were mailed to the project mailing list (Appendix G, page 26) that showed the project termini and at-grade crossing location and provided public meeting information (Appendix G, page 31 and 70). This information was translated to Spanish on the back of the postcard. In addition, team members took fliers, which included information in both English and Spanish, to local businesses around town to distribute information about the PIMs (Appendix G, page 33 and 72).

Information was presented to the public during three (3) PIMs, PIM #1 on October 20, 2020, PIM #2 on October 22, 2020 and PIM #3 on August 31, 2021. PIM #1 was held virtually via a Zoom meeting and PIM #2 and PIM #3 were in-person, open house style events held at the Zion Missionary Church located within the Study Area (Appendix B, page 4).

The PowerPoint presentation from the PIM #1 Zoom meeting was posted to the City of Elkhart website and the presentation was recorded. The recording can be provided upon request. Approximately 55 people attended the Zoom meeting. The in-person open houses included a welcome table with a sign-in sheet, comment forms, and project information sheets. Stations were set-up with exhibits that showed the project location, alternatives, and alternative comparisons. Members of the project team were at each station to talk about the project and answer questions. The City of Elkhart provided a Spanish interpreter during the open house. Approximately 67 people attended the PIM #2 open house. Approximately 80 people attended PIM #3 open house. All public

This is page 2 of 41 Project name: Hively Avenue Overpass Date: November 30, 2022

Version: April 2021

		Indiana Depa	artment of Transpor	tation	
County	Elkhart	Route	East Hively Avenue	Des. No.	1801933
	n materials distributed and on Appendix G, page 9.	presented at the PI	Ms along with sign-in sheet	ts and comment forr	ms can be found in the PIP
north or so are conce movement that withou Area was e PIMs inclu businesses were conce	uth from Hively Avenue, contrated alongside the No is based on firsthand expensit a dedicated or formal truexpanded to include review aded overall concerns register particularly the elementate armed with the timing of activation.	onnecting to Sterling rfolk Southern Rail rience and requeste uck route that trucks of truck movements garding property im ry school and the Eivities, the project so	Avenue and Hammond Averoad. A group of business of that the project study teal is might try to use the local is on Hammond Avenue. Oth pacts, including ingress/eg I Rosal supermarket. Poten shedule and when to expect	enue where industrials owners expressed take another look street network which are public comments and parking contailly impacted propland acquisition to be	
•	ents from the PIMs or ema ed as part of the PIP (Appe		ceived were recorded in an	on-going comment r	esponse for the project and
Developme comment a	et will meet the minimum i ent Public Involvement Pro and/or request a public hea	<i>cedures Manual</i> wh aring. Therefore, a le	ich requires the project spor	nsor to offer the pub local publication con	sportation (INDOT) Project lic an opportunity to submit tingent upon the release of ents are fulfilled.
Discuss pub minimize im	pacts.	community and/or n	atural resource impacts, inc		
At this time	e, there is no substantial pu	blic controversy con	cerning impacts to the comr	munity or to natural r	esources.

This is page 3 of 41 Project name: <u>Hively Avenue Overpass</u> Date: <u>November 30, 2022</u>

Version: April 2021

	Indiana De	epartment of Transp	ortation	
County Elkhart	Rout	te East Hively Avenue	Des. No180193	33
<u>Part II - Ger</u>	<u>ıeral Project Identi</u>	<u>fication, Descript</u>	ion, and Design Info	ormation
Sponsor of the Project:	City of Elkhart	and INDOT	INDOT District:	Fort Wayne
Local Name of the Fac	ility: East Hively Ave	enue		
Funding Source	e (mark all that apply):	Federal X State X	Local X Other*	
*If other is sele	cted, please indentify the fundin	ng source:		
PURPOSE AND NE	ED:			
the goal or objective of the The project is needed and a venue, also referred the Hively Avenue and adjate the Highway-Ra a railroad grade separarailroad crossing meet Southern Railroad crossing meet Southern Railr	the project. The solution to the project. The solution to the project. The solution to the project to address traffic congestion can to as Hively Avenue, per day. It is saing as identified in the 2019 accent streets, along with prohibit accent streets. The guive accent street (3) of those criteria. Its for Grade Separation  Criteria  In average of 75 or more trains and average of 75 or more trains and average of 75 or more trains and average accent accent frequency acceds 2% per year reflected delay exceeds 30 vehicle ours per day  It FHWA warrants for grade sept 15-2019) due to the railroad crecurred when the gate was down A, page 2).  In of gate down time at a nearby I that a gate down time of 3 and be an unacceptable capacen a level-of-service "F". The interpretation of the proposition	traffic problem should NOT be aused by approximately 70-10. These trains inhibit mobility in Engineer's Report (Appenditing pedestrian and bicyclist blished guidelines to determ delines are published in the lovember 2002). The guidelines (1) of those criteria is enough Table 1 summarizes these Hively Avenue per This location has an experience of This location has	00 trains that utilize the railroad for the approximate 6,000 vehic dix M, page 1). This causes mo	tracks at E. Hively cles a day that use otorist backups on e railroad crossing on Traffic Control be used to warrant. The Hively Avenue venue and Norfolk.  Crossing with an average of of 79 mph % per year s of delay per day  ave occurred over as (MACOG) crash empting to back-up  (Appendix A, page e (LOS) "F" at an vehicle delay of 1 S of "D".

Version: April 2021

Hively Avenue Overpass

Date: November 30, 2022

This is page 4 of 41

Project name:

County	Elkhart		Route	East Hi	vely Avenue	Des. N	lo.	1801933	}	_
PROJEC1	T DESCRIPTION	(PREFEF	RRED ALTERN	ATIVE):						
County:	Elkhart		Muni	icipality:	City of Elkhart					
Limits of Pr	roposed Work:	east termi intersecting Roosevelt feet (0.16 Sterling Av feet (0.03	inus approximate g side streets, app Avenue, 53 feet ( mile) on Main S venue, 570 feet (( mile) on Lowell A	ely 0.02 proximate (0.01 mile Street, 92 0.11 mile) Avenue, 1	of Burr Oak Avenumest of Clayton ly 110 feet (0.02 m ) on Morton Avenumete (0.02 mile) of the on Hammond Avenumente (0.22 fee over Street, and 7-	Avenue. The nile) on Monger ue, 328 feet (0.0 on Garden Boulenue, 35 feet (0eet) on Warren	proje Aver 06 mi levar 0.007 Stree	ect limits nue, 269 fe ile) on Ho d, 104 fee mile) on et, 38 fee	also exteet (0.05) mer Aven et (0.02 r Eddy Stre t (0.007 r	tend on mile) on nue, 820 mile) on eet, 178
Total Work	Length:	0.54	Mile(s)		Total Work Area	: 18.9		Acre(s)		
If ye Acc	ceptability?	HWA provid	de a Determinatio	n of Engir	neering and Opera		Yes Dat	te:	No X equest for	

This is page 5 of 41 Project name: <u>Hively Avenue Overpass</u> Date: <u>November 30, 2022</u>

Version: April 2021

County Elkhart Route East Hively Avenue Des. No. 1801933	
--	--

Describe location of project including township, range, city, county, roads, etc. Existing conditions should include current conditions, current deficiencies, roadway description, surrounding features, etc. Preferred alternative should include the scope of work, anticipated impacts, and how the project will meet the Purpose and Need. Logical termini and independent utility also need discussed.

#### Location

The project is located on Hively Avenue at the Norfolk Southern Railroad crossing (AAR/DOT Crossing number 961515P) in Elkhart, Elkhart County, Indiana (Appendix B, page 1). The west terminus is 0.03 mile east of Burr Oak Avenue to approximately 0.54 mile to the east terminus approximately 0.02 mile west of Clayton Avenue. The project limits also extend along intersecting side streets on Monger Avenue, Roosevelt Avenue, Morton Avenue, Homer Avenue, Main Street, Garden Boulevard, Sterling Avenue, Hammond Avenue, Eddy Street, Lowell Avenue, Dover Street, Yuma Avenue, Warren Street, and Hazel Street. The project is in Sections 15 and 16, Township 37 North, Range 5 East as shown on the Elkhart, Indiana 7.5-minute quadrangle map (Appendix B, page 2).

# **Existing Conditions**

Hively Avenue is classified as a Principal Arterial that is a major corridor connecting the west side of Elkhart to the east side of Elkhart. Hively Avenue crosses the Norfolk Southern Railroad crossing east of Main Street and west of Sterling Avenue. Hively Avenue, from Bismark Avenue to Main Street consists of two (2) 11-foot wide asphalt lanes, one (1) 11-foot middle turning lane, and two (2) 5-foot wide bike lanes. There is existing sidewalk and curb on both sides of the roadway in this location. From Main Street to Sterling Avenue, Hively Avenue consists of four (4) 11-foot wide asphalt lanes with curb on both sides of the roadway and a sidewalk with a utility strip on the north side of the roadway. From Sterling Avenue to Hazel Street, Hively Avenue consists of two (2) 15-foot wide asphalt lanes with curb on both sides. For this section, both eastbound and westbound lanes are transitioning from two travel lanes down to one travel lane per direction. Main Street is a Minor Arterial and traffic travels northwest and southeast. Main Street traffic travels north into downtown Elkhart and south turning into US 33, south of US 20, and connects Elkhart to Goshen (Appendix B, page 3). Main Street, south of Hively Avenue, has four (4) 11-foot wide asphalt lanes with a 2-foot 6-inch centerline separation and curb and sidewalk on both sides. Main Street, north of Hively Avenue, consists of four (4) 11-foot asphalt lanes with curb on both sides. The west side of Main Street has a utility strip and sidewalk on both sides of the roadway at this location. Sterling Avenue is classified as a Local Agency Collector with traffic traveling northwest and southeast. Sterling Avenue consists of two (2) 11-foot asphalt travel lanes with 5-foot bike lanes in both directions. Hammond Avenue is a Local Agency Collector with traffic traveling northwest and southeast. Hammond Avenue consists of two (2) 12-foot asphalt travel lanes with a utility strip and 9-foot bike path on the west side of the road. There are also various local city streets within the project limits (including Monger Avenue, Morton Avenue, Roosevelt Avenue, Lowell Avenue, and Warren Street) all of which consist of two (2) 10-foot to 12-foot travel lanes. Monger Avenue, Morton Avenue, and Roosevelt Avenue all have sidewalk along both sides of the road.

Throughout the project area there are sidewalks and curb ramps that do not meet current Americans with Disabilities Act (ADA) compliance. Non-ADA compliant curb ramps are located at the entrance of the Zion Missionary Church, the entrance to El Rosal supermarket, and at the intersection of Hively Avenue and Main Street. There is no sidewalk along Hively Avenue east of the Norfolk Southern Railroad tracks. Existing sidewalks run along Main Street on both the west and east side, however the sidewalk ends just north of Hively Avenue on the east side of Main Street near the Midas business. There are also non-ADA compliant sidewalk and curb ramps at the intersection of Main Street and Garden Boulevard and locations with no curb ramps near KFC, located off Main Street, where there is an existing bus stop. The Interurban Trolley Red Line is a City of Elkhart bus service that runs through the project along Main Street. There are two flag bus stops located within the project area, meaning the bus will only stop when flagged by passengers. The two flagged stops are Stop 43 which is an inbound stop (near KFC) located south of the Hively Avenue and Main Street intersection and Stop 14 which is an outbound stop located just north of the Hively Avenue and Main Street intersection (Appendix B, page 5). There is a lack of ADA compliant sidewalk connections at the location of both flag bus stops. Crosswalks are located in certain locations on Hively Avenue near Monger Elementary School and at the intersection at Hively Avenue and Main Street.

The Norfolk Southern Railroad is a three-track rail line that runs north and south. The Norfolk Southern rail yard is located approximately 3.8 miles northwest of Hively Avenue and Norfolk Southern Railroad crossing. Approximately 70-100 trains pass through the Hively Avenue crossing per day as identified in the traffic analysis done in the 2019 Engineer's Report (Appendix M, page 1). Generally, freight movements are expected to increase, and trains continue to become longer, putting additional strain on existing transportation systems.

The primary land uses within and adjacent to the project area consist of residential, commercial, and industrial. It is industrial and heavy commercial along the north-south roadway and rail network with residential and light commercial along Hively Avenue, the east-west connector. The current land use pattern is residential and commercial. Residential and businesses lie immediately adjacent to the main roadways, driveways, side-street and curb cuts provide direct access to these homes and businesses. Monger Elementary School and Zion Missionary Church are in the western section of the project, numerous businesses are located at the intersections of Hively Avenue and Main Street and the intersection of Hively and Sterling/Hammond Avenue. There is a public trail,

This is page 6 of 41 Project name: <u>Hively Avenue Overpass</u> Date: <u>November 30, 2022</u>

Version: April 2021

County	Elkhart	Route	East Hively Avenue	Des. No.	1801933	

the MapleHeart Trail, located along Hammond Avenue (Appendix B, page 4). The off-road portion of the trail ends at Hively Avenue and currently has a cross-walk to connect from Hammond Avenue to Sterling Avenue and becomes an on-road route. The MapleHeart Trail serves as a connection to the Elkhart Environmental Center located outside of the project area (Appendix B, page 3). Since there are no sidewalks located east of the Norfolk Southern Railroad there is no existing sidewalk connection to the MapleHeart Trail.

A previous City of Elkhart project located at E. Indiana Avenue created an underpass at the crossing with Norfolk Southern Railroad, located approximately 1.2 miles northwest of the existing Hively Avenue and Norfolk Southern Railroad crossing. The other at-grade crossings within the network area include E. Lusher Avenue, Sunnyside Avenue, and County Road (CR) 13. Both E. Lusher Avenue and CR 13 serve only local traffic (Appendix B, page 3).

The existing conditions within the project area include key deficiencies that were taken into consideration during engineering design (Appendix B, page 5). These include:

- Lack of connectivity/mobility
- Traffic backups/congestion at Norfolk Southern Railroad crossing
- LOS at Railroad crossing of "F" and "D" at Main Street
- Lack of sidewalk connections in certain areas along Hively Avenue
- Lack of safe pedestrian crossing at Norfolk Southern Railroad
- Non-ADA compliant curb ramps and sidewalk
- Lack of crosswalk markings at intersection of Hively Avenue and Main Street
- Lack of connection to existing MapleHeart Trail
- Flag bus stop locations near sidewalk with no curb ramps
- Within an Elementary School walk zone but does not have complete sidewalks/connection throughout

## Preferred Alternative (Alternate 3A: Realign Hively to South; Connection Roadway to North)

This project proposes eliminating the existing Norfolk Southern Railroad at-grade-crossing at Hively Avenue by creating a new grade separation (bridge) which will carry Hively Avenue over the Norfolk Southern Railroad, Main Street, and Hammond Avenue. A bridge number will be assigned to this structure as the design progresses. The bridge will raise the Hively Avenue profile approximately 23.22 feet above the Norfolk Southern Railroad which meets the minimum 23 feet vertical clearance required for railroads. Hively Avenue will be reconstructed and shifted to the south from Monger Avenue, shifting approximately 178 feet at the Roosevelt Avenue intersection to then connect back to the existing alignment where it connects with Hazel Street. Sidewalk will be added on both sides of Hively Avenue near Bismark Avenue extending east to Roosevelt Avenue and sidewalk connections will be added on Monger Avenue, Morton Avenue, Roosevelt Avenue, and Main Street. ADA compliant curb ramps will be added where new sidewalks are constructed along all local streets shown in Table 1. An intersection modification will be added at Homer Avenue transforming the intersection into a Cul-De-Sac, 350 feet south of Main Street due to the closure of the Main Street intersection. Hammond and Sterling Avenue will be realigned to be directly in line with each other allowing traffic to be directed northeast to southwest under the Hively Avenue grade separation. Lowell Avenue will be realigned approximately 200 feet north of existing Hively avenue to extend southwest and intersect with Sterling Avenue. Roosevelt Avenue will be extended approximately 540 feet north of Hively Avenue to connect to Main Street (Appendix B, page 6). Eddy Street will be realigned to extend south to the new Lowell Street Alignment by 20 feet. Realignment and reconstruction of Warren Street will occur approximately 190 feet north of Hively Avenue and alignment of approximately 970 feet south of existing Hively Avenue.

Hively Avenue will have a bike path west of the bridge, 10 foot sidewalk on the bridge, and a multi-use path along the north side of the roadway east of the bridge. The multi-use path will connect to Hammond Avenue and to the MapleHeart Trail. The MapleHeart Trail will be realigned with Hammond Avenue and include a new crosswalk provided for connection to the MapleHeart Trail along Sterling Avenue. Intersecting side streets will have pavement improvements and reconstructed drive approaches where necessary. New drainage infrastructure, including curb inlets, ditch inlets, and roadside ditches, will be added as required throughout the project limits. Traffic signals will be added to the Hively Avenue and Roosevelt intersection, Hively Avenue and Warren Street intersection, and Roosevelt Avenue and Main Street intersection.

Table 2. Proposed Sidewalks/ADA Compliance

Intersection	Quadrant Location
Hively Avenue & Monger Avenue	NE & NW Quadrants
Hively Avenue & Roosevelt Avenue	NE, NW, SE & SW Quadrants
Hively Avenue & Warren Street	NW Quadrant

This is page 7 of 41 Project name: Hively Avenue Overpass Date: November 30, 2022

Version: April 2021

Fast Hively Avenue

Route

1801033

Dec No

o o anney		_	 B0011101	
	Main Street & Roosevelt Avenue		NE, NW & SW Quadrants	
	Main Street & Garden Blvd		NW & SW Quadrants	
	Hammond Avenue & Lowell Avenue		SE & SW Quadrants	
	Morton Avenue & Roosevelt Avenue		NW & NE Quadrants	

To accommodate a truck route, a full depth reconstruction of the pavement on Warren Street and curb and gutter will be added adjacent to each travel lane south of Hively Avenue. Curb Inlets will be provided and drive approaches will be reconstructed where required along Warren Street. The Warren Street approach at Hammond Avenue will be reconstructed to accommodate truck turning movements.

A green space is proposed in the area between the new Roosevelt Avenue extension and Hively Avenue and Main Street (Appendix B, page 11). This will be located near the relocated flag bus stop, Stop 43, that will now have sidewalk connection. Bus Stop 14 will remain in the same location but improved connection will be provided with the new sidewalks along Main Street.

After the Preferred Alternative is constructed and the new facility is open to traffic, the City of Elkhart and Norfolk Southern will negotiate the crossing closure required by the Local Grant Agreement. As proposed, this closure will occur at E. Lusher Avenue, however, another location could be agreed upon. Any subsequent local road (railroad crossing location on the local network) closure will be executed as a separate project with local funding per the City of Elkhart's Board of Works sometime in the future. The timing of these activities is undefined at this time.

The proposed improvements will avoid impacts to community resources, residential, and commercial properties to the greatest extent possible. The project will require the purchase of permanent and temporary right-of-way (ROW), approximately 10.32 acres of permanent ROW and 0.88 acres of temporary ROW. Reference the ROW section of this document for more details. The project will also require the relocation of twenty-one (21) residential properties and six (6) commercial properties and the acquisition of one (1) residential property (Appendix B, page 8). An acquisition refers to a purchase of a vacant property.

The preferred alternative meets the purpose and need of the project. The construction of the overpass will alleviate the at-grade crossing of Hively Avenue and the Norfolk Southern Railroad tracks and allow vehicular traffic, bicycle and pedestrian movements and trains to move independently of one another. This will reduce congestion and improve mobility and overall travel reliability within the project area. The LOS is anticipated to be a "C". The preferred alternative also includes a truck route that was included after public comments were received at PIM #2. The sidewalk network will be greatly improved; new, connected, ADA compliant sidewalks along Hively Avenue and adajcent side streets, Main Street, Roosevelt Avenue, and Hammond Aveune allow a connection to Monger Elementary School, El Rosal supermarket, churches, residential and businesses; which is an overall benefit to the community. The sidewalk improvements in the vicinity of Monger Elementary are consistent with Safe Routes to School goals identified in local plans including the MACOG <u>Michiana on the Move: Transportation Plan 2045</u>. The improved sidewalks also provide connectivity to the MapleHeart Trail which is lacking in the existing condition; this will also improve neighborhood connectivity to the Environmental Center. Pedestrian access to the transit stop will be improved with ADA compliant sidewalk and may be further enhanced by the proposed green space located between the mainline of the new roadway and bridge and the connection back to Hively on the westside. Project plans can be found in Appendix B, pages 29 to 122.

# Additional Information

Flkhart

County

The maintenance of traffic (MOT) plan for the project will be split into phases, Phase 1, Phase 2, and Phase 3 (Appendix B, pages 41, 43, and 45). Phase 1 will keep Hively Avenue open as construction begins south of Hively Avenue and closures will be required on intersecting side streets including Roosevelt Avenue, Homer Avenue, Hammond Avenue, and Warren Street. During this time a detour route will be provided utilizing US 33 and CR 45 (Appendix B, page 39). Phase 2 will require temporary closures on Monger Avenue, sections of Hively Avenue, Roosevelt Avenue, Warren Street and a detour route will be provided utilizing Pleasant Plain Avenue, US 20, and CR 13 (Appendix B, page 43). Phase 3 includes the permanent closure of the existing Hively Avenue alignment and railroad crossing and allows traffic onto the new Hively Avenue alignment (Appendix B, page 45). One of the benefits of the preferred alternative is that the existing Hively Avenue roadway will remain open throughout most of the project construction and will only be closed for a few months during construction. Reference the MOT section of this document for additional MOT details. MOT will be provided for pedestrians and bicyclists utilizing local side streets. This MOT will be shown in the Stage 3 plans. The bus route which uses Main Street should be able to keep its normal route however Stop 43 may need to be temporarily moved during construction. There will be continued coordination with the City of Elkhart for the Interurban Trolley Red Line and included as a project commitment. All applicable recommendations are included in the Environmental Commitments section of this EA document.

The preferred alternative has independent utility, meaning its intent is to grade separate Hively Avenue from the Norfolk Southern Railroad crossing and it includes the necessary adjacent side streets to make it a stand-alone project. The project's logical termini is based on roadway and bridge geometry to connect the new alignment back to the existing network and adjacent side streets.

This is page 8 of 41	Project name:	Hively Avenue Overpass	Date:	November 30, 2022

Version: April 2021

County	Elkhart	Route	East Hively Avenue	Des. No.	1801933

#### OTHER ALTERNATIVES CONSIDERED:

Provide a header for each alternative. Describe all discarded alternatives, including the No Build Alternative. Explain why each discarded alternative was not selected. Make sure to state how each alternative meets or does not meet the Purpose and Need and why.

Four (4) other alternatives were considered. These alternatives were identified in the November 2019 Engineer's Report prepared by Michael Baker International, Inc. (Michael Baker) which built upon the 2017 Feasibility Study. These alternatives are discussed in detail in the Engineer's Report in Appendix M.

#### Alternative 1: No Build

The No Build (do nothing) alternative would leave the existing at-grade crossing of Hively Avenue and Norfolk Southern Railroad in place, as is, with minor improvements and routine maintenance. The existing deficiencies within the Study Area would continue to cause safety concerns, limit mobility and access, and fail to meet ADA requirements. The No Build does not meet the purpose and need and the No Build provides no net benefit to the community. However, the No Build alternative is an important part of project evaluation as a baseline condition.

#### Alternative 2: Alternate 2A, Maintain Hively Avenue Alignment; Connection Roadway to South

Alternate 2A would maintain the existing alignment of Hively Avenue. A connection roadway would be added between the Monger Avenue intersection and Main Street to be placed to the south. The grade crossing would be a single span bridge that would span 121 feet and one two span bridge at 118 feet. While the existing alignment would be maintained, it would require a long-term closure of two (2) years during construction, cutting off access to local community resources and businesses. Alternate 2A meets the purpose and need however was not preferred due to less desirable intersection geometry and sight distance, cost of construction, and the long-term closure during construction. This alternative has similar natural/human impacts as the other build alternatives.

#### Alternative 3: Alternate 2B, Maintain Hively Avenue Alignment; Use Bismark as Connecting Roadway

Alternate 2B would maintain the existing alignment of Hively Avenue. Bismark Avenue would be used as a connecting roadway between Hively Avenue and Main Street. The grade crossing would consist of one single span bridge at 121 feet and one two span bridge at 118 feet span lengths. While the existing alignment would be maintained, it would require a long-term closure of two (2) years during construction, cutting off access to local community resources and businesses. Alternate 2B meets the purpose and need however was not the preferred due to less desirable intersection geometry and sight distance, cost of construction, and the long-term closure during construction. This alternative has similar natural/human impacts as the other build alternatives.

#### Alternative 4: Alternate 4A, Realign Hively Avenue to South; Use Bismark as Connecting Roadway

Alternate 4A would realign Hively Avenue to the south. Bismark would be used as a connecting roadway between Hively Avenue and Main Street. The grade crossing would consist of one single span with a span of 88 feet and one two span bridge with 121'6" span lengths. Alternate 4B meets the purpose and the need however it was not the preferred due to less desirable intersection geometry and sight distance and construction cost. This alternative is similar natural/human impacts as the other build alternatives.

#### No Build vs Build Alternative Comparison

The three (3) build alternatives and the preferred alternative were compared to one another and to the no build. Generally, Alternate 2A and Alternate 2B would keep the grade separation (overpass) on the existing Hively Avenue alignment. This would require a long-term closure and complete traffic detour of Hively Avenue for over two (2) years during construction. Alternative 4A would shift the alignment to the south, avoiding long-term closures and complete traffic detours. The range of build alternatives considered and evaluated environmental, socio-economic and community impacts as well as design criteria and the ability to address existing deficiencies and minimize and avoid impacts, to the extent possible. All alternatives were evaluated for meeting the purpose and need along with benefits and potential impacts as shown in Table 3. All the build alternatives provide improved safety and mobility, bike/pedestrian improvements, and are consistent with regional and local comprehensive plans. All the build alternatives meet the purpose and need and have comparable potential impacts. Shifting the alignment to the north would have had similar residential and commercial impacts and would have displaced the El Rosal supermarket, therefore it was dismissed early on.

The build alternatives were further compared to one another for key engineering considerations as shown in Table 4. A major key consideration was the closure of Hively Avenue during construction. The long-term closure of Hively Avenue for Alternative 2A and 2B would impact access to local businesses in the immediate vicinity of the project and impact regional mobility, secondary but important impacts to consider. These secondary impacts may have long term impacts on local businesses and the community who relies on those businesses for goods and services. El Rosal supermarket is of particular concern given the difficulties its customers may encounter due to prolonged access impacts. Shifting the alignment to the south, Alternative 3A and 4A, avoided these impacts

This is page 9 of 41 Project name: <u>Hively Avenue Overpass</u> Date: <u>November 30, 2022</u>

Version: April 2021

County Likitait Notice Last rivery Avenue Des. No. 100 1933	County	Elkhart	Route	East Hively Avenue	Des. No.	1801933	
---	--------	---------	-------	--------------------	----------	---------	--

to the local El Rosal supermarket and other businesses.

Table 3. No Build and Build Benefits and Potential Impacts\*

Benefits/Potential Impacts (Temporary and Permanent)	No Build	Build			
		Alternate 2A	Alternate 2B	Alternate 3A (Preferred)	Alternate 4A
Improved Safety and Mobility	No	Yes	Yes	Yes	Yes
Bike/Pedestrian Improvements	No	Yes	Yes	Yes	Yes
Community Impacts	None	Minimum	Minimum	Minimum	Minimum
Property Impacts (by Parcel)*					
Residential	0	37	30	35	34
Commercial	0	11	7	10	8
Other/Community	0	4	5	2	4
Potential Hazardous Waste Sites (combination of high and medium potential sites)	0	4	4	4	5
Public Resources (MapleHeart Trail) Impact	None	Temporary	Temporary	Temporary	Temporary
Environmental Justice Considerations	XX	Potential	Potential	Potential	Potential
Consistent with Regional and Local Comprehensive Plans	No	Yes	Yes	Yes	Yes
Meets Purpose and Need	No	Yes	Yes	Yes	Yes

<sup>\*</sup>This analysis of parcel impacts was conducted in January 2021

Table 4. Key Engineering Considerations for Build Alternatives

Key Engineering Considerations	Alternate 2A	Alternate 2B	Alternate 3A (Preferred)	Alternate 4A
Maintains Hively Ave Current Alignment	Yes	Yes	No	No
Short-term Closure of Hively During Construction	No*	No*	Yes	Yes
Desirable Intersection Geometry and Sight Distance	No	No	Yes	No
Maintains Side Street Access	No	No	Yes	Yes
Minimal Traffic Increase on Bismark Ave	Yes	No	Yes	No
Lowest Estimated Construction Cost	No	No	Yes	No

<sup>\*</sup>Would require a long-term closure for over two years during construction

Other (It would not address the Purpose and Need):

The No Build Alternative is not feasible, prudent or practicable because (Mark all that apply):	
It would not correct existing capacity deficiencies;	
It would not correct existing safety hazards;	Х
It would not correct the existing roadway geometric deficiencies;	
It would not correct existing deteriorated conditions and maintenance problems; or	
It would result in serious impacts to the motoring public and general welfare of the economy	

This is page 10 of 41 Project name: <u>Hively Avenue Overpass</u> Date: <u>November 30, 2022</u>

County Elkh	art	Route	East Hively Avenue	Des. No.	1801933
ROADWAY CH	IARACTER:				
If the proposed act	tion includes mult	iple roadways, complet	e and duplicate for each roa	dway.	
Name of Roadwa Functional Classi Current ADT: Design Hour Volu Designed Speed	fication: P 7, ume (DHV):	ast Hively Avenue rincipal Arterial 000 VPD (20) 1,210 Truck Percel 45 Legal Speed	ntage (%) 2.50	_9,900 VI	PD (2042)
		Existing	Proposed		
Number of Type of L Pavemen Shoulder Median W Sidewalk Setting: Topograp	anes: t Width: Width: //idth: Width:	Varies 2-4 Thru, Bike & Tur Varies ft. 30-48 N/A ft. N/A ft. 4 Urban Level	4 Var	ies 2-3 & Turn Lanes	
Name of Roadwa Functional Classi Current ADT: Design Hour Volu Designed Speed	fication: M 14 ume (DHV):	lain Street inor Arterial 4,640 VPD (20) 1,700 Truck Percei 40 Legal Speed	ntage (%) 3.00 (mph): 40	_17,570 VI	PD (2042)
Number o	of Lanes:	Existing Varies 3-4	Proposed 4 Var	ies 3-4	
Type of L Pavemen Shoulder Median W Sidewalk Setting:	anes: t Width: Width: /idth:	Thru & Turn L  Varies ft.  45-46.5  N/A ft.  N/A ft.  4  Urban	Thru &	Turn Lanes	
Topograp	hy: X	Level	Rolling	Hilly	
Name of Roadwa Functional Classi Current ADT: Design Hour Volu Designed Speed	fication: Logarity 134 Logarity	oosevelt Avenue (south ocal Street 40 VPD (20 190 Truck Percei 20 Legal Speed	22) Design Year ADT: ntage (%) N/A	_1,170 VI	PD (2042)

Version: April 2021

This is page 11 of 41 Project name: Hively Avenue Overpass

Date: November 30, 2022

County Elkhart		Route	East Hiv	ely Avenue	Des.	No. 180193	3
-							
[N c:	Existing			Proposed			
Number of Lanes:		2		C: .=-	2		
Type of Lanes:		Thru & Tu	rn Lanes		ru & Turn Lanes	S	
Pavement Width:	22	ft.		22 ft.			
Shoulder Width:	N/A	ft.		N/A ft.			
Median Width:	N/A	ft.		N/A ft.			
Sidewalk Width:	4.5	ft.		5 ft.			
Setting:	X Urban		;	Suburban	R	tural	
Topography:	X Level			Rolling	Н	lilly	
ame of Roadway	Roosevelt Aver	nue (north	of Hively	Avenue)			
unctional Classification:	Minor Arterial	\ /DD /000	20) 5		0.400	) (DD (00.40)	
Current ADT:	N/A	VPD (202		sign Year ADT:	8,490	VPD (2042)	
Design Hour Volume (DHV):		ıck Percer	• ,	2.50			
Designed Speed (mph):	30 Leç	gal Speed	(mph):	30			
Ni mahawa Silama	Existing	NI/A		Proposed	2		
Number of Lanes:		N/A		TL 0	3 Turn I are as	<del> </del>	
Type of Lanes:	A1/A	N/A			Turn Lanes		
Pavement Width:	N/A	ft.		42 ft.			
Shoulder Width:	N/A	ft.		N/A ft.			
Median Width:	N/A	ft.		N/A ft.			
Sidewalk Width:	N/A	ft.		8-10 ft.			
Setting:	X Urban			Suburban	□ R	tural	
Topography:	X Level			Rolling		lilly	
						,	
		l: A					
lame of Roadway	Hammond/Ster		ue				
unctional Classification:	Local Agency C						
Current ADT:	3,610	VPD (202		sign Year ADT:	4,340	VPD (2042)	
Design Hour Volume (DHV):	<u>440</u> Tru	ıck Percer	ntage (%)	3.00			
esigned Speed (mph):	35 Leg	gal Speed	(mph):	35			
Number of Lence	Existing	2		Proposed	2		
Number of Lanes:	TL	∠ ı & Bike La	2000	Thm: 0			
Type of Lanes:			anes		Bike Lanes		
Pavement Width:	Varies	ft.		Varies ft.			
Charleten M/: -III-	22-30	-  <sub>4</sub> .		24-28			
Shoulder Width:	N/A	ft.		N/A ft.			
Median Width:	N/A	ft.		N/A ft.			
Sidewalk Width:	8	ft.		10 ft.			
Setting:	X Urban		;	Suburban	R	tural	
Topography:	X Level			Rolling		lilly	
1 2 4				3		,	
laws of Dandy	\\/	/a.a4l4'	live by Arr				
ame of Roadway	Warren Street		nively Aver	iue)			
unctional Classification:	Local Agency C		20) -		0.040	\/BB /6= :6:	
current ADT:	110	VPD (202		sign Year ADT:	2,040	VPD (2042)	
Design Hour Volume (DHV):		ıck Percer	• ,	3.00			
Designed Speed (mph):	N/A Leg	gal Speed	(mph):	25			
			,				
This is page 12 of 41 Pr	roject name: <u>H</u>	ively Aver	nue Overpa	ass		Date: Novem	nber 30,

Version: April 2021

County Elkhart	Route	e East Hively Avenue	Des. No.	1801933
-				
	Existing	Proposed	. 0.0	
Number of Lanes: Type of Lanes:	2 Thru La		aries 2-3 Turn Lanes	
Pavement Width:	ft	Varies ft.	Turri Laries	
l'avement width.	26	24-38		
Shoulder Width:	2 ft.	N/A ft.		
Median Width:	N/A ft.	N/A ft.		
Sidewalk Width:	N/A ft.	N/A ft.		
Setting:	X Urban	Suburban	Rural	
Topography:	X Level	Rolling	Hilly	
Name of Roadway	Warren Street (north o	of Hively Avenue)		
Functional Classification:	Local Street	Trively Averide)		
Current ADT:	110 VPD (	2022) Design Year ADT:	2,040 VF	PD (2042)
Design Hour Volume (DHV):		centage (%) 3.00		
Designed Speed (mph):	30 Legal Spe			
Dooiginou opocu (impin).		<u> </u>		
	Existing	Proposed		
Number of Lanes:	2		3	
Type of Lanes:	Thru La		Turn Lanes	
Pavement Width:	26 ft.	36 ft.		
Shoulder Width:	2 ft.	N/A ft.		
Median Width:	N/A ft.	N/A ft.		
Sidewalk Width:	N/A ft.	N/A ft.		
Cotting	<b>X</b> Urban	Suburban	Dural	
Setting: Topography:	X Urban X Level	Rolling	Rural Hilly	
тородгартту.	_ X Level	Rolling	I IIIIy	
Name of Roadway	Monger Avenue			
Functional Classification:	Local Street			
Current ADT:	270 VPD (2	2022) Design Year ADT:	870 VF	PD (2042)
Design Hour Volume (DHV):		centage (%) 2.50		
Designed Speed (mph):	20 Legal Spe			
3 1 (17		· · /		
	Existing	Proposed		
Number of Lanes:	2		2	
Type of Lanes:	Thru La		ru Lanes	
Pavement Width:	27 ft.	24 ft.		
Shoulder Width:	N/A ft.	N/A ft.		
Median Width:	N/A ft.	N/A ft.		
Sidewalk Width:	4.5 ft.	5 ft.		
Catting	V Llub a in	Control of the control	Dunal	
Setting:	X Urban X Level	Suburban	Rural	
Topography:	X Level	Rolling	Hilly	
This is page 13 of 41 Pr	oject name: Hively A	venue Overpass	Date:	November 30, 2022
Tillo io paye 10 0141 FI	oject name. I lively A	ronac Overpass	Date.	INOVERTIDE JU, ZUZZ

Count	y <u>Elkhart</u>	Route	East Hiv	ely Avenue	Des. No.	1801933
Current Design	of Roadway t ADT: Hour Volume (DHV): ed Speed (mph):	Lowell Avenue           120         VPD (           10         Truck Per           25         Legal Spe	centage (%)	sign Year ADT: N/A 25	_120 VF	PD (2042)
	Number of Lanes: Type of Lanes: Pavement Width: Shoulder Width: Median Width: Sidewalk Width: Setting: Topography:	2   Thru Le   20   ft.   N/A   ft.   N/A   ft.   N/A   ft.   N/A   ft.   X   Urban   Level   X   Level     Constant   C		Proposed  Thru 24 ft. N/A ft. N/A ft. N/A ft. Suburban Rolling	2 I Lanes  Rural Hilly	
Function Current Design	of Roadway onal Classification: t ADT: Hour Volume (DHV): ed Speed (mph):	Morton Avenue           Local Street         VPD (           80         Truck Per           25         Legal Sper	centage (%)	sign Year ADT: N/A 25	_600 VF	PD (2042)
-	Number of Lanes: Type of Lanes: Pavement Width: Shoulder Width: Median Width: Sidewalk Width: Setting: Topography:	2   Thru La     22   ft.     N/A   ft.     N/A   ft.     S   ft.     X   Urban     X   Level		Proposed  Thrue 24 ft. N/A ft. N/A ft. 5 ft.  Suburban Rolling	2 I Lanes Rural Hilly	
BRIDO	GES AND/OR SMALI			Coming		
f the pro existing	oposed action includes r and proposed bridge(s)	nultiple structures, comp and/or small structure(s		n.		ucture. Include both
Siruciu	re/NBI Number(s):	To be determined  Existing		Sufficiency R Proposed		g, Source of Information)
- - - -	Bridge/Structure Type: Number of Spans: Weight Restrictions: Height Restrictions: Curb to Curb Width: Outside to Outside Wid Shoulder Width:	N/A N/A N/A ton N/A ft. N/A ft.		Continuous Pr  HL93 ton N/A ft. 32'-0" ft. 45'-1" ft. 6'-0" ft.		

Version: April 2021

This is page 14 of 41 Project name: Hively Avenue Overpass

Date: November 30, 2022

		Indiana Dep	artment of Transpo	rtation	
County	Elkhart	Route	East Hively Avenue	Des. No.	1801933
structure nu large. If the There are will carry	mber, type, size (lengantable exceeds a complete of co	th and dia.), location and blete page, put it in the a within the project area. lain Street, the Norfolk		ble if the number of seinformation below wonstruction of a new gerling/Hammond Ave	mall structures becomes
mechanica 32-foot cu feet over the	ally stabilized earth (M rb to curb width. The he railroad meeting he udes a 10-foot, 7-inch	SE) walls for the approa bridge will vary in heigh ight requirements. The b	ches. The bridge will be app t with a minimum clearance ridge will provide two 12-fo	proximately 130 feet I e of 20.08 feet tall ov ot travel lanes, and a	ntegral abutments and use ong and 45 feet wide with a er the roadways and 23.32 12-foot, 7-inch left shoulder ned to this structure as the
			INDOT Standards and ad d for the standard HL93 truc		uthern RR requirements for on.
MAINTEN	NANCE OF TRAFFI	C (MOT) DURING CO	NSTRUCTION:		
Wi Wi Wi Is t	Provisions will be made Provisions will be proposed MOT states and/or facilities (and be quantified to	oroposed?  e use of a detour or required for access by local tradile for through-traffic depose to accommodate any substantially change the extent possible, partitle extent parti		vals. es of the action? oT? c. Any known impact erties such as Section	
41, 43, and on intersed detour rou Avenue, so Avenue, U and railroad preferred a only be clowill be prowhich used construction project con The closure	d 45). Phase 1 will ke cting side streets inclute will be provided util ections of Hively Average 20, and CR 13 (Apparators of the content of	ep Hively Avenue open a ding Roosevelt Avenue, izing US 33 and CR 45 nue, Roosevelt Avenue, bendix B, page 43). Phase traffic onto the new Hexisting Hively Avenue roduring construction. Reand bicyclists utilizing loo be able to keep its not inued coordination with le recommendations are till pose a temporary incommendation.	as construction begins sout Homer Avenue, Hammond (Appendix B, page 39). Phase 3 includes the permanent ively Avenue alignment (Appendix Warren Street and a detoic 3 includes the permanent ively Avenue alignment (Appendix Warren Worman open the ference the MOT section of the City of Elkhart for the included in the Environment convenience to traveling metals.	h of Hively Avenue and Avenue, and Warre ase 2 will require termur route will be proving to closure of the existing pendix B, page 45). Toughout most of the first document for activity be shown in the S 43 may need to be a linterurban Trolley Report of the state of	nool buses and emergency
	on and all inconvenier				open throughout most of truction but will cease with
This is	page 15 of 41 Proje	ect name: <u>Hively Ave</u>	nue Overpass	Date:	November 30, 2022

Version: April 2021

County _	Elkhart	_ Route	East Hively Avenue		Des. No.		1801933	
ESTIMATI	ED PROJECT COST	AND SCHEDULE:						
Engineerin	g: \$ <u>1,058,937 (2</u>	022) Right-of-Way:	\$ 3,500,000	(2023)	Construction:	\$	10,336,869	(2024)
Anticipated	Start Date of Construction	on: Spring 2024						

# **RIGHT OF WAY:**

Amount (acres)								
Land Use Impacts	Permanent	Temporary						
Residential	6.23	0.17						
Commercial	3.72	0.14						
Agricultural	0.00	0.00						
Forest	0.00	0.00						
Wetlands	0.00	0.00						
Other: Church, School, Utility	0.00         0.00           0.00         0.00           0.00         0.00           0.37         0.57							
Other:								
TOTAL	10.32	0.88						

Describe both Permanent and Temporary right-of-way and describe their current use. Typical and Maximum right-of-way widths (existing and proposed) should also be discussed. Any advance acquisition, reacquisition or easements, either known or suspected, and their impacts on the environmental analysis should be discussed.

The existing typical ROW widths range from 25 feet from the centerline to a maximum width of 38 feet from the centerline in certain areas of the project area.

The project requires approximately 10.32 of permanent ROW to accommodate the proposed project footprint. The permanent ROW consists of approximately 6.23 acres that will be acquired from residential, 3.72 acres from commercial, and 0.37 acre from other land use including 0.11 acre from Elkhart Community Schools, 0.12 acre from churches, 0.14 acre from utilities. The project also requires approximately 0.88 acre of temporary ROW for grading and construction activities. The temporary ROW consists of approximately 0.17 acre from residential, 0.14 from commercial, and 0.57 acre from other land use including 0.02 from churches and 0.55 from the Norfolk Southern Railroad Company. A Master Property Impact Table that breaks down the ROW by parcel ID, address, and land use can be found in Appendix B, page 9.

If the scope of work or permanent or temporary right-of-way amounts change, the INDOT Environmental Services Division (ESD) and the INDOT District Environmental Section will be contacted immediately.

This is page 16 of 41 Project name: Hively Avenue Overpass Date: November 30, 2022

Version: April 2021

	County	Elkhart	Route	East Hively Avenue	Des. No.	1801933	
--	--------	---------	-------	--------------------	----------	---------	--

# Part III - Identification and Evaluation of Impacts of the Proposed Action

# **SECTION A - EARLY COORDINATION:**

List the date(s) coordination was sent and all resource agencies that were contacted as a part of the development of this Environmental Study. Also, include the date of their response or indicate that no response was received.

Early coordination letters were sent on May 23, 2019. A copy of the early coordination letter and responses can be found in Appendix C, page 1. The early coordination recipient list is shown in Table 5 with the date responses were received.

Table 5. Early Coordination List

Agency	Date Sent	Date Response Received	Appendix
Indiana Geological and Water Survey (IGWS)	May 23, 2019	May 23, 2019	Appendix C, page 5
Indiana Department of Environmental Management (IDEM)	May 23, 2019	June 12, 2019	Appendix C, page 8
IDEM automated response	May 23, 2019	May 23, 2019	Appendix C, page 9
Indiana Department of Natural Resources, Division of Fish and Wildlife (IDNR, DFW)	May 23, 2019	June 19, 2019	Appendix C, page 19
United States Fish and Wildlife Service (USFWS)	May 23, 2019	May 29, 2019	Appendix C, page 35
United States Army Corps of Engineers (USACE)	May 23, 2019	June 14, 2019	Appendix C, page 21
Natural Resources Conservation Service (NRCS)	May 23, 2019	November 1, 2021	Appendix C, page 24
United States Environmental Protection Agency (USEPA)	May 23, 2019	June 13, 2019	Appendix C, page 25
Federal Highway Administration (FHWA)	May 23, 2019	May 24, 2019	Appendix C, page 31
United States Department of Housing & Urban Development (HUD)	May 23, 2019	No response received	N/A
National Park Service (NPS)	May 23, 2019	No response received	N/A
INDOT Central Office Environmental Services Division	May 23, 2019	No response received	N/A
INDOT Public Involvement Office	May 23, 2019	May 28, 2019	Appendix C, page 32
INDOT Fort Wayne District	May 23, 2019	May 24, 2019	Appendix C, page 33
City of Elkhart ROW Engineer	May 23, 2019	May 24, 2019	Appendix C, page 34
City of Elkhart Public Works and Utilities Department	May 23, 2019	No response received	N/A
Elkhart Local Floodplain Administrator	May 23, 2019	No response received	N/A
Elkhart County Surveyor	May 23, 2019	No response received	N/A
Elkhart Planning and Development	May 23, 2019	No response received	N/A
Elkhart County Parks and Recreation	May 23, 2019	No response received	N/A
Elkhart County Stormwater	May 23, 2019	No response received	N/A
Elkhart County Highway Department	May 23, 2019	No response received	N/A
Office of the Mayor of Elkhart	May 23, 2019	No response received	N/A
Greater Elkhart Chamber Commerce	May 23, 2019	No response received	N/A
Monger Elementary School	May 23, 2019	No response received	N/A

The USEPA responded on May 23,2019 asking about additional project information (Appendix C, page 26). Coordination is on-going with the USEPA about the project and providing project information as the project progresses including coordination of the Phase II Environmental Site Assessment (ESA) once completed (Appendix C, page 27). This continued coordination has been added as a firm project commitment. All applicable recommendations are included in the Environmental Commitments section of this EA document.

This is page 17 of 41 Project name: Hively Avenue Overpass Date: November 30, 2022

Version: April 2021

		Indiana Dep	partment of	Transport	ation		
County Elkhar	t	Route	East Hively	Avenue	Des. No.	1801933	3
SECTION B - E	COLOGICAL RE	SOURCES:					
Federal State Na Nationw Outstan	Wild and Scenic R atural, Scenic or R ide Rivers Invento ding Rivers List for le Waterways	ecreational Rivers ry (NRI) listed · Indiana			Presence	Impa Yes	cts No Linear feet
Stream Name	Classification	Total Size in Project Area (linear feet)	Impacted linear feet		(i.e. location, flow dix reference)	v direction, li	kely Water of the
N/A	N/A	N/A	N/A	N/A			
mpacts (both perma or state lists for India mitigate if impacts w Based on a deskt Investigation (RFI) mile search radius or jurisdictional dito Early coordination Indiana Departmer Corps of Engineer natural resources standard recomme page 19). IDEM's (Appendix C, page within a water of the	ana. Include if featurill occur.  Top review, the aereport (Appendix That number was thes are present was the of Natural Resons (USACE). USFW USFWS will not be undations to avoid auto generated resonate United States of the index of the order of the or	rial map of the pro E, page 11) there is updated by the si- ithin the project are on May 23, 2019 urces (IDNR), India VS responded on e providing a come minimize, or come esponses dated Manded on June 14, 2 r adjacent wetlands	pject area (App are eight strear te visit on June ea, therefore, no by Michael Bak ana Departmen May 29, 2019 ment letter (App apensate for im lay 23, 2019 lis	endix B, page ms, rivers, water 5, 2020 by Mico impacts are exter to the Uniter of Environme stating that be bendix C, page pacts to fish, water standard in the project ma	4), the water re- ercourse or jurisd chael Baker. No sexpected.  ed States Fish an intal Management cause the project 35). IDNR responsibilities, and botal recommendations by require a permi	source map ictional ditchetreams, rive and Wildlife St (IDEM), Urust will have upnical resources for water at if any prop	in the Red Flag nes within the 0.5 ers, watercourses, dervice (USFWS), nited States Army minor impacts on the 19, 2019 with ces (Appendix C, and biotic quality osed work occurs
Reservo Lakes Farm Po Retentio Storm V				Presence	Impac Yes	ts No	

Version: April 2021

Project name: Hively Avenue Overpass

This is page 18 of 41

Des. No. 1801933 A18

Date: November 30, 2022

County Elkha	art	Ro	ute _	East Hively	Avenue	Des. No.	1801933			
Describe all open water feature(s) identified adjacent or within the project area. Include whether or not impacts (both permanent and emporary) will occur to the features identified. Include if features are subject to federal or state jurisdiction. Discuss measures to avoid, minimize, and mitigate if impacts will occur.										
there are six lake	s within the 0.5 r	nile search radius	s. That n	umber was	s updated by the	site visit on June	oort (Appendix E, page 11) 5, 2020 by Michael Baker. ted.			
No open water features are present within or adjacent to the project area, therefore, no impacts are expected.  Early coordination letters were sent on May 23, 2019 by Michael Baker to the USFWS, IDNR, IDEM, and USACE. USFWS responded on May 29, 2019 stating that because the project will have minor impacts on natural resources USFWS will not be providing a comment letter (Appendix C, page 35). IDNR responded on June 19, 2019 with standard recommendations to avoid, minimize, or compensate for impacts to fish, wildlife, and botanical resources (Appendix C, page 19). IDEM's auto generated responses dated May 23, 2019 listed standard recommendations for water and biotic quality (Appendix C, page 9). USACE responded on June 14, 2019 stating that the project may require a permit if any proposed work occurs within a water of the United States or adjacent wetlands (Appendix C, page 21). Since there are no open water features within the project area no commitments are applicable.										
					<u>Pres</u>	ence	<u>Impacts</u>			
Wetlands	<b>;</b>					Ye	s No			
Total wetland are	a: _	N/A	Acre(s)	) Total v	vetland area impa	acted:	N/A Acre(s)			
(If a determination	n has not been ma	ade for non-isolat	ed/isolat	ed wetland	s, fill in the total w	vetland area impa	cted above.)			
Wetland No.	Classification	Total Size (Acres)	Impact	ted Acres	Comments (i.e. reference)	location, likely Wa	ater of the US, appendix			
N/A	N/A	N/A	N/A		N/A					
Wetlands	(Mark all that ap	ply)	<u> </u>	<u>Document</u>	<u>ation</u>	ESD App	proval Dates			
Wetlar	nd Determination									
	nd Delineation E Isolated Waters	Determination								
					l					
				mpacts ar	e not practicable	e because such a	avoidance			
	<b>sult in</b> (Mark all th tantial adverse im			business of	or other improved	properties;				
	Substantially increased project costs;									
Unique engineering, traffic, maintenance, or safety problems;  Substantial adverse social, economic, or environmental impacts, or										
The project not meeting the identified needs.										
Describe all wetlands identified adjacent or within the project area. Include whether or not impacts (both permanent and temporary) will occur to the features identified. Include if features are subject to federal or state jurisdiction. Discuss measures to avoid, minimize, and mitigate if impacts will occur.										
Based on the desktop review, the aerial map of the project area (Appendix B, page 4), and the RFI report (Appendix E, page 11) there are nineteen wetlands within the 0.5 mile search radius. That number was updated to zero (0) by the June 5, 2020 site visit by										
Michael Baker. No wetlands are present within or adjacent to the project area, therefore, no impacts are expected.										
Early coordination letters were sent on May 23, 2019 by Michael Baker to the USFWS, IDNR, IDEM, and USACE. USFWS responded on May 29, 2019 stating that because the project will have minor impacts on natural resources USFWS will not be providing a comment letter (Appendix C, page 35). IDNR responded on June 19, 2019 with standard recommendations to avoid, minimize, or compensate for impacts to fish, wildlife, and botanical resources (Appendix C, page 9). IDEM's auto generated responses dated May 23, 2019 listed standard recommendations for water and biotic quality (Appendix C, page 9). USACE responded on June 14, 2019 stating that the project may require a permit if any proposed work occurs within a water of the United										
This is page 1	9 of 41 Project	name: <u>Hivel</u> y	/ Avenue	e Overpass		Date:	November 30, 2022			

County	Elkhart		Route <u>E</u>	ast Hively A	<u>/enue</u>	Des. No.	1801933	
States or applicable		ds (Appendix C, p	age 21). Since	e there are r	no wetlands with	in the project	area no co	mmitments are
т	errestrial Habitat				<u>Presence</u>	Impact Yes X	<u>s</u> No	
Total terr	estrial habitat in pr	oject area:	6.57*	_ Acre(s)	Total tree clea	aring:	6.57	Acre(s
br not impa measure to Based or the project w total work homes, c anticipate within the There are tree remo within 10 been add Early coo on June fescue) a slopes or Indiana b crevices, tree which because present,	acts will occur to he o avoid, minimize, na desktop review ct area is primarily rill remove approxir k area disturbance commercial propered for the tree remove area located between the treestrial habitate oval will not occur of feet from an existed as project comportination letters was and legumes as sonly; and minimize a cor cavities) from Act is removed that the proposed project priestrial acts or Northern Lorestrial habitates are not set or Northern Lorestrial habitates are not set or Northern Lorestrial habitates are not	nabitat (i.e. forested abitat identified. In and mitigate if impart, a site visit on Jur residential and comately 73 trees (*6. is anticipated to be ties, and parking oval as there is nowen the newly real string roadway and mitments and are in these forested a string roadway and mitments and are in the series on May 2 ending to revegetation as possible upand contain within ang-eared bat roosting to the providing a set and counter the providing as EA document.	clude total termates will occur. The 5, 2020 by Immercial. The 57 acres, calculates approximatel lots. This excupermit or regulation of the clearly recluded in the 3, 2019 by Michael bare and the project liming (greater that tember 30; and reater in diametrs on na	Michael Bake residential are ulated based y 20.6 acres eeds 1 acre; lation that requit Avenue and sent adjacent be demarcated and with Environmental chael Baker to disturbed are it low endophoits all tree and 5 inches did plant five treeter-at-breast atural resource	impacted and to r, the aerial map eas consist of map on the IPaC conwhich includes a therefore, a Rulaires it. Howeved Hively Avenue to the project and all Commitments of the USFWS, ID eas with a mixture of the USFWS, ID eas with a mixture of the use of	of the project aintained upland version of 73 tropproximately 9 ale 5 permit is r, the project pr (Appendix B, pea however no reas to avoid. Auring the inaction of this ENR, IDEM, and the of grasses (enay be used in the control of	area (Apperd vegetation ees multiplie acres of ma required. Moposes to a rege 11).  impacts area (All trees to leave bat sease A document at USACE. If excluding all the ditch but any trees anging bark, er-at-breast May 29, 20 ed species a	ndix B, page 4) and trees. The ed by 0.09). The aintained lawns ditigation is no add green space e expected. The be removed are con. These have at.  DNR responded varieties of tal bottom and side suitable for the con with cracks height, for each 021 stating tha are known to be
F	Section 7 informal		ipleted (IPaC c gical Assessme	annot be coment (BA) requi	npleted) red	Yes X	LAA [	No
	Other Species not Additional federa		project area (ba	ased on IPaC	species list)	Yes		No X X
M		presence of birds ( s based upon coor		ONR		Yes	E	No X X
This i	s page 20 of 41	Project name:	Hively Avenue	Overpass		Date:	Novembe	er 30, 2022

County	Elkhart		Route	East Hively Aven	ue	Des. No.	1801933	
bat and nort	hern long-eared		uss if other f	ederally listed speci	es were identifie	d. If so, incl	ion received for Indiana ude consultation that has	:
Based on a Elkhart Co 17). Accor Heritage P	a desktop revie unty Endangere ding to the IDI	w and the RFI reported, Threatened and NR-DFW early coordinates has been checkers.	ort (Appendi Rare (ETR) ordination re	x E, page 1) compl Species List has be sponse letter dated	eted by Michael een checked and d June 19, 2019	Baker on C is included (Appendix	ctober 11, 2019, the IDN in Appendix E, pages 14 C, page 19), the Natu animal species have be	to ral
species lis sodalis) ar plexippus)	t was generate nd the federally was listed as a and USFWS di	d (Appendix C, pa threatened northe candidate species	ge 51). The rn long-eare however no	e project is within r ed bat (NLEB) ( <i>My</i> critical habitats are	ange of the fed- rotis septentrional located within th	erally endar alis). The l e project are	PaC) portal, and an officingered Indiana bat ( <i>Myo</i> Monarch Butterfly ( <i>Dana</i> ea. In addition, coordinatict ct qualifies for the USFV	tis us on
dated May (FTA), and project was reviewed a received fr Minimization	2016 (revised USFWS. An erest found to "Marand verified the com USFWS with the computer of the	February 2018), be ffect determination of Affect Not Likely effect finding on E thin the 14-day rev MMs) that are appli	etween FHW key was con to Adversely December 22 view period; cable to this	/A, Federal Railroa inpleted on Decemb / Affect" the Indiana 2, 2021 and reques therefore, it was c project include: Ge	d Administration er 21, 2021, and a bat and/or the sted USFWS's reconcluded they coneral AMMs, Light	(FRA), Fed based on the NLEB (App eview of the oncur with the onting AMMs.	ern long-eared bat (NLE) leral Transit Administrati ne responses provided, t endix C, page 36). INDO finding. No response w he finding. Avoidance a and Tree Removal AMM ion of this EA document.	on he OT as nd //s.
Structure A check for Environme	Assessment by the presence of	a qualified individua of bats or birds. If nust be contacted	l must comp	leted prior to demo ats or birds are de	lition of any struction of any struction of any struction of any struction of the struction of any struction	cture. Inspec ng this insp	lition of any structure: E tion of the structure shou ection, the INDOT Distr vironmental Commitmer	uld ict
amended.		on on endangered					dangered Species Act, e changed, USFWS will	
	Project located Karst features i Oil/gas or explo	ineral Resources within the Potential dentified within or a ration/abandoned v	djacent to th vells identifie	e project area d in the project area	a N/A	Yes	No X X X	
Dai	le Kaisi Siuuy/r	report reviewed by	INDOT EVVE	O (II applicable).	N/A			
This is	page 21 of 41	Project name: _	Hively Aver	ue Overpass		Date:	November 30, 2022	

County	Elkhart	Route	East Hively Avenue	Des. No.	1801933	
area (from l were identif	RFI). Discuss response red fied and if impacts will occu t was completed and result	ceived from IGWS co	a of Indiana and if any karst i ordination. Discuss if any m pacts will occur to any karst i n must comply with the curre	ines, oil/gas, or exp features. Include d	loration/abandon scussion of karst	ed wells
Protection B, page 2) early coor features e liqueficatio and grave sand or g adjacent to	of Karst Features during R and the RFI report (Apper dination response dated exist in the project area (a on protentional, floodway; r resource; and abandone ravel sites within or adjace	Project Development and the project Development and the project Development and the project are projec	de the designated karst reg and Construction. According are no karst features identif ndiana Geological and Wat ). IGWS identified that ther luding moderate potential fo sand gravel pits. The featu a. The RFI report did not in sponse from IGWS has bee	to the topo map of ied within or adjace er Survey (IGWS) re are geological har bedrock resource res will not be affe adicate any mining/	the project area at to the project a did not indicate azards including and high potenti cted because the mineral resource	(Appendix area. In the that karst moderate al for sand ere are no s within or
SECTION	N C – OTHER RESOUR	CES				
Dr	inking Water Resources Wellhead Protection Area Source Water Protection A Water Well(s) Urbanized Area Boundary Public Water System(s)	Area(s)	Presence X X	Yes X	Cts No X	
ls:	the project located in the S	t. Joseph Sole Sourc	e Aquifer (SSA):	Yes	No	

If Yes, is the FHWA/EPA SSA MOU Applicable? If Yes, is a Groundwater Assessment Required?

This is page 22 of 41 Project name: Hively Avenue Overpass Date: November 30, 2022

Version: April 2021

		Indiana Depa	rtment of Transpor	rtation	
County	Elkhart	Route	East Hively Avenue	Des. No.	1801933
coordination	responses and any mitig	cuss each topic below. ation commitments. F	Provide details about imp Reference responses in the	acts and summarize Appendix.	resource-specific
by Michael Aquifer, the Understand additional project info completed	onmental Protection Agen I Baker. The proposed pro e only legally designated a ding (MOU) is applicable project information (Appo prmation as the project p	oject is located in Elkh sole source aquifer in to this project (Appe endix C, page 25). Corogresses including of The INDOT/EPA MOU	nart County, which is located the state of Indiana. The Electric Landix L, page 1). The USE coordination is on-going with coordination of the Phase I states the following that the	d within the area of PA/INDOT Sole Sour PA/INDOT Sole Sour PA responded on Mathematics that the USEPA abou II Environmental Sit	accessed on May 23, 2019 the St. Joseph Sole Source ace Aquifer Memorandum of May 23, 2019 asking about the project and providing e Assessment (ESA) once esult in one of the following
significa designe projects	ant hazard to public health re) that no further assessr s within the SSA, INDOT a	n, EPA intends to informent or evaluation is read to FHWA agree to re	equired under the SSA prog	cant for FHWA feder gram. Prior to federal o confirm that either t	al-aid highway project or its
public h	ealth, EPA intends to info	rm the requestor (e.g.	sult in contamination of the , applicant for FHWA feder <i>pact Assessment</i> is require	al-aid highway projed	
	that any contamina	ation of the SSA will no	and FHWA plan to discuss ot create a significant haza ect and monitor to ensure t	rd to the public health	
continued		of the Phase II ESA. TI			ime. They have requested firm project commitment in
The Indian (http://www within a W project is r	v.in.gov/idem/cleanwater/ ellhead Protection Area o	nental Managements \ pages/wellhead/) was r Source Water Area.	Wellhead Proximity Determ accessed on May 23, 2019 In an early coordination let is located close to a wellhe	by Michael Baker. T ter dated June 12, 20	019, IDEM stated the
(https://ww the IDNR the project	— Department of Natural Inv.in.gov/dnr/water/3595.Invater well viewer map but construction limits; there we determined during the Inverse we were the second	ntm) was accessed on it were not field identi fore, there are likely no	fied. The physical address o wells located within the p	of the owner addres	blidated wells are shown on as locates the wells outside e, no impacts are expected. be included in the appraisal
Based on Urban Are		early coordination let	ter was sent on May 23,		this project is located in an t County Stormwater MS4
the 2019 E public wate utility reloc	a desktop review, a site v Ingineer's Report, and rever er system belongs to the	view of the plans in Ap City of Elkhart. Coord waterlines and mains	opendix B, this project is loo lination with the City of Elk that will be within the con	cated where there is thart had occurred the	area (Appendix B, page 4), a public water system. The proughout the project for all the Hively Avenue Overpass.

This is page 23 of 41 Project name: Hively Avenue Overpass Date: November 30, 2022

Version: April 2021

County	Elkhart	Route	East Hively Avenue	Des. No.	1801933
					Impacts
FI	oodplains			Ye	es No
	Project located within a regula	ited floodplain			_
	Longitudinal encroachment				<u> </u>
	Transverse encroachment	40001 / /			
	Homes located in floodplain w	itnin 1000° up/dov	wnstream from project		
lf :	applicable, indicate the Floodpl	ain Level?			
Le	evel 1 Level 2	Level	3 Level 4	Level 5	
according t during desi The India	NR Floodway Information Porta to the classification system. If e ign to insure consistency with the na Department of Natural Resc	encroachment on ne local flood plair ources Indiana Flo	a flood plain will occur, n planning. odway Information Port	coordinate with the Lo	cal Flood Plain Administrator
regulatory	maps.dnr.in.gov/appsphp/fdms / floodplain as determined from s for the implementation of 23 C	approved IDNR	floodplain maps (Apper	ndix F, page 1). There	project is not located in a fore, it does not fall within the
Flood Inst FEMA mate coordinate applicabili floodplain part of yo	CE response dated June 14, urance Rate Map database incapping is for flood insurance pue the grade separation proposity of a floodplain permit prior management regulations and ur project would impact the floompacts associated with use of the surance of the sura	dicates that the p rposes, it does no al with local offic r to construction. acts, such as the odplain, you shoul	roject site is not within it address all floodplains ials and with the Indiar This coordination wo Indiana Flood Control	a Federally mapped f s, especially smaller or na Department of National build help ensure com Act (IC 13-2-22). If yo	loodplain (Enclosure). As the nes. We recommend that you ural Resources regarding the upliance with local and state ou obtain information that any
	ponded to early coordination or red by the Division of Water is				nder the regulatory programs
			_		
_			<u>Pre</u>	<u>sence</u>	<u>Impacts</u>
Fa	armland		Г		<u>res</u> <u>No</u>
	Agricultural Lands				
	Prime Farmland (per NRCS)				
	Total Points (from Section VII o	of CPA-106/AD-10	006*)		
	*If 160 or greater, see CE Manual t				
considered					
there is no project are	a desktop review, a site visit on a land that meets the definition ea. The requirements of the FF sent on May 23, 2019 to Nature	of farmland unde PPA do not apply	r the Farmland Protection to this project; therefore	on Policy Act (FPPA) w , no impacts are expe	vithin or adjacent to the
	sponded to early coordination o (Appendix C, page 24).	n November 1, 20	021 stating that the prop	osed project will not c	ause a conversion of prime
	04 644 = 1			_	
I his is	s page 24 of 41 Project name	e: <u>Hively Aven</u>	ue Overpass	Date	e: November 30, 2022

County	Elkhart	Route E	East Hively	Avenue Des	s. No.	1801933
SECTION	N D – CULTURAL RESOURCES					
Mi	Category(ies	) and Type(s	6)	INDOT Ap	proval [	Date(s) N/A
Fu	III 106 Effect Finding  No Historic Properties Affected	No A	Adverse Effe	ect Adverse	Effect	
Eli	igible and/or Listed Resources Pres NRHP Building/Site/District(s)		naeology	NRHP B	ridge(s)	
Do	APE, Eligibility and Effect Determinat 800.11 Documentation Historic Properties Report or Short R Archaeological Records Check and A Archaeological Phase Ia Survey Reportation Archaeological Phase Ic Survey Report Other:	eport ssessment ort	X X X	ESD Approval Date(s) 10/5/2021 10/5/2021 3/19/2021 3/23/2021 & 10/5/2021		Approval Date(s) 10/27/2021 10/27/2021 4/15/2021 2021 & 10/27/2021
	Memorandum of Agreement (MOA)			MOA Signature Dates (	List all s	ignatories)

This is page 25 of 41 Project name: Hively Avenue Overpass Date: November 30, 2022

Version: April 2021

County	Elkhart	Route	East Hively Avenue	Des. No.	1801933	
--------	---------	-------	--------------------	----------	---------	--

If the project falls under the MPPA, describe the category(ies) that the project falls under and any approval dates. If the project requires full Section 106, use the headings provided. The completion of the Section 106 process requires that a Legal Notice be published in local newspapers. Please indicate the publication date, name of the paper(s) and the comment period deadline. Include any further Section 106 work which must be completed at a later date, such as mitigation from a MOA or avoidance commitments.

Section 106 of the National Historic Preservation Act of 1966 (NHPA) requires that federal agencies identify and assess the effects of federal projects, programs, and actions on historic resources. This includes projects that are supported by federal funds. The Section 106 process was managed by SJCA Inc. (formerly Green 3, LLC), who is listed on the IDNR Department of Historic Preservation and Archaeology's Roster of Qualified Professionals.

Area of Potential Effect (APE): According to 36 FCR 800.16(d), the APE is defined as "the geographic area or areas within which an undertaking may directly or indirectly cause alterations in character or use of historic properties, if any such properties exist. The APE is influenced by the scale and nature of an undertaking and may be different for different kinds of effects caused by the undertaking." The APE for this project includes all properties adjacent to the project and those with a proximate viewshed of the project. The dimensions of the above-ground APE were defined by the new bridge construction over the railroad tracks, realignment of Hively Avenue, urban residential development, and mature vegetation. The APE measures approximately 0.72 mile long and 0.42 mile wide. The archaeological APE consists of all proposed new, temporary, or existing right-of-way as well as any additional areas of investigation beyond it (Appendix D, page 16). Refer to Appendix D, page 49 to 50 for aerial maps of the APE.

**Coordination with Consulting Parties**: On June 8, 2020, the following parties were sent early coordination letters and invitations to become Consulting Parties as shown in Table 6 (Appendix D, pages 25 to 32).

Table 6. Consulting Parties List

Consulting Party	Respond to Invitation?
Elkhart County Historian	No
Elkhart County Historical Museum	No
Elkhart Historic and Cultural Preservation Commission	No
Michiana Area Council of Governments	No
Elkhart County Commissioners	No
Elkhart Street Department	No
Indiana Landmarks, Northern Regional Office	No
Mayor of Elkhart	No
Forest County Potawatomi Community	Yes to becoming a Consulting Party on 7/8/2020
	(Appendix D, page 37 to 38)
Eastern Shawnee Tribe of Oklahoma	Yes to becoming a Consulting Party on 11/10/2021
	(Appendix D, page 6 to 7)
Miami Tribe of Oklahoma	Yes to becoming a Consulting Party on 6/23/2020
	(Appendix D, page 34)
Peoria Tribe of Indians of Oklahoma	Yes to becoming a Consulting Party on 10/7/2021
	(Appendix D, page 5)
Pokagon Band of Potawatomi Indians	Yes to becoming a Consulting Party on 4/23/2021
	(Appendix D, page 46)
Delaware Nation of Oklahoma	No

**Note:** The IDNR State Historic Preservation Officer (SHPO) is an automatic Consulting Party. FHWA is the lead federal agency and INDOT CRO is the acting representative of the FHWA.

The Miami Tribe of Oklahoma replied on June 23, 2020 (Appendix D, page 33) and accepted the invitation to be a consulting party. They stated the Miami Tribe offers no objection to the project and they are not aware of existing documentation directly linking a specific cultural site to the project.

SHPO responded on July 7, 2020 (Appendix D, page 34 to 35) and stated they were unaware of any other parties who should be invited to participate in the Section 106 consultation beyond those whom INDOT had already invited. The agency also advised that, should any potentially historic property be identified and possibly impacted, the owners of said property should be added to the early coordination list. SHPO staff also requested to know which "of the invited consulting parties have accepted the invitation."

The Forest County Potawatomi Community replied on July 8, 2020 (Appendix D, page 36 to 37) and accepted the invitation to be a consulting party. They stated they would like to review the archaeological report associated with the project.

The Pokagon Band of Potawatomi Indians, the Peoria Tribe of Indians of Oklahoma, and the Eastern Shawnee Tribe of Oklahoma

This is page 26 of 41 Project name: Hively Avenue Overpass Date: November 30, 2022

Version: April 2021

County	Elkhart	Route	East Hively Avenue	Des. No.	1801933	

did not respond during the 30-day comment period; however, they did respond to the Archaeological Report on April 23, 2021 (Appendix D, page 46) and the Addendum to the Archaeological Report on October 7, 2021 (Appendix D, pages 5) and November 10, 2021 (Appendix D, pages 6 to 7), respectively. See the Archaeology subsection for more information.

**Archaeology**: SJCA Inc. prepared a Phase Ia Archaeological Literature Review and Reconnaissance Survey (Jackson, March 2021). The report was approved by INDTO CRO and distributed to participating tribes and SHPO for review on March 24, 2021 (Appendix D, pages 40 to 42). The investigation identified two sites within the project area. Both sites were historic scatters that date to the early and mid-to-late 20<sup>th</sup> century, respectively. It was determined neither site provided information that would enhance understanding of the 20<sup>th</sup> century history of the region; therefore, both sites failed to meet the minimum criteria for placement on the NRHP. The report recommended that the project be allowed to proceed and planned (Appendix D, pages 51 to 54).

SHPO concurred with the findings in the report in their letter dated April 15, 2021 (Appendix D, pages 43 to 44). SHPO agreed no further work would be required "with the exception of the parcel within 'Lot 9' that was not surveyed due to lack of landowner permission" and that they would review the results of the additional survey if work could be completed.

The Pokagon Band of Potawatomi Indians replied on April 23, 2021 (Appendix D, page 45) and stated that they had determined "there will be No Historic Properties in Area of Potential Effects (APE) significant to the Pokagon Band of Potawatomi Indians." They additionally requested that if any archaeological resources are discovered during construction, their agency is contacted. No other Consulting Parties provided a response regarding archaeology.

SJCA Inc. completed the Addendum to the Archaeological Report (Jackson, August 2021). The Addendum to the Archaeological Report examined Lot 9, which had been bypassed during the original investigation due to a lack of landowner permission, as well as additional temporary right-of-way and a truck route having been added after the original survey. The addendum was approved by INDOT CRO on October 5, 2021 and distributed to participating tribes and SHPO for review on October 6, 2021. The investigation identified one site within the project area. The site was historic scatter that dated to the mid-20<sup>th</sup> century. It was determined the site would not provide information that would enhance understanding of the 20<sup>th</sup> century history of the region; therefore, the site failed to meet the minimum criteria for placement on the NRHP. The report recommended that the project be allowed to proceed as planned (Appendix D, pages 54 to 55).

SHPO concurred with the findings of the addendum in their letter dated October 27, 2021 (Appendix D, pages 2 to 3). SHPO agreed no further archaeological work would be necessary.

The Peoria Tribe of Indians of Oklahoma replied on October 7, 2021 (Appendix D, page 5) and stated they had no "documentation directly linking Indian Religious Sites to the newly proposed project location" and that they were unaware of any cultural items or artifacts covered under the NAGPRA associated with the project site. The Peoria Tribe stated they therefore had no objection to the project.

The Eastern Shawnee Tribe of Oklahoma replied on November 10, 2021 (Appendix D, pages 6 to 7) and stated their ancestors previously occupied the project area; however, they determined that the project proposed "No Adverse Effect or endangerment to known sites of interest" to the Eastern Shawnee Tribe. They requested that if any archaeological resources are discovered during construction, their agency is contacted. No other Consulting Parties provided a response regarding archaeology.

**Historic Properties**: SJCA Inc. prepared the HPSR for this project (Wood, March 2021). The report concluded the APE contains no properties listed in the NRHP and that no resources were eligible for listing in the NRHP (Appendix D, pages 48 to 49). INDOT CRO approved the HPSR for distribution to SHPO and Consulting Parties on March 19, 2021, and the HPSR was forwarded to SHPO and Consulting parties on March 24, 2021. The SHPO responded to the HPSR mailing on April 15, 2021, stating that the agency agrees with the consultant's conclusions that there are no properties listed or eligible for the NRHP within the project APE (Appendix D, pages 44 to 45). No other Consulting Parties provided a response regarding the HPSR.

**Documentation Findings**: A Finding of "No Historic Properties Affected" for this project was approved by INDOT CRO for distribution to Consulting Parties and SHPO on October 5, 2021 (Appendix D, pages 15 to 20). There were changes to the project scope after the HPSR had been approved and distributed to Consulting Parties. These changes were documented in the 800.11 distribution letter, and the updated historic properties findings were added to the 800.11 documentation. The findings of the HPSR were not changed and no listed or eligible properties were found within the project APE (Appendix D, pages 19 to 20).

The Effect Finding documentation was provided to SHPO and Consulting Parties on October 6, 2021 (Appendix D, pages 9 to 14). SHPO concurred with the "No Historic Properties Affected" finding in their letter dated October 27, 2021 (Appendix D, pages 2 to 3). No other responses from Consulting Parties were received.

This is page 27 of 41 Project name: Hively Avenue Overpass Date: November 30, 2022

Version: April 2021

te East Hively Avenue	Des. No. <u>1801933</u>
9, 2021. No comments were tice and the affidavit of public	received during the public comment period, which cation appear in Appendix D, pages 22 to 23.  er Section 106 have been fulfilled.
CTION 6(f) RESOURCES	
Presence Use Yes X X  X  —————————————————————————————	No X X X
Evaluations Prepared	
X	
	the finding and opportunity to 9, 2021. No comments were tice and the affidavit of public possibilities of the FHWA under the service of the service of the FHWA under the service of the service of the service of the FHWA under the service of the

This is page 28 of 41 Project name: <u>Hively Avenue Overpass</u> Date: <u>November 30, 2022</u>

Version: April 2021

		Indiana Depa	artment of Transp	ortation		
County	Elkhart	Route	East Hively Avenue	Des. No.	1801933	
must be inc		ummarized below.	Discuss proposed altern	atives that satisfy the re	nal Section 4(f) documentation equirements of Section 4(f). 74.13 - Exceptions.	
Section 4( funded tra parks, rec	f) of the U.S. Department of insportation facilities unless	of Transportation Active there is no feasible fowl refuges, and	ct of 1966 prohibits the u de and prudent alternati	se of certain public an ve. The law applies t	d historic lands for federally o significant publicly owned ardless of ownership. Lands	
is one pot	ential 4(f) resource located Michael Baker, there are t	vithin the 0.5 mile s	earch radius. According	to additional research	(Appendix E, page 1), there and by the site visit on June ol, located within or adjacent	
exception		ment activities und	er 23 CFR 774.13(d) wh	nich is temporary occu	t qualifies for a Section 4(f) pancies of land that are so be satisfied:	
cl	) Duration must be tempora nange in ownership of the la 2) Scope of the work must b	nd;			nd there should be no he Section 4(f) property are	
m (3 fe (4 th	ninimal; B) There are no anticipated patures, or attributes of the p	permanent adverse property, on either a be fully restored, <i>i</i> . project; and	physical impacts, nor wil temporary or permanent e., the property must be	there be interference basis; returned to a condition	with the protected activities,	
The entire MapleHea to be ope ownership anticipated trail utilizing the propos	rt Trail, due to the realignmen in Phase 2 and Phase 3 of the MapleHeart Trail d, and the condition will be a local side streets. The Mased project and temporary of	ent of Hammond/St of the project. A p will remain under at least as good as OT for the trail deto ccupancy of the Ma	erling Avenue, will occur edestrian detour route we the jurisdiction of the Cothat which existed prior to ur will be provided in the pleHeart Trail in a letter seen the court will be the seen the court will be provided in the pleHeart Trail in a letter seen the court will be the seen the court will be provided in the pleHeart Trail in a letter seen the court will be the court will be provided in the court will be provided	in Phase 1 of the proje ill be provided for eac city of Elkhart. No ad to the project or better. Stage 3 plans. The C signed April 5, 2022 (A		
of perman will not be recreation any conce The project included a	Monger Elementary School is a public school located at the west end of the project. The project will require approximately 0.11 acre of permanent ROW from a maintained lawn area of the school's parking lot (Appendix B, page 8). The parking lot spaces and use will not be impacted. Section 4(f) applicability would not apply to this portion of the school as its primary function is not for public recreation. The project team coordinated with Elkhart Community Schools to discuss the project, anticipated impacts, and address any concerns (Appendix G, page 126). The school district stated they prefer 8 feet sidewalks for maintenance and snow removal. The project team will incorporate this request in the plans and provide an 8 feet sidewalk within the vicinity of the school. This is included as a project commitment. All applicable recommendations are included in the Environmental Commitments section of this EA document.					
Se	ction 6(f) Involvement		!	Presence .	Use Yes No	
Se	ction 6(f) Property				Yes No	

Version: April 2021

Date: November 30, 2022

Hively Avenue Overpass

This is page 29 of 41

Project name:

County Elkhart	Route	East Hively Aver	Des. No.	1801933
Discuss Section 6(f) resources presen will occur, discuss the conversion appr		uss if any conversi	on would occur as a result o	of this project. If conversion
The U.S. Land and Water Conserva created to preserve, develop, and as of lands purchased with LWCF monie	ssure accessibility to	outdoor recreation		
A review of 6(f) properties on the IND of these properties are located within				
SECTION F – Air Quality				
STIP/TIP and Conformity State Is the project in the most curred in the project located in an MI Is the project in an air quality If Yes, then:  Is the project in the most of Is the project exempt from If No, then:  Is the project in the Trad Is a hot spot analysis residue.	ent STIP/TIP? PO Area? non-attainment or maturent MPO TIP? conformity? nsportation Plan (TP		Yes No X X X X X X X X X X X X X X X X X	
Location in STIP:  Name of MPO (if applicable):		-	Within the Michiana Area C Governments (MACOG) TI has been directly incorpora 2026 STIP Michiana Area Council of G MACOG	P on page 1, which ted into the FY 2022-
Location in TIP (if applicable)	:	_	2022-2026 TIP (Appendix I	1, page 5)
Level of MSAT Analysis requi	ired?			
Level 1a X Level 1b	Level 2	Level 3	Level 4 Level 5	
Describe if the project is listed in the S located. Indicate whether the project is the TP and TIP. Describe if a hot spot.  This project is included in the Fiscal page 5).  The project is located in Elkhart Cc IDEM's website: <a href="https://www.in.gov/ibut">https://www.in.gov/ibut</a> is being evaluated for conformity Protection Agency, Et. Al. Decision). plan: <a href="https://www.in.gov/ibut">Michiana on the Move: Transpot</a> Implementation Plan (SIP). Therefore This project is a type qualifying as a conformity rule under 40 CFR 93.126	s exempt from a configuration (FY) 2022-2020 exempt, which is curred dem/sips/nonattainment of the project's design that it is conformity required to the co	ormity determination and the MSAT Level 6 MACOG Transportation in non-attainment-status-of-count of 16, 2018, South (in concept and scoped the Transportation irrements of 40 CFI in (Group 1) under	n. If the project is not exemple.  ortation Improvement Progreent for 1-Hour Ozone and ies/. The Ozone 8-hour states are accurately reflected in Improvement Plan (TIP) at 93 have been met.  23 CFR 771.117 (c), or exemple.	ram (MPO TIP) (Appendix H,  8-Hour Ozone according to andard was revoked in 2015 tent District V. Environmental in both the MACOG regional and both conform to the State
This is page 30 of 41 Project n	ame: <u>Hively Aver</u>	nue Overpass	Date	e: November 30, 2022

Des. No. 1801933 A30

Version: April 2021

IIIu	iana Depa	artment of Transpor	tation	
County Elkhart	Route	East Hively Avenue	Des. No.	1801933
SECTION G - NOISE				
Noise Is a noise analysis required in accord Date Noise Analysis was approved/to		·	is traffic noise policy	Yes No
Describe if the project is a Type I or Type III p were identified. If noise impacts were identified. A Noise Technical Report was conducted by performed. Seven existing ambient measure criteria. A total of 128 location sites represoral ternatives. Existing modeled Leq noise lesseven receptors that approach or exceed to These locations consisted of seven reside identification of 10 residences that approach. The analysis summary predicted 14 total im INDOT's criteria for "feasibility". Therefore, final determination on noise abatement will analysis will be performed as applicable to theight), and the optimal barrier location for a This noise analysis was based on preliminar technically sufficient (Appendix I, page 52).	d, describe if by Michael Barements were senting 128 evels ranged the applicable ential land us and or exceed apacts (14 NA no barriers ar I be made du to more accumy potential rry design criters ar ty design criters ar the made du to more accumy potential rry design criters ar the made du to more accumy potential rry design criters ar the made du to more accumy potential rry design criters ar the made du to more accumy potential rry design criters ar the made du to more accumy potential rry design criters ar the made du to more accumy potential rry design criters ar the made du to made	abatement is feasible and maker on May 24, 2021 (Apperent of the ambreceptors were modeled for from 41.6 dBA to 68.7 dBA in NAC criteria as defined in the seas. An evaluation of the death of the NAC criteria.  AC and zero substantial increase proposed to be carried for the final design phase trately determine barrier propose barriers that may be reserta. INDOT reviewed the notated to the season of the sea	peasonable and included pendix I, page 1). A bient levels approach or the existing, design (Interior; 29.5 dBA in the INDOT Traffic Idesign year No Build pease impacts). There orward as a result of the of the project. At serformance, barrier of the commended for noise pisse analysis on May 2	e a statement of likelihood.  Type I noise analysis was ned or exceeded the NAC n year build and no-build to 32.3 dBA). There were Noise Analysis Procedure. If scenario resulted in the were no barriers that met this preliminary analysis. A such time, additional noise characteristics (length and e abatement.
has been determined that conditions have cas to whether it is feasible and reasonable. this document.	changed and	noise impacts are identified	, noise abatement wi	I be evaluated at that time
SECTION H - COMMUNITY IMPACTS				
Regional, Community & Neighborl Will the proposed action comply with Will the proposed action result in sub Will the proposed action result in sub Will construction activities impact cor Does the community have an approv If No, are steps being made to ac Does the project comply with the tran	the local/regiostantial impaistantial impaimmunity ever yed transition dvance the co	ional development patterns cts to community cohesion? cts to local tax base or prop its (festivals, fairs, etc.)? plan? immunity's transition plan?	erty values?	Yes No X X X X X X X X

Date: November 30, 2022 This is page 31 of 41 Project name: Hively Avenue Overpass

Version: April 2021

County	Elkhart	Route	East Hively Avenue	Des. No.	1801933	

Discuss how the project complies with the area's local/regional development patterns; whether the project will impact community cohesion; and impact community events. Discuss how the project conforms with the ADA Transition Plan.

As with any proposed major infrastructure improvement, the community and, specifically, adjacent property owners and occupants will experience some degree of direct, indirect, and cumulative impacts.

Residential property impacts will require land acquisition and relocation assistance. To further address this issue, a draft Conceptual Stage Relocation Study (CSRS) has been prepared (Appendix N, page 1). There are also business impacts including the proposed relocation of the Speedwash Laundromat, Hunter's Restaurant, a Kentucky Fried Chicken, 7-11 gas station, all resources that are utilized by the community. In addition, there are two growing businesses Pavel's Auto and Moreno's Roofing that will be relocated. These businesses will most likely not be able to be relocated within the project vicinity. In addition, direct access from Homer Avenue to Hively Avenue will be cut off and a cul-de-sac will be added at the north end of Homer Avenue.

Elkhart County has an approved ADA transition plan viewable online at <a href="http://www.elkcohwy.org/resources/ada/ada-transition-plan/">http://www.elkcohwy.org/resources/ada/ada-transition-plan/</a>. The City of Elkhart has an approved ROW ADA Transition Plan, which is viewable online at <a href="https://elkhartindiana.org/wpfd\_file/right-of-way-ada-transition-plan/">https://elkhartindiana.org/wpfd\_file/right-of-way-ada-transition-plan/</a>. The project is in compliance with both the County and City's ADA transition plans.

An event calendar was viewed on Elkhart Counties website <a href="https://www.visitelkhartcounty.com/events/">https://www.visitelkhartcounty.com/events/</a>. Close coordination had been conducted with the City of Elkhart about the timing of construction and any community events that may be planned. In addition, the City of Elkhart upcoming events calendar was viewed on the City's main website page <a href="https://elkhartindiana.org/">https://elkhartindiana.org/</a>. No community events are planned for the immediate project area during the time of construction. Therefore, impacts to community events are not expected.

The project is located within a Tax Increment Financing (TIF) District (Appendix K, page 8). The condensed TIF has 2,796 parcels and the total revenue of this TIF is approximately 1.9 million. The project will impact 17 parcels which is 0.61% impact to the total parcels within the consolidated TIF. The project will create a loss of approximately \$47,671 (total tax collected from parcels) which is 2.51% loss of the total revenue (Appendix K, page 9). Coordination was conducted with the City of Elkhart Assistant Director for Economic Development and the TIF Infrastructure Project Supervisor. They provided the following information (Appendix K, page 10):

- · Project has long term positive impact for both residential and commercial uses in that it reduces congestion and traffic backup in this corridor.
- · The loss of residential parcels with respect to their contribution to TIF increment will be negligible.
- · Local commercial businesses that are displaced have ample opportunities to relocate within the corridor.
- · The short-term disruption of traffic flow is manageable and not deemed to be an impediment to economic development.

The proposed project has numerous benefits to the community. The bridge overpass will alleviate the at-grade crossing of Hively Avenue and the Norfolk Southern Railroad tracks and allow vehicular traffic, bicycle and pedestrian movements and trains to move independent of one another. This will reduce congestion and improve mobility and overall travel reliability within the project area. The sidewalk network will be greatly improved; new, connected, ADA compliant sidewalks along Hively Avenue and adjacent side streets, Main Street, Roosevelt Avenue, and Hammond Avenue allow a connection to Monger Elementary School, El Rosal supermarket, churches, residential and businesses; an overall benefit to the community. The sidewalk improvements in the vicinity of Monger Elementary are consistent with Safe Routes to School goals identified in local plans. The improved sidewalks also provide connectivity to the MapleHeart Trail which is lacking in the existing condition; this will also improve neighborhood connectivity to the Environmental Center. The City of Elkhart has also committed to adding new signage for the Environmental Center (located outside of the Study Area) which has been added as a project commitment. All applicable recommendations are included in the Environmental Commitments section of this EA document.

Pedestrian access to the transit stop will be improved with ADA compliant sidewalk and may be further enhanced by the proposed green space located between the mainline of the new roadway and bridge and the connection back to Hively on the westside. The MOT of the preferred alternative keeps the existing Hively Avenue roadway open throughout most of the project construction and will only be closed for a few months during construction.

This is page 32 of 41 Project name: <u>Hively Avenue Overpass</u> Date: <u>November 30, 2022</u>

Version: April 2021

County	Elkhart	Route	East Hively Avenue	Des. No.	1801933	

#### **Public Facilities and Services**

Discuss what public facilities and services are present in the project area and impacts (such as MOT) that will occur to them. Include how the impacts have been minimized and what coordination has occurred. Some examples of public facilities and services include health facilities, educational facilities, public and private utilities, emergency services, religious institutions, airports, transportation or public pedestrian and bicycle facilities.

Based on a desktop review, the aerial map of the project area (Appendix B, page 4) and the RFI report (Appendix E, page 1), there are thirteen (13) facilities located within the 0.5 mile of the project. That number was updated to four (4) facilities by the site visit on June 5, 2020 by Michael Baker. The project area includes two (2) religious facilities, Zion Missionary Church and El Divino Redentor, one (1) school, Monger Elementary School, and one (1) trail, MapleHeart Trail. The project will temporarily impact these resources with minor inconveniences during construction. Access will be maintained to the churches and school throughout construction although alternate detour routes may need to be used. A detour route will be provided for pedestrians, bicyclists, and for the trail. Coordination with these facilities has occurred throughout the project.

Overall, the project will improve connectivity within the project area to these facilities. The ADA compliant sidewalks will provide improved pedestrian connections to the churches, school, and trail. The sidewalk improvements in the vicinity of Monger Elementary are consistent with Safe Routes to School goals identified in local plans including the Michiana Area Council of Governments (MACOG) <u>Michiana on the Move: Transportation Plan 2045</u>. The reduction in traffic backups should also improve access points to these facilities.

Early coordination letters were sent on May 23, 2019 by Michael Baker to the City of Elkhart Public Works and Utilities Department, Office of the Mayor of Elkhart, Elkhart County Surveyor, Elkhart County Planning and Development, Elkhart County Parks and Recreation, Elkhart County Stormwater, Elkhart County Highway Department, Greater Elkhart Chamber of Commerce, and Monger Elementary School. The ROW Engineer from the City of Elkhart Public Works and Utilities responded (Appendix C, page 34). No other responses were received. A City of Elkhart Executive Briefing was held on June 22, 2021 with the City of Elkhart and the Mayor to discuss the preferred alternative. This meeting identified additional information such as traffic flow exhibits that were shown during the PIM #3.

In addition to early coordination letters, draft CSRS and KTM's held with owners, residents and businesses being impacted by the project, the project team met with Elkhart Community Schools and the El Rosal local supermarket to discuss the project, anticipated impacts, and address any concerns (Appendix G, page 122). The school district stated they would prefer 8 feet sidewalks for maintenance and snow removal. The project team is incorporating this request in the plans and will provide an 8 feet sidewalk within the vicinity of the school. This is included as a project commitment. It was discussed with El Rosal that there will be minor impacts to their parking lot. There will be continued coordination over reconfiguring and restriping the parking lot. This is included as a project commitment.

It is the responsibility of the project sponsor to notify school corporations and emergency services at least two weeks prior to any construction that would block or limit access. All applicable recommendations are included in the Environmental Commitments section of this EA document.

Environmental Justice (EJ) (Presidential EO 12898)
During the development of the project were EJ issues identified?
Does the project require an EJ analysis?
If YES, then:

Are any EJ populations located within the project area? Will the project result in adversely high and disproportionate impacts to EJ populations?

Yes No X X

X

This is page 33 of 41 Project name: Hively Avenue Overpass Date: November 30, 2022

Version: April 2021

County	Elkhart	Route	East Hively Avenue	Des. No.	1801933	

Indicate if EJ issues were identified during project development. If an EJ analysis was not required, discuss why. If an EJ analysis was required, describe how the EJ population was identified. Include if the project has a disproportionately high and adverse effect on EJ populations and explain your reasoning. If yes, describe actions to avoid, minimize and mitigate these effects.

Under FHWA Order 6640.23A, FHWA and the project sponsor, as a recipient of funding from FHWA (in this case the potential for federal funding in the future), are responsible to ensure that their programs, policies, and activities do not have a disproportionately high and adverse effect on minority or low-income populations. For this initial analysis the project Study Area was used (Appendix B, page 4).

Potential EJ impacts are detected by locating minority and low-income populations relative to a reference population to determine if populations of EJ concern exist and whether there could be disproportionately high and adverse impacts to them. The reference population may be a county, city or town and is called the community of comparison (COC). In this project, the COC is Elkhart County. The community that overlaps the Study Area is called the affected community (AC). In this project, the AC is Census Tract 19.01, Block Group 5 and Census Tract 21.02, Block Group 1 and 3. AC has a population of concern for EJ if the population is more than 50% minority or low-income or if the low-income or minority population is 125% of the COC. Data from the 2019 American Community Survey (ACS) 5-Year Estimates was obtained from the US Census Bureau Website <a href="https://data.census.gov/cedsci/">https://data.census.gov/cedsci/</a> on October 18, 2021 by Michael Baker. The data collected for minority, Hispanic and low-income populations within the AC are summarized in Table 7. Michael Baker also provided further analysis for Limited English-Speaking Households and Spanish Speaking Households within the ACs compared to the COC.

Table 7. Hively Avenue Overpass Environmental Justice AC comparison to COC

Hively Avenue Overpass EJ Analysis		•		
Census Bureau 2018 ACS 5-Year Estimates Information	COC Elkhart County, Indiana	AC-1 Block Group 1, Census Tract 21.02, Elkhart County, Indiana	AC-2 Block Group 3, Census Tract 21.02, Elkhart County, Indiana	AC-3 Block Group 5, Census Tract 19.01, Elkhart County, Indiana
Minority Population EJ Analysis				
Minority Population (Non-white)	26,017	177	1,145	82
Percent Minority	12.72%	13.76%	40.92%	7.35%
125% of COC	15.90%	AC > 125% COC?		
Minority Population of EJ Concern?		No	Yes	No
Hispanic Population EJ Analysis		_		
Hispanic Population	32,583	851	470	40
Percent Hispanic	15.93%	66.17%	16.80%	3.59%
125% of COC	19.91%	AC > 125% COC?		
Hispanic Population of EJ Concern?		Yes	No	No
Low Income Population EJ Analysis	T	T		T
Total Number of Families	50,065	267	730	223
Families Below Poverty Level	4,432	0	172	37
Percent Low-Income (below poverty level)	6.18%	0.00%	14.96%	10.54%
125% of COC	7.72%	AC > 125% COC?		
Low Income Households of Concern?		No	Yes	Yes
Limited English Speaking Households				
Total Number of Households	71,718	396	1,150	351
Limited English-Speaking Households	2,390	56	17	0
Percent Limited English Speaking	3.33%	14.14%	1.48%	0.00%
125% of COC	4.17%	AC > 125% COC?		
Limited English Households of Concern?		Yes	No	No

This is page 34 of 41 Project name: Hively Avenue Overpass Date: November 30, 2022

Version: April 2021

East Hively Avenue

Des. No.

1801933

Route

Elkhart

County

Spanish Speaking Households					
Households Speaking Spanish	8,086	256	96	11	
Percent Spanish Speaking Households	11.27%	64.65%	8.35%	3.13%	
125% of COC	14.09%	AC > 125% COC?			
Spanish Speaking Households of Concern?		Yes	No	No	

AC-1, Block Group 1, Census Tract 21.02 has a percent minority of 13.76% which is below 50% and below the 125% COC threshold. AC-1 has a percent Hispanic population of 66.17% which is above 50% and above the 125% COC threshold. AC-2, Block Group 3, Census Tract 21.02 has a percent minority of 40.92% which is below 50% but is above the 125% COC. AC-2 has a percent Hispanic population of 16.80% which is below 50% and below the 125% threshold. AC-3, Block Group 5, Census Tract 19.01 has a percent minority of 7.35% which is below 50% and is below the 125% COC. AC-3 has a percent Hispanic population of 3.59% which is below 50% and below the 125% threshold. Therefore, AC-1 and AC-2 have a minority population (non-white or Hispanic) of EJ concern.

AC-1, Block Group 1, Census Tract 21.02 has a percent low-income of 0.00% which is below 50% and is below the 125% COC threshold. AC-2, Block Group 3, Census Tract 21.02 has a percent low-income of 14.96% which is below 50% but is above the 125% COC. AC-3, Block Group 5, Census Tract 19.01 has a percent low-income of 10.54% which is below 50% but is above the 125% COC. Therefore, AC-2 and AC-3 have a low-income population of EJ concern.

AC-1, Block Group 1, Census Tract 21.02 has a percent limited English speaking households of 14.14% which is below 50% but is above the 125% COC threshold. AC-2, Block Group 3, Census Tract 21.02 has a percent limited English speaking households of 1.48% which is below 50% and is below the 125% COC. AC-3, Block Group 5, Census Tract 19.01 has a percent limited English speaking households of 0.00% which is below 50% and is below the 125% COC. Therefore, AC-1 has a limited English speaking population of EJ concern.

AC-1, Block Group 1, Census Tract 21.02 has a percent Spanish speaking households of 64.65% which is above 50% and above the 125% COC. AC-2, Block Group 3, Census Tract 21.02 has a percent Spanish speaking households of 8.35% which is below 50% and is below the 125% COC. AC-3, Block Group 5, Census Tract 19.01 has a percent Spanish speaking households of 3.13% which is below 50% and is below the 125% COC. Therefore, AC-1 has a Spanish speaking household population of EJ concern.

In summary it was identified that AC-1, Block Group 1, Tract 21.02 has limited English speaking and Spanish speaking population of concern, AC-2, Block Group 3, Tract 21.02 has a low-income and minority population of concern, and AC-3, Block Group 5, Tract 19.01 has a low-income population of concern.

The presence of EJ populations was established early in the project as the community context and public involvement plan were developed. The City of Elkhart as the local agency lead continues to provide important oversight and coordination for all public outreach activities including interfacing with local stakeholders. The City of Elkhart provides translations services using city staff who are familiar with the community. Based on an understanding of the community, meeting notification materials have been translated to Spanish. A Spanish translator has been used to provide translation at the public information meetings and the public hearing.

An EJ Burdens and Benefits Analysis was prepared for the project and can be found in Appendix J, page 29. The analysis concluded that the Preferred Alternative has disproportionately high and adverse effects, in the form of displacements and relocations, but the Preferred Alternative has the least adverse effect and overall project impacts while providing the most benefit. All the build alternatives developed and considered have similar displacement impacts. The Preferred Alternative also allows Hively Avenue to remain open for the majority of the construction duration which avoids and minimizes travel impacts, delays, stress on adjacent business and allows for vehicular mobility during construction; this is not the case with other build alternatives considered. The No Build would leave the Study Area in its current condition continuing an existing burden to EJ populations due to the lack of connectivity of existing facilities and an unsafe crossing for pedestrians and bicyclists with the railroad. The No Build provides no net benefit to the community as a whole or EJ populations.

The Preferred Alternative provides mitigation measures including the creation of dedicated green spaces (including a new pocket park), enhanced fully ADA compliant sidewalk including non-impacted sidewalk, wider sidewalk accommodations near Monger Elementary School, parking lot reconfiguration and improved access to El Rosal supermarket (Minority business), improved ADA compliant flag bus stop, and improved connectivity to the MapleHeart Trail. These mitigation measures are included as firm commitments in the Environmental Commitments section of this EA document.

This is page 35 of 41 Project name: Hively Avenue Overpass Date: November 30, 2022

Version: April 2021

	indiana Department of Transportation							
County	Elkhart	Route	East Hively Avenue	Des. No.	1801933			
modes of vicinity Environing public here	of transportation including (reduced idling associate	vehicles, pedestrians, d with traffic), improved lementary, local busine tercial vehicle access ar	bicyclists, and those with d d community connectivity a esses, green space and Ma nd reliability.	isabilities, improved and access to reso	mes, improved safety for all micro air quality within the urces including the Elkhart roved aesthetics, improved			
1	Relocation of People, Bu	sinesses or Farms sult in the relocation of	people, businesses or farms Businesses:6	s? Farms: <u>0</u>	Yes No X X Other: 0			

Date: November 30, 2022 This is page 36 of 41 Project name: Hively Avenue Overpass

Version: April 2021

	Indiana Department of Transportation						
County	Elkhart	Route	East Hively Avenue	Des. No.	1801933		
The project of one (1) (1) vacant gas station that is near	ct will require the relocation residential property (Apperproperty). The impacted but and two growing business their customer base and	on of twenty-one (21) endix B, page 8). In to pusinesses include Sp esses Pavel's Auto ar d affordable. One resid	tal the project will purchaso beedwash Laundromat, Hu nd Moreno's Roofing. Pave	six (6) commercial property the twenty-seven (27) of the inter's Restaurant, Kell Auto's primary concil that allows Sec 8 ar	operties and the acquisition occupied properties and one entucky Fried Chicken, 7-11 ern is finding another place and a pet. This tenant is very		
Real Proprelocates	erty Acquisition Policies	Act of 1970 as ame lo person displaced	nded. Relocation resourc by this project will be requ	es are available to a	Relocation Assistance and all residential and business a displaced dwelling unless		
relocations therefore, Affected of in person, the project 31 of 33 (	s on a single parcel of lathe project has an estime wners, residents including by phone, or via video cat and members of the property.	and that is to be acc nated total of 33 elig g renters, and busines Il for a kitchen table n ject team, answer the parcels. One busines	quired (this can include or ble relocations as further ses were offered the oppo neeting (KTM). The purpos ir questions, and address	wner-occupied, tenand explained in the CS rtunity to meet with mee of the meeting was their concerns. KTM's to the two owner conta	can be eligibility for multiple it-occupied residence, etc); RS (Appendix N, page 4). The itembers of the project team to familiarize residents with a have been conducted with eact letters that were mailed. page 6):		
	and inquisitive.  2. Several residents of area and look forwarea.  3. Attitudes regarding it, but admitted he admi	expressed that they with and to the day when the the project are genered is looking forward to a led is aware of and co	es were very cordial and per Il be happy to move away to ley are no longer stopped a ally positive. Only one resion fresh start in a new home. Incerned about the fast-mo mes to purchase or rent, or	from the high-traffic at the railroad tracks. dent spoke out agains ving real estate			
meetings,	but each understands ar	nd speaks English we		directly with the pro	nave a translator present at ject team, and each had a page 13).		
magnified market if i the displa- quickly an	in today's real estate ma relocation funds are not re ced residents, the City of d they should allow the r	rket and in this Study eadily available to hel Elkhart and INDOT melocation agent the f	Area. Home buyers and p them purchase or rent n ust be willing to adapt their	tenants will be overwhere homes. To help in the processes to allow and rental comps s	V projects, and this need is whelmed by the fast-moving mprove the outcomes of all relocation claims to be paid to that price differential and		
replaceme commercia	ent options for the four gre	owing businesses, alt the two growing bus	hough the needs of each inesses—Pavel's Auto and	is quite different. The	te that there are adequate re appears to be adequate to relocate and continue to		
project wi residents and, hope	ll be positive. Traffic dela n the area. After the proje	ays caused by stopp ct is completed, traffic meowners, tenants, a	ed trains occur many times will flow through the area	es daily and negative smoothly on local roa	ely that the net effect of this ely impact businesses and ids and over the train tracks in new homes, new rental		
This is	page 37 of 41 Project	name: <u>Hively Ave</u>	nue Overpass	Date:	November 30, 2022		

Version: April 2021

County	Elkhart	Route	East Hively Avenue	Des. No.	1801933
SECTION	II – HAZARDOUS MATERIALS &	REGUL	ATED SUBSTANCES		
Red Pha Pha	zardous Materials & Regulated Sub d Flag Investigation (RFI) ase I Environmental Site Assessment ase II Environmental Site Assessment sign/Specifications for Remediation re	(Phase I E (Phase II	SA)	Documenta X X X	ation

Include a summary of the potential hazardous material concerns found during review. Discuss in depth sites found within, directly adjacent to, or ones that could impact the project area. Refer to current INDOT SAM guidance. If additional documentation (special

provisions, pay quantities, etc.) will be needed, include in discussion. Include applicable commitments.

Date RFI concurrence by INDOT SAM (if applicable): November 18, 2019 & July 27, 2021

Based on a review of GIS and available public records, a RFI was completed by Michael Baker and signed by INDOT SAM on November 18, 2019 (Appendix E, Page 1). A RFI addendum was completed by Michael Baker and signed by INDOT SAM on July 27, 2021 (Appendix E, page 18). Nineteen (19) hazardous material sites are located within 0.5 mile of the project area. Underground storage tanks (USTs) and leaking USTs (LUSTs) were identified within the project area at located at the following three sites:

- 7-Eleven, 2700 S Main Street, is a RCRA site, an active gas station (USTs), and is also a LUST site. The site is no
  longer sampled; however, it appears as though residual soil and groundwater impacts remain on-site and may
  extend into the rights-of-way. If excavation occurs in this area, proper handling, removal, and disposal of soil
  and/or groundwater will be necessary.
- IRA C Mast & Son Incorporated, 2510 Sterling Ave, AI #32183 is located 0.01 mile east of the project area. Three USTs were removed from the site in 1990. It appears as though a release of petroleum occurred; however, the extents were never delineated. If excavation occurs in this area, it is likely that petroleum contamination will be encountered. Before proper removal and disposal of soil and/or groundwater, analysis for lead will be necessary.
- Wade's Service Station, 2644 Sterling Ave, Al# 31162 is located within the project area but is shown outside of the project area on the GIS layer. The IDEM issued a No Further Action (NFA) determination dated December 22, 2006 for LUST Incident #199901533 / FID#8663 based on soil and groundwater analytical results at or below IDEM RISC residential default closure levels. While this site received an NFA, vent pipes were observed at the current auto body shop occupant building and this site is located adjacent to both the railroad at-grade-crossing and East Hively Avenue / South Main intersection at the center of the project area. If excavation occurs in this area, it is likely that petroleum contamination will be encountered. Before proper removal and disposal of soil and/or groundwater, analysis for lead will be necessary.

The RFI also concluded that there was potential for additional hazardous material sites that those previously identified based on a review of INDOT supplied documents, Google Earth / Street View October 2018, and during a site visit looking specifically for potential hazardous material sites conducted by Michael Baker on June 7, 2019. These additional sites include a dry cleaner, a former foundry, automotive repair/salvage facilities, and railroad tracks located within the project area. The RFI stated that a Phase I Environmental Site Assessment (ESA) was recommended.

A Modified Phase I ESA report was prepared by Michael Baker and approved by INDOT SAM [still currently in review]. The Modified Phase I ESA report concluded that there are thirteen (13) parcels that cannot be avoided that have current on site recognized environmental conditions (RECs), or Historic REC in connection with past uses that pose a concern to impact worker safety and property handling/disposal of waste (i.e., soil and/or water) generated as part of construction activities. These thirteen (13) sites include:

- 7-Eleven Mobile Gas Station
- Indiana Michigan Power and Norfolk Southern Railroad
- Vacant Pine De Rosa Furniture Manufacturing
- El Rosal supermarket
- Car Wash Station
- Midas

This is page 38 of 41 Project name: Hively Avenue Overpass Date: November 30, 2022

Version: April 2021

County	Elkhart	Route	East Hively Avenue	Des. No.	1801933
	New commercial building (for	ormer coal ar	nd salvage yards) at 2729 Har	nmond Avenue	
	Marcus Auto Sales		,		
	<ul> <li>Residential lots at 2625 Low</li> </ul>	vell Avenue			
	<ul> <li>Eulloquis Kustom Wheels</li> </ul>				
	<ul> <li>Elkhart Speedwash</li> </ul>				
	<ul> <li>Advance AutoParts</li> </ul>				
	<ul> <li>Norfolk Southern Railroad</li> </ul>				
Further eva	aluation via Phase II sampling is r	recommende	ed at eighteen (18) locations	within the thirteen	(13) REC sites. For more
	out these REC sites reference page				
	nt has been added that a Phase	II ESA WIII I	be required prior to Ready to	r Contracts and is	s within the Environmental
Commitme	ents of this EA document.				
	<u>Part l'</u>	<u>V – Peri</u>	<u>mits and Commitn</u>	<u>nents</u>	
DEDMITS	CHECKLIST				
PERIVITS	CHECKLIST				
Pei	rmits (mark all that apply)		Likely Required		
Arr	my Corps of Engineers (404/Sect	ion10 Permi	t)		
2	Nationwide Permit (NWP)				
	Regional General Permit (RGF	⊃)			
	Individual Permit (IP)	,			
	Other				
IN I	Department of Environmental Ma	nagement			
(40	1/Rule 5)				
	Nationwide Permit (NWP)				
	Regional General Permit (RGF	P)			
	Individual Permit (IP)				
	Isolated Wetlands				
	Rule 5		<u> </u>		
	Other				
IN I	Department of Natural Resources	S			
	Construction in a Floodway				
	Navigable Waterway Permit				
	Other				
	igation Required				
	Coast Guard Section 9 Bridge P				
Otr	ners (Please discuss in the discu	ission belov	<i>'</i> )		
	nits likely required for the project ar				
	recommendations provided by re				
	An IDEM Rule 5 permit is anticip be requirements of the project and			i one (i) acre oi i	and. The conditions of the
permit will	be requirements of the project and	wiii superse	de triese recommendations.		
It is the res	sponsibility of the project sponsor to	identify and	obtain all required permits.		
This is	page 39 of 41 Project name:	Hively Aven	ue Overpass	Date:	November 30, 2022

County Elkhart	Route	East Hively Avenue	Des. No.	1801933	
ENVIRONMENTAL COMMITMENTS					

List all commitments and include the name of agency/organization requesting/requiring the commitment(s). Listed commitments should be numbered.

#### Firm:

- 1. If the scope of work or permanent or temporary right-of-way amounts change, the INDOT Environmental Services Division (ESD) and the INDOT District Environmental Section will be contacted immediately. (INDOT ESD)
- It is the responsibility of the project sponsor to notify school corporations and emergency services at least two weeks prior to any construction that would block or limit access. (INDOT ESD)
- 3. Continued coordination with the City of Elkhart for the Interurban Trolley Red Line bus route and flag stops. (INDOT ESD)
- 4. Flag bus stop, Stop 43, will be relocated with ADA compliant sidewalk connection and accessibility. (INDOT ESD)
- 5. A Phase II Environmental Site Assessment will need to be completed prior to Ready for Contracts. (INDOT SAM)
- 6. Continued coordination with the USEPA regarding project progress and USEPA review of the Phase II Environmental Site Assessment must be completed prior to Ready for Contracts. (INDOT ESD)
- 7. The tree removal will not occur in forested areas and these areas are demarcated on plans as areas to avoid. (INDOT ESD)
- 8. All trees to be removed are within 100 feet from an existing roadway and will be clearly marked and will be removed during the inactive bat season. (INDOT ESD)
- 9. Eight (8) feet sidewalk will be provided adjacent to Monger Elementary School. (INDOT ESD)
- 10. Continued coordination will occur with Monger Elementary School about MOT and construction activities. (INDOT ESD)
- 11. New signage will be added by the City of Elkhart for the Environmental Center based on continued coordination. (City of Elkhart)
- 12. Restripe and reconfigure parking lot based on continued coordination with El Rosal (Hispanic supermarket). (City of Elkhart)
- 13. Green space (pocket park) will be added to project in between Roosevelt Avenue and Hively Avenue and green space between newly created sidewalk and Hively Avenue on the eastside as identified in the Environmental Document. (INDOT ESD)
- 14. The duration of temporary occupancy of MapleHeart Trail must be less than the time needed for construction of the project. There will be no change in ownership of the land, no permanent adverse physical impacts, and will be restored to a condition which is at least as good as that which existed prior. Scope of the work must be minor, i.e., both the nature and the magnitude of the changes to the Section 4(f) property are minimal. There are no anticipated permanent adverse physical impacts, nor will there be interference with the protected activities, features, or attributes of the property, on either a temporary or permanent basis. There must be documented agreement of the official(s) with jurisdiction over the Section 4(f) resource regarding the above conditions. (INDOT ESD)
- 15. New sidewalk will connect to the MapleHeart Trail. (INDOT ESD)
- 16. A Spanish and Ukrainian translator will be provided at meetings for one homeowner and one business owner as requested and identified in the CSRS. (INDOT ESD)
- General AMM1: Ensure all operators, employees, and contractors working in areas of known or presumed bat habitat are aware of all FHWA/FRA/FTA (Transportation Agencies) environmental commitments, including all applicable AMMs. (USFWS)
- 18. Tree Removal AMM1: Modify all phases/aspects of the project (e.g., temporary work areas, alignments) to avoid tree removal. (USFWS)
- 19. Tree Removal AMM2: Apply time of year restrictions April 1st through September 30th for tree removal when bats are not likely to be present, or limit tree removal to 10 or fewer trees per project at any time of year within 100 feet of existing road/rail surface and outside of documented roosting/foraging habitat or travel corridors; visual emergence survey must be conducted with no bats observed. (USFWS and IDNR-DFW)
- 20. Tree Removal AMM3: Ensure tree removal is limited to that specified in project plans and ensure that contractors understand clearing limits and how they are marked in the field (e.g., install bright colored flagging/fencing prior to any tree clearing to ensure contractors stay within clearing limits). (USFWS)
- 21. Tree Removal AMM4: Do not remove documented Indiana bat or NLEB roosts that are still suitable for roosting, or trees within 0.25 mile of roosts, or documented foraging habitat any time of year. (USFWS)
- 22. Lighting AMM1: Direct temporary lighting away from suitable habitat during the active season. (USFWS)
- 23. Lighting AMM2: When installing new or replacing existing permanent lights, use downward-facing, full cut-off lens lights (with same intensity or less for replacement lighting); or for those transportation agencies using the BUG system developed by the Illuminating Engineering Society, be as close to 0 for all three ratings with a priority of "uplight" of 0 and "backlight" as low as practicable. (USFWS)
- 24. A Bat Structure Assessment by a qualified individual must be completed prior to demolition of any structure. Inspection of the structure should check for the presence of bats or birds. If signs of bats or birds are documented during this inspection,

This is page 40 of 41	Project name:	Hively Avenue Overpass	Date:	November 30, 2022

Version: April 2021

County	Elkhart	Route	East Hively Avenue	Des. No.	1801933	

the INDOT District Environmental Manager must be contacted immediately. (INDOT ESD)

- 25. MOT will be provided for the trail utilizing local side streets. The MOT for the trail detour will be provided in the Stage 3 plans. (INDOT ESD)
- 26. A reevaluation of the noise analysis will occur during final design. If during final design it has been determined that conditions have changed and noise impacts are identified, noise abatement will be evaluated at that time as to whether it is feasible and reasonable. (INDOT ESD)

#### For Further Consideration:

- 27. Do not clear trees or understory vegetation outside the construction zone boundaries. (USFWS)
- 28. Revegetate all bare and disturbed areas with a mixture of grasses (excluding all varieties of tall fescue) and legumes as soon as possible upon completion; low endophyte tall fescue may be used in the ditch bottom and side slopes only. (IDNR-DFW)
- 29. Minimize and contain within the project limits all tree and brush clearing. (IDNR-DFW)
- 30. Plant five trees, at least 2 inches in diameter-at-breast height, for each tree which is removed that is ten inches or greater in diameter-at-breast height. (IDNR-DFW)
- 31. The City of Elkhart in conjunction with INDOT must be prepared to adapt their policies to allow home buyers to secure new homes. It has been typical for relocation claims to take 45-60 days to be paid, but this slow turnaround will close prospective buyers out of the market. The agency must be willing to adapt their process to make funds available sooner and make acquisition and relocation payments more quickly. Also, purchase comparables and prospective replacement homes are selling so quickly and home prices increasing so rapidly that the agency must consider allowing agents to increase relocation payments by performing new comparables searches and recalculating relocation benefits to make new homes affordable. (INDOT ESD)
- 32. If the Samples family finds a suitable replacement before the offer is made, an exception may be made to offer their relocation benefits early. (INDOT ESD)
- 33. The City of Elkhart and INDOT must be prepared to adapt their policies to allow tenants to rent or purchase homes quickly. They must be willing to make relocation payments as quickly as possible rather than the usual 45-60 days. Also, rental comparable and prospective properties rent so quickly that the agency must consider allowing agents to "re-comp" and increase relocation payments to make new rentals affordable. (INDOT ESD)

This is page 41 of 41 Project name: Hively Avenue Overpass Date: November 30, 2022



# Attachment B:

Public Hearing Documentation

# **Hively Overpass Mailing List**

Owner Name DAVID URRUTIA ALVARADO	Owner Address	Owner City Elkhart	Owner State	Owner Zip 46516
CARINA BARRON ALVINO		Elkhart	IN	46516
JAIME ANGULO Tenant or Resident		Elkhart Elkhart	IN IN	46517 46516
JAMES E & BARBARA J BATES Tenant or Resident		Goshen Elkhart	IN IN	46528 46516
BKB PROPERTIES LLC		Elkhart	IN	46516
Tenant or Resident MICHAEL & NANCY B BONEWITZ		Elkhart Goshen	IN IN	46516 46526
Tenant or Resident		Elkhart Elkhart	IN IN	46517 46517
BLANCA ESTEL CARDOSO		Elkhart	IN	46517
PABLO & DARLENE CASTANEDA CASTANEDA RODOLFO & MARILU NOVOA CASTILLO		Elkhart Elkhart	IN IN	46517 46516
CONSUELO CEIA CHAMP 84 ENTERPRISES LLC		Elkhart Portage	IN IN	46514 46368
MARK S & JACQUELINE CRIMI		Elkhart	IN	46516
Tenant or Resident RICHARD A CROWE		Elkhart Elkhart	IN IN	46517 46517
CARLOS CUAHUITZO WILLIAM I. & KATHY I. DAVIES		Elkhart Elkhart	IN IN	46517 46517
ESTELA ECHEVARRIA		Elkhart	IN	46516
ELKHART COMMUNITY SCHOOLS ATTN JC RICE EDUCATIONAL SERVICES CENTER LOYD & ROSINA MUNAKAMPE FOUST		Elkhart Elkhart	IN IN	46514 46517
MARIO & REVECA GALINDO JUAN GRANADOS		Elkhart Flithart	IN IN	46517 46516
DOLLY L GREGORY		Elkhart	IN	46516
Tenant or Resident HARVEST HOMES LLP		Elkhart Middlebury	IN IN	46517 46540
Tenant or Resident		Elkhart	IN IN	46516
GLENN DEVLYN HENDERSON FRANCES E HUNTER		Goshen Elkhart	IN	46528 46514
Tenant or Resident HYDRA HOLDINGS LLC		Elkhart Bristol	IN IN	46517 46507
Tenant or Resident		Elkhart	IN	46517
INDIANA CONFERENCE OF THE UNITED MISSIONARY CHURCH INC ARACELI IIMENEZ		Elkhart Elkhart	IN IN	46517 46516
GREGORY J JOHNSON Tenant or Resident		Goshen Elkhart	IN IN	46528 46517
RUSSELL E & ANGELA JOHNSON		Elkhart	IN	46517
PAVEL & GALINA KABARDIN Tenant or Resident		Goshen Elkhart	IN IN	46528 46516
JEFFERY A & JOANN ALBERT KLEIN JT TEN		Elkhart	IN	46516
KRISTEN C CARSWELL FAMILY TRUST Tenant or Resident		SAN LUIS OBISPO Elkhart	CA IN	93401 46517
EARNEST C KYLE AUGOSTINO & MARIA LACOPO		Elkhart Elkhart	IN IN	46516 46517
Tenant or Resident		Elkhart Elkhart	IN IN	46517
DENNIS LAVERNE & KATHY A MANN MARLIN R & LOIS K MARTIN		Elkhart	IN	46517 46517
Tenant or Resident PETER R & HELMUT H MCCLURE JT TEN MCCLURE		Elkhart Bristol	IN IN	46517 46507
Tenant or Resident		Elkhart Elkhart	IN IN	46516 46517
RALPH MCCRAY MICHAEL MCLACHLAN		Elkhart Elkhart	IN IN	46517 46516
MARIA A MEZA MIDAS PROPERTIES INC MIDAS REALTY CORP C/O MARVIN F. POER & CO.		Elkhart Palm Beach Gardens	IN FL	46517 33410
Tenant or Resident		Elkhart	IN	46517
CHAD M MILLER DEWAYNE & RUBY MILLER		Elkhart Goshen	IN IN	46517 46526
Tenant or Resident ANTHONY E & PAMELA MOORE		Elkhart Elkhart	IN IN	46517 46516
HEAP SONG PAV		Elkhart	IN	46517
EDWIN & NATALY CORTES PINEDA JASON S RAGSDALE		Elkhart Elkhart	IN IN	46517 46516
MARGARET R REYES		Elkhart	IN	46517
LEROY & EUBA A ROBINSON RICK A & LYLE D & VIRGINIA J SNODGRASS JT TEN ROBINSON		Elkhart Elkhart	IN IN	46516 46517
MARIA E SANTIAGO SHANK COMMERCIAL PROPERTIES LLC		Elkhart Elkhart	IN IN	46516 46516
WILLIAM C & KIMBERLY A BOTTORFF JT TEN SMITH		Elkhart	IN	46516
SOUTHLAND CORPORATION THE ATTN TAX DEPT #21977 Tenant or Resident		Dallas Elkhart	TX IN	75221 46517
DOROTHY J SPAUGH REVOCABLE TRUST Tenant or Resident		Elkhart Elkhart	IN IN	46516 46516
SSSTING LLC		Goshen	IN	46528
Tenant or Resident SHARON R TAYLOR		Elkhart Elkhart	IN IN	46517 46517
JORGE TREJO Tenant or Resident		Elkhart Elkhart	IN IN	46517 46517
UNIQUE OUTREACH MINISTRY INC D/B/A UNIQUE LEARNING ACADEMY		Elkhart	IN	46514
Tenant or Resident RAUL V VARELA		Elkhart Ligonier	IN IN	46517 46767
Tenant or Resident NORA A WADE TRUSTE NORA WADE TRUST		Elkhart Elkhart	IN IN	46516 46516
ESTATE OF JEFFREY WEIST		Angola	IN	46703
Tenant or Resident DENNIS E & DIANA S WILLIAMS		Elkhart Elkhart	IN IN	46516 46516
WORLD BUSINESS LENDERS LLC Tenant or Resident		Jersey City Elkhart	NJ IN	07302 46516
IMOGENE M YOUNG c/o MILDRED YOUNG		Mesa	AZ	85210
Tenant or Resident JASON ZOLTAN		Elkhart Elkhart	IN IN	46516 46514
Tenant or Resident		Elkhart Elkhart	IN	46516 46517
CHRISTY A ALLEN ELSY M RODRIGUEZ DE QUINONEZ		Elkhart	IN IN	46517
FREDERICK D & MAE N REDDING MARIA FLORES		Elkhart Elkhart	IN IN	46516 46517
Tenant or Resident Tenant or Resident Tenant or Resident		Elkhart Elkhart	IN IN	46517 46517
ERNESTO & MAURIZIO VARACALLI LIZZI		Elkhart	IN	46517
ANTHONY J & CATHERINE A RUSSO TRUSTEES OF RUSSO FAMILY TRUST DRULEY REALTY LLC		Elkhart Fort Wayne	IN IN	46514 46805
CURTIS HOLT		Elkhart	IN IN	46516
SUSAN K ELLIOTT & JOHN G GILBERT JT ROS ADVANCE STORES COMPANY INCORPORATED		Elkhart Roanoke	VA	46516 24012
ALAN L KADO TRUSTEE 1/2 INT & DIANA M KADO TRUSTEE 1/2 INT AUTOZONE INC A NEVADA CORP AUTO ZONE #659		Elkhart Memphis	IN TN	46517 38101
BARCLAY CORP THE IND CORP		South Bend	IN	46624
BRAD HOCKING CHARLES I. &, ANN B RAGLAND & STEVEN RAGLAND JT TEN		Elkhart Elkhart	IN IN	46514 46516
CLAUDIA Q VELASQUEZ DERRIK SIMMONS		PALMDALE Elkhart	CA IN	93550 46517
ERNESTO LIZZI		Elkhart	IN	46516
GAMALIEL CRUZ GARY MIDDLETON		Elkhart Bristol	IN IN	46517 46507
GIUSEPPE & ROSA SICILIANO GLENN W & CAROL SUE HENDERSON TRUSTEES REV LIV TR		Elkhart Elkhart	IN IN	46517 46516
GRICEL SANTOS		Elkhart	IN	46516
HUGHES REALTY & EQUIPMENT CO INC JESSIE GAMBLE JR		Elkhart Elkhart	IN IN	46516 46516
IOSEFINA RIOS OROPEZA & PEDRO E OROPEZA KASAR INVESTMENTS LLC		Elkhart Elkhart	IN	46517 46515
KR PIZZAS INC		Elkhart	IN	46516
KRIS R TUBBS LUIS & MARIA NAVARRETE		Elkhart Elkhart	IN IN	46516 46516
MEL B & CAROL A HOCHSTETLER PAUL A & PATRICIA E ROELL		Elkhart Elkhart	IN IN	46514 46517
PAUL M THRASH & BRENDA J THRASH		Elkhart	IN	46514
Resident or Tenant Resident or Tenant		Elkhart Elkhart	IN IN	46517 46517
Resident or Tenant		Elkhart	IN	46516
Resident or Tenant Resident or Tenant		Elkhart Elkhart	IN IN	46517 46517
Resident or Tenant Resident or Tenant		Elkhart Elkhart	IN IN	46517 46517
Resident or Tenant		Elkhart	IN	46516
Resident or Tenant ROGER HAINES & LEWIS HAINES TRUSTEE		Elkhart Nappanee	IN IN	46517 46550
Tenant		Elkhart	IN	46517
Tenant Tenant		Elkhart Elkhart	IN IN	46517 46517
Tenant		Elkhart	IN	46517
Tenant Tenant		Elkhart Elkhart	IN IN	46516 46517
Tenant or Resident MICHAEL PATRICK THOMAS & SANDRA ELIZABETH THOMAS		Elkhart Elkhart	IN IN	46517 46516
		Elkhart	IN IN	46516 46517
VICTOR MANUEL ZAMARRON & VICTOR PONCE IT TEN TYLER AUSTIN TROYER		Elkhart		





# Public Hearing Advertisement Materials



# LEGAL NOTICE OF PUBLIC HEARING Hively Avenue Local Trax Project in Elkhart County

The Indiana Department of Transportation and City of Elkhart will host a public hearing to inform residents and solicit feedback about Environmental Assessment (EA) and the preferred alternative for the Local Trax Railroad Overpass at Hively Avenue.

The public hearing will be hosted on Thursday, July 14, at Zion Missionary Church, 1135 E. Hively Avenue, Elkhart, Indiana 46517. The public hearing will begin at 6 p.m., and residents will be allowed to provide verbal and written public comments. Representatives will be available at the displays to answer residents' questions from 5 to 6 p.m., and after the hearing until 8 p.m.

The purpose of the open house is to offer all interested persons an opportunity to learn about and comment on the preliminary preferred alternative for the 0.5-mile Local Trax Railroad Overpass at Hively Avenue on the southeast side of Elkhart in Elkhart County. The project limits extend from Bismark Avenue to Hazel Street and extend to crossing streets including Monger Avenue, Morton Avenue, Roosevelt Avenue, Homer Avenue, Main Street, Garden Boulevard, Norfolk Southern Railway, Sterling Avenue, Eddy Street, Hammond Avenue, Lowell Avenue and Warren Street.

The project is needed to address traffic congestion caused by approximately 70-100 trains that utilize the railroad tracks at E. Hively Avenue each day. The purpose of the project is to improve mobility and safety within the project area by eliminating vehicle backups and congestion while maintaining access and connectivity; improve the Level of Service (LOS) to a "C" on the new Hively Avenue alignment; and improve bike/pedestrian movements.

The preferred alternative meets the purpose and need of the project by realigning Hively Avenue to the south with a connection roadway to the north, and better accommodating truck movements in the area.

#### The preferred alternative:

- Includes an overpass to replace the at-grade crossing of Hively Avenue and the Norfolk Southern Railroad tracks and allows vehicular traffic, bicycle and pedestrian movements and trains to move independently of one another. This will reduce congestion and improve mobility and overall travel reliability within the project area.
- Improves the LOS to "C."
- Includes a truck route that was included after public comments were received at public involvement meeting 2.
- Improves the sidewalk network greatly, including new, connected, ADA-compliant sidewalks along Hively Avenue and adjacent side streets.
- Allows a connection to Monger Elementary School, El Rosal supermarket, churches, and residential and business properties; which is an overall benefit to the community.
- Provides connectivity to the MapleHeart Trail and to the Environmental Center.
- Improves pedestrian access to the transit stop with ADA-compliant sidewalks and may be further enhanced by the proposed green space located between the mainline of the new roadway and bridge and the connection back to Hively on the westside.

There will be temporary and permanent right-of-way acquired for this project.

Construction is estimated to begin in 2023 and will be divided into three phases, keeping Hively Avenue and the at-grade crossings open as long as possible.

- Phase 1 will keep Hively Avenue open as construction begins south of Hively Avenue. Closures
  will be required on intersecting side streets including Roosevelt Avenue, Homer Avenue,
  Hammond Avenue, and Warren Street. During this time a detour route will be provided utilizing
  SR 33 and CR 45.
- Phase 2 will require temporary closures on Monger Avenue, sections of Hively Avenue, Roosevelt Avenue, Warren Street; and a detour route will be provided utilizing Pleasant Plain Avenue, SR 20, and CR 13.
- Phase 3 includes the permanent closure of the existing Hively Avenue alignment and railroad crossing and allows traffic onto the new Hively Avenue alignment.

Federal, state, and local funds are proposed to be used to construct this project. INDOT and the Federal Highway Administration (FHWA) have agreed that, at this time, there is no substantial public controversy concerning impacts to the community or to natural resources. The environmental study was reclassified as an EA because of impacts to residential and commercial properties. The EA and preliminary design information is available to view prior at the following locations:

- Elkhart Public Library, Pierre Moran Branch, 2400 Benham Avenue Elkhart, IN 46517
- 2. City of Elkhart Street Department, 2421 S. 17th St. Elkhart, IN 46516
- 3. INDOT District Office, 5333 Hatfield Road, Fort Wayne, IN 46808
- 4. City of Elkhart website: https://elkhartindiana.org/events/hively-avenue-local-trax-project/
- 5. Project documents can be mailed upon request.

Project information, including a copy of EA, are available at the City of Elkhart's website at <a href="https://elkhartindiana.org/events/hively-avenue-local-trax-project/">https://elkhartindiana.org/events/hively-avenue-local-trax-project/</a>. The presentation, boards, exhibits and handouts will be available on the City's website by July 7, 2022.

Public statements for the record will be taken as part of the public hearing procedure. All verbal statements recorded during the public hearing and all written comments submitted prior to, during and for a period of two (2) weeks following the hearing date, will be evaluated, considered and addressed in subsequent environmental documentation. Written comments may be submitted prior to the public hearing and within the comment period to: Michael Baker International, 3815 River Crossing Parkway, Suite 20, Indianapolis, IN 46240 or <a href="ElkhartLocalTrax@mbakerintl.com">ElkhartLocalTrax@mbakerintl.com</a>. INDOT respectfully requests comments be submitted by July 31, 2022

With advance notice, INDOT will provide accommodations for persons with disabilities with regards to participation and access to project information as part of the hearings process including arranging auxiliary aids, interpretation services for the hearing impaired, services for the sight impaired and other services as needed. In addition, INDOT will provide accommodations for persons of Limited English Proficiency (LEP) requiring auxiliary aids including language interpretation services and document conversion. Such accommodations may be arranged by contacting Erin Pipkin, by phone at (317) 966-7301 or email at erin@compassoutreachsolutions.com.

This notice is published in compliance with: 1) Code of Federal Regulations, Title 23, Section 771 (CFR 771.111(h)(1) stating, "Each State must have procedures approved by the FHWA to carry out a public involvement/public hearing program."; 2) 23 CFR 450.210(a)(1)(ix) stating, "Provide for the periodic review of the effectiveness of the public involvement process to ensure that the process provides full and open access to all interested parties and revise the process, as appropriate."; and 3) The 2021 INDOT Project Development Public Involvement Procedures Manual approved by the FHWA.

# AVISO LEGAL DE AUDENCIA PÚBLICA Proyecto "Local Trax" de la Avenida Hively en el Condado "Elkhart County"

El Departamento de Transporte de Indiana y la ciudad de Elkhart tendrán una audiencia pública para informar residentes y solicitar retroacción o comentarios sobre la evaluación medio-ambiental.(EA) y la preferida alternativa para el paso superior de ferrocarril "Local Trax" en la Avenida Hively.

La audiencia pública será hospedada el día jueves, 14 de Julio, en la iglesia Zion Missionary Church, 1135 E. Hively Avenue, Elkhart, Indiana 46517. La audiencia pública empezará a las 6 p.m., y residentes podrán disponer comentarios verbales y escritos. Representantes estarán disponibles en las muestras para contestar preguntas de residentes de 5 a 6 p.m., y después de la audiencia pública hasta las 8 p.m.

El propósito de esta audiencia pública es para ofrecer todas las personas interesadas una oportunidad para aprender y comentar sobre la alternativa preferida preliminar para el 0.5-milla paso superior de ferrocarril "Local Trax" en la Avenida Hively en el lado sureste de Elkhart en el condado de Elkhart. Los límites del proyecto extienden desde la Avenida Bismark hasta la calle Hazel y extiende a las calles cruzantes/intersectantes incluyendo a la Avenidas Monger, Roosevelt y Homer,la calle Main,Garden Boulevard,Norfolk Southern Railway,la Avenida Sterling, la calle Eddy, las Avenidas Hammond y Lowell y la Calle Warren.

El Proyecto se necesita para dirigir la congestión de tráfico causada por aproximadamente 70-100 trenes que utilizan las vías de ferrocarril en la Avenida E. Hively cada día. El propósito de este proyecto es mejorar movilidad y seguridad entre el área del proyecto eliminando congestión de vehículos y a la vez manteniendo el acceso y la conectividad; mejorar el nivel de servicio (LOS) a una "C" en la nueva alineación de la Avenida Hively; y mejorar los movimientos de bicicleta y peatones.

La alternativa preferida alcanza el propósito y necesidad del proyecto por el hecho de que realinea la Avenida Hively al sur con la conexión de carretera al norte, y acomodando mejor al movimiento de camiones en el área.

#### The alternativa preferida:

- Incluye un paso superior para reemplazar el cruce al grado de la Avenida Hively y las vías del ferrocarril Norfolk y permite tráfico vehicular y movimiento de bicicleta y de peatones y de trenes para moverse independientemente de cada uno. Esto rebajará la congestión y mejorará la movilidad y fiabilidad de viaje/transporte del todo en el área del proyecto
- Mejorará el "LOS" a una "C."
- Incluye una ruta de camiones que fue incluida después de comentarios públicos fueron recibidos en la reunión de involucración publica 2.
- Mejora muchísimo la red de aceras incluyendo aceras nuevas y cumplidas con ADA por la Avenida Hively y las calles paralelas de lado. Permite la conexión a la escuela Monger Elementary, el supermercado Rosal, Iglesias y propiedades residenciales y comerciales la cual será un benificio a la comunidad.
- Brinda la conectividad a la MapleHeart Trail y al Centro Medio-ambiental "Environmental Center".
- Mejora el acceso de peatones a la parada de transito con las aceras que cumplen con ADA y podrán ser mejoradas por el espacio verde propuesta ubicada entre la línea principal de la nueva carretera y el puente y la conexión de vuelta a Hively en el lado oeste.

Habrá derecho de paso temporalmente y permanentemente adquirida para este proyecto.

Construcción está estimada a empezar en el 2023 y estará dividida en tres fases manteniendo a la Avenida Hively y los cruce al grado abiertas hasta tanto tiempo que se pueda.

- La Fase 1 mantendrá a la avenida Hively abierta mientras la construcción empieza al sur de la Avenida Hively. Cierres serán requiridas en las calles intersectantes incluyendo a las Avenidas Roosevelt, Homer, Hammond y la calle Warren. Durante este tiempo, una ruta alternativa/desvío será brindada utilizando SR 33 y CR 45.
- La Fase 2 requirirá cierres temporarios en la Avenida Monger, unas secciones de la Avenida Hively, la Avenida Roosevelt, la Calle Warren; y la ruta de desvío será brindada utilizando la Avenida Pleasant Plain, SR 20 y CR 13
- La Fase 3 incluye el cierre permanente del alineamiento que existe de la Avenida Hively y
  el cruce de ferrocarril y permite tráfico en el alineamiento nuevo de la Avenida Hively

Fondos federales, locales y del estado están propuestas para ser utilizadas en la construcción de este proyecto. INDOT y el "Federal Highway Administration" (FHWA) han estado de acuerdo que, en este momento, no hay controversia pública sustancial relativo a los impactos a la comunidad o a los recursos naturales. El estudio medioambiental fue reclasificado como un EA por los impactos a las propiedades residenciales y comerciales. El EA y la información del diseño preliminar están disponibles para ver en las siguientes ubicaciones:

- 1.Elkhart Public Library, Pierre Moran Branch, 2400 Benham Avenue Elkhart, IN 46517
- 2. City of Elkhart Street Department, 2421 S. 17th St. Elkhart, IN 46516
- 3.INDOT District Office, 5333 Hatfield Road, Fort Wayne, IN 46808
- 4.City of Elkhart website: https://elkhartindiana.org/events/hively-avenue-local-trax-project/
- 5. Documentos del proyecto podrán ser enviados por correo a petición.

Información del proyecto, incluyendo una copia de EA, estarán disponibles en la pagina web de la ciudad de Elkhart en <a href="https://elkhartindiana.org/events/hively-avenue-local-trax-project/">https://elkhartindiana.org/events/hively-avenue-local-trax-project/</a>. La presentación, tableros, exposiciones y volantes estarán disponibles en la página web de la ciudad para el 7 de Julio, 2022.

Comentarios públicos para el registro se tomarán como parte del procedimiento de. la audiencia pública. Todos los comentarios verbales grabadas durante la audiencia pública y todos los comentarios escritos presentados antes de, durante y por un periodo de dos (2) semanas después de la fecha de la audiencia pública serán evaluados, considerados y dirigidos en documentación medioambiental posterior.

Comentarios escritos podrán ser presentados antes de la audiencia pública y dentro del periodo de comentarios a: Michael Baker International, 3815 River Crossing Parkway, Suite 20, Indianapolis, IN 46240 or <a href="mailto:ElkhartLocalTrax@mbakerintl.com">ElkhartLocalTrax@mbakerintl.com</a>. INDOT con respeto pedimos los comentarios presentados para el 31 de julio,

Con aviso avanzado, INDOT brindara alojamientos para personas con discapacidades con respecto a la participación y el acceso a la información del proyecto como parte del proceso de la audiencia pública incluyendo organizando a ayudantes auxiliares, servicios de interpretación para personas con discapacidad auditiva, servicios para personas con discapacidad de visión y otros servicios necesarios. Además, INDOT brindará alojamientos para personas con competencia de Ingles limitada "Limited English Proficiency" (LEP) requiriendo ayudantes auxiliares incluyendo servicios de interpretación de idiomas y traducción de documentos. Estos alojamientos podrán ser organizados contactando a Erin Pipkin por teléfono: (317) 966-7301 o correo electrónico/ email en: erin@compassoutreachsolutions.com.

Este aviso está publicado en cumplimiento con: 1) Code of Federal Regulations, Title 23, Section 771 (CFR 771.111(h)(1) que dice "Cada estado deberá tener procedimientos aprobados por el FHWA para realizar un programa de audiencia publica 2) 23 CFR 450.210(a)(1)(ix) que dice, "Proveer la revisión periódica de la efecacia del proceso de involucramiento público para asegurar que el proceso brinda acceso abierto y completo a todas las personas interesadas y revisa el proceso como apropiado" y 3) El Manual de desarrollo del procedimiento de Involucración Publica de INDOTA 2021 aprobada por el FHWA.

#### AFFIDAVIT OF PUBLICATION

STATE OF INDIANA
County of Elkhart
City of Goshen
Goshen News Fed ID # 82-2664009

ad# 1780257

#### ISSUED:

The subscriber, being duly sworn, deposes and says that she is the said Kristine F. Erb of THE GOSHEN NEWS and that the foregoing notice for

Public Hearing: Des. #1801933: Hively Ave. Local Tax Project in Elkhart County

was published in said newspaper in <u>one</u> edition of said newspaper issued on

06/30/22

Cost: \$ 262.45

Kristine F. Ert

SUBSCRIBED AND SWORN BEFORE ME ON THIS DAY:

June 30, 2022

Notary Public

 $\mathcal{O}$ 

My Commission Expires February 04, 2027

Commission # NP0718334



## OES. #. 1801933 LEGAL NOTICE OF PUBLIC REARING Hively Avenue Local Trax Project in Ethart County

The Indiana Department of Transportation and City of Ekhart will host a public hearing to inform residents and field feedback about Environmental Assessment (EA) and the preferred alternative for the Local Trax Rainbad by Algoria. Prog mil Le hosted on Threstey, July 14, at Zon Mesionary Chorb, 1935 E. Hhey Alenna. Reference of the public hearing will begin at 6 p.m., and milderts will be allowed to provide rethal and minerals. Representatives will be instable at the displays to a saver residental questions from 5 to the hostering of the second second

The public heaving will be feeted on the activities of the given and recommended operations from a too feeter the public comments. Representatives will be matched at the designs to accomments. Representatives will be matched at the designs to accomment the public comments of the public comments and read of the public comments of the public comments are designed in the public comments and read of the public comments are the public comments and read of the public comments are the public comments and read of the public comments are the public comments and read of the public comments are the public comments and read of the public comments are the public comments and the public comments are the public comment

not energy, the control of the first process and control of the project by restoring the process the process and control of the project by restoring the process and seed of the project by restoring the cyt Arenue to the south of a control of the project by restoring the cyt Arenue to the south of a project by restoring the cyt Arenue to the south of the project by restoring the process and the seed.

The preferred attenuates to recome the cytometric of the project by restoring the seed.

The preferred attrinuate:

Include as compass to register the adequate constitut of the by Junua and the Norfox Southern Reliment reads and above retrievals and reflect the constitution constitution and trains to cous independently of one improve the process of the constitution with the profession of the constitution of the

secretary of the convention with propose making and result trust relativity with the project and a convention to the proposed and the public convents were morthed at public trustment and public trustment proposed and the public convents were morthed at public trustment and trustmen

#### AVISO LEGAL DE AUDERICA PÚBLICA Proyects "Local Trex" de la Avenida Hively en el Condado "Exhan Countr"

B) Departments of Transport de Indiana is designed to Ethan Indiana van automatical professional professional

Height over this del conditions que les inclutes después de monnantes públicos hanns recibion en la inclusión del modernos publica. Des mischando servicio del production del modernos publicas de labo. Permés la conjudi a la escuela focular del consideration del production de

y von la certes temporarios en la Avenida Monger, unas secciones de la Avenida Hisely, la vez, la Case Warren, y la nua de dessio será brindada utilizando la Avenida Priemant Piain, SR 20

A result former, in the temperature of its American Necrotic states of the American Phase, 18 ft and American Resources (in the American Phase, 18 ft and American Resources) in the American Phase, 18 ft and American Resources (in the American Phase, 18 ft and American Phase, 18

#### AFFIDAVIT OF PUBLICATION

STATE OF INDIANA County of Elkhart City of Goshen Goshen News Fed ID # 82-2664009

ad# 1781099

#### ISSUED:

The subscriber, being duly sworn, deposes and says that she is the said Kristine F. Erb of THE GOSHEN NEWS and that the foregoing notice for

Des. #1801933: Hiveley Ave. Local Trax Project, Elkhart County, IN

was published in said newspaper in <u>one</u> edition of said newspaper issued on

07/07/22

Cost:	\$ 20	2.45		
•		1	/ (~	
	,	( K	014	) / ( ) plan
	(		V Wes	Letter 191
		Tr	ristine F. Erb	
		- 1		

SUBSCRIBED AND SWORN BEFORE ME ON THIS DAY:

July 7, 2022

**Notary Public** 

Angela S. Kulczar

My Commission Expires <u>February 04, 2027</u> Commission # NP0718334



#### DES. 8: 1901955 LEGAL NOTICE OF PUBLIC HEARING Hively Avenue Local Trax Project in Exhart County

Week Areas Local Train Project in Educat County
The Indiana Department of Trainporteron and Chy of Educat Hood is public hearing to leform products and
solver feedback about Environment Alexanderic (Say of the preferred absolute for the Local Train Ratesian
Office public benefity will be hearded on Thursday, July 14, at Zoo Missionary Christ, 1138 E. Healy Areas,
Educationary Solver County of the hearder of the Local Train Ratesian
office public comments. Representatives with be rateful at the displays to some resident question from 150
The public comments and the solver of the rateful at the displays to some resident question from 150
The public comments and the solver of the rateful at the displays to some resident question from 150
The public comments and the solver of the rateful at the displays of the county for the solver of the public comments and the solver of the solver of the county of the county for the county of th

or a constraint of the control of th

The and record organization and imprise grouply and coveral travel relativity which he project exist.

Increase the LOS is 10.

Includes a force order fail was induced after public commonly need read of public inch mand.

Increase the LOS is 10.

Includes a force order fail was induced after public commonly and relativity in the common of the commonly of the commo

# AVISO LEGAL DE AUDENCIA PÚSLICA Proyecto "Local Traz" de la Avisida Hévely en el Condedo "Exhan County"

AND LEGAL DE ALDRECK PÄRLER.

Biogen tarvents de Transporte de indigen y la cident tendre una enfance piùdes per letteres processes de la cident per lettere per le cident per lettere per le processe de la cident per lettere per lette

Receive at Compiler Company of the colds Winters, Durans and a non-security colds and a facility for the Compiler Company of the Compiler Compiler

## Affidavit of Publication

STATE OF IN } COUNTY OF ELKHART }

SS

LEGAL NOTICE OF PUBLIC HEARING Hively Avenue Local Trax Project in Elkhart County **'UPDATE ON DOCUMENT** LOCATION\*

Caitlyn Peters, being duly sworn, says:

That she is Advertising Clerk of the Elkhart Truth, a daily newspaper of general circulation, printed and published in Elkhart, Elkhart County, IN; that the publication, a copy of which is attached hereto, was published in the said newspaper on the following dates:

July 02, 2022

That said newspaper was regularly issued and circulated on those dates.

SIGNED:

Publication Fees: \$ 24.25

Subscribed to and sworn to me this 2nd day of July 2022.

The Indiana Department of

Transportation and City of Elkhart will host a public hearing to

Inform residents and solicit

feedback about Environmental Assessment (EA) and the preferred alternative for the Local Trax Railroad Overpass at Hively Avenue.

The public hearing will be hosted on Thursday, July 14, at Zion Missionary Church, 1135 E. Hlvely Avenue, Elkhart, Indiana 46517.

Prior to and after the public

hearing the EA and preliminary design information are available to view at:

- 1. \*Zion Missionary Church, 1135 E. Hively Ave., Elkhart, IN 46517\*
- 2. City of Elkhart Street Department, 2421 S. 17th St. Elkhart, IN 46516
- 3. INDOT District Office, 5333 Halfield Road, Fort Wayne, IN 46808
- 4. City of Elkhart website: https://elkhartindiana.org/events/

hively-avenue-local-trax-project/

5. Project documents can be mailed upon request.

Project Information, including a copy of EA, are available at the City of Elkhart's website at https://elkhartindiana.org/events/

hively-avenue-local-trax-project/. The presentation, boards, exhibits and handouts will be available on the City's website by July 14, 2022. **HSPAXLP** 

Rebecca Jo Barr, Notary Public 08/22/2024

REBECCA JO BARR HO1447 Notary Public, State of Indiana Grant County Commission # 689780 My Commission Expires August 22, 2024

00014920 70406979

Margie Nieman Indiana Department of Transportation 100 N. Senate Av. Room N758 PL Indianapolls, IN 46204

# Affidavit of Publication

STATE OF IN }
COUNTY OF ELKHART }

SS

Caitlyn Peters, being duly sworn, says:

That she is Advertising Clerk of the Elkhart Truth, a daily newspaper of general circulation, printed and published in Elkhart, Elkhart County, IN; that the publication, a copy of which is attached hereto, was published in the said newspaper on the following dates:

June 30, 2022 July 07, 2022

Publication Fees:

\$ 139.51

That said newspaper was regularly issued and circulated on those dates.

SIGNED:

Caitlyn leter

Subscribed to and sworn to me this 7th day of July 2022.

Rebecca Jo Barr, Notary Public 08/22/2024

REBECCA JO BARR
Notary Public, State of Indiana
Grant County
Commission # 889780
My Commission Expires
August 22, 2024

)0014920 70402702

Margie Nieman Indiana Department of Transportation 100 N. Senate Av. Room N758 PL Indianapolis, IN 46204 DES. #: 1801933

LEGAL NOTICE OF PUBLIC HEARING Hively Avenue Local Trax Project in Elkhart County

The Indiana Department of Transportation and City of Elkhart will host a public hearing to inform residents and solicit feedback about Environmental Assessment (EA) and the preferred alternative for the Local Trax Railroad Overpass at Hively Avenue.

The public hearing will be hosted on Thursday, July 14, at Zion Missionary Church, 1135 E. Hively Avenue, Elkhart, Indiana 46517. The public hearing will begin at 6 p.m., and residents will be allowed to provide verbal and written public comments. Representatives will be available at the displays to answer residents' questions from 5 to 6 p.m., and after the hearing until 8 p.m.

The purpose of the open house is to offer all interested persons an opportunity to learn about and comment on the preliminary preferred alternative for the 0.5-mile Local Trax Railroad Overpass at Hively Avenue on the southeast side of Eikhart in Eikhart County. The project limits extend from Bismark Avenue to Hazel Street and

extend to crossing streets including Monger Avenue, Morton Avenue, Roosevelt Avenue, Homer Avenue, Main Street, Garden Boulevard, Norfolk Southern Railway, Sterling Avenue, Eddy Street, Hammond Avenue, Lowell Avenue and Warren Street.

The project is needed to address traffic congestion caused by approximately 70-100 trains that utilize the railroad tracks at E. Hively Avenue each day. The purpose of the project is to improve mobility and safety within the project area by eliminating vehicle backups and congestion while maintaining access and connectivity; improve the Level of Service (LOS) to a "C" on the new Hively Avenue alignment; and improve bike/pedestrian movements.

The preferred alternative meets the purpose and need of the project by realigning Hively Avenue to the south with a connection roadway to the north, and better accommodating truck movements in the area.

The preferred alternative:

- Includes an overpass to replace the at-grade crossing of Hively
  Avenue and the Norfolk Southern Rallroad tracks and allows
  vehicular traffic, bicycle and pedestrian movements and trains to move
  independently of one another. This will reduce congestion and improve mobility and
  overall travel reliability within the project area.
- · Improves the LOS to "C."
- Includes a truck route that was included after public comments were received at public involvement meeting 2.
- Improves the sidewalk network greatly, including new, connected, ADA-compliant sidewalks along Hively Avenue and adjacent side streets.
- Allows a connection to Monger Elementary School, El Rosal supermarket, churches, and residential and business properties; which is an overall benefit to the community.
- Provides connectivity to the MapleHeart Trail and to the Environmental Center.
- Improves pedestrian access to the transit stop with ADA-compliant sidewalks and may be further enhanced by the proposed green space located between the mainline of the new roadway and bridge and the connection back to Hively on the westside.

There will be temporary and permanent right-of-way acquired for this project.

Construction is estimated to begin in 2023 and will be divided into three phases, keeping Hively Avenue and the at-grade crossings open as long as possible.

Phase 1 will keep Hively Avenue open as construction begins south of Hively

Avenue. Closures will be required on intersecting side streets including Roosevelt Avenue, Homer Avenue, Hammond

Avenue, and Warren Street. During this time a detour route will be provided utilizing SR 33 and CR 45.

- Phase 2 will require temporary closures on Monger Avenue, sections of Hively Avenue, Roosevelt Avenue, Warren Street; and a detour route will be provided utilizing Pleasant Plain Avenue, SR 20, and CR 13.
- Phase 3 includes the permanent closure of the existing Hively Avenue alignment and railroad crossing and allows traffic onto the new Hively Avenue alignment.

Federal, state, and local funds are proposed to be used to construct this project. INDOT and the Federal Highway Administration (FHWA) have agreed that, at this time, there is no substantial public

controversy concerning impacts to the community or to natural resources. The environmental study was reclassified as an EA because of impacts to residential and commercial properties. The EA and preliminary design information is available to view prior at the following locations:

- 1.Zion Missionary Church, 1135 E. Hively Ave., Elkhart, IN 46517 Benham Avenue Elkhart, IN 46517
- 2. City of Elkhart Street Department, 2421 S. 17th St. Elkhart, IN 46516
- 3. INDOT District Office, 5333 Hatfield Road, Fort Wayne, IN 46808
- City of Elkhart website: https://elkhartindiana.org/events/hively-avenue-local-trax-project/
- 5. Project documents can be mailed upon request.

Project information, including a copy of EA, are available at the City of Elikhart's website at https://elikhartindiana.org/events/hively-avenue-local-trax-project/. The presentation, boards, exhibits and handouts will be available on the City's website by July 7, 2022.

Public statements for the record will be taken as part of the public hearing procedure. All verbal statements recorded during the public hearing and all written comments submitted prior to, during and for a period of two (2) weeks following the hearing date, will be evaluated, considered and addressed in subsequent environmental

documentation. Written comments may be submitted prior to the public hearing and within the comment period to: Michael Baker International, 3815 River Crossing Parkway, Suite 20, Indianapolis, IN 46240 or ElkhartLocalTrax@mbakerintl.com. INDOT respectfully requests comments be submitted by July 31, 2022

With advance notice, INDOT will provide accommodations for persons with disabilities with regards to participation and access to project information as part of the hearings process including arranging auxiliary aids, interpretation services for the hearing impaired, services for the sight impaired and other services as needed. In addition, INDOT will provide accommodations for persons of Limited English Proficiency (LEP) requiring auxiliary aids including language interpretation services and document conversion. Such accommodations may be arranged by contacting Erin Pipkin, by phone at (317) 966-7301 or email at erin@compassoutreachsolutions.com.

This notice is published in compliance with: 1) Code of Federal Regulations, Title 23, Section 771 (CFR 771.111(h)(1) stating, "Each State must have procedures approved by the FHWA to carry out a public involvement/public hearing program."; 2) 23 CFR 450.210(a)(1)(ix) stating, "Provide for the periodic review of the effectiveness of the public involvement process to ensure that the process provides full and open access to all interested parties and revise the process, as appropriate."; and 3) The 2021 INDOT Project Development Public Involvement

Procedures Manual approved by the FHWA.

HSPAXLP

#### **Affidavit of Publication**

STATE OF IN }
COUNTY OF ELKHART }

SS

Caitlyn Peters, being duly sworn, says:

That she is Advertising Clerk of the Elkhart Truth, a daily newspaper of general circulation, printed and published in Elkhart, Elkhart County, IN; that the publication, a copy of which is attached hereto, was published in the said newspaper on the following dates:

June 30, 2022 July 07, 2022

Publication Fees:

\$ 288,11

That said newspaper was regularly issued and circulated on those dates.

SIGNED:

Caikin Veter

Subscribed to and sworn to me this 7th day of July 2022.

Rebecca Jo Barr, Notary Public 08/22/2024

REBECCA JO BARR
Notary Public, State of Indiana
Grant County
Commission # 889780
My Commission Expires
August 22, 2024

00014920 70402734

Margie Nieman
Indiana Department of Transportation
100 N. Senate Av. Room N758 PL
Indianapolis, IN 46204

AVISO LEGAL DE AUDENCIA PÚBLICA

Proyecto "Local Trax" de la Avenida Hively en el Condado "Elkhart County"

El Departamento de Transporte de Indiana y la ciudad de Elkhart tendrán una audiencia pública para informar residentes y solicitar retroacción o comentarios sobre la evaluación medio-ambiental.(EA) y la preferida alternativa para el paso superior de ferrocarril "Local Trax" en la Avenida Hively.

La audiencia pública será hospedada el día jueves, 14 de Julio, en la iglesia Zion Missionary Church, 1135 E. Hively Avenue, Elkhart, Indiana 46517. La audiencia pública empezará a las 6 p.m., y residentes podrán disponer comentarios verbales y escritos. Representantes estarán disponibles en las muestras para contestar preguntas de residentes de 5 a 6 p.m., y después de la audiencia pública hasta las 8 p.m.

El propósito de esta audiencia pública es para ofrecer todas las personas interesadas una oportunidad para aprender y comentar sobre la alternativa preferida preliminar para el 0.5-milla paso superior de ferrocarril "Local Trax" en la Avenida Hively en el lado sureste de Elkhart en el condado de Elkhart. Los límites del proyecto extienden desde la Avenida Bismark hasta la calle Hazel y extlende a las calles cruzantes/intersectantes incluyendo a la Avenidas Monger, Roosevelt y Homer, la calle Main, Garden Boulevard, Norfolk Southern Railway, la Avenida Sterling, la calle Eddy, las Avenidas Hammond y Lowell y la Calle Warren.

El Proyecto se necesita para dirigir la congestión de tráfico causada por aproximadamente 70-100 trenes que utilizan las vías de ferrocarril en la Avenida E. Hively cada día. El propósito de este proyecto es mejorar movilidad y seguridad entre el área del proyecto eliminando congestión de vehículos y a la vez manteniendo el acceso y la conectividad; mejorar el nivel de servicio (LOS) a una "C" en la nueva alineación de la Avenida Hively; y mejorar los movimientos de bicicleta y peatones.

La alternativa preferida alcanza el propósito y necesidad del proyecto por el hecho de que realinea la Avenida Hively al sur con la conexión de carretera al norte, y acomodando mejor al movimiento de camiones en el área.

The alternativa preferida:

- Incluye un paso superior para reemplazar el cruce al grado de la Avenida Hively y las vías del ferrocarril Norfolk y permite tráfico vehicular y movimiento de bicicleta y de peatones y de trenes para moverse independientemente de cada uno. Esto rebajará la congestión y mejorará la movilidad y fiabilidad de viaje/transporte del lodo en el área del proyecto
- Mejorará el "LOS" a una "C."
- Incluye una ruta de camiones que fue incluida después de comentarios públicos fueron recibidos en la reunión de involucración publica 2.
- Mejora muchísimo la red de aceras incluyendo aceras nuevas y cumplidas con ADA por la Avenida Hively y las calles paralelas de lado. Permite la conexión a la escuela Monger Elementary, el supermercado Rosal, Iglesias y propiedades residenciales y comerciales la cual será un benificio a la comunidad.
- Brinda la conectividad a la MapleHeart Trall y al Centro Medio-ambiental "Environmental Center".
- Mejora el acceso de peatones a la parada de transito con las aceras que cumplen con ADA y podrán ser mejoradas por el espacio verde propuesta ubicada entre la línea principal de la nueva carretera y el puente y la conexión de vuelta a Hively en el lado oeste.

Habrá derecho de paso temporalmente y permanentemente adquirida para este proyecto.

Construcción está estimada a empezar en el 2023 y estará dividida en tres fases manteniendo a la Avenida Hively y los cruce al grado abiertas hasta tanto tiempo que se pueda.

Des. No. 1801933

- La Fase 1 mantendrá a la avenida Hively ablerta mientras la construcción empleza al sur de la Avenida Hively. Cierres serán requiridas en las calles intersectantes incluyendo a las Avenidas Roosevelt, Homer, Hammond y la calle Warren. Durante este tiempo, una ruta alternativa/desvio será brindada utilizando SR 33 y CR 45.
- La Fase 2 requirirá cierres temporarios en la Avenida Mongor, unas secciones de la Avenida Hively, la Avenida Roosevell, la Calle Warren; y la ruta de desvío será brindada utilizando la Avenida Pleasant Plain, SR 20 y CR 13
- La Fase 3 incluye el cierre permanente del alineamiento que existe de la Avenida Hively y el cruce de ferrocarril y permite tráfico en el alineamiento nuevo de la Avenida Hively

Fondos federales, locales y del estado están propuestas para ser utilizadas en la construcción de este proyecto. INDOT y el "Federal Highway Administration" (FHWA) han estado de acuerdo que, en este momento, no hay controversia pública sustancial relativo a los impactos a la comunidad o a los recursos naturales. El estudio medioambiental fue reclasificado como un EA por los impactos a las propiedades residenciales y comerciales. El EA y la información del diseño preliminar están disponibles para ver en las siguientes ubicaciones:

- Zion Missionary Church, 1135 E. Hively Ave., Elkhart, IN 46517
   City of Elkhart Street Department, 2421 S. 17th St. Elkhart, IN 46516
   INDOT District Office, 5333 Hatfield Road, Fort Wayne, IN 46808
   City of Elkhart website: https://elkhartindiana.org/events/hively-avenue-local-trax-project/
- 5.Documentos del proyecto podrán ser enviados por correo a petición.

Información del proyecto, incluyendo una copia de EA, estarán disponibles en la pagina web de la ciudad de Elkhart en https://elkhartindiana.org/events/hiveiyavenue-local-trax-project/. La presentación, tableros, exposiciones y volantes estarán disponibles en la página web de la ciudad para el 7 de Julio, 2022.

Comentarios públicos para el registro se tomarán como parte del procedimiento de. la audiencia pública. Todos los comentarios verbales grabadas durante la audiencia pública y todos los comentarios escritos presentados antes de, durante y por un periodo de dos (2) semanas después de la fecha de la audiencia pública serán evaluados, considerados y dirigidos en documentación medioambiental posterior. Comentarios escritos podrán ser presentados antes de la audiencia pública y dentro del periodo de comentarios a: Michael Baker International, 3815 River Crossing Parkway, Sulte 20, Indianapolis, IN 46240 or ElkhartLocalTrax@mbakerintl.com. INDOT con respeto pedimos los comentarios presentados para el 31 de jullo,

Con aviso avanzado, INDOT brindara alojamientos para personas con discapacidades con respecto a la participación y el acceso a la información del proyecto como parte del proceso de la audiencia pública incluyendo organizando a ayudantes auxiliares, servicios de interpretación para personas con discapacidad auditiva, servicios para personas con discapacidad de visión y otros servicios necesarios. Además, INDOT brindará alojamientos para personas con competencia de ingles limitada "Limited English Proficiency" (LEP) requiriendo ayudantes auxiliares incluyendo servicios de interpretación de idiomas y traducción de documentos. Estos alojamientos podrán ser organizados contactando a Erin Pipkin por teléfono: (317) 966-7301 o correo electrónico/ email en: erin@compassoutreachsolutions.com.

Este aviso está publicado en cumplimiento con: 1) Code of Federal Regulations, Title 23, Section 771 (CFR 771.111(h)(1) que dice "Cada estado deberá tener procedimientos aprobados por el FHWA para realizar un programa de audiencia publica 2) 23 CFR 450.210(a)(1)(ix) que dice, "Proveer la revisión periódica de la efecacia del proceso de involucramiento público para asegurar que el proceso brinda acceso abierto y completo a todas las personas interesadas y revisa el proceso como apropiado" y 3) El Manual de desarrollo del procedimiento de involucración Publica de INDOTA 2021 aprobada por el FHWA.

## Aviso de audiencia pública: Detalles del Proyecto "Local Trax" en la Avenida Hively:

- jueves 14 de julio, 2022
- audiencia pública:
  - a las 6 p.m.
  - Casa abierta: de 5-6,7-8 p.m.
- en la Iglesia"Zion Missionary Church"
- 1135 E. Hively Avenue Elkhart, IN 46517

Comentarios públicos son solicitadas para el 31 de julio, 2022.

Michael Baker International 3815 River Crossing Parkway Suite 20 Indianapolis, IN 46240

www.elkhartindiana.org



# Notice of Public Hearing: Hively Avenue Local Trax Project



The Indiana Department of Transportation (INDOT) and the City of Elkhart have published the Environmental Assessment for the Hively Avenue Local Trax project in Elkhart County.

To inform residents and solicit feedback about the preferred alternative, a public hearing is being held Thursday, July 14, 2022.

The preferred alternative replaces the at-grade crossing on Hively Avenue with a bridge relocated to the south to carry Hively Avenue traffic over the railroad tracks.

The project is needed to address traffic congestion caused by approximately 70-100 trains that utilize the railroad tracks at E. Hively Avenue each day. The purpose of the project is to improve mobility and safety within the project area by eliminating vehicle backups and

congestion while maintaining access and connectivity, and improving bike and pedestrian movements.

#### **HEARING DETAILS:**

Thursday, July 14, 2022 Hearing: 6 p.m. Open house: 5-6, 7-8 p.m. Zion Missionary Church 1135 E. Hively Avenue Elkhart, IN 46517

Public comments are requested by July 31, 2022.







# Notice of Public Hearing: Hively Avenue Local Trax Project

The Indiana Department of Transportation (INDOT) and the City of Elkhart have published the Environmental Assessment for the Hively Avenue Local Trax project in Elkhart County.

To inform residents and solicit feedback about the preferred alternative, a public hearing is being held Thursday, July 14, 2022.

The preferred alternative replaces the at-grade crossing on Hively Avenue with a bridge relocated to the south to carry Hively Avenue traffic over the railroad tracks.

The project is needed to address traffic congestion caused by approximately 70-100 trains that utilize the railroad tracks at E. Hively Avenue each day. The purpose of the project is to improve mobility and safety within the project area by eliminating vehicle backups and congestion while maintaining access and connectivity, and improving bike and pedestrian movements.



# Please join us for the public hearing:

Thursday, July 14, 2022

Hearing: 6 p.m.

Open house: 5-6, 7-8 p.m.

Zion Missionary Church 1135 E. Hively Avenue Elkhart, IN 46517





# Aviso de audiencia pública: Detalles del Proyecto "Local Trax" en la Avenida Hively:

- jueves 14 de julio, 2022
- audiencia pública: a las 6 p.m., Casa abierta: de 5-6, 7-8 p.m.
  - en la Iglesia "Zion Missionary Church"
  - 1135 E. Hively Avenue, Elkhart, IN 46517



El Departamento de Transporte de Indiana (INDOT) y la ciudad de Elkhart han publicado la evaluación medio-ambiental el Proyecto "Local Trax" en la Avenida Hively en el Condado de Elkhart.

Para informar residentes y solicitar comentarios y opiniones sobre la alternativa preferida, una audiencia pública se llevará a cabo el jueves 14 de Julio, 2022

La alternativa preferida reemplaza el cruce al-grado en la avenida Hively con un puente reubicado sl sur y lleva al tráfico de la Avenida Hively por encima de las vías del ferrocarril.

El proyecto se necesita para dirigir la congestión de tráfico causada por aproximadamente 70-100 trenes que utilizan las vías de ferrocarril en la Avenida E. Hively cada día. El propósito de este proyecto es mejorar movilidad y seguridad entre el área del proyecto eliminando congestión de vehículos y a la vez manteniendo el acceso y la conectividad; mejorar el nivel de servicio (LOS) a una "C" en la nueva alineación de la Avenida Hively; y mejorar el movimiento de bicicleta y peatones.





# Public Hearing In-Person Meeting Materials



#### **INDIANA DEPARTMENT OF TRANSPORTATION**



Thursday, July 14, 2022

Welcome local residents, interested citizens and elected officials,

Welcome to the City of Elkhart and Indiana Department of Transportation's (INDOT) public hearing regarding the Proposed Hively Avenue Local Trax Railroad Grade Separation project in Elkhart.

The purpose of this public hearing is to offer all interested persons an opportunity to comment on current design plans and the environmental document for this project.

There are several ways your comments may be presented this evening and following tonight's public hearing. You may submit comments in the following manner:

- 1. **Complete** a comment form and return it to an INDOT, Elkhart or project team representative attending the public hearing. Comment forms are available at the sign-in table and also included in your information packet.
- 2. **Participate** as speaker during the comment session following tonight's presentation.
- 3. **E-mail** comments to ElkhartLocalTrax@mbakerintl.com.
- 4. **Mail** comments to 3815 River Crossing Parkway, Suite 20, Indianapolis, IN 46240. Please note Hively Avenue Local Trax on your correspondence.
- 5. **Visit** <a href="https://elkhartindiana.org/government/street-department/hively-overpass/">https://elkhartindiana.org/government/street-department/hively-overpass/</a> to learn more about this project.
- 6. **Submit** comments (or have comments postmarked by) **July 31, 2022.** Comments will be reviewed and considered as part of INDOT's and the City of Elkhart's decision-making process.
- 7. **Questions?** Contact INDOT Customer Service at 1-855-INDOT-4-U (1-855-463-6848).

The purpose of the hearing is to offer all interested persons an opportunity to learn about and comment on the preferred alternative for the 0.5-mile Local Trax Railroad Overpass at Hively Avenue on the southeast side of Elkhart in Elkhart County. The project limits extend from Bismark Avenue to Hazel Street and extend to crossing streets including Monger Avenue, Morton Avenue, Roosevelt Avenue, Homer Avenue, Main Street, Garden Boulevard, Norfolk Southern Railway, Sterling Avenue, Eddy Street, Hammond Avenue, Lowell Avenue and Warren Street.

The project is needed to address traffic congestion caused by approximately 70-100 trains that utilize the railroad tracks at E. Hively Avenue each day. The purpose of the project is to improve mobility and safety within the project area by eliminating vehicle backups and congestion while maintaining access and connectivity; and improve bike/pedestrian movements.

The preferred alternative meets the purpose and need of the project by realigning Hively Avenue to the south with a connection roadway to the north, and better accommodating truck movements in the area.



#### The preferred alternative:

- Includes an overpass to replace the at-grade crossing of Hively Avenue and the Norfolk Southern Railroad tracks and allows vehicular traffic, bicycle and pedestrian movements and trains to move independently of one another. This will reduce congestion and improve mobility and overall travel reliability within the project area.
- Includes improvements to Warren Street to facilitate truck movements was developed based on feedback received at public involvement meeting 2. Includes extensive sidewalk improvements to the network, including new, connected, ADA-compliant sidewalks along Hively Avenue and adjacent side streets.
- Provides continuous network connection to Monger Elementary School, the Environmental Center, the MapleHeart Trial, El Rosal supermarket, churches, and residential
- Improves pedestrian access to the transit stop with ADA-compliant sidewalks and may be further enhanced by the proposed green space located between the mainline of the new roadway and bridge and the connection back to Hively on the westside.

There will be temporary and permanent right-of-way (land) acquired for this project.

Construction is estimated to begin in 2023 and will be divided into phases, keeping Hively Avenue and the at-grade crossings open as long as possible.



#### **Public Hearing Agenda**

- 5 p.m. Doors open and project team is available for questions
- 6 p.m. Formal presentation, followed immediately by the public comment session
- 8 p.m. Hearing adjourns

All substantive comments received prior to, during and following the public hearing will be evaluated and responded to in writing within subsequent project documentation. The documentation will address concerns presented during the public hearing process and describe project decisions reached following careful consideration of the views and concerns of the public.

# The project team will be available in the display area to explain project details and address questions prior to and following the public hearing.

Federal, state, and local funds are proposed to be used to construct this project. INDOT and the Federal Highway Administration (FHWA) have agreed that, at this time, there is no substantial public controversy concerning impacts to the community or natural resources. The environmental study was reclassified as an EA because of its impacts to residential and commercial properties.

The EA and preliminary design information are available to view prior at the following locations:

- Zion Missionary Church, 1135 E. Hively Ave., Elkhart, IN 46517
- City of Elkhart Street Department, 2421 S. 17th St. Elkhart, IN 46516
- INDOT District Office, 5333 Hatfield Road, Fort Wayne, IN 46808
- City of Elkhart website: https://elkhartindiana.org/events/hively-avenue-local-trax-project/
- Project documents can be mailed upon request.

#### Thank you for attending tonight's public hearing.



Or Mail:





#### **Hively Avenue Overpass Project**

INDOT Des No. 1801933

#### More information can be found at the City of Elkhart's website:

https://elkhartindiana.org/government/street-department/hively-overpass/

#### You can also direct inquires and comments via email:

ElkhartLocalTrax@mbakerintl.com

Michael Baker International 3815 River Crossing Parkway, Suite 20 Indianapolis, IN 46240

Or Phone:

Local Representative: Ryan Clussman

Office Phone: 574-293-2572, ext. 2222

Consultant Representative:

Charles Boltz

Office Phone: 317-663-8430

Comment Form								
Date	_							
First Name	 Last Name	 Address	City	State	ZIP			
Email (optional)								
Please Leave Co	mments Below:							













Comment Continued:						









# Hively Avenue Local Trax Project

#### **Preferred Alternative**

INDOT and the City of Elkhart are proposing the construction of an overpass and the realignment of E. Hively Avenue on the southeast side of Elkhart in Elkhart County.

The project is needed to address traffic congestion caused by approximately 70-100 trains that utilize the railroad tracks at E. Hively Avenue each day. The purpose of the project is to improve mobility and safety within the project area by eliminating vehicle backups and congestion while maintaining access and connectivity; improve the Level of Service (LOS) to a "C" on the new Hively Avenue alignment; and improve bike/pedestrian movements.

The preferred alternative meets the purpose and need of the project by realigning Hively Avenue to the south with a connection roadway to the north, and better accommodating truck movements in the area.



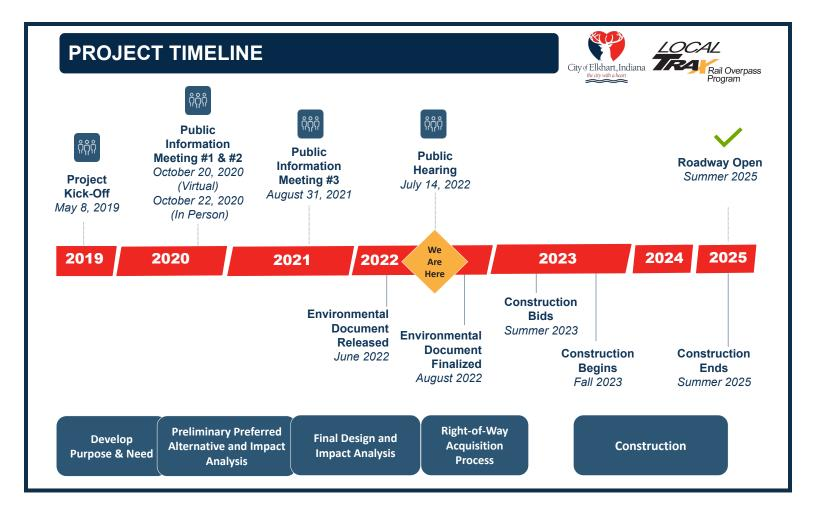
### **Land Acquisition**

Both temporary and permanent right-of-way (land) will be required for construction, including:

- Approximately 10.32 of permanent right-of-way (ROW) to accommodate the proposed project footprint (6.23 acres residential, 3.72 acres commercial, and 0.37 acre from other land use including 0.11 acre from Elkhart Community Schools, 0.12 acre from churches and 0.14 acre from utilities).
- Approximately 0.88 acre of temporary ROW for grading and construction activities (0.17 acre residential, 0.14 commercial, and 0.57 acre from other land use including 0.02 from churches and 0.55 from the Norfolk Southern Railroad Company).

Land acquisition has already begun, and all properties that will be fully acquired have been contacted already. Appraisal work is also starting currently and all properties that are partially impacted by this project should be contacted by the end of October 2022. **July 2022** 

**B28** Des. No. 1801933



## **Construction Schedule and Phasing**

Construction is estimated to begin in 2023 and will be divided into phases, keeping Hively Avenue and the at-grade crossings open as long as possible. Total construction time is anticipated to be 30 months.

- Phase I will require temporary closures along Hively, Monger, Morton, Roosevelt Ave., Homer Ave., Eddy St., Lowell
  Ave., Warren Ave., Sterling Ave., and Hammond Avenue. Closures during this time will be for short durations at each
  location for utility relocations.
- Phase 2 will keep Hively Avenue open as construction begins south of Hively Avenue. Major work to be completed during this phase includes reconstruction of Warren Street from Hively Avenue down to Hammond Avenue and the re-alignment of Hammond Avenue from just north of Yuma Avenue to Hively Avenue. Closures will be required on intersecting side streets including Roosevelt Avenue, Homer Avenue, Hammond Avenue, and Warren Street. During this time a detour route will be provided utilizing SR 33 and CR 45 for the Hammond Avenue closure.
- Phase 3A will require temporary closures on Roosevelt Avenue, Homer Avenue, Lowell Avenue and sections of Hively Avenue. During this phase of construction the main approach roadway and MSE walls will be constructed along the new Hively Avenue alignment. Due to settlement concerns this portion of construction will require 6 months post construction to allow for natural settlement. A detour for Hively will use the newly constructed Warren Street going south to connect to Hammond Avenue north to the original Hively Avenue.

#### **Estimated Cost**

The estimated cost approximately \$30.4 million, including \$3.3 million for engineering and right-of-way design, \$6.7 million for right-of-way acquisition, and \$20.4 for construction.

https://elkhartindiana.org/government/street-department/hively-overpass/





# Hively Avenue Local Trax Frequently Asked Questions July 2022

#### **Project Scope**

#### • What is the purpose and need of the Hively Avenue Local Trax Project?

The project is needed to address traffic congestion caused by approximately 70-100 trains that utilize the railroad tracks at E. Hively Avenue each day. The purpose of the project is to improve mobility and safety within the project area by eliminating vehicle backups and congestion while maintaining access and connectivity; and improve bike/pedestrian movements.

#### • What are the limits of this project?

The project limits extend from Bismark Avenue to Hazel Street and extend to crossing streets including Monger Avenue, Morton Avenue, Roosevelt Avenue, Homer Avenue, Main Street, Garden Boulevard, Norfolk Southern Railway, Sterling Avenue, Eddy Street, Hammond Avenue, Lowell Avenue and Warren Street.

#### What role does Norfolk Southern play in this plan?

Norfolk Southern Railroad is a major stakeholder in the project. The project team has worked closely with them to develop the purpose and need of the project and will continue to do so.

#### What is the preferred alternative?

The preferred alternative realigns Hively Avenue to the south with a connection roadway to the north, and better accommodates truck movements in the area. Specifically, the preferred alternative:

- O Includes an overpass to replace the at-grade crossing of Hively Avenue and the Norfolk Southern Railroad tracks and allows vehicular traffic and pedestrian movements and trains to move independently of one another. This will reduce congestion and improve mobility and overall travel reliability within the project area.
- Includes improvements to Warren Street to facilitate truck movements was developed based on feedback received at public involvement meeting 2.
- Includes extensive sidewalk improvements to the network, including new, connected, ADAcompliant sidewalks along Hively Avenue and adjacent side streets.





- o Provides a continuous network creating connectivity to Monger Elementary School, the Environmental Center, the MapleHeart Trail, churches, residential and local businesses.
- o Improves connectivity and access to the local supermarket.
- Improves pedestrian access to the transit stop with ADA-compliant sidewalks and may be further
  enhanced by the proposed green space located between the mainline of the new roadway and bridge
  and the connection back to Hively on the westside.

#### What will the overpass look like?

The new bridge will be approximately 550 feet long and 45'-1" wide with a 32-foot curb to curb width. The bridge will provide 23.60 feet of vertical clearance which meets the minimum clearance height requirements for bridges over a railroad. The bridge will provide a 10'-7" Sidewalk, 2-foot left shoulder, two 12-foot travel lanes and a 6-foot right shoulder.

#### Schedule

#### What is the anticipated construction timeline?

Construction is estimated to begin in 2023 and will be divided into phases, keeping Hively Avenue and the at-grade crossings open as long as possible. Total construction time is anticipated to be 30 months.

- Phase 1 will require temporary closures along Hively, Monger, Morton, Roosevelt Ave., Homer Ave.,
   Eddy St., Lowell Ave., Warren Ave., Sterling Ave., and Hammond Avenue. Closures during this time will be for short durations at each location for utility relocations.
- O Phase 2 will keep Hively Avenue open as construction begins south of Hively Avenue. Major work to be completed during this phase includes reconstruction of Warren Street from Hively Avenue down to Hammond Avenue and the re-alignment of Hammond Avenue from just north of Yuma Avenue to Hively Avenue. Closures will be required on intersecting side streets including Roosevelt Avenue, Homer Avenue, Hammond Avenue, and Warren Street. During this time a detour route will be provided utilizing SR 33 and CR 45 for the Hammond Avenue closure.
- O Phase 3A will require temporary closures on Roosevelt Avenue, Homer Avenue, Lowell Avenue and sections of Hively Avenue. During this phase of construction the main approach roadway and MSE walls will be constructed along the new Hively Avenue alignment. Due to settlement concerns this portion of construction will require 6 months post construction to allow for natural settlement. A detour for Hively will use the newly constructed Warren Street going south to connect to Hammond Avenue north to the original Hively Avenue.





- O Phase 3B will be a shorter-term construction phase which ties the new Hively alignment into the existing. This will include the reconstruction of intersections at Monger and Hively, Roosevelt and Hively, Warren and Hively, and Hazel Street and Hively. Additional work will include the re-alignment to connect Lowell Avenue and Eddy Street directly to Sterling Avenue. A posted detour route will be provided during this phase which incorporates the use of Pleasant Plain Avenue, Mishawaka Road and County Road 13.
- Phase 4 will construct the new Roosevelt Avenue connection to Main Street and provide final construction modifications to Main Street, Morton Avenue, Garden Boulevard, and Sterling/Hammond Avenue.
- Are you coordinating with other local projects on the construction schedule?
   Yes

#### **Funding**

What is the estimated cost?

The cost is approximately \$30.4 million, including:

Engineering & R/W Design: \$3.3 Million
 Right of Way Acquisition: \$6.7 Million
 Construction Cost: \$20.4 Million

- Is all funding for design and construction secured?
   Yes.
- Will Federal, State and local funds be used?

Both State and Local funds will be used for this project.





#### **Land Acquisition**

Does the state need additional land to construct the project? If so, how much is needed?
 Yes, temporary and permanent right-of-way (land) will be required.

The project requires approximately 10.32 of permanent right-of-way (ROW) to accommodate the proposed project footprint (6.23 acres residential, 3.72 acres commercial, and 0.37 acre from other land use including 0.11 acre from Elkhart Community Schools, 0.12 acre from churches and 0.14 acre from utilities). The project also requires approximately 0.88 acre of temporary ROW for grading and construction activities (0.17 acre residential, 0.14 commercial, and 0.57 acre from other land use including 0.02 from churches and 0.55 from the Norfolk Southern Railroad Company).

When will land acquisition start?

Land acquisition has already begun, and all properties that will be fully acquired have been contacted already. Appraisal work is also starting currently and all properties that are partially impacted by this project should be contacted by the end of October 2022.

#### **Traffic Considerations**

- Will access be maintained for businesses and residences during construction?
   Access to all properties will be maintained during construction.
- Will this project improve travel time and reliability through this area?
   Yes, overall, travel times and reliability will improve due to the elimination of the at-grade railroad crossing.





#### **Emergency Access and Safety**

 Are INDOT and the City of Elkhart coordinating with local emergency responders during the environmental study and design?

Yes, emergency responders are a major stakeholder and have been engaged throughout the project.

How will this project impact emergency response time?
 Removal of the at-grade intersections will provide emergency services with a route that has a "known" travel time that cannot be impacted by stopped trains on the tracks. As with any roadway, motorists will be expected to pull over/stagger to allow passage for emergency vehicles.

#### **Public Involvement**

- How has the public been involved in the project? INDOT and the City of Elkhart have hosted three public information meetings in addition to this hearing. Communication tools have been and will continue to be provided through a variety of channels including the City's website: <a href="https://elkhartindiana.org/government/street-department/hively-overpass/">https://elkhartindiana.org/government/street-department/hively-overpass/</a>, local media, and mailers/handouts. Based on community context, meeting notification materials have been translated to Spanish to effectively reach as many people as possible in the community.
- Are the meeting presentations, exhibits and fact sheets available online? If so, where?
   Yes, all project information is available at the City of Elkhart's website:
   <a href="https://elkhartindiana.org/government/street-department/hively-overpass/">https://elkhartindiana.org/government/street-department/hively-overpass/</a>.
- When will the public comment period close and when will the environmental document be approved?

  The public comment period closes on July 31, 2022. and the environmental document is expected to be approved late Summer 2022.





# **Public Hearing Presentation**







Hively Avenue Overpass Project Public Hearing In-Person July 14, 2022 5:00 PM - 8:00 PM Zion Missionary Church

1

# Agenda

- Project Team Information
- Overview and Timeline
- Existing Deficiencies
- Purpose and Need
- Preferred Alternative
- Environmental Analysis and Preliminary Property Impacts
- Comments and Feedback
- Next Steps and Timeline

2

# Welcome

- Project Information: Hively Avenue Overpass, Hively Avenue over Norfolk Southern RR and Main St, Des No 1801933
  - Project display area
  - Availability of Environmental Document
    - Zion Missionary Church, 1135 E Hively Avenue Elkhart, IN 46517
    - City of Elkhart Street Department, 2421 S. 17th St. Elkhart, IN 46516
    - INDOT District Office, 5333 Hatfield Road, Fort Wayne, IN 46808
    - City of Elkhart website: https://elkhartindiana.org/events/hively-avenue-local-trax-project/
- Purpose and Format for the Public Hearing
  - Sign-in table w/information handouts
  - Presentation and public comment session
    - If you would like to speak, please sign in on public comment sign in sheet
  - Formal comment recordation (separate table)
  - Written (comment sheet or e-mail) comments
- Public Comment Period Closes July 31, 2022

3

## Introductions

- Project Team Members:
  - INDOT
  - City of Elkhart
  - Michael Baker
  - Burgess and Niple
  - VS Engineering
  - SJCA
  - Compass Outreach Solutions
  - Boomerang Ventures, LLC
  - Jdeahl Consulting, LLC







**BURGESS & NIPLE** Engineers • Architects • Planners







4

## **Public Notice**

- A legal notice of the hearing was posted on Thursday June 30 and July
   7 in two local newspapers:
  - Goshen News
  - Elkhart Truth
- A notice of the hearing was mailed out to property owners within the immediate project area and other stakeholders
- Announcement of hearing was posted to the City of Elkhart's website:

https://elkhartindiana.org/events/hively-avenue-local-trax-project/

5

# **Project Stakeholders**

- City of Elkhart
- INDOT
- Norfolk Southern Railroad
- MACOG
- Residents and Landowners
- Businesses
- Elected Officials
- Police, Fire and School Corporation

6

# **Brief Project Overview**

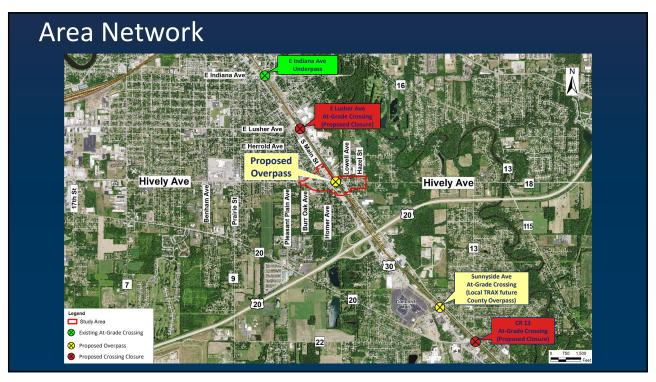
- Elkhart funded Preliminary Feasibility Study (2017)
- Project Advances with Local Trax Funding (2019)
- Phase 1 Engineering and Environmental Studies (On-going)
  - Engineer's Report (2019)
  - Public Meeting (virtual and in-person) in October 2020
  - Approved Environmental Document expected in Summer 2022 \*This is the critical path for property acquisitions for right-of-way.



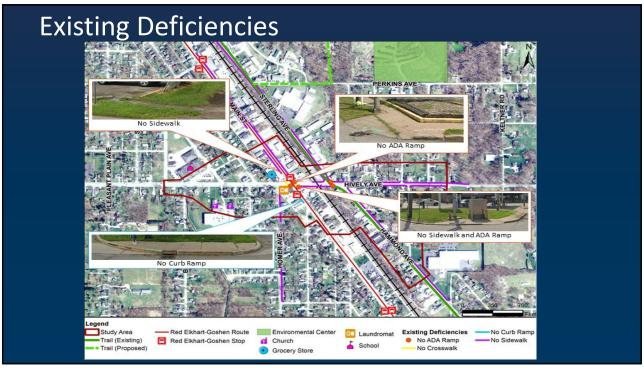
7



8







11

# **Existing Deficiencies & Proposed Improvements**

- Stopped Traffic Movements
  - Traffic will continue to flow for bicyclists, pedestrians, and vehicles and there will be limited disruptions during construction
- Drainage and Utilities
  - Working with the City to determine utility impacts and improvements
- Sidewalks/Trail Connection
  - New ADA compliant sidewalks will provide connection to the Maple Heart Trail and other side streets
- Truck Movements
  - Identified official truck route on Warren St., south to Hammond

12

# Purpose and Need

- The project is needed to address traffic congestion, lack of mobility, and safety concerns at the existing at-grade crossing of East Hively Avenue and Norfolk Southern Railroad.
  - 6,000 vehicles traveling along Hively Avenue per day
  - 70-100 trains per day
- The purpose of the project is to improve mobility and safety within the project area by eliminating vehicle backups and congestion while maintaining, as much as possible, access and connectivity.

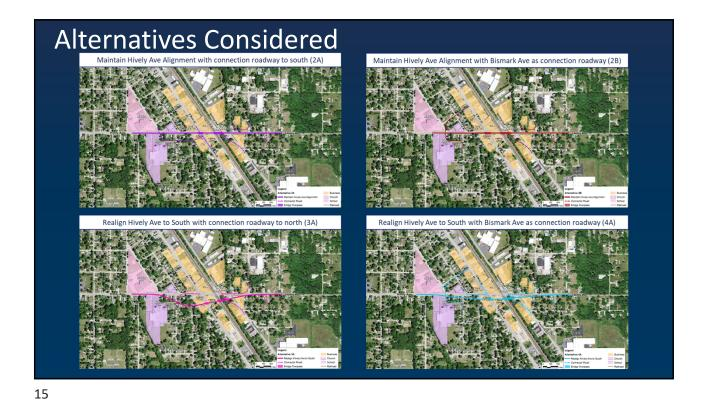
13

# No Build Alternative & Traffic

- The No Build (do nothing) alternative would leave the existing at-grade crossing of Hively Avenue and Norfolk Southern Railroad in place, as is, with minor improvements and routine maintenance. The existing deficiencies would continue to cause safety concerns, limit mobility and access, and fail to meet ADA requirements.
- The No Build does not meet the purpose and need of the project and provides no net benefit to the community. However, the No Build alternative is an important part of project evaluation as a baseline condition.

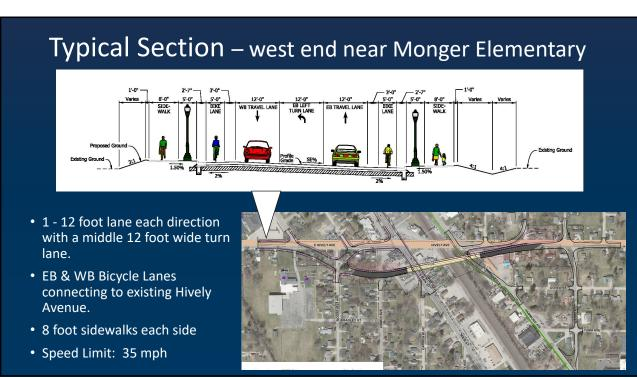
MACOG Traffic Data							
Location	Current ADT (based on 2019)	Future ADT 2044 No Build	Future ADT 2044 Build				
Hively Avenue RR Crossing	6,000	8,200	9,900 ( Grade-separated)				

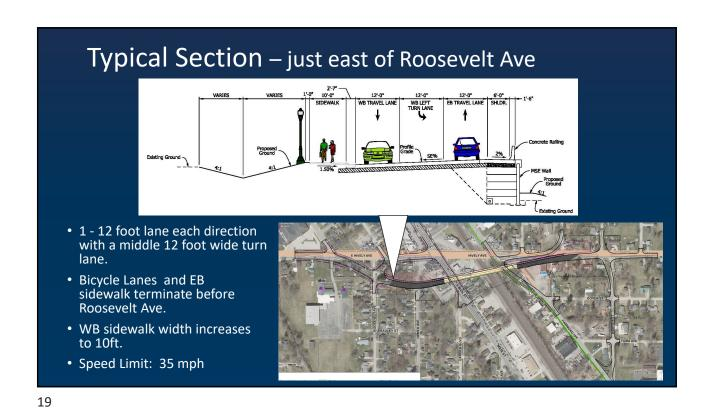
14









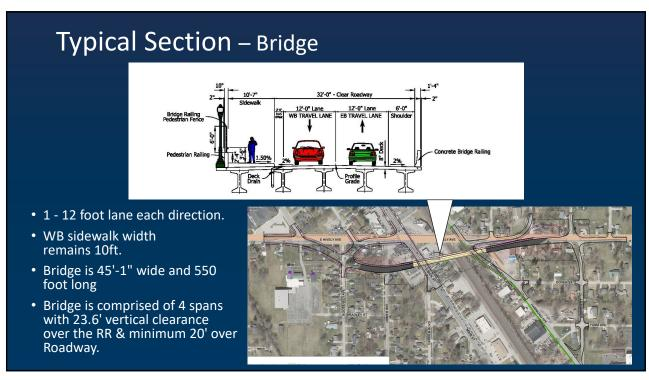


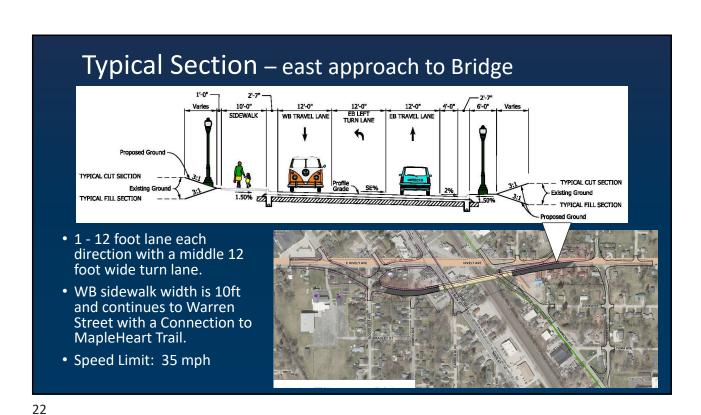
Typical Section – west Bridge approach

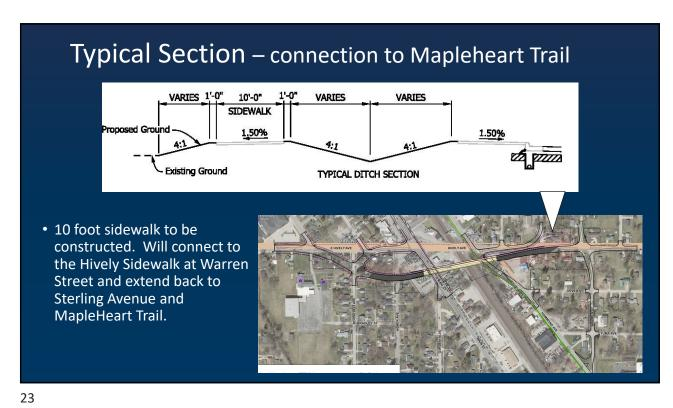
\*\*Topical Section – west Bridge

Des. No. 1801933 B45

20







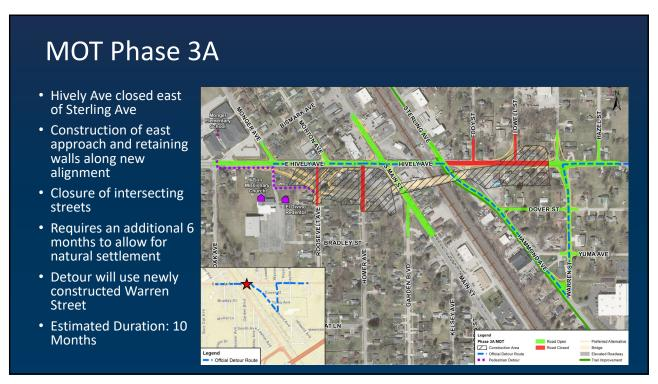
# Construction Timeline & Maintenance of Traffic (MOT)

- Construction is estimated to begin in 2023
- Construction will be divided into phases, keeping Hively Avenue and the at-grade crossings open as long as possible.
- Total construction is anticipated to be 30 months
- Traffic will be detoured as needed during construction
- MOT Phase 1
  - Temporary closures for short durations will occur for utility relocations

24

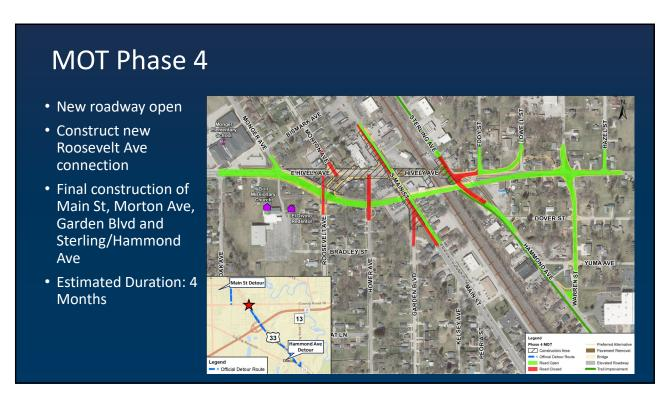
# Hively Ave remains open Construction south of Hively Ave Reconstruction of Warren Street Realignment of Hammond Ave Detour while Hammond is closed Estimated Duration: 8 Months

25



26






# **Total Project Cost:**

Total Project Cost	State Portion	Local Portion
30.4 Million	17.0 Million	13.4 Million

29

# National Environmental Policy Act (NEPA) 1970

- NEPA requires federal agencies to assess the environmental effects of their proposed actions prior to making decisions
- Project Context:
  - Safety and mobility
  - Community and Environmental Justice Impacts
  - Property Impacts and Displacements



30

## Preferred Alternative: Environmental Impacts

Environmental Resource	Impact/Assessment
Potential Hazardous Waste Sites (additional assessment is on-going)	13
Streams/Wetlands	0
Floodplain	0
Farmlands	0
Sole Source Aquifer	Agency coordination is on-going
Water Wells	0
Environmental Justice (EJ) Impacts	Yes
Noise, Air Quality, & Other Community Impacts	Minimal
Historic Properties	0
Section 4(f) Resource (Parks, Trails)	temporary occupancy

31

## Community Context & Environmental Justice (EJ)

- Executive Order 12898, issued in 1994, established the responsibility of each Federal agency to "make achieving environmental justice part of its mission by identifying and addressing, as appropriate, disproportionately high and adverse human health or environmental effects of its programs, policies, and activities on minority populations and low-income populations ...."
  - Executive Order 12898: <u>Federal Actions To Address Environmental</u> Justice in Minority Populations and Low-Income Populations
- An accompanying Presidential Memorandum directed that human health, economic, and social effects, including effects on minority communities and low-income communities, be included in the analysis of environmental effects pursuant to NEPA.
  - Presidential Memorandum: <u>Executive Order on Federal Actions to Address Environmental Justice in Minority Populations and Low-Income Populations</u>

32

## Community and Environmental Justice Impacts

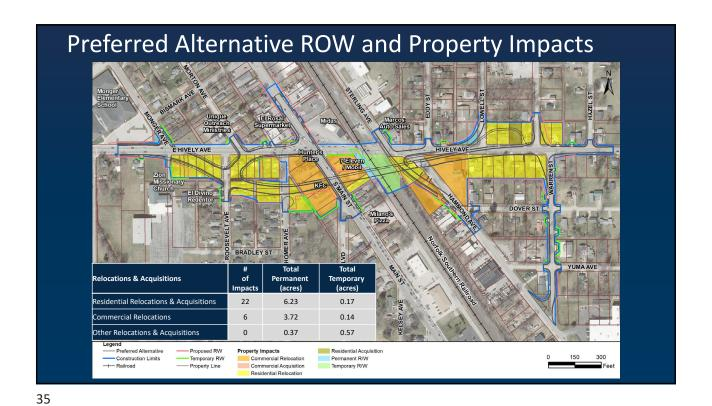
- The entire Study Area is comprised of EJ populations: minority, low-income, and minority and low income. The Latino population is well established and there are households where Spanish is the primary language.
- Community impacts are minimal including noise and property impacts to Monger Elementary, Zion Missionary Church, and El Rosal Supermarket.
- The project has minimized property impacts to the extent possible. The project will require twenty-two (22) residential and six (6) commercial displacements. These impacts could not be avoided.
- The property impacts do present adverse effects to EJ populations. However, all build alternatives have comparable property impacts. The No Build would provide no net improvement or benefits and the existing deficiencies would remain.
- Additional measures have been taken to ensure that EJ populations receive due consideration and equitable benefits from the project.

33

## Benefits of No Build vs Preferred Alternative

Benefits	No Build	Preferred Alternative
Creates connectivity/mobility	Х	✓
Eliminates traffic backups/congestion at Norfolk Southern RR crossing	Х	✓
Creates sidewalk connection along Hively Avenue	Х	✓
Creates a safe pedestrian crossing over the Norfolk Southern RR	Х	✓
ADA compliant curb ramps and sidewalk	х	✓
Improved pedestrian facilities with clear crosswalk markings and lighting signals	х	✓
Connection to existing MapleHeart Trail and proposed extension	Х	✓
Improved accessibility to bus flag stop locations	Х	✓
Improved Elementary School 1 mile walk zone	Х	✓

34





B53 Des. No. 1801933

Grocery Store School

## **Project Status**

- The Environmental Assessment (EA) will be finalized after the Public Hearing comment period is over on July 31, 2022
- Sensitive resources, hazardous materials, property impacts, and construction duration continue to be concerns
  - Avoidance and minimization of impacts to property, travel during construction and post construction access and mobility have been incorporated into plan designs
- A Conceptual Site Relocation Study and Kitchen Table Meetings were conducted directly with impacted renters, homeowners, and business owners. Coordination is on-going.

37

### Additional Information on Property Acquisition & Relocations





#### RELOCATION

YOUR RIGHTS AND BENEFITS AS A DISPLACED PERSON UNDER THE FEDERAL RELOCATION ASSISTANCE PROGRAM

SUS DERECHOS Y BENEFICIOS COMO PERSONA DESPLAZADA DE ACUERDO CON EL PROGRAMA FEDERAL DE ASISTENCIA PARA LA REUBICACIÓN

#### ACOUISITION

ACQUIRING REAL PROPERTY FOR FEDERAL AND FEDERAL AND PROJECTS

#### More information can be found at:

https://www.in.gov/indot/projects/files/FHWA-Relocation-Brochure-GREEN.pdf https://www.in.gov/indot/projects/files/FHWA-Relocation-Brochure-SPANISH.pdf https://www.in.gov/indot/projects/files/FHWA-Acquisition-Brochure-BLUE.pdf

38



39

## **Submit Public Comments**

Leave comment sheet or provide formal comment during the meeting or submit written comments via mail or email by July 31, 2022

Mail: Michael Baker International 3815 River Crossing Parkway, Suite 20 Indianapolis, IN 46240

Email: ElkhartLocalTrax@mbakerintl.com

Documents are also available to view at:

- Zion Missionary Church, 1135 E Hively Avenue Elkhart, IN 46517
- City of Elkhart Street Department, 2421 S. 17th St. Elkhart, IN 46516
- INDOT District Office, 5333 Hatfield Road, Fort Wayne, IN 46808
- City of Elkhart website: <a href="https://elkhartindiana.org/events/hively-avenue-local-trax-project/">https://elkhartindiana.org/events/hively-avenue-local-trax-project/</a>

40

## **Additional Information**



www.elkhartindiana.org www.indot.in.gov



@CityOfElkhartIN @INDOTNortheast



@CityofElkhartIN @INDOTNortheast

41

## **Project Contact Representatives Information**







Consultant Representative, Michael Baker International Contact: Charles Boltz Phone: 317-663-8430

Local Representative, City of Elkhart Contact: Ryan Clussman Office Phone: 574-293-2572, ext 2222

State Representative, INDOT Contact: Jason Holder Office Phone: 317-233-3427

42









## Public Hearing Sign-in Sheets







Name (First and Last)	Address	Do you live or is your Business in the Project Study Area? (Please put Yes or No)	Company/Email
Fred Redding	1916 E. Hively Ove		
Darlys angel	57781 8th treet		
I heent Cover	2312 Haw thorne D.		
Harry C Robin	2717 WAEDT		
JIM HARTER	821 E. Hively		
Margaret Reyes	2722 mainst		
PAVEZ KARARDIN	2727 Hamond AVE.	al I	
Zan senester ?	SLETS CRUY		
Adahdyun	1002 E. H. Jay	(	
LADIM Konstantanto	2527 Hammond Ave		
Jim & Sharen Taylor	. 1		







Des. No. 1801933 Date: July 14, 2022, 5 p.m. EST Location: Zion Missionary Church, Elkhart

	Name (First and Last)	Address	Do you live or is your Business in the Project Study Area? (Please put Yes or No)	Company/Email	
	Jennifar Russall	1868 Doverst	Yes		
	Andrew ENSIII	1808 Dover 87	VES		
	LOSINA FOUST	1301 E HWELY AVE	463		
	Jeff Klein	2618 Warren St.	yes		
+1	Miguel A Espura	2801 Warren St	yes		
	Roger Mansfield	2301 Aurora Aug	yes		
	Well Marsfield	2301 Aurora Ave	yes		
	Gayle Soteld-Martin	1321 H. vely	yes		
	Shane Martin	1321 Hively	yes		
+1	Lois Martin+1	2632 Deavant D.	yes		
	RICHARD MADSEN	2612 STARK A GE.	YES		
_	Barbara Malson	2612 Stark Are	Ups		
	JANETE JEFF ULREY	2511 MORTON AVE	YES		
	Rolanda Spuples	1219 E. Hively Are.	Ges		
		1.			



Michael Baker International 3815 River Crossing Pkwy, Suite 20 Indianapolis, IN 46240 (317) 663-8430





Name (First and Last)	Address	Do you live or is your Business in the Project Study Area? (Please put Yes or No)	Company/Email
FrankLinTroyer	22117 C.R. 10 EUK, IN	No My Son Liveson H	unger
Kerry Yaw	1135 E. Hively Doe Elk	XIS	2
GRZG JOHNSON	2726 5 mail	yes	
Jane of Stan Hunsberg	er 22927 Catalog Ct God	ien No	
Anthony MODRE	1801 E. HIVELY AVE	yes	
FRAX HUNTER	24035, MAN	JES	
Roger Weaver	58095 Homer Ave	No	
Larry Rabe	24841 C.R. 22	Yes	
Lawrey Shank	2567 Warren St	Jes	
Karly Dorius	1215 E. Hivelyain	Yes Yes	
Marya Terry Sander	2608 Monger Que	Yes	
Pathy You	63246 CR III, Goshen IN	46526 Yes	
Griffin Note	2410 Grape Rol, Mishayata,	No	
John Willest	1922 G. HUGLY	165	







## <u>Hively Avenue Overpass Project</u> <u>Public Hearing Sign in Sheet</u>

	Name (First and Last)	Address	Do you live or is your Business in the Project Study Area? (Please put Yes or No)	Company/Email	
	Dean Newell	969 E Indiana Ad	e Yes		
	Jason Laggdeh	1833 E Hively ALE	Yes		
	DWIGHT FISH	1627 ELIZABETH ST			
		MSON 1315 E. Hively Ave			
	Kay Heys-Clark	418 5 Main Elk	ho		
	WAYNE ERNEST	22411 G. R.30 Gister	N No		
	Joshuf Aurack	2819 HAMMOND Acce	Yes		
	JerryWillad	3241 Garden	425		
1+	Angela boldsigth	2700 S. Main St	ves		
	Ata LINDA HARRI	NGTON 3229 BURROR	K YES		
	NORMANI 27 ANZER ANDERS	ton 2715 Rosswolf All	Yes		
	Lani Fischer	1916 Auteum Ridge	· No		
-	Tammed Kris Tubbs	25353 CR 18	(RS	_	
-	TRIBT PISHER	722 HLane	wo		







### **Hively Avenue Overpass Project SPEAKER SIGN-IN SHEET**

Name (First and Last)	Address
Russell E. Johnson	1315 E. Hively Are.
GRZ Tammel Tubbs	25353 CR 18
TERK SANDERS	2608 Morber AV.
Aleuny Clabinson	2217 92 FAD 51
JONNAN AUGUSTU	2715 TAKWUF
Franklin Troyer	22117 C.R.10 ELKhanTIN 46514







## <u>Hively Avenue Overpass Project</u> <u>Public Hearing Sign in Sheet</u>

Name (First and Last)	Address	Do you live or is your Business in the Project Study Area? (Please put Yes or No)	Company/Email
Bon Hospins	58931 Lindale Dr.	No	
26/1/20	54286 ADA MS		
M. Estah	23153 Circle	Yes.	
PETE DE BONE	33/2-ID C LN	NO BUT I ATTEND ZION	
Gabriela Lina	2914 Garden Bluck	No	
TORY IRWIN	Dol S. Nappance St.		1
Tason Simuick	li T		City of Elkhart
Ryan Clussman	И		11
Ana Santiago	Ц		T
Paul Wunderlich	Ч		10
	:1"		







Name (First and Last)	Address	Do you live or is your Business in the Project Study Area? (Please put Yes or No)	Company/Email
Joa Suinone	1107 E HIVELY AV	Yes	
& Ma & will Ro	area 1823 & trally an	e he	
DAVE WADE	1702 E NIVERY	50LD	
> mail to "	resident		
LARRY TOWNSON	08916 MIXINIEST		
Letto Dena	57561 7045	NO	
10			







## <u>Hively Avenue Overpass Project</u> <u>Public Hearing Sign in Sheet</u>

Name (First and Last)	Address	Do you live or is your Business in the Project Study Area? (Please put Yes or No)	Company/Email
Fred Redding	1916 E. Hively Ove		
Darlys angel	57781 8th treet		
A frent Cives	2312 Haw thour D.		
House C Robin	52717 WARDS		
JIM HARTER	821 E. Hively		
Margaret Royes	2722 mainst		
PAUEZ KABARDIN	2727 Hamond AVE.	11	
Zack remester ?	5625 CRUX		
Adahdyun	1002 E. H. Hay	7	
LADIM Konstantind	2527 Hammond Ave		
Jim & Sharon Taylor	2650 Morton Ave.		







Mathew with			
Jason Holder	p - 10		
Hunter			
Britt			
Kaven Wood	SUCY		
wendy			
Laura			
charles			
Matthew			
Grin			
Joe Gromosky		i i	
Jim Deahl			
Jim Deanl Mary Jo			
0			
			,







## Public Hearing Transcript



	Page 1
1	City of Elkhart Indiana Public Works and Utilities
2	hearing for the Hively Avenue Overpass
3	Project.
4	
5	
6	Date: Thursday, July 14, 2022
7	Time: 5:00 P.M.
8	Place: Zion Missionary Church
9	1135 E Hively Ave
10	Elkhart, IN 46516
11	
12	
13	
14	
15	
16	
17	
18	
19	
20	
21	
22	
23	
24	Before Ann S. Hunsberger, Court Reporter
25	Notary Public, Elkhart County, Indiana

Veritext Legal Solutions
www.veritext.com 888-391-3376

Veritext Legal Solutions 888-391-3376

Des. No. 1801933 B70

the businesses that are to the west,

2.5

www.veritext.com

Page 3 southeast, and north. 1 It will control truck traffic a lot better. It will cut down on 3 dangerous railroad crossings both at 4 5 Hively and then in the future Lusher Avenue, and I believe that it will 6 7 be overall a very good project that can benefit the community. 8 9 MR. KLEIN: My name is Jeff 10 Klein. I live on 2618 Warren 11 Street, and my view of your map for 12 the construction of the overpass on 13 South Warren Street you are buying 14 properties to the west and on North 15 Warren Street. You're buying 16 properties on east and the west side 17 of Warren and going to curve each side of Warren to meet, and there 18 19 will be a light positioned in that 20 area. 21 My opinion is leave South 2.2 Warren Street straight, don't curve 23 Maybe radius it a little, and 2.4 North Warren Street would be

www.veritext.com 888-391-3376

Des. No. 1801933

B71

straight across from south and go

2.5

through the property you're buying
and the next two, three city lots
and gradually curve it back to old
Warren Street which will make the
business down North Warren Street
happy because you have heavy

semi-traffic on that road and by,
what I understand, North Warren
Street is not going to be a truck

So South Warren will be a truck route. And with the radiuses of North and South Warren trying to be aligned, North Warren -- the truck drivers will not be able to go down that route because it's not marked a truck route. They're going to have to make a lot more driving for the truckers and the trash trucks and the city.

So I, in my opinion, think they need to leave South Warren the way it is. The property they bought on North Warren plus the next three lots to purchase to make North

888-391-3376

8

10

11

12

13

14

15

16

17

18

19

20

21

2.2

23

24

2.5

route.

Veritext Legal Solutions

Veritext Legal Solutions

www.veritext.com

888-391-3376

Des. No. 1801933

B73

Page 6 something done with it, you know. 1 Ι 2. realize that there's a lot of 3 questions out there, but go into this with an open mind and listen to 4 5 these people. They got a lot of good information. If you have a 6 7 question, ask them. They have been more than accommodating. 8 Any 9 question that I have had, they've 10 been able to answer it. If they 11 haven't, they will get back with 12 you, and they're not bullshitting 13 you around. They are doing a good 14 job, and they're really out there to 15 help us coordinate and get through 16 this as best we can. 17 So the biggest thing is I want 18 everybody to go into this with an 19 open mind and not look at it as me, 20 me, me. This whole world is 21 about -- everything is about me. 2.2 all need to make some sacrifices in this world, and this is going to be 23 2.4 one of them for some of us. 2.5 Some of us are fine with moving

www.veritext.com 888-391-3376

Veritext Legal Solutions

Page 7

- 1 out. I've been there for 22 years.
- $2\mid \mathsf{I'm}$  fine with it. My wife is not.
- 3 You know, she's got to pack up the
- 4 house and move all my stuff. I have
- 5 to get rid of some stuff, and I'm
- 6 not real happy about that, but
- 7 | there's give and take for
- 8 everything.
- 9 We all need to go into this
- 10 with an open mind, and I know that
- 11 they can address a lot of the issues
- 12 that were across the tracks.
- 13 | Hammond Avenue -- there's a lot of
- 14 businesses over there, and they can
- 15 address those, and that's what these
- 16 | meetings are all about. Speak up.
- 17 And if you don't, it's your own
- 18 | fault; but there's comment cards out
- 19 there for us to use. Use them.
- 20 | That all I have.
- 21 MS. TUBBS: We live in the
- 22 | first house (indiscernible). So we
- 23 | have (indiscernible) which is going
- 24 to be after Warren Street which I
- 25 | just found out now there's going to

Veritext Legal Solutions

www.veritext.com

888-391-3376

Page 8

1 | not be a stoplight at Warren Street.

Okay. Originally it was talked about that a roundabout was going to be put in there which was fine.

be put in there which was fine.

That's great because that's going to control the traffic, keep people going slower, and they're taking stoplights out all over the place to put in roundabouts. So now we have

a stoplight, okay.

I'm all for doing what you got to do; but, look, people, I never had a problem before. I didn't have traffic stopped in front of my house. Not at all. The houses that had the traffic stopped in front of it were further up the road where the train was.

So they've considerately and nicely shut the traffic down to us now with a stoplight. We are now going to have stopped traffic in front of our house. Not to mention all kinds of semis going past our house on County Road 18 way more

2.

3

10

11

12

13

14

15

16

17

18

19

20

21

2.2

23

24

2.5

Page 9 than what we had before. 1 2. So I think that stoplight is a very bad mistake. I don't know what 3 the reasoning behind it is, and I 4 5 think it needs to be reconsidered. 6 Okay. Thank you. 7 MR. SANDERS: Hi. I'm Terri Sanders. I live over here on Monger 8 9 Avenue, and I was just wondering why 10 there wasn't an option of putting an 1 1 exit on the 20 Bypass when -- down 12 to Hammond Avenue left and right 13 because then you have all your 14 (indiscernible) traffic and 15 everybody on the freeway knows it, 16 and we leave everything right here 17 where it needed to be. That's all I 18 have to say. 19 MR. ROBINSON: I live on 2717 20 Warren Street. My grandmother built 21 that house. She built the other 2.2 house behind that house. We haven't 23 had no traffic coming down through 24 that as long as I remember. 2.5 now they're talking about putting

www.veritext.com 888-391-3376

Des. No. 1801933

B77

Veritext Legal Solutions

Page 10

- 1 trucks, semis. It's not doing us no 2. more better than what's going on with the train because there's too 3 much -- a lot of people live over in 4 5 that area, and kids are running around out there. They got families 6 over there.
  - I don't feel it's right for 18-wheeler trucks to be coming down there all time of the night and all time during the day just because you're putting a bypass over there. That's cool with the bypass, but why are you coming in my neighborhood? And I don't see it like that because it's been quiet over there. problems over there. With all the traffic -- and I don't want nobody driving their car in my living room.

And if you took the house on the side of the street right there -- you should took all of them back there if you're going to make a big roundabout. I don't see this being fair to anybody over there

Veritext Legal Solutions

www.veritext.com 888-391-3376

8

9

10

11

12

13

14

15

16

17

18

19

20

21

2.2

23

24

2.5

Page 11 because you're making a whole 1 different changes for everybody. 3 just don't agree with it, but it look like I don't have no choice but 4 5 to agree with it because you already said you're doing it. Thank you 6 7 very much. MR. ANDERSON: My name is 8 9 Norman Anderson. I just moved into 10 this neighborhood, this area. 11 bought a beautiful home, and I am 12 now stuck with this problem, and I 13 think that this problem is -- what's 14 going to happen to the homes around 15 there as far as the heavy earth 16 equipment that may be vibrating most 17 of these homes off their foundations? 1.8 19 I work with the City of 20 Elkhart. I've been around heavy 21 equipment, and I know what kind of 2.2 problems they can cause. May not be 23 now, but it sure will happen later 2.4 on. Maybe two or three years down 2.5 the line the foundation starts to

www.veritext.com 888-391-3376

Des. No. 1801933

B79

Veritext Legal Solutions

Page 12 crack in my home. I need an answer 1 as far as how are you guys to going 3 to cover this. Thank you. 4 MR. TROYER: My name is 5 Franklin Troyer. I've lived in Elkhart over 50 years. I've 6 7 witnessed a lot of stuff, okay. But one thing that (indiscernible) for 8 the commercial accounts for a while 10 which is the Lusher Crossing. 11 I had heard that, at least what 12 I seen, they're going to close that 13 crossing, and (indiscernible) this 1 4 one of the councilman. I don't 15 understand. What I was able to 16 witness over five years, that's a 17 major link to the businesses on 18 Sterling and (indiscernible). I 19 traveled these roads every day 20 religiously for five years 21 delivering parts to (indiscernible) 2.2 that we have accounts. There is a lot of business on 23 the west -- on the east side of 2.4 Sterling, and what I don't 2.5

www.veritext.com 888-391-3376

Veritext Legal Solutions

```
Page 13
    understand -- and I was going to ask
1
    the question. This is the question
3
    the engineers because
    (indiscernible) you pointed out -- I
4
5
    think it's 17 million from the
    state, 13 local, and you didn't
6
7
    point out anything (indiscernible)
    the railroad.
8
9
         Now, this does benefit the
    railroad because it's expenses
10
1 1
    (indiscernible) because of the
12
    trucks.
13
         Now, here's (indiscernible)
14
    US-20 (indiscernible) has always, as
    long as I lived there before the
15
16
    bypass was Lusher. That was always
    the U.S. I don't know why we don't
17
18
    have some federal money
19
    (indiscernible) somewhere or
20
    somewhat. But my question is why is
21
    it going to be the official truck
2.2
    route? Official truck route.
23
          We got federal money, we got
24
    state money, and we got local money,
2.5
    and they're going to shut down, the
```

www.veritext.com 888-391-3376

Veritext Legal Solutions

Veritext Legal Solutions
www.veritext.com

888-391-3376

```
Page 15
1
           What is the official --
      official -- I'm talking about
3
4
      federal, state, and local truck
5
6
      route (indiscernible). Thank you.
7
8
     (Which concluded the public hearing at
9
10
11
         6:55 P.M.)
12
13
14
15
16
17
18
19
20
21
22
23
24
25
```

Veritext Legal Solutions www.veritext.com

Des. No. 1801933 B83

888-391-3376

Page 16 1 CERTIFICATE 2 3 I, Ann S. Hunsberger, a Notary Public, in and for the County of Elkhart and State of Indiana, hereby certify: 5 I certify that on Thursday, July 14, 2022, I then and there reported stenographically the proceedings at the said time and place; that the proceedings 6 were then transcribed from my original shorthand notes; and that the foregoing typewritten 7 transcript is a true and correct record thereof; 8 I am not an interested directly or indirectly in the outcome of this action. 9 10 IN WITNESS WHEREOF, I have hereunto set my hand and affixed my Notarial seal this 29th 11 day of July, 2022. 12 13 14 15 16 17 18 19 ann S. Hunsberger 20 21 2.2 Ann S. Hunsberger 2.3 Notary Public, State Of Indiana 2.4 Residence: Elkhart 2.5 My Commission Expires: February 9, 2025

Veritext Legal Solutions 888-391-3376

**B84** 

Des. No. 1801933

www.veritext.com





## Public Hearing Public Comment Response Table









# Hively Avenue Overpass Project Public Hearing Comment and Response

Date & Method Received	Public Outreach	Name/Organization of Commenter, if known	Comment	Response
7/14/2022	Public Hearing: Comment to Court Reporter	Dwight Fish	My name is Dwight Fish. I live at 1627 Elizabeth Street in Elkhart, Indiana. And I'm the Fourth District City Councilman in the City of Elkhart; and the Hively overpass is directly in my district. And I'd like to tell whoever is listening that I am positive toward the project. I would like to see it go forward.	Thank you, Mr. Fish. Your statements have been noted for the record.
			I'd like to see a bigger crowd here that can learn about it and would want to learn about it. But I think it's going to be, number one, safety an expression of safety toward the citizens and also a business boom. We may be taking out businesses, but I believe it's going to allow us to have safer traffic flow through this immediate neighborhood and in and out of the neighborhoods as well as benefiting the businesses that are to the west, southeast, and north. It will control truck traffic a lot better. It will cut down on dangerous railroad crossings both at Hively and then in the future Lusher Avenue, and I	

Hively Avenue Overpass Project INDOT Des. No. 1801933

**Public Hearing Comment and Response** 







Date & Method Received	Public Outreach	Name/Organization of Commenter, if known	Comment	Response
			believe that it will be overall a very good	
			project that can benefit the community.	
7/14/2022	Public	Jeff Klein	I live on 2618 Warren Street, and my view of	Mr. Klein, thank you for your comments regarding south
	Hearing:		your map for the construction of the	Warren Street. The Warren Street alignment you
	Comment to		overpass on South Warren Street you are	described at the Hively Avenue intersection was
	Court		buying properties to the west and on North	considered during design; however, it was determined it
	Reporter		Warren Street. You're buying properties on	would increase property impacts and construction costs.
			east and the west side of Warren and going	
			to curve each side of Warren to meet, and	If Warren Street south of Hively Avenue remained on the
			there will be a light positioned in that area.	current alignment, additional land acquisition would still
				be required from the residence in the southeast corner of
			My opinion is leave South Warren Street	the intersection to provide a large radius for truck turning
			straight, don't curve it. Maybe radius it a	movements.
			little, and North Warren Street would be	
			straight across from south and go through	
			the property you're buying and the next two,	
			three city lots and gradually curve it back to	
			old Warren Street which will make the	
			business down North Warren Street happy	
			because you have heavy semi-traffic on that	
			road and by, what I understand, North	
			Warren Street is not going to be a truck	
			route. So South Warren will be a truck route.	
			And with the radiuses of North and South	
			Warren trying to be aligned, North Warren	
			the truck drivers will not be able to go down	
			that route because it's not marked a truck	
			route. They're going to have to make a lot	







Date & Method Received	Public Outreach	Name/Organization of Commenter, if known	Comment	Response
			more driving for the truckers and the trash trucks and the city.  So I, in my opinion, think they need to leave South Warren the way it is. The property they bought on North Warren plus the next three lots to purchase to make North Warren truck semi accessible and not cause the headache for any of the traffic and semi driving companies.	
7/14/2022	Public Hearing: Public Statement	Russell Johnson	All right. Some of you guys know me here, but there are a lot of people that I don't. I've been here for 22 years. I live right here on (inaudible) will be one of the 22. As all of you see, these train tracks are constantly blocking traffic. It's hard for a lot of us to just get out our driveways. I know that this is going to affect a lot of people in a lot of different ways whether it's economically, financially, or just emotionally just leaving a place that you've been at for for all these years, but we have to look at what it's doing for the better or the good of this town. It's needed a crossway across these tracks for years, and I'm just glad they're finally getting something done with it, you know.  I realize that there's a lot of questions out there but go into this with an open mind and	Thank you, Mr. Johnson. Your statements are noted for the record.

Hively Avenue Overpass Project INDOT Des. No. 1801933

Public Hearing Comment and Response







Date & Method Received	Public Outreach	Name/Organization of Commenter, if known	Comment	Response
			listen to these people. They got a lot of good information. If you have a question, ask	
			them. They have been more than	
			accommodating. Any question that I have	
			had, they've been able to answer it. If they	
			haven't, they will get back with you, and	
			they're not bullshitting you around. They are	
			doing a good job, and they're really out there	
			to help us coordinate and get through this as	
			best we can. So the biggest thing is I want	
			everybody to go into this with an open mind	
			and not look at it as me, me, me. This whole	
			world is about everything is about me. We	
			all need to make some sacrifices in this world,	
			and this is going to be one of them for some	
			of us. Some of us are fine with moving out.	
			I've been there for 22 years. I'm fine with it.	
			My wife is not. You know, she's got to pack	
			up the house and move all my stuff. I have to	
			get rid of some stuff, and I'm not real happy	
			about that, but there's give and take for	
			everything. We all need to go into this with	
			an open mind, and I know that they can	
			address a lot of the issues that were across	
			the tracks. Hammond Avenue there's a lot	
			of businesses over there, and they can address those, and that's what these	
			meetings are all about. Speak up. And if you	

B89







Date & Method Received	Public Outreach	Name/Organization of Commenter, if known	Comment	Response
			don't, it's your own fault; but there's comment cards out there for us to use. Use them. That all I have.	
7/14/2022	Public Hearing: Public Statement	Tammy Tubbs	We live in the first house (indiscernible). So we have (indiscernible) which is going to be after Warren Street which I just found out now there's going to not be a stoplight at Warren Street. Okay. Originally it was talked about that a roundabout was going to be put in there which was fine. That's great because that's going to control the traffic, keep people going slower, and they're taking stoplights out all over the place to put in roundabouts.  So now we have a stoplight, okay. I'm all for doing what you got to do; but, look, people, I never had a problem before. I didn't have traffic stopped in front of my house. Not at all. The houses that had the traffic stopped in front of it were further up the road where the train was. So they've considerately and nicely shut the traffic down to us now with a stoplight. We are now going to have stopped traffic in front of our house. Not to mention all kinds of semis going past our house on County Road 18 way more than what we had before. So I think that stoplight is a very bad mistake. I don't know what the reasoning	Ms. Tubbs, thank you for your comments. The project team has reviewed and considered your comment regarding the proposed traffic signal for the new intersection of Warren Street and Hively Avenue. Based on feedback received at the Public Information Meeting in October 2020, project engineers took another look at the design and how truck movements were facilitated. It was determined that additional improvements to south Warren Street were required to better accommodate truck movements to and from Hammond Ave and Sterling Avenue and Hively Ave and that the intersection would require signalization. The proposed signalized intersection at Hively Avenue and South Warren was presented at the August 2021 Public Information Meeting; all of those meeting materials are also located on the City of Elkhart's website: City of Elkhart Posted Truck Routes - City of Elkhart (elkhartindiana.org). The project team has not considered or proposed a roundabout at this location or any of the other intersections associated with the project.  Implementation of the new signal will have limited queuing time and the city will make adjustments over time to ensure queuing at the intersection is efficient for both the traveling public and the neighborhood.







Date & Method Received	Public Outreach	Name/Organization of Commenter, if known	Comment	Response
			behind it is, and I think it needs to be reconsidered. Okay. Thank you.	
7/14/2022	Public Hearing: Public Statement	Terry Sanders	I live over here on Monger Avenue, and I was just wondering why there wasn't an option of putting an exit on the 20 Bypass when down to Hammond Avenue left and right because then you have all your (indiscernible) traffic and everybody on the freeway knows it, and we leave everything right here where it needed to be. That's all I have to say.	Thank you for your comment, Mr. Sanders. The project is a City of Elkhart project with the focus on local streets. The purpose is to improve mobility and safety while maintaining access and connectivity for all modes of transportation on local streets. Using US 20 as the grade separation would not achieve the goals of the project and does not meet the purpose and need. In addition, an interchange would have significant impacts. Therefore US 20 was not reviewed or evaluated as part of this project.
7/14/2022	Public Hearing: Public Statement	Henry Robinson	I live on 2717 Warren Street. My grandmother built that house. She built the other house behind that house. We haven't had no traffic coming down through that as long as I remember. Right now they're talking about putting trucks, semis. It's not doing us no more better than what's going on with the train because there's too much a lot of people live over in that area, and kids are running around out there. They got families over there. I don't feel it's right for 18-wheeler trucks to be coming down there all time of the night and all time during the day just because you're putting a bypass over there. That's cool with the bypass, but why are you coming in my neighborhood? And I don't see it like that because it's been quiet over there. No problems over there. With all	Mr. Robinson, your statement, and concerns have been noted for the record.  Based on feedback received at the Public Information Meeting in October 2020, project engineers took another look at the design and how truck movements were facilitated. It was determined that additional improvements to south Warren Street were required to better accommodate truck movements to and from Hammond Ave and Sterling Avenue and Hively Ave and that the intersection would require signalization. The posted speed limit on Warran Street will be 25 mph. The use of south Warren as a truck route is necessary to accommodate the new bridge and traffic/travel pattern.

Hively Avenue Overpass Project INDOT Des. No. 1801933

Public Hearing Comment and Response







Date & Method Received	Public Outreach	Name/Organization of Commenter, if known	Comment	Response
7/14/2022	Public Hearing: Public Statement & Written Comment	Norman Anderson	the traffic and I don't want nobody driving their car in my living room. And if you took the house on the side of the street right there you should took all of them back there if you're going to make a big roundabout. I don't see this being fair to anybody over there because you're making a whole different changes for everybody. I just don't agree with it, but it look like I don't have no choice but to agree with it because you already said you're doing it. Thank you very much.  Verbal: I just moved into this neighborhood, this area. I bought a beautiful home, and I am now stuck with this problem, and I think that this problem is what's going to happen to the homes around there as far as the heavy earth equipment that may be vibrating most of these homes off their foundations? I work with the City of Elkhart. I've been around heavy equipment, and I know what kind of problems they can cause. May not be now, but it sure will happen later on. Maybe two or three years down the line the foundation starts to crack in my home. I need an answer as far as how are you guys to going to cover this. Thank you.	Thank you, Mr. Anderson. Your statement, written comments, and concerns are noted for the record.  During the construction phase of the project there will be temporary increases in noise and vibration associated with equipment and activities related to building demolitions and site clearance, earth moving activities including grading and soil tamping, pile driving for bridge and structure foundations, and general roadway, drainage, sidewalk, and multiple use path construction and reconstruction that requires compaction and pavement rolling. The project will include upgraded utilities but prolonged disruption of utilities and wifi signals is not anticipated. There will be temporary changes in traffic patterns referred to as Maintenance of Traffic (MOT) as







Date & Method Received	Public Outreach	Name/Organization of Commenter, if known	Comment	Response
			Written: My concern is the damage to my home's foundation due to the heavy earth equipment being used and staged near my home. The disruption of utilities, wifi signals, and traffic.	described in the environmental document and in the public hearing presentation materials.  Regarding your concerns about vibration and potential impacts to your home's foundation, the project team is reviewing the proposed construction phasing and potential vibration intensity to determine if additional measures can be taken to reduce this concern.  INDOT's standard operating procedures for construction to address temporary noise and vibration associated with construction activities is to ensure compliance with local jurisdiction policies and procedures. Each project is assessed on a case-by-case basis and individual plans and processes are established to address the specific needs of each project. However, additional more specific measures may be required to address your concerns given the context and nature of the construction activities associated with the Hively Overpass project. The project team is assessing the potential need for limited preconstruction and post-construction condition assessments for residential and community-related properties immediately adjacent to the most intense construction activities. Any additional environmental commitments will be included in the Finding of No Significant Impact (FONSI) and Associated Documentation.  Construction staging is not anticipated to occur near your home due to the residential nature of the street and the

Hively Avenue Overpass Project INDOT Des. No. 1801933

Public Hearing Comment and Response







Date & Method Received	Public Outreach	Name/Organization of Commenter, if known	Comment	Response
				lack of available and appropriate land for such activities. However, construction staging areas for the project have not been formally identified; it will be the responsibility of the contractor to procure the appropriate location(s). Additional information will be forthcoming as the project moves into construction. The City of Elkhart can provide project updates to constituents as the project develops.
7/14/2022	Public Hearing: Public Statement	Franklin Troyer	My name is Franklin Troyer. I've lived in Elkhart over 50 years. I've witnessed a lot of stuff, okay. But one thing that (indiscernible) for the commercial accounts for a while which is the Lusher Crossing. I had heard that, at least what I seen, they're going to close that crossing, and (indiscernible) this one of the councilman. I don't understand. What I was able to witness over five years, that's a major link to the businesses on Sterling and (indiscernible). I traveled these roads every day religiously for five years delivering parts to (indiscernible) that we have accounts. There is a lot of business on the west on the east side of Sterling, and what I don't understand and I was going to ask the question. This is the question the engineers because (indiscernible) you pointed out – I think it's 17 million from the state, 13 local, and you didn't point out anything (indiscernible) the railroad. Now, this does	<ol> <li>Thank you, Mr. Troyer. Your statement, and concerns are noted for the record.</li> <li>The INDOT Local Trax Grant Program required that project applicants identify one railroad crossing to be closed as part of the application process. The primary purpose of this requirement is for safety, to reduce the probability for accidents. The City of Elkhart proposed the Lusher Road RR Crossing location for closure. That action will be executed via the City's local process after the Hively Avenue Overpass is constructed and opened to traffic (anticipated in mid-2025).</li> <li>The railroad, in this case, Norfolk Southern, is required by law (federal and state) to contribute financially to the project. IC 8-6-3 Chapter 3: Division of Costs of Improvements to Railroad Grade Separations provides the statutory requirements. Sec. 1. (a) Whenever the separation of grades at the intersection of a railroad or</li> </ol>

Hively Avenue Overpass Project INDOT Des. No. 1801933

Public Hearing Comment and Response







Date & Method Received	Public Outreach	Name/Organization of Commenter, if known	Comment		Response
			benefit the railroad because it's expenses (indiscernible) because of the trucks. Now, here's (indiscernible) US-20 (indiscernible) has always, as long as I lived there before the bypass was Lusher. That was always the U.S. I don't know why we don't have some federal money (indiscernible) somewhere or somewhat. But my question is why is it going to be the official truck route? Official truck route. We got federal money, we got state money, and we got local money, and they're going to shut down, the way I understand, the crossing at Lusher.  Now, obviously we've been addressing that all these trucks (indiscernible). That's going to be a problem. What I witnessed in five years is a lot of traffic and trucks, and I don't quite understand yet. The question I have for someone how much money is the railroad contributing (indiscernible) and what is the official truck route? Is it Bypass 20, or is it Old 20 Lusher? Because if you close Lusher Crossing, there is no truck route as long as I can remember. Over 50 years I've worked here and donated a lot of time, served on a lot of committees, played a lot of how would you say it - representative roles. I worked at Miles Laboratory, Bayer	3)	railroads (as defined in IC 8-3-1-2) and a public street or highway is constructed, the railroad or railroads shall pay five (5) percent of the cost of the grade separation as provided in this chapter. The project team is working with Norfolk Southern to determine the final railroad cost contribution based on the approved design plans.  Your concerns about US 20 have been relayed to city engineering staff at the City of Elkhart for further consideration. The project is a City of Elkhart project with the focus on local streets. The purpose is to improve mobility and safety while maintaining access and connectivity for all modes of transportation on local streets. Using US 20 as the grade separation would not achieve the goals of the project and does not meet the purpose and need. In addition, an interchange would have significant impacts. Therefore US 20 was not reviewed or evaluated as part of this project.  The current official truck route for the City of Elkhart is provided here and is also available on the City's website located here: City of Elkhart Posted Truck Routes - City of Elkhart (elkhartindiana.org). The project team has addressed truck related traffic and turning movements, including specific design requirements associated with the preferred







Date & Method Received	Public Outreach	Name/Organization of Commenter, if known	Comment	Response
			Corporation for 6 1/2 years. All I know is that has to be addressed. What is the official official I'm talking about federal, state, and local truck route (indiscernible). Thank you.	alternative. The low volume of traffic to be rerouted as part of the Lusher Avenue RR Crossing closure will be addressed by the city during the local closure process. The existing truck routes already accommodate the changes at Hively and closure of Lusher as both Main Street and Sterling are already designated routes, as are Hively and Indiana.
7/14/2022	Public Hearing: Comment Form	Larry Shank	During the open mic, a roundabout was discussed in the area from Warren to Minnie to Lowell. That would be a hardship for my buildings. I have a tenant who builds modular offices, mainly for hospitals. These buildings are large, have concrete floors and weigh up to 90,000. They require deliveries from full semis two to three times a day, and they back those semis into place. These can be up to 105-feet long. They've been exiting the building and turning north by the Environmental Center. We've had police called about that in the past. There is a nice radius at Warren and Hammond, which would de-escalate traffic. There is a small area on the map that looks like a triangle at Yuma (Warren/Starling/Yuma). If you could bring your proposed right of way line north a little bit, it would help with the turning radii	<ol> <li>Thank you, Mr. Shank. Your comments, and concerns are included for the record.</li> <li>The project team has not considered or proposed a roundabout design for any of the intersection locations. However, we are proposing intersection improvements to support the overall design.</li> <li>The project team is taking another look at the design relative to your suggestion regarding the turn radius at Warren/Sterling/Yuma to ensure the 105ft trucks you mentioned can be accommodated accordingly. Thank you for bringing this to our attention.</li> </ol>







Date & Method Received	Public Outreach	Name/Organization of Commenter, if known	Comment	Response
			for the trailers. Also, thank you for the 20-	
			foot clearance on the bridges.	
7/16/2022	Public	Terry Sanders	Our family attended this meeting. Before it	Mr. Sanders, thank you for your e-mail comment in
	Hearing:		started, I asked about the road lane reduction	addition to your statements made during the public
	Email		projects, that they had done on Hively and	hearing. Your concern and statements are noted for the
	Received via		MAIN St and the long waiting time at the	public record.
	the project		lights and side streets. I was told that they	
	e-mail		had done studies and their was no indication	1) The project study team did not review or evaluate
	address		of any traffic problems. That answer, made	any improvements to the US 20 bypass.
			me realize that this was a dog and pony show	<ol><li>The project is needed to address traffic</li></ol>
			and made me question the amount of real	congestion, lack of mobility, and safety concerns
			traffic time studies they had done.	at the at-grade crossing of East Hively Avenue and
				the Norfolk Southern railroad where
			The meeting started with a PowerPoint	approximately 6,000 vehicle a day cross the
			presentation on the overpass project. they	railroad tracks that carry 70-100 trains per day.
			showed the options of four route choices. I	3) The purpose of the project is to improve mobility
			didn't see the option of placing entrance and	and safety within the project area by eliminating
			exit ramps on the 20 bypass, eliminating the	vehicle back-ups and congestion at the railroad
			need for this 30 Million Dollar Project! There	crossing, while maintaining, as much as possible,
			was mention or the businesses, that would	access and connectivity. This includes bicyclists
			have to be relocated but the city decided to	and pedestrians.
			keep the Hispanic store and build around it.	4) The Hispanic grocery story, El Rosal, is an
			They were proud of that! I noticed that there	important community resource that was previous
			were no Hispanics attending the meeting. I	relocated by a different transportation project.
			also noticed that the local media didn't	Yes, the preferred alternative avoids the grocery
			attend. The Railroad didn't attend either.	store and the overall transportation improvements
			They should be footing some of the bill, on	associated with the project will improve
			this project. I wonder if these people realize	walkability to the store and parking.
			that most of us from this neighborhood can't	







Date & Method Received	Public Outreach	Name/Organization of Commenter, if known	Comment	Response
			fill our gas tanks or buy groceries and there spending our money on roads were not driving on. What will the city tax increase do to out budgets? They will close the Lusher street crossing at Main. I thought that was a truck route? Looks like Hively st will have some big truck activity. Monger Elementary better watch out for there kids. Remember BUILD BACK BETTER when you vote Elkhart!	<ul> <li>5) The project team has assessed traffic, including truck movements associated with Hively Avenue and Hammond/Sterling, and Main Street. The preferred alternative addresses all the mobility needs of the project area.</li> <li>6) The project study team has coordinated directly with Monger Elementary School regarding the design of the roadway, sidewalk improvements, and overall functionality during and after construction. The sidewalk in the vicinity of the school has been widened at the school's request and school leadership has been fully briefed on the project. The project will improve walkability within a 1-mile radius of the school.</li> </ul>
7/23/2022	Public Hearing: Email	Franklin Troyer	I had the opportunity over 60 years living and working in Elkhart to witness the Truck Traffic on what was always Elkhart City Truck Route. With the closing of the Lusher/Sterling Railway Crossing I see major problems for the Residents of South Main and Eastern Hively. With this closing the Trucks need to go some where to get across the tracks. This is a working crossing controlled by the Railroad and by which I believe the Federal Government subsidizes with our Tax Dollar's. This closing will be a future nightmare for Businesses and Residents. I suggest to leave this crossing alone and look at the traffic affects when the Hively Project is complete at	Mr. Troyer, your comments, and statements are included in the project record. The existing truck routes already accommodate the changes at Hively and closure of Lusher as both Main Street and Sterling are already designated routes, as are Hively and Indiana. The current official truck route for the City of Elkhart is provided here and is also available on the City's website located here: City of Elkhart Posted Truck Routes - City of Elkhart (elkhartindiana.org).

Hively Avenue Overpass Project INDOT Des. No. 1801933

Public Hearing Comment and Response







Date & Method Received	Public Outreach	Name/Organization of Commenter, if known	Comment	Response
			no additional cost toward the Hively Crossing Project. Franklin Troyer Thanks [Sent from my iPhone]	
7/25/2022	Public Hearing: 3 Emails & 1 Mailed Comment Form	Franklin Troyer	To whom this may concern: My name is Franklin Troyer and worked for various business in the City of Elkhart for around 58 years. I, Franklin Troyer attended the last two presentations of the "Elkhart City Hively Avenue Overhead Railroad Project". On Thursday July 14th, 2022 at the Zion Missionary Church, I asked the following questions:  No. 1 What is the official TRUCK Route for the City of Elkhart?  No. 2 How much is Norfolk Southern Railroad contributing to the Hively Avenue Overpass Project?	Mr. Troyer, your comments, and statements are included in the project record.  1) The current official truck route for the City of Elkhart is provided here and is also available on the City's website located here: City of Elkhart Posted Truck Routes - City of Elkhart (elkhartindiana.org). The existing truck routes already accommodate the changes at Hively and closure of Lusher as both Main Street and Sterling are already designated routes, as are Hively and Indiana.
			To this day 7-25-2022 no-one involved with this project has given me an answer. In both presentation the closing of the Lusher/Sterling Railroad Crossing is part of this project. I believe the closing of the Lusher/Sterling crossing will be a major mistake. The Lusher/Sterling crossing has been the truck route of the City of Elkhart as long as I can remember, now called Old U.S. 20 and Old U.S. 33 and today is posted go	2) The railroad, in this case, Norfolk Southern, is required by law (federal and state) to contribute financially to the project. IC 8-6-3 Chapter 3: Division of Costs of Improvements to Railroad Grade Separations provides the statutory requirements. Sec. 1. (a) Whenever the separation of grades at the intersection of a railroad or railroads (as defined in IC 8-3-1-2) and a public street or highway is constructed, the railroad or

Hively Avenue Overpass Project INDOT Des. No. 1801933

Public Hearing Comment and Response







Date & Method Received	Public Outreach	Name/Organization of Commenter, if known	Comment	Response
			north on south main street to E. Indiana Ave underpass or cross at Sterling Crossing and head North to Indiana Ave. or old U.S. 20. I fail to understand why the "Lusher/Sterling Crossing" has anything to do with the "Hively Overpass Project" other then save money for Norfolk Railroad. Can someone explain to me the Rational for the closing the "Lusher/Sterling Crossing". All of this traffic needs to go somewhere.  I worked for O'Reilly Auto Parts for around 5 years as a commercial delivery person and witnessed the flow and volume of TRUCKS using this crossing during this period. If the TRUCKS go North on South Main or South on the new South Main. All the residents in these areas will be affected. It will be a mess. Forced to go to the New Roosevelt entrees or New Warren Street entrees. No one gains from the Closing of LUSHER/STERLING Crossing closures other than Norfolk Railroad.  I personally was involved as a Representative of the Residents affected by the rerouting of County Road 10 East, because of the replacement of the old bridge across the Saint Joseph River on County Road 17. Almost all the residents wanted a different routing	railroads shall pay five (5) percent of the cost of the grade separation as provided in this chapter. The project team is working with Norfolk Southern to determine the final railroad cost contribution based on the approved design plans.  3) The INDOT Local Trax Grant Program required that project applicants propose at least one railroad crossing closure be identified as part of the application process. The primary purpose of this requirement is for safety, to reduce the probability for accidents. The City of Elkhart proposed the Lusher Road RR Crossing location for closure. That action will be executed via the City's local process after the Hively Avenue Overpass is constructed and opened to traffic (anticipated in mid-2025).







Date & Method Received	Public Outreach	Name/Organization of Commenter, if known	Comment	Response
			then what the County Commissioners	
			decided. There decision was made by who	
			owned the LAND as investor's instead of	
			what was good for the community. The new	
			routing today is a JOKE and has a road to no	
			where owned by the First Baptist Church. This	
			proposal to close the LUSHER/STERLING	
			Crossing reminds me of what happened to	
			the residents that lived in the area of the	
			rerouting of County 10 East. I suggest leaving	
			this crossing open until you have more data	
			on the flow of how the traffic flow martializes	
			after the "Hively Avenue Overpass" is	
			complete then take a look at how the TRUCK	
			TRAFFIC FLOWS!! Thanks for your time.	