SECTION 7: PRELIMINARY DESIGN PLANS FOR ADVANCE SITUATION FOLDER

The following plans have been developed for the selected bridge type. Section 17 contains plans of the final three structure types that were considered.

INDEX OF SHEETS DESCRIPTION SHEET NO. LAYOUT SHEET TYPICAL SECTIONS LEGEND AND UTILITY OWNERS PLAN AND PROFILE SHEETS PROJECT CONTROL SHEET ANCHOR PIER PROTECTION PLAN - PIERS 2 & 5 GENERAL PLAN & ELEVATION TOWERS 3 & 4 GEOMETRY TOWERS 3 & 4 SECTIONS TYPICAL SUPERSTRUCTURE SECTIONS DECK CROSS SLOPE TRANSITION DETAILS TOWER FOOTING LAYOUT TOWER LOWER LEG GEOMETRY PIER 1 TOWER LOWER LEG GEOMETRY PIER 1 PIER 2 PIER 2 PIER 5 INDIANA ABUTMENT ELEVATION AND SECTIONS DECK PLAN CABLE TO GIRDER CONNECTION CABLE TO TOWER CONNECTION WALKWAY/BIKEPATH DETAILS SHEET 1 OF 2 WALKWAY/BIKEPATH DETAILS SHEET 2 OF 2 BARRIER DETAILS DECK DRAINAGE DETAILS SUGGESTED CONSTRUCTION SEQUENCE T1-T2 CONCEPTUAL SIGNING PLANS GEOTECHNICAL SYMBOL SHEET BORING LAYOUT BORING LOGS PLAN, PROFILE & BORING LOGS BEDROCK CONTOURS STRATIGRAPHIC COLUMN HISTORICAL WATER SURFACE ELEVATIONS H1-H5 TOTAL SHEETS (R) ROADWAY (S) STRUCTURE (T) TRAFFIC (G) GEOTECHNICAL (H) HYDROGRAPHS

DESIGN CRITERIA

DESIC	31 A	CKITEKIA	
CLASS OF HIGHWAY _		RURAL INTERSTATE	
		DOLL THE	
DESIGN SPEED		70 MPH	
REQUIRED NPSD _		730′	
REQUIRED PSD _			
LEVEL OF SERVICE _			
ADT PRESENT (-		N/A	
ADT FUTURE (2025		70,000	
DHV		C 0F0	
D %			
		12*/	

GEOGRAPHIC COORDINATES

LATITUDE 38 DEGREES 20 MINUTES 34 SECONDS NORTH LONGITUDE 85 DEGREES 38 MINUTES 36 SECONDS WEST

DESIGNED

% RESTRICTED SD	
LEVEL OF SERVICE	
MAX DISTANCE W/O PASSING	

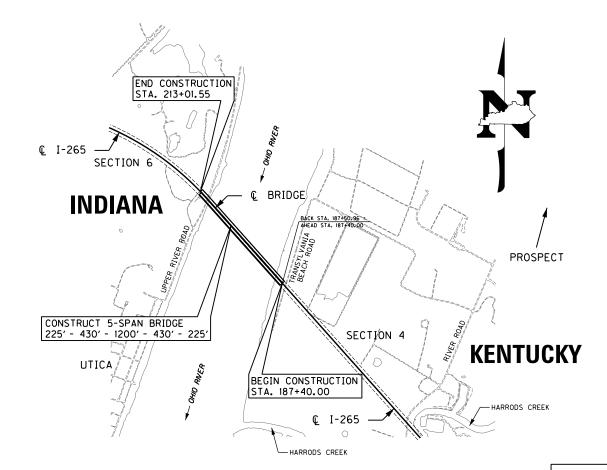
Commonwealth of Kentucky DEPARTMENT OF HIGHWAYS

ITEM NO. SHEET NO. JEFFERSON 5-745.00

PRELIMINARY

PLANS OF PROPOSED PROJECT JEFFERSON COUNTY

THE LOUISVILLE-SOUTHERN INDIANA OHIO RIVER BRIDGES PROJECT SECTION 5 - I-265 EAST END BRIDGE OVER THE OHIO RIVER ITEM NO. 5-745.00 PRELIMINARY PLANS



GRAPHIC SCALE IN FEET

LAYOUT MAP

				F
				١
I-265 EAST END BRIDGE	I-265 INDIANA APPROACH	. UPPER RIVER ROAD	TOTAL PROJECT	1
LENGTH 2,510.00 LIN. FT. 0.475 MILES	LENGTH 51.55 LIN. FT. 0.010 MILES	LENGTH 300.00 LIN. FT. 0.057 MILES	LENGTH 2861.55 LIN. FT. 0.542 MILES	٠
ADDED FOR EQUALITIESLIN. FT	. ADDED FOR EQUALITIESLIN. FT.	ADDED FOR EQUALITIESLIN. FT.	ADDED FOR EQUALITIESLIN. FT.	
NOT INCLUDED	NOT INCLUDED	NOT INCLUDED	NOT INCLUDED	RE
RAILROAD CROSSINGS NOLIN, FT			RAILROAD CROSSINGS NOLIN. FT.	
BRIDGESLIN. FT	BRIDGESLIN. FT.	BRIDGESLIN. FT.	BRIDGESLIN. FT.	
				PL

Commonwealth of Kentucky DEPARTMENT OF HIGHWAYS COUNTY OF

JEFFERSON

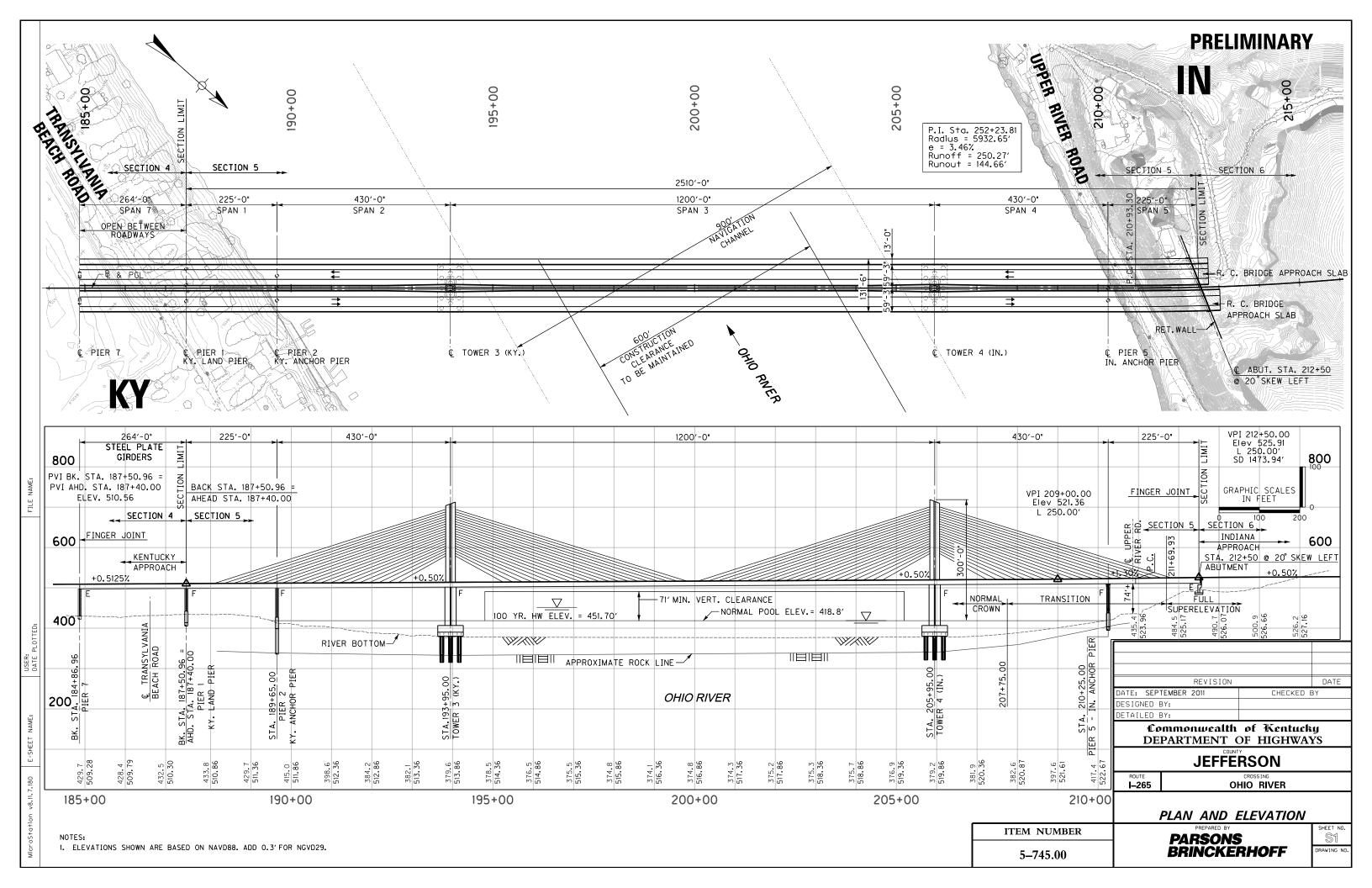
I-265 EAST END BRIDGE OVER THE OHIO RIVER

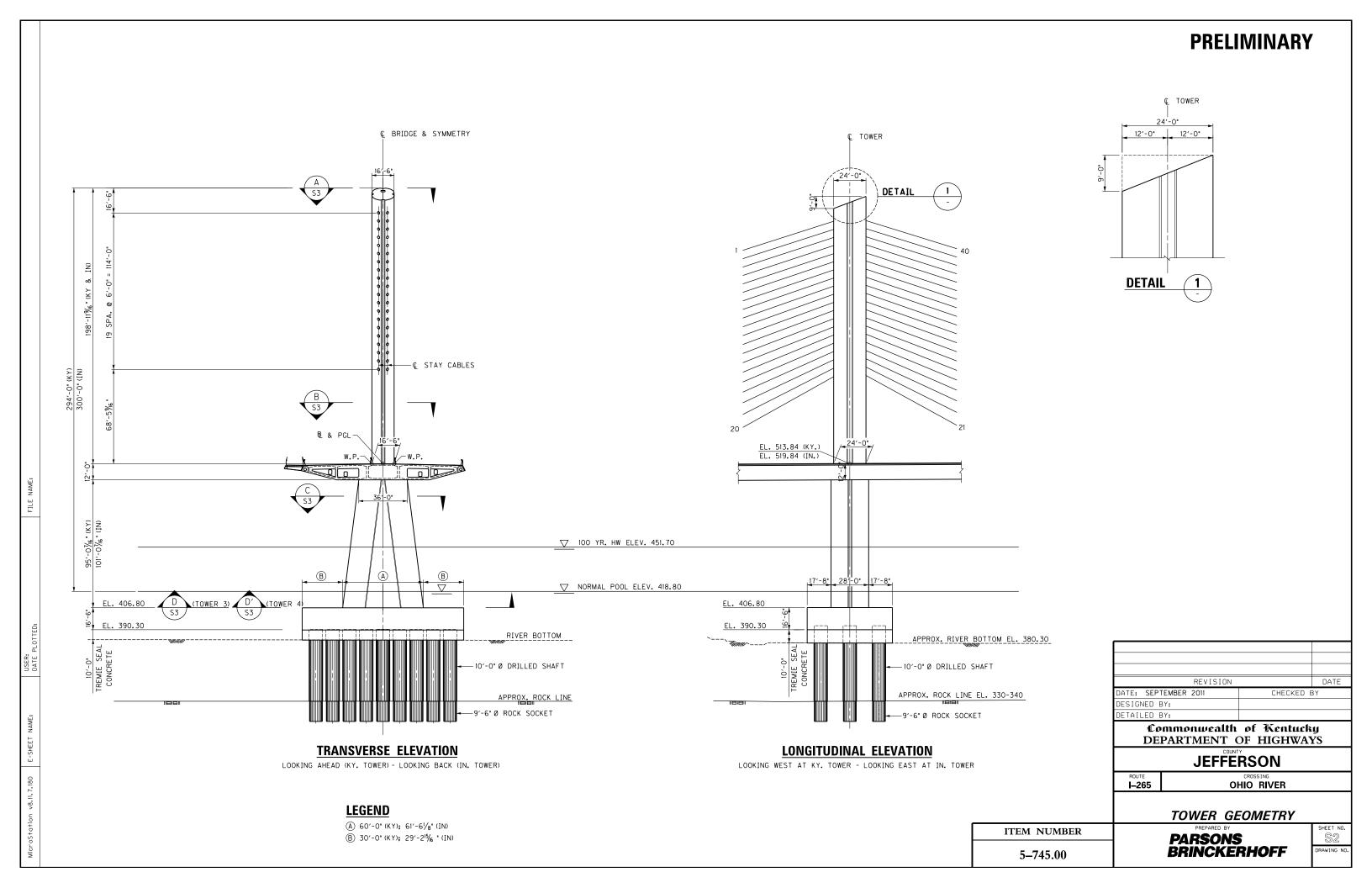
ITEM NO.	5-745.00		_ _ DAT
			- PLAI SUBI
LETTING DATE:			P
RECOMMENDED BY:	PROJECT MANAGER	DATE:	B
PLAN APPROVED BY:		DATE:	

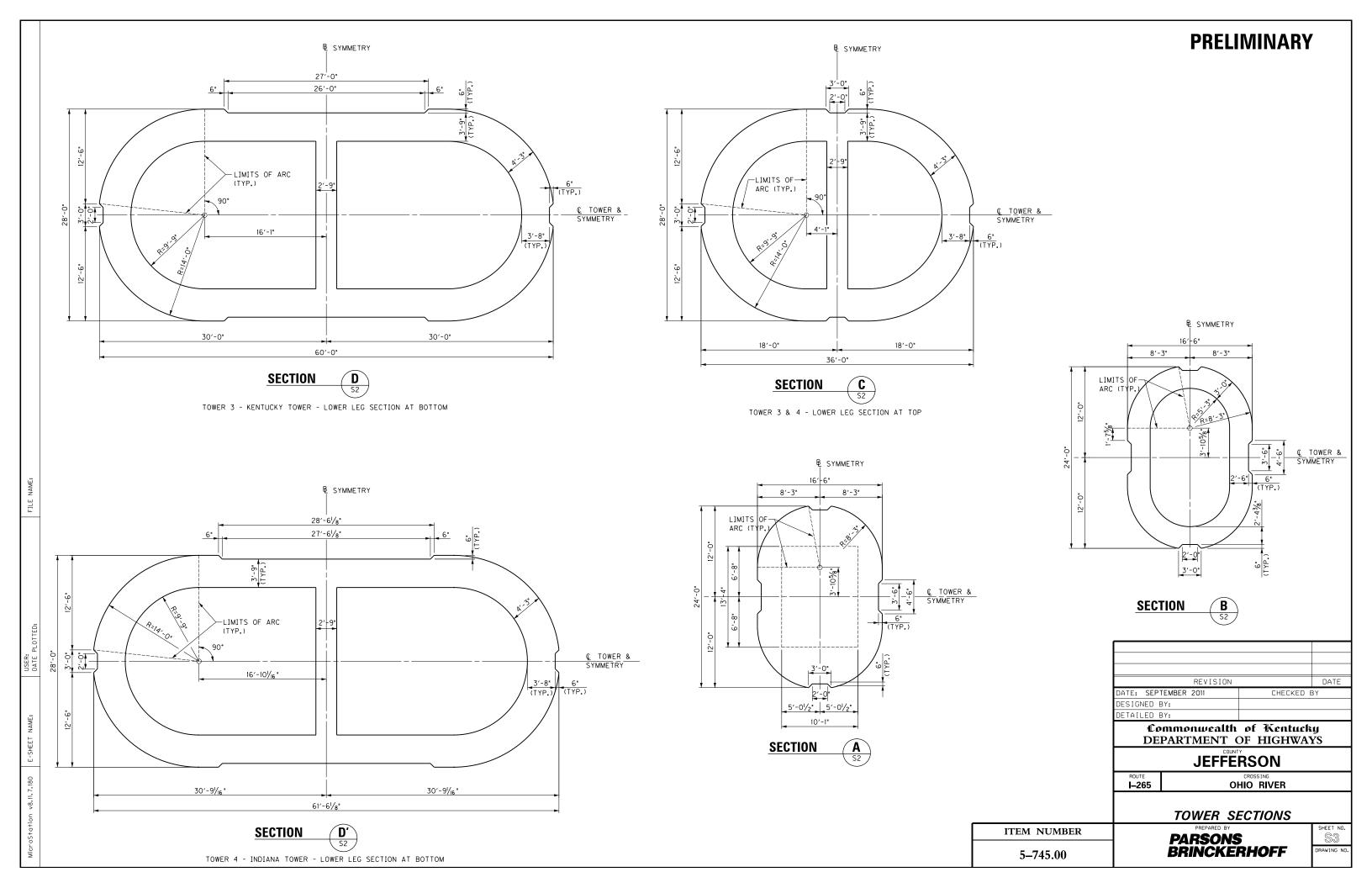
STATE HIGHWAY ENGINEER

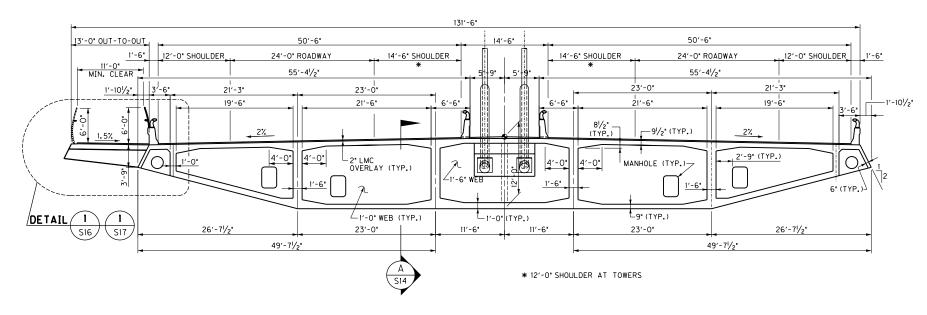
SEPTEMBER 2011 ANS PREPARED AND BMITTED BY:

PARSONS RINCKERHOFF

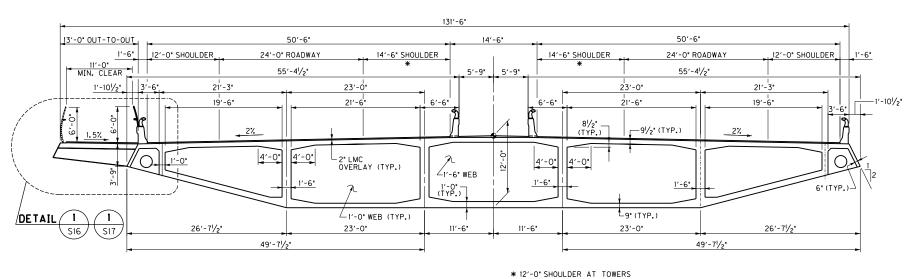




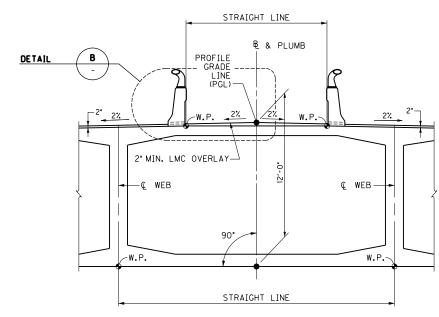






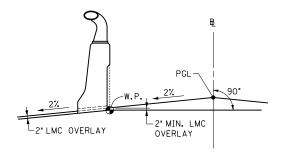




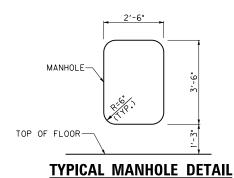


CONTROL POINTS OF GEOMETRY

DETAIL A







DETAILED BY: Commonwealth	of Kentucky
DEPARTMENT (_

REVISION

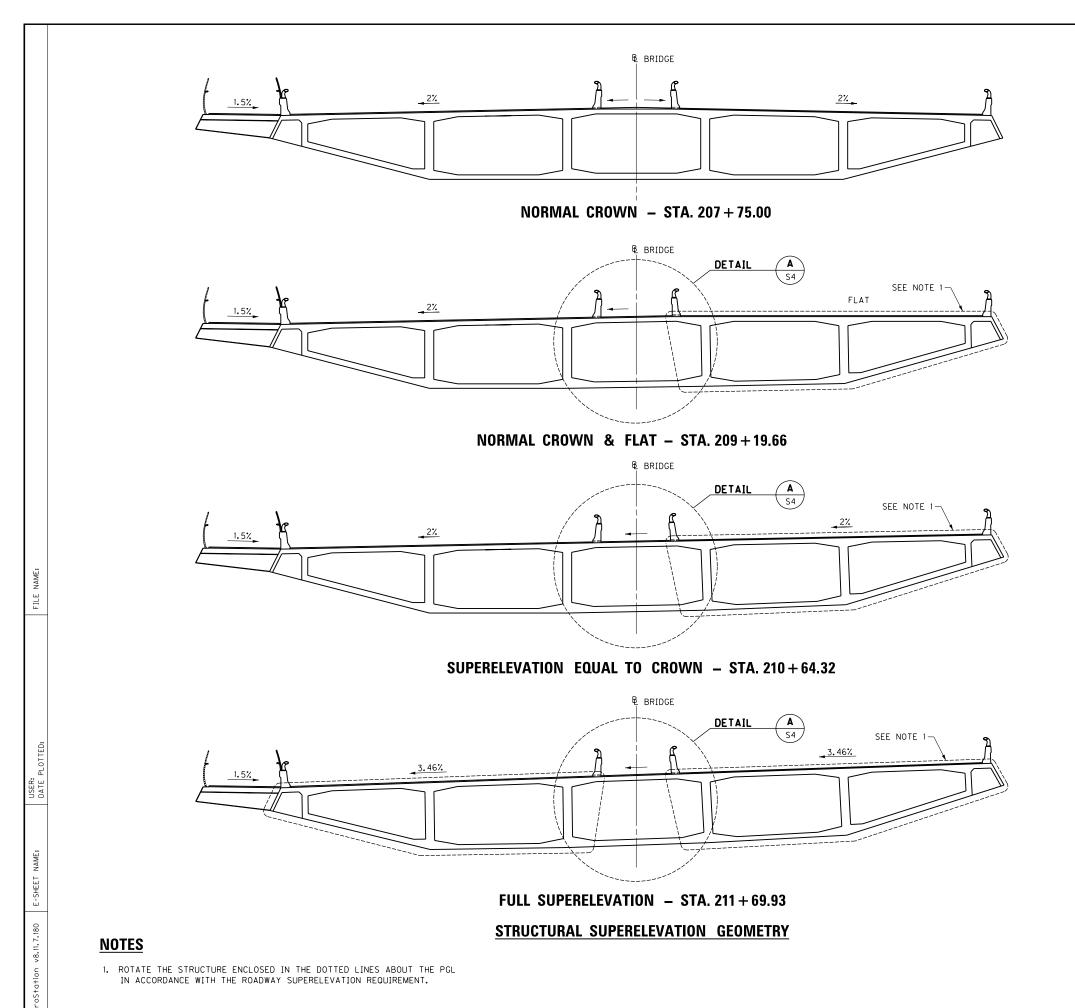
JEFFERSON

TYPICAL SUPERSTRUCTURE
SECTIONS

sheet no. S4

TTEM NUMBER

PARSONS
BRINCKERHOFF



PRELIMINARY

DATE: SEPTEMBER 2011 CHECKED BY DESIGNED BY: DETAILED BY:

Commonwealth of Kentucky DEPARTMENT OF HIGHWAYS

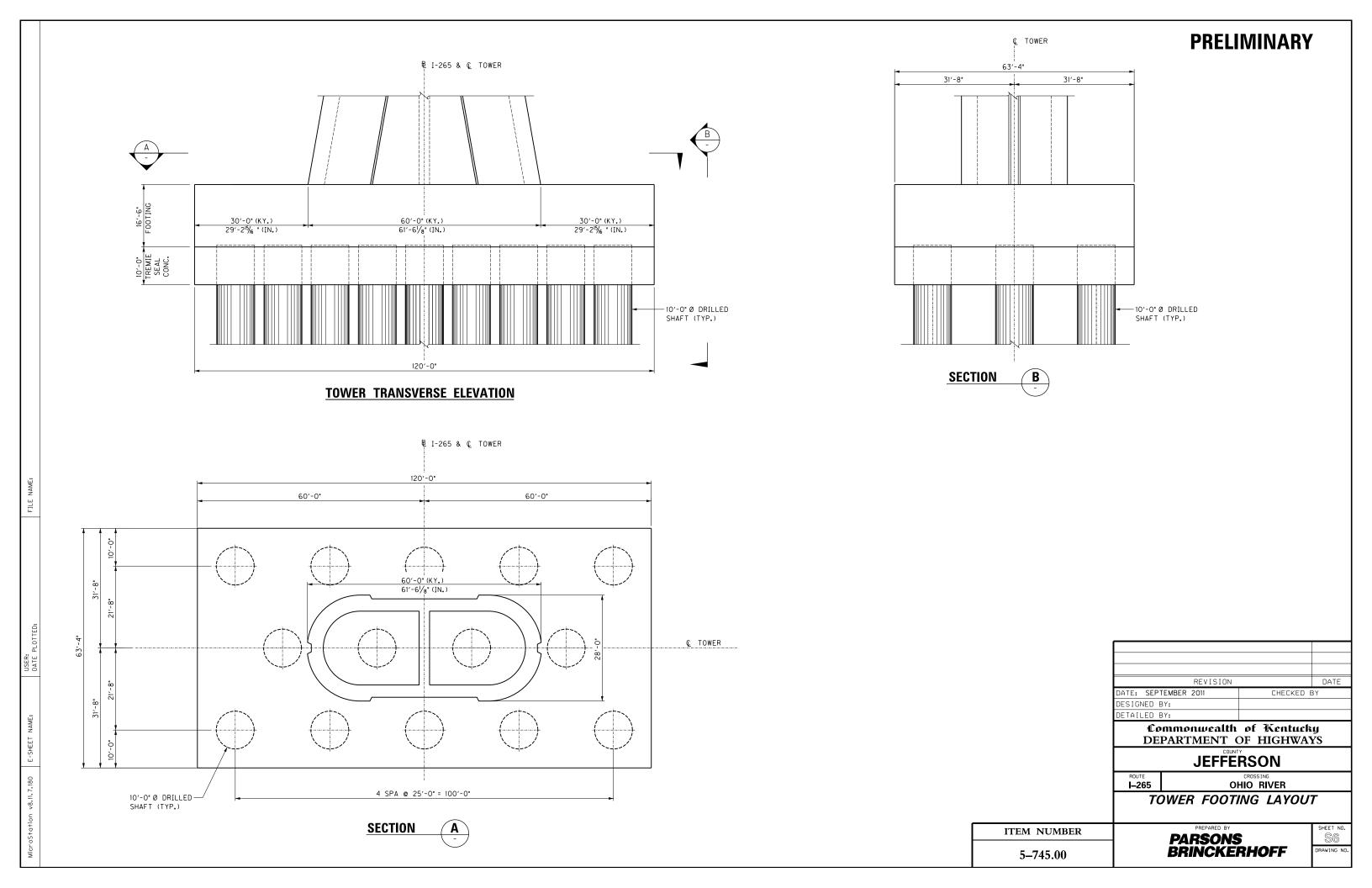
JEFFERSON

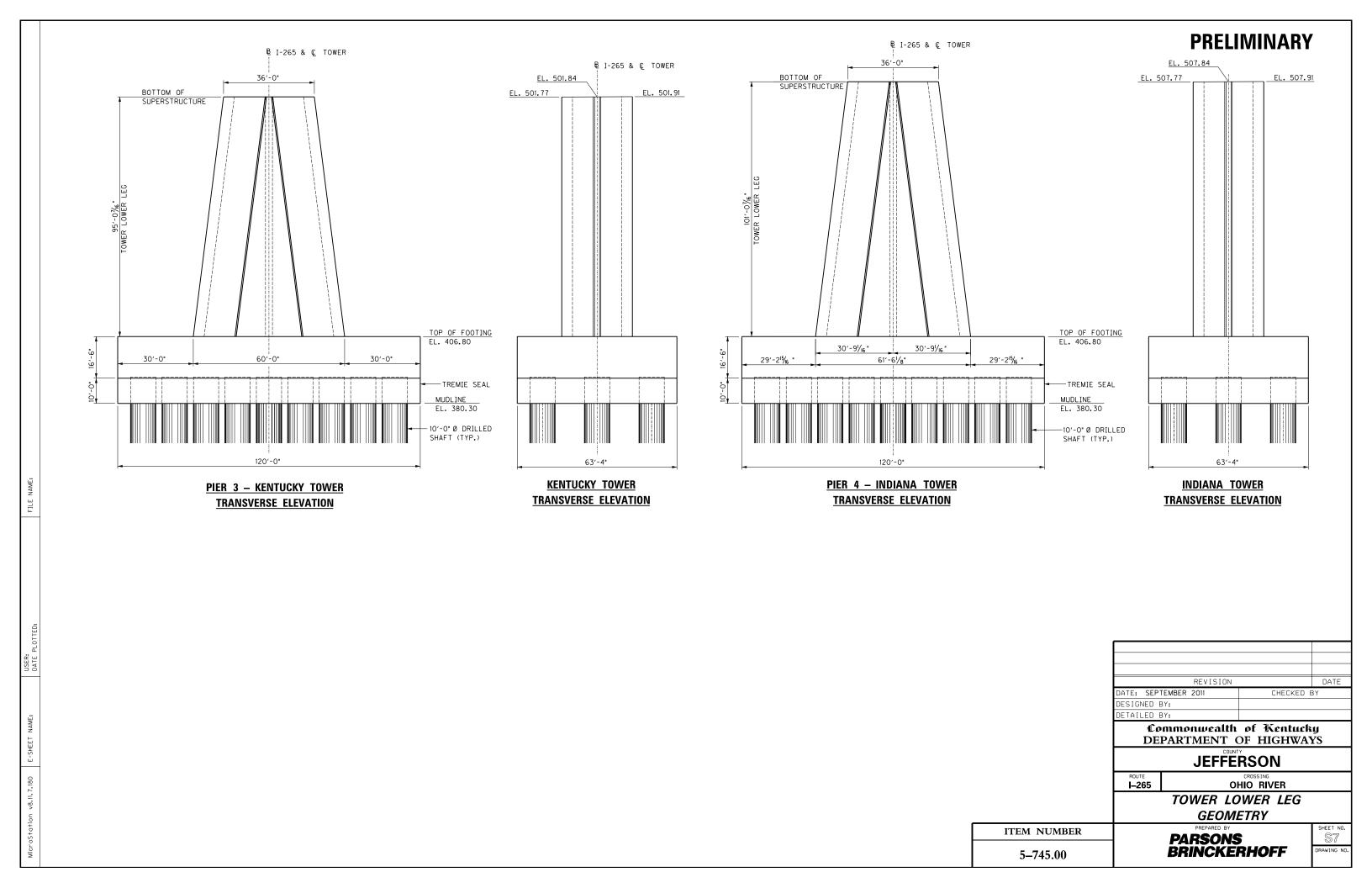
ROUTE **I-265** CROSSING
OHIO RIVER DECK CROSS SLOPE

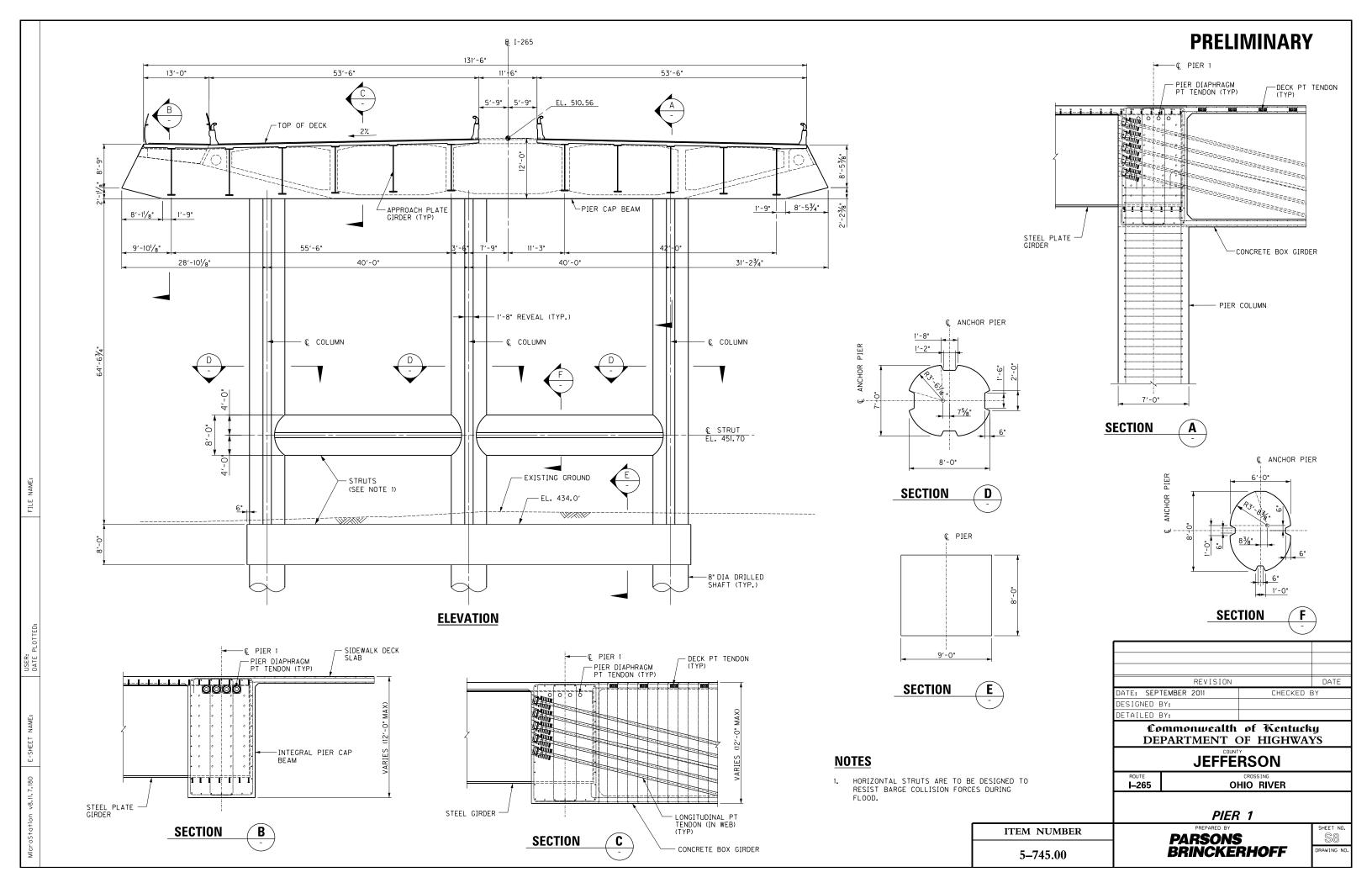
TRANSITION DETAILS ITEM NUMBER

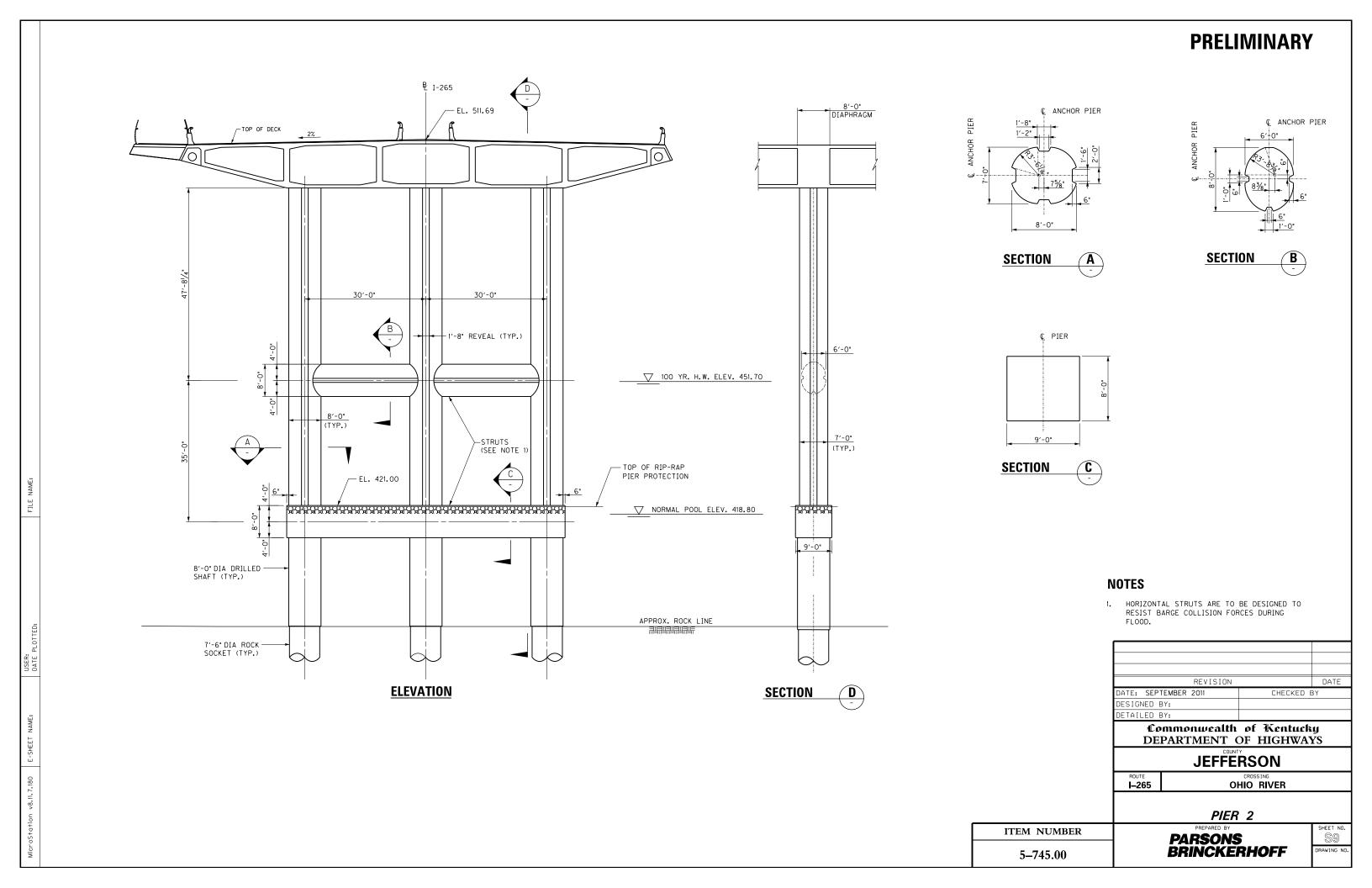
5-745.00

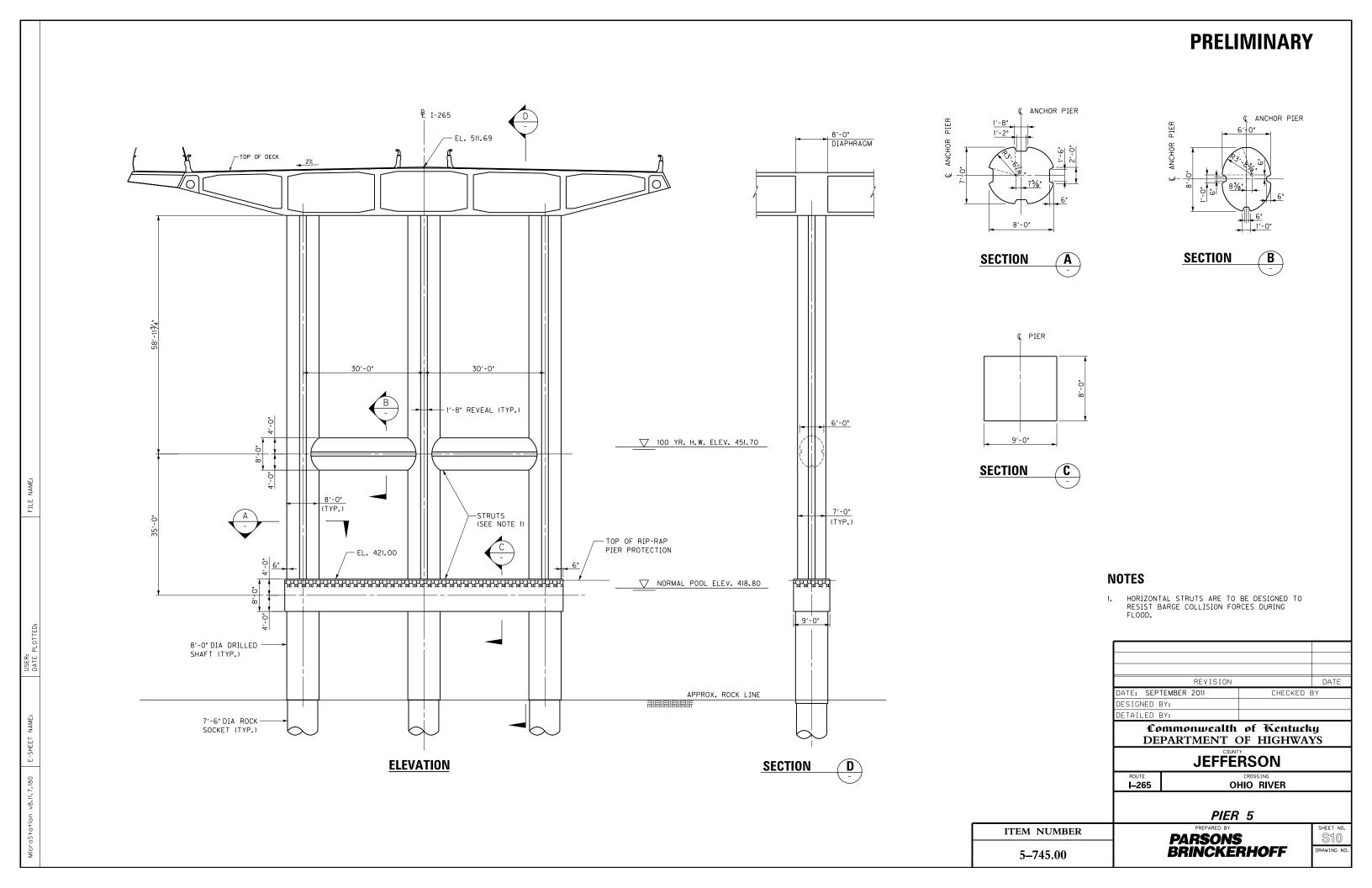
PARSONS BRINCKERHOFF

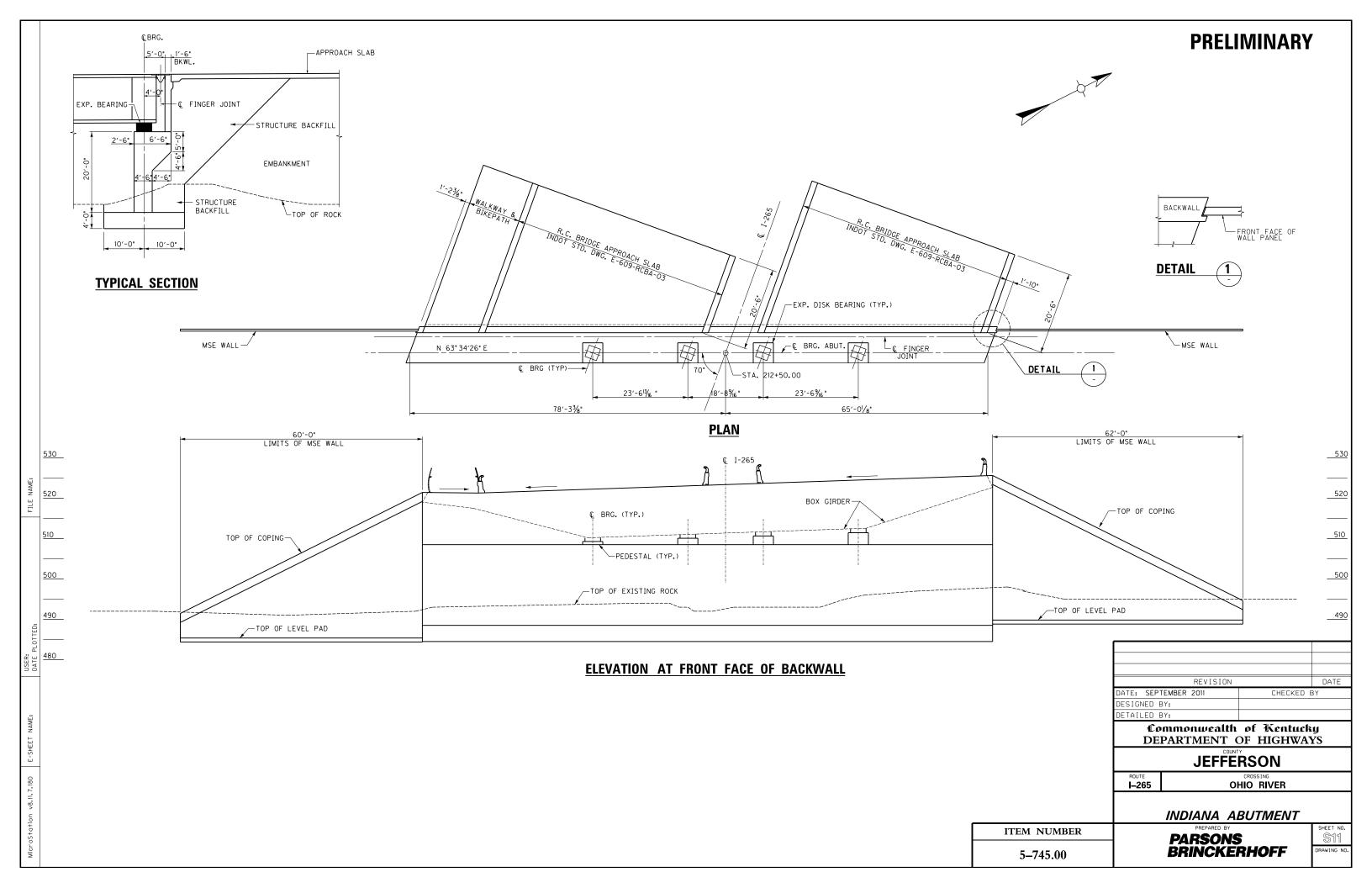


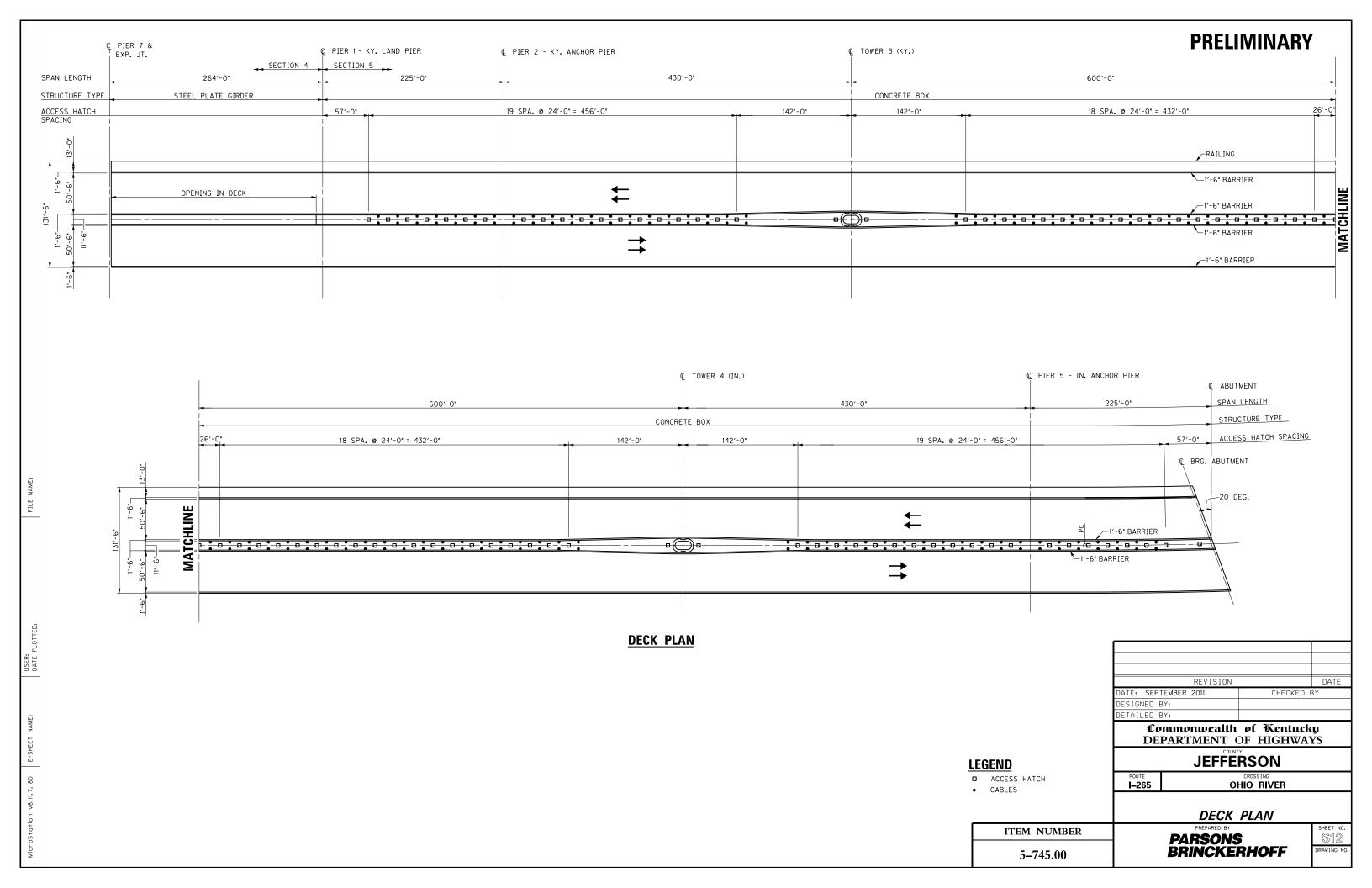


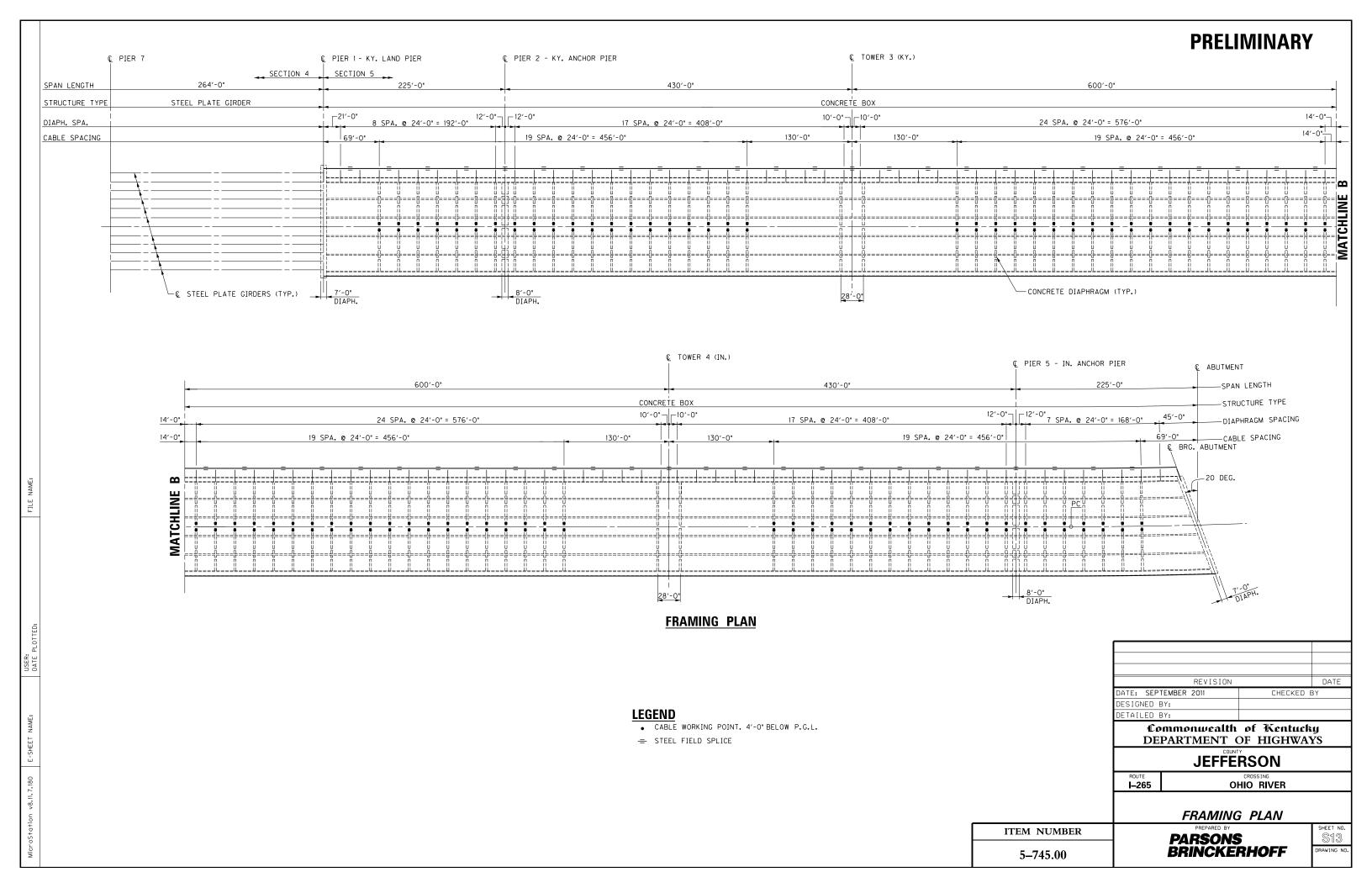


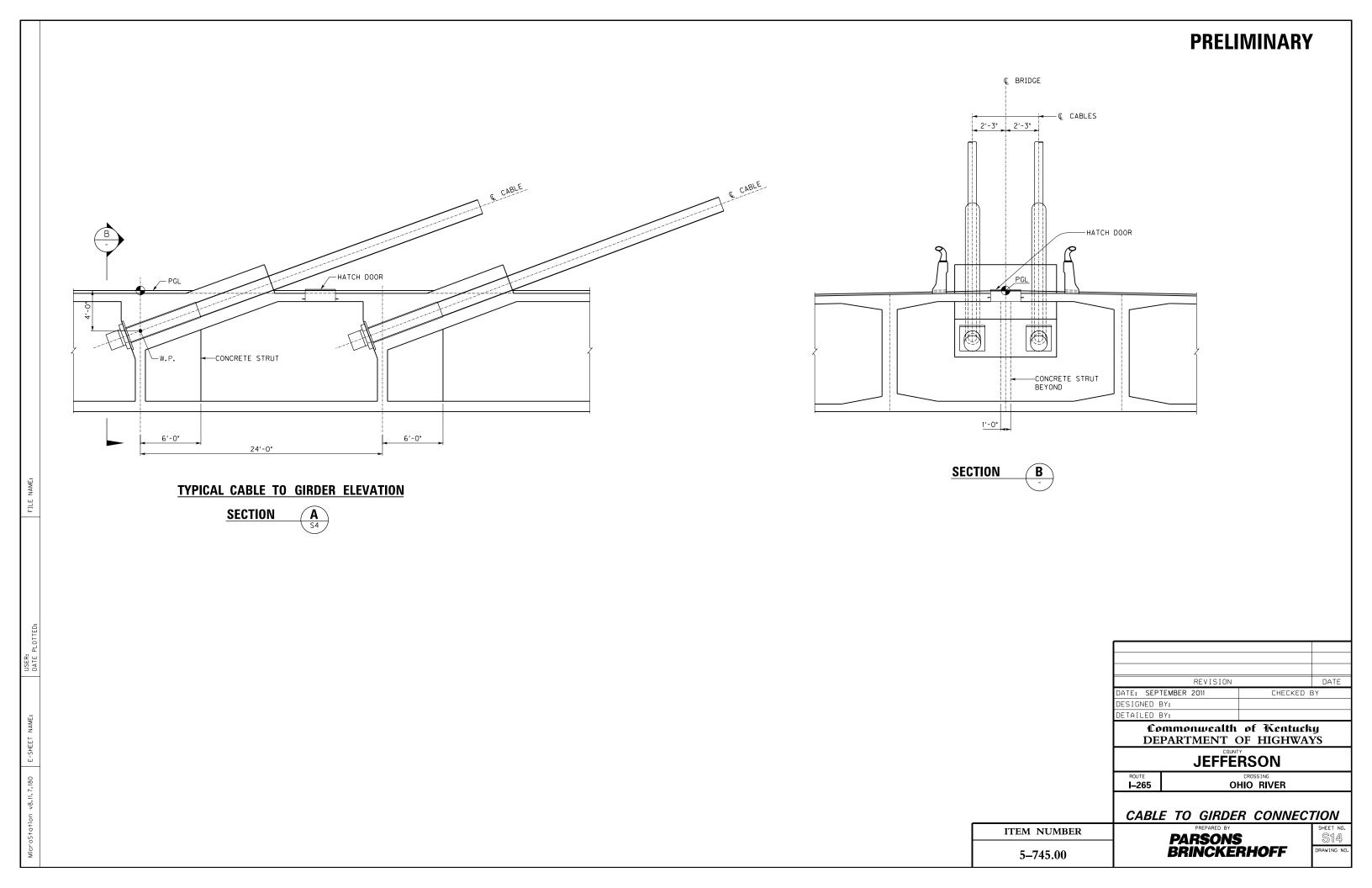


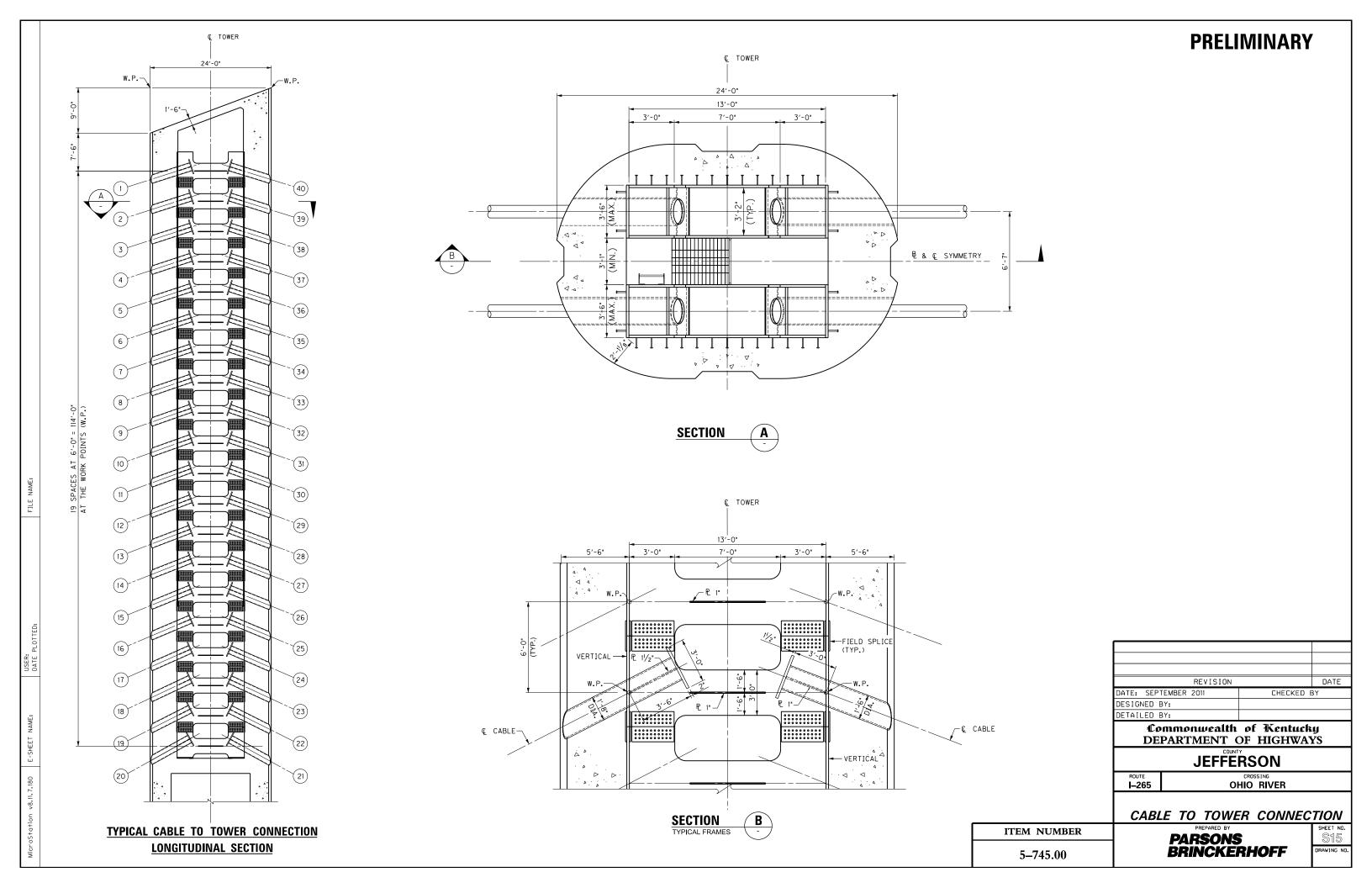


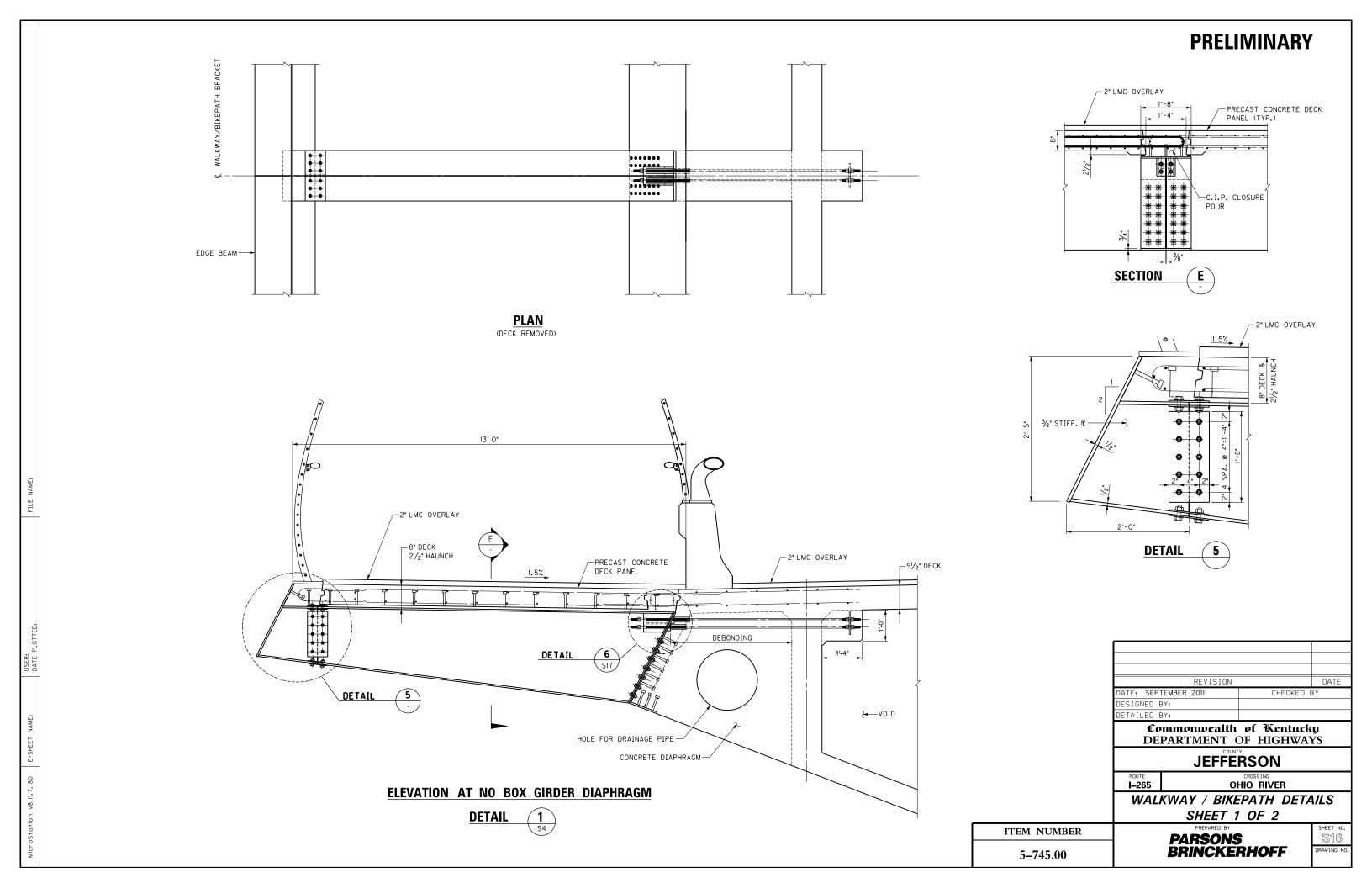


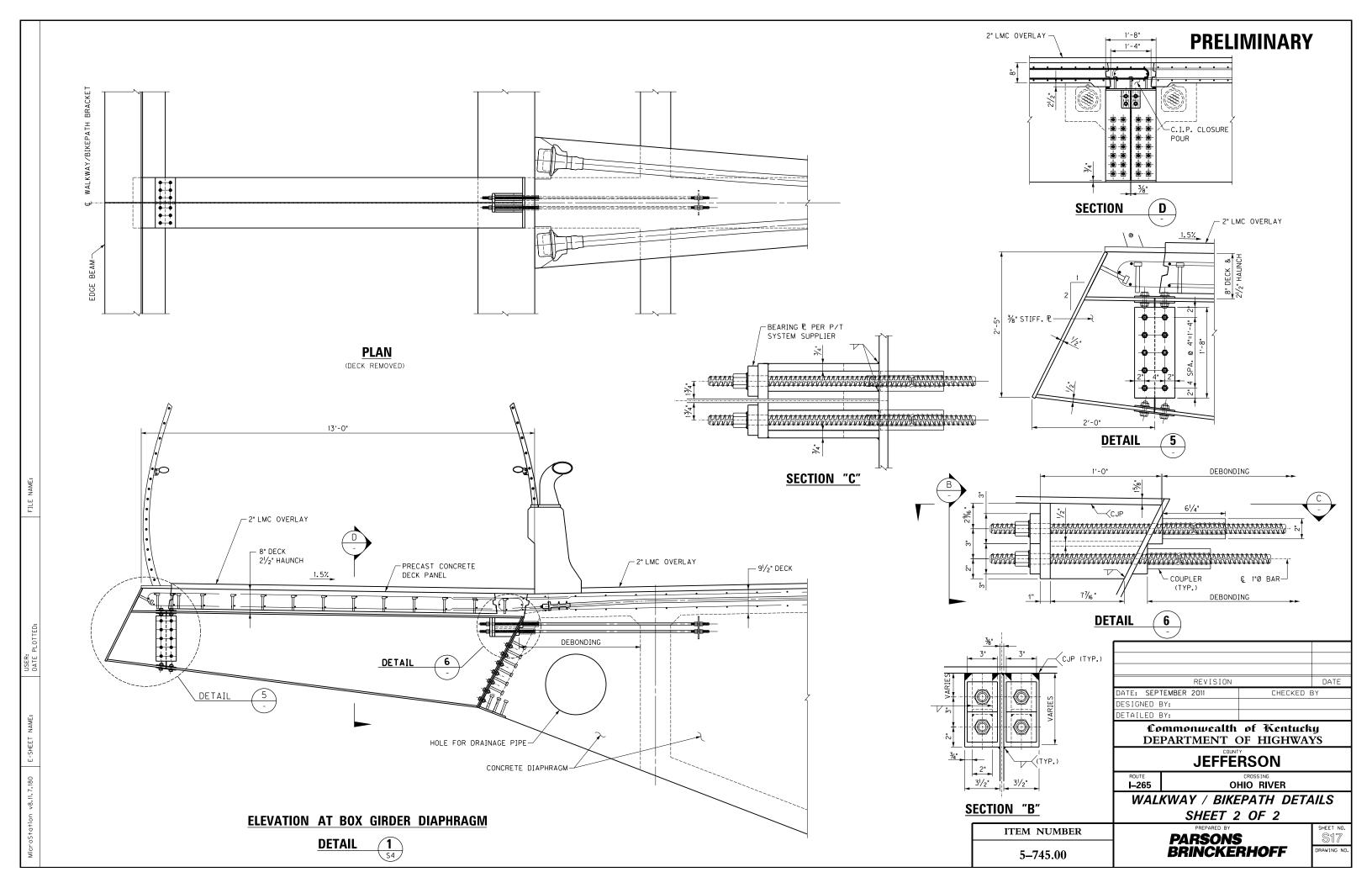


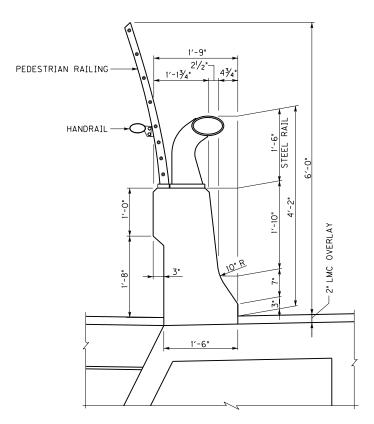












TEXAS HEAVY TRUCK BARRIER TYPE T80HT - MODIFIED

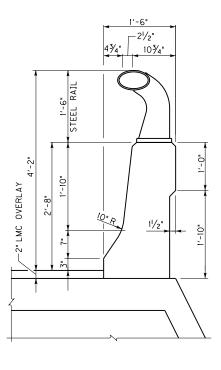
KENTUCKY BOUND - FASCIA BARRIER

PROVIDE SLOTS FOR MEDIAN DRAINAGE

103/4"

TEXAS HEAVY TRUCK BARRIER - TYPE T80HT - MODIFIED

KENTUCKY AND INDIANA MEDIAN ROADWAY BARRIER



TEXAS HEAVY TRUCK BARRIER - TYPE T80HT

INDIANA BOUND ROADWAY FASCIA BARRIER

ITEM NUMBER

5-745.00

