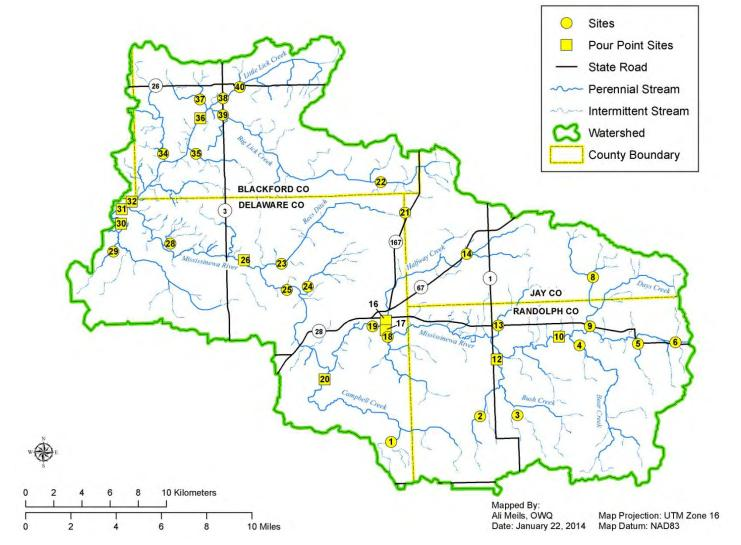
Upper Mississinewa River TMDL Site Photos



Numbers on map correspond to the last two digits of the site number.
Example: Site 14T-101
All photos are from December 2013 unless specified

Site 14T-101 (WMI-04-0008) Tributary of Campbell Creek at CR 200 N

Downstream





Site 14T-102 (WMI-02-0010) Elkhorn Creek at CR 500 N

Downstream



Site 14T-103 (WMI-02-0011) Tributary of Bush Creek at CR 500 N

Downstream





Site 14T-104 (WMI-02-0012) Bear Creek at CR 800 N

Downstream





Site 14T-105 (WMI-02-0013) Fetid Creek at CR 800 N

Downstream







Site 14T-106 (WMI-02-0002) Mississinewa River @ CR 100 W

Downstream





Site 14T-108 (WMI-02-0005) Flesher Creek at CR 800 S

Downstream







Site 14T-109 (WMI-02-0006) Days Creek at SR 28

Downstream








Site 14T-110 (WMI-02-0007) Mississinewa River at CR 600 W


Downstream



Site 14T-112 (WMI-02-0009) Bush Creek at CR 750 N

Downstream





Site 14T-113 (WMI-02-0015) Dinner Creek at SR 28

*Photo taken in February

Downstream





Site 14T-114 (WMI-02-0016) Halfway Creek at CR 1000 W

Downstream







Site 14T-116 (WMI-02-0017) Halfway Creek at Water Street

Downstream





Site 14T-117 (WMI-02-0018) Mississinewa River at Strong Road

Downstream





Site 14T-118 (WMI-02-0019) Mud Creek at Edgewater Road

Downstream





Site 14T-119 (WMI-04-0013) Mississinewa River at Dowden Road

Downstream





Site 14T-120 (WMI-04-0014) Campbell Creek at Schindel Road

Downstream





Site 14T-121 (WMI-04-0015) Rees Ditch at Layne Drive

Downstream







Site 14T-122 (WMI-03-0003) Big Lick Creek at CR 700 E

Downstream





Site 14T-123 (WMI-04-0018) Rees Ditch at CR 350 E

Downstream





Site 14T-124 (WMI-04-0016) Bosman Ditch at CR 900 N

Downstream





Site 14T-125 (WMI-04-0017) Mississinewa River at CR 371 E

Downstream



Site 14T-126 (WMI-04-0019) Mississinewa River @ Romy Street

*Photos taken in February


Downstream





Site 14T-128 (WMI-04-0009) Dodge Creek at Eaton-Wheeling Pike

Downstream






Site 14T-129 (WMI-04-0010) Hedgeland Ditch at CR 1070 N


Downstream





Site 14T-130 (WMI-04-0011) Pike Creek at Eaton-Wheeling Pike

Downstream





Site 14T-131 (WMI-04-0012) Mississinewa River at CR 364 W

Downstream





Site 14T-132 (WMI-03-0009) Big Lick Creek at CR 1275 N

Downstream






Site 14T-134 (WMI-03-0005) Townsand Lucas Ditch at CR 300 S

Downstream





Site 14T-135 (WMI-03-0010) Little Joe Creek at CR 300 S

Downstream





Site 14T-136 (WMI-03-0006) Big Lick Creek at CR 100 W

Downstream



Site 14T-137 (WMI-03-0007) Moore Prong at CR 100 W



Site 14T-138 (WMI040-0003) Little Lick Creek at SR 3

Downstream





Site 14T-139 (WMI040-0009) Big Lick Creek at SR 3

Downstream







Site 14T-140 (WMI-03-0008) Little Lick Creek at CR 75 E

Downstream



