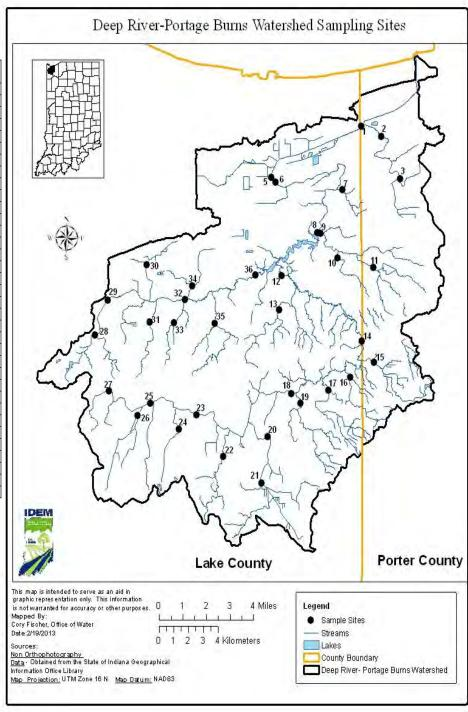
Deep River Site Photos

•Numbers on map correspond to the last three digits of the site number. Example: Site 13T-001

•All photos are from June 2013 unless specified

OBJECT		STATION	DESCRIPTION	
ID	SITE NUMBER	NAME		WATERBODY NAME
1	13T-001	LMG030-0008	Ridge Rd, D/S of Lake George Dam, Hobart	Deep River
2	13T-002	LMG-05-0002	US 20	Burns Ditch
3	13T-003	LMG-05-0003	Clem Road	Willow Creek
5	13T-005	LMG-05-0004	Stone Avenue	Willow Creek
6	13T-006	LMG-05-0006	29th Avenue	Deep River
7	13T-007	LMG-05-0007	Liverpool Road	Deep River
8	13T-008	LMG-05-0008	Shelby Street	Tributary of Deep River
9	13T-009	LMG-05-0009	Front Street	Duck Creek
10	13T-0010	LMG-05-0010	10th Street	Tributary of Duck Creek
11	13T-0011	LMG-05-0011	Arizona Street	Deep River
12	13T-0012	LMG-05-0012	Joliet Road	Deep River
13	13T-0013	LMG-05-0013	750 W	Tributary of Deep River
14	13T-0014	LMG-05-0014	93rd Avenue	Tributary of Deep River
15	13T-0015	LMG-05-0015	Clay Street	Deep River
16	13T-0016	LMG-05-0016	Colorado Street	Niles Ditch
17	13T-0017	LMG-05-0017	121st Avenue	Niles Ditch
18	13T-0018	LMG-05-0018	Grant Street	Main Beaver Dam Ditch
19	13T-0019	LMG-05-0019	Summit Street	Tributary of Main Beaver Dam Ditch
20	13T-0020	LMG-05-0020	Clark Road	Main Beaver Dam Ditch
21	13T-0021	LMG-05-0021	101st Avenue	Tributary of Main Beaver Dam Ditch
22	13T-0022	LMG-05-0022	Blaine Street	Main Beaver Dam Ditch
23	13T-0023	LMG-05-0023	77th Avenue	Tributary of Turkey Creek
24	13T-0024	LMG-05-0024	Broad Street	Turkey Creek
25	13T-0025	LMG-05-0025	Oak Ridge Prairie County Park	Johnson Ditch
26	13T-0026	LMG-05-0026	W Old Lincoln Hwy	Tributary of Turkey Creek
27	13T-0027	LMG-05-0027	SR 55	Turkey Creek
28	13T-0028	LMG-05-0028	73rd Avenue	Tributary of Turkey Creek
29	13T-0029	LMG-05-0029	Arthur Street	Tributary of Turkey Creek
30	13T-0030	LMG-05-0030	73rd Avenue	Tributary of Turkey Creek
31	13T-0031	LMG-05-0031	Liverpool Road	Turkey Creek
32	13T-0032	LMG-05-0032	750 W	Duck Creek
33	13T-0033	LMG-05-0033	70th Avenue	Sprout Ditch
34	13T-0034	LMG-05-0034	89th Avenue	Tributary of Deep River
35	13T-0035	LMG-05-0035	97th Avenue	Deer Creek
36	13T-0036	LMG-05-0036	113th Avenue	Smith Ditch





Site 13T-001 (LMG-05-0002) Burns Ditch at U.S. 20







Site 13T-002 (LMG-05-0003) Willow Creek at Clem Road





Site 13T-003 (LMG-05-0004) Willow Creek at Stone Avenue





Site 13T-005 (LMG-05-0006) Deep River at 29th Avenue





Site 13T-006 (LMG-05-0007) Deep River at Liverpool Road


Downstream (May)




Upstream (June)



Site 13T-007 (LMG-05-0008) Tributary of Deep River at Shelby Street





Site 13T-008 (LMG030-0008) Deep River at Ridge Road





Site 13T-009 (LMG-05-0009) Duck Creek at Front Street





Site 13T-010 (LMG-05-0010) Duck Creek at 10th Street





Site 13T-011 (LMG-05-0032) Duck Creek at CR 750 W





Site 13T-012 (LMG-05-0011) Deep River at Arizona Street





Site 13T-013 (LMG-05-0033) Sprout Ditch at 70th Avenue





Site 13T-014 (LMG-05-0012) Deep River at Joliet Road

Downstream




Upstream





Site 13T-015 (LMG-05-0013) Tributary of Deep river at CR 750 W






Site 13T-016 (LMG-05-0034) Tributary of Deep River at 89th Avenue






Site 13T-017 (LMG-05-0014) Tributary of Deep River at 93rd Avenue






Site 13T-018 (LMG-05-0015) Deep River at Clay Street





Site 13T-019 (LMG-05-0035) Deer Creek at 97th Avenue





Site 13T-020 (LMG-05-0016) Niles Ditch at Colorado Street





Site 13T-021 (LMG-05-0017) Niles Ditch at 121st Avenue





Site 13T-022 (LMG-05-0036) Smith Ditch at 113th Avenue





Site 13T-023 (LMG-05-0018) Main Beaver Dam Ditch at Grant Street






Site 13T-024 (LMG-05-0019)

Tributary of Main Beaver Dam Ditch at Summit Street

Downstream (January)



Upstream



Site 13T-025 (LMG-05-0020) Main Beaver Dam Ditch at Clark Road





Site 13T-026 (LMG-05-0021) Tributary of Main Beaver Dam Ditch at 10st Street





Site 13T-027 (LMG-05-0022) Main Beaver Dam Ditch at Blaine Street






Site 13T-028 (LMG-05-0023) Tributary of Turkey Creek at 77th Avenue

24 2018

Downstream



Site 13T-029 (LMG-05-0024) Turkey Creek at Broad Street





Site 13T-030 (LMG-05-0025)

Johnson Ditch at Oak Ridge Prairie County Park





Site 13T-031 (LMG-05-0026) Tributary of Turkey Creek at W Old Lincoln Highway





Site 13T-032 (LMG-05-0027) Turkey Creek at SR 55






Site 13T-033 (LMG-05-0028) Tributary of Turkey Creek at 73rd Avenue





Site 13T-034 (LMG-05-0029) Tributary of Turkey Creek at Arthur Street





Site 13T-035 (LMG-05-0030) Tributary of Turkey Creek at 73rd Avenue

Downstream



Upstream



Site 13T-036 (LMG-05-0031) Turkey Creek at Liverpool Road

